

Tŷ Brunel, 2 Ffordd Fitzalan, Caerdydd CF2 1UY Brunel House, 2 Fitzalan Road, Cardiff CF2 1UY

Tel: (0222) 465511

Eich Cyfeirnod/Your Reference

Ein Cyfeirnod/Our Reference

CAM 1/1/0852

Dyddiad/Date

March 1991

Clwyd Powys Archaeological Trust 7a Church Street Welshpool Powys SY21 7DL

Dear Sir

MONUMENT: Bryn Beddau Round Barrows

SCHEDULE: De 40

CLASS:

Prehistoric Funerary

Clwyd COUNTY: DISTRICT: Glyndwr COMMUNITY: Clocaenog

OS NUMBER: 116

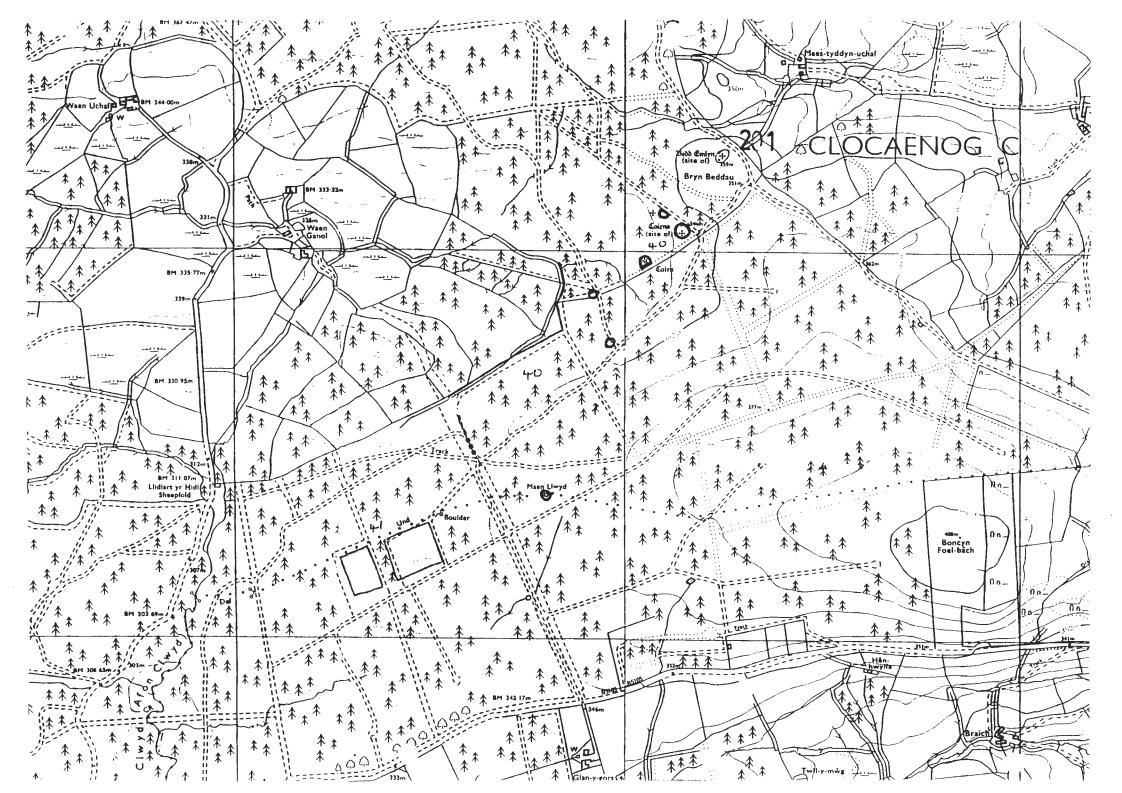
NATIONAL GRID REFERENCE: SJ 048 523, 049 528, 049 527, 050 529, 051 531, 051 530

The above monument has been revised under the Ancient Monuments and Archaeological Areas Act 1979. The extent of the area now scheduled is shown in red on the attached map.

The scheduled area has been greatly reduced and now only the ground around the six known features remains scheduled. A small area on the extreme south has been scheduled to include the ground around 'Maen Llwyd' standing stone.

Yours faithfully

SYLVIA M SALMON (MRS)



Tŷ Brunel, 2 Ffordd Fitzalan, Caerdydd CF2 1UY Brunel House, 2 Fitzalan Road, Cardiff CF2 1UY Tel: (0222) 465511



Eich Cyfeirnod/Your Reference

Ein Cyfeirnod/Our Reference

CAM 1/1/0852

Dyddiad/Date

/ March 1991

Clwyd Powys Archaeological Trust 7a Church Street Welshpool Powys SY21 7DL

Dear Sir

MONUMENT: Bryn Beddau Round Barrows

SCHEDULE: De 40

CLASS:

Prehistoric Funerary

COUNTY: Clwyd
DISTRICT: Glyndwr
COMMUNITY: Clocaenog

OS NUMBER: 116

NATIONAL GRID REFERENCE: SJ 048 523, 049 528, 049 527, 050 529, 051 531, 051 530

The above monument has been revised under the Ancient Monuments and Archaeological Areas Act 1979. The extent of the area now scheduled is shown in red on the attached map.

The scheduled area has been greatly reduced and now only the ground around the six known features remains scheduled. A small area on the extreme south has been scheduled to include the ground around 'Maen Llwyd' standing stone.

Yours faithfully

SYLVIA M SALMON (MRS)

Tỹ Brunel, 2 Ffordd Fitzalan, Caerdydd CF2 1UY Brunel House, 2 Fitzalan Road, Cardiff CF2 1UY Tel: (0222) 465511 WELSH-HISTOR MONU

Eich Cyfeirnod/Your Reference

Ein Cyfeirnod/Our Reference

CAM 1/1/0852

Dyddiad/Date

/ March 1991

Clwyd Powys Archaeological Trust 7a Church Street Weishpool Powys SY21 7DL

Dear Sir

MONUMENT: Bryn Beddau Round Barrows

SCHEDULE: De 40

CLASS:

Prehistoric Funerary

COUNTY: Clwyd
DISTRICT: Glyndwr
COMMUNITY: Clocaenog

OS NUMBER: 116

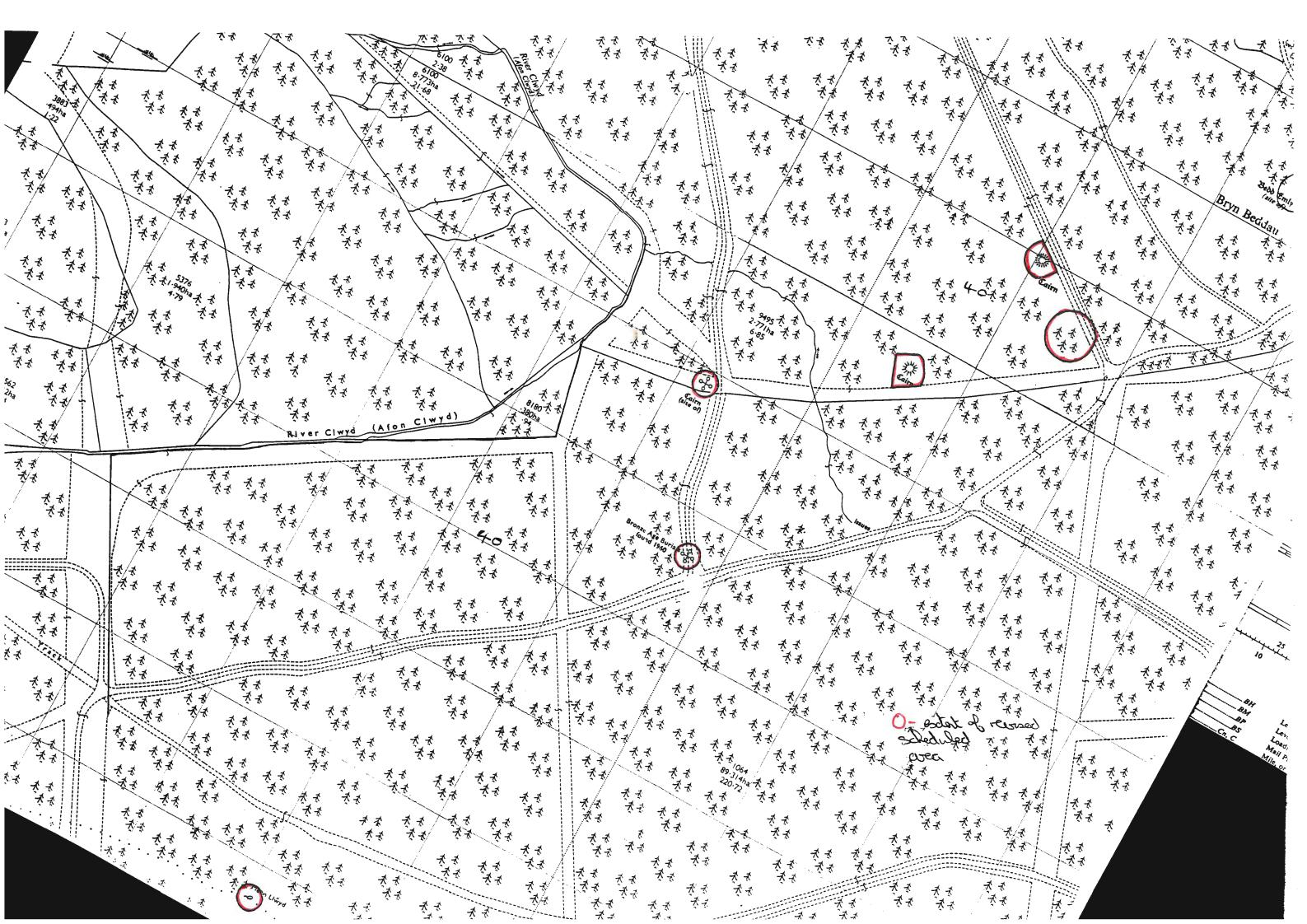
NATIONAL GRID REFERENCE: SJ 048 523, 049 528, 049 527, 050 529, 051 531, 051 530

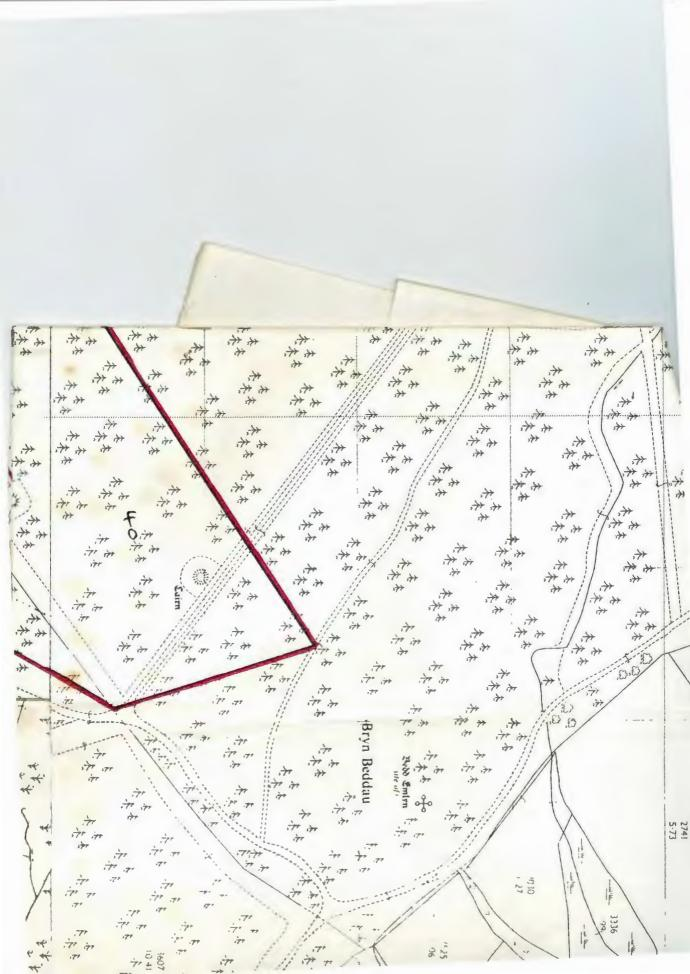
The above monument has been revised under the Ancient Monuments and Archaeological Areas Act 1979. The extent of the area now scheduled is shown in red on the attached map.

The scheduled area has been greatly reduced and now only the ground around the six known features remains scheduled. A small area on the extreme south has been scheduled to include the ground around 'Maen Llwyd' standing stone.

Yours faithfully

SYLVIA M SALMON (MRS)







1000



Tỹ Brunel, 2 Ffordd Fitzalan, Caerdydd CF2 1UY Brunel House, 2 Fitzalan Road, Cardiff CF2 1UY Tel: (0222) 465511

Eich Cyfeirnod/Your Reference

Ein Cyfeirnod/Our Reference

CAM 1/1/0852

Dyddiad/Date

/\$ March 1991

Clwyd Powys Archaeological Trust 7a Church Street Welshpool Powys SY21 7DL

Dear Sir

MONUMENT: Bryn Beddau Round Barrows

SCHEDULE: De 40

CLASS:

Prehistoric Funerary

COUNTY: Clwyd DISTRICT: Glyndwr

COMMUNITY: Clocaenog

OS NUMBER: 116

NATIONAL GRID REFERENCE: SJ 048 523, 049 528, 049 527, 050 529, 051 531, 051 530

The above monument has been revised under the Ancient Monuments and Archaeological Areas Act 1979. The extent of the area now scheduled is shown in red on the attached map.

The scheduled area has been greatly reduced and now only the ground around the six known features remains scheduled. A small area on the extreme south has been scheduled to include the ground around 'Maen Llwyd' standing stone.

Yours faithfully

SYLVIA M SALMON (MRS)

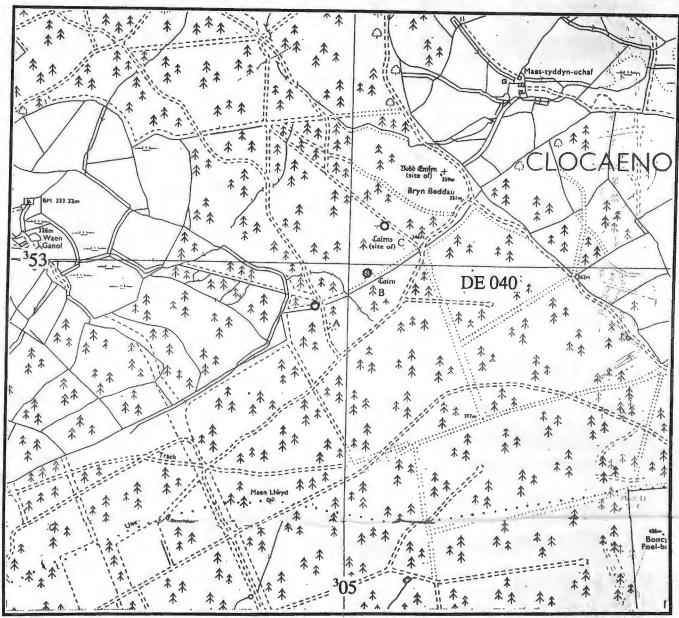




CADW
WELSH HISTORIC MONUMENTS

Ancient Monuments and Archaeological Areas Act 1979

Bryn Beddau Round Barrows DE 040 (DEN)



This is the Plan referred to in the Scheduling entry dated

Queen 1999

Authorised by the National Assembly for Wales to sign in that behalf

Scale

1:10,000

Ref: CAM 1/1/0852

2. To be retained

REVISED ENTRY TO THE SCHEDULE OF MONUMENTS COMPILED AND MAINTAINED BY THE SECRETARY OF STATE FOR WALES UNDER SECTION 1 OF THE ANCIENT MONUMENTS AND ARCHAEOLOGICAL AREAS ACT 1979.

Name of Monument: Bryn Beddau Round Barrows

Ordnance Survey Map References

County/County Borough: Denbighshire 1 inch/1:50,000 Sheet No: 116

Community: Clocaenog 6 inch/1:10,000 Sheet no: SJ05SE/

SJ05SW

Number of Monument: DE040(DEN) 25 inch/1:2,500 Sheet no: SJ0452

SJ0553

Class: Prehistoric Funerary and Ritual N.G.Reference No: SJ 050 528

REASON FOR REVISION:

To more accurately reflect the extent of the surviving archaeological remains of this important group of Bronze Age round barrows.

The scheduled area comprises three circles, A, B and C, each 20m in diameter, centred on the barrows.

The site of the monument is shown on the attached map.

Signed by authority of the Secretary of State.

9 December 1999

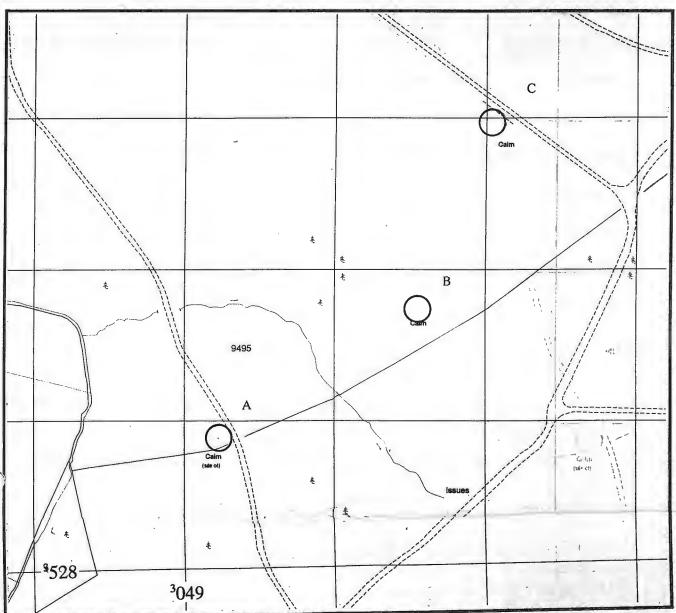
R W KEVERN
A HIGHER EXECUTIVE OFFICER
IN THE WELSH OFFICE



CADW
WELSH HISTORIC MONUMENTS

Ancient Monuments and Archaeological Areas Act 1979

Bryn Beddau Round Barrows DE 040 (DEN)



This is the Plan referred to in the Scheduling entry dated	File No. CAM 1/1/0852
Authorised by the National Assembly for Wales to sign	Extract from OS Sheet No. SJ 0452 & SJ 0553
in that behalf	1:2,500

Ref: CAM 1/1/0852

2. To be retained

REVISED ENTRY TO THE SCHEDULE OF MONUMENTS COMPILED AND MAINTAINED BY THE SECRETARY OF STATE FOR WALES UNDER SECTION 1 OF THE ANCIENT MONUMENTS AND ARCHAEOLOGICAL AREAS ACT 1979.

Name of Monument: Bryn Beddau Round Barrows

Ordnance Survey Map References

County/County Borough:

Number of Monument:

Denbighshire

1 inch/1:50,000 Sheet No:

116

Community:

Clocaenog

6 inch/1:10,000 Sheet no:

SJ05SE/ SJ05SW

DE040(DEN)

25 inch/1:2,500 Sheet no:

SJ0452

SJ0553

Class: Prehistoric Funerary and Ritual

N.G.Reference No:

SJ 050 528

REASON FOR REVISION:

To more accurately reflect the extent of the surviving archaeological remains of this important group of Bronze Age round barrows.

The scheduled area comprises three circles, A, B and C, each 20m in diameter, centred on the barrows.

The attached map

Signed by authority of the Secretary of State.

9 December 1999

R W KEVERN

A HIGHER EXECUTIVE OFFICE

IN THE WELSH OFFICE

CADW:WELSH HISTORIC MONUMENTS

Ancient Monuments Record Form

01	Site number	02	Cross reference		03 G.R. number
04	County Clwyd. (Denbighshire.)	05	County number De 4	0. O6 Local Authority	Glyndŵr.
07	Clocaenog.		08 NGR SJ050528	09 Height OD 340	10 File number 1/ 0852/ De40
11	Site Name			<u> </u>	

Bryn Beddau Round Barrows.

Bryn Beddau Stone Circle. CAR 1679. Form / Condition: Structure. Condition unknown. Site type / Period: Stone circle. Prehistoric. Desc. type: Stone setting. Undated. Soil type: Loamy & silty podzolic soils.

Davies noted a stone circle here some 319 m. s.s.w. of CAR713B. Consisting of a circle of irregular stone some standing 48 paces in circumference with a boulder in the centre. This site is probably destroyed.

Bryn Beddau Barrow. CAR 711. Form / Condition: Earthwork. Intact. Site type / Period. Round Barrow. Bronze age. Desc. type: Earthwork. Undated. Soil type: Loamy & silty surface water gley soils.

The remains of a barrow now consisting of a circular low wide bank 7m. in diameter 2.5m. wide, 0.5 m. high. Preserved in a clearing in the forest.

Bryn Beddau Barrow. CAR 712. Form / Condition: Earthwork. Intact. Site type / Period. Round Barrow. Bronze Age. Descriptive Type: Mound. Undated. Soil type: Loamy & silty podzolic soils. Heather covered cairn 10m. in diamaeter 0.7m. high, preserved in a forest clearing.

Bryn Beddau Barrow. CAR 713. Form / Condition: Structure. Unknown. Site type / Period. Round Barrow? Bronze Age ?. Desc. Type: Stone setting. Undated. Soil type: Loamy & silty podzolic soils. Davies noted a stone circle here composing 12 biggish stones about 4.5m. in diameter. Now consists of a scatter of small and large stones, many uprooted. Probable remains of a cairn.

Bryn Beddau Barrow. B. CAR 714. Form / Condition: Structure. Destroyed. Site type / Period: Stone circle? Prehistoric? Round Barrow? Bronze Age?. Desc. type: Documented only. Undated. Soil type: Loamy & silty watergley soils.

Davies noted 2 stone circles about 10M. in diameter, 250 paces S.W. of CAR 713F. This area has since been afforested as they have presumably been destroyed, possibly remains of barrows. Bryn Beddau Barrow. CAR 715. Form / Condition: Earthwork. Unknown. Site type / Period: Round Barrow? Bronze Age? Stone Circle? Prehistoric? Desc. type: Earthwork. Undated. Soil type: Loamy & Silty surface water gley soils.

The R.C.A.H.M. noted a circular bank of earth upon which stones had been placed 13.7 m. in diameter some 45 m. east of CAR 713 E. Probably the remains of a barrow. The O.S. notes that it may have been destroyed. <1.>

Round Barrow I. comprises of a low earthwork situated in a forest clearing. The earthwork stands .5 m. high on the north side, and measures 5 m. by 4 m. across the interior. The circumference measures 27 paces. The west side of the earthwork is marked by three large stones and one smaller stone embedded in the earthwork. Two of the stones stand .5 m. in height. The earthwork is covered by turf and low undergrowth, and surrounded by small deciduous trees and conifer seedlings.

Round Barrow II. is situated 12 paces from the forest track. The barrow stands .6 m. in height and is covered by turf and low undergrowth. There is a depression at the centre of the barrow measuring 2 m. by 1.7 m. across and 1 m. in depth. The barrow measures 26 paces in circumferen—ce. It is surrounded by small deciduous trees and forestry.

The site of Round Barrow III. is in a clearing measuring 36 paces across west to east, and 36 paces across north to south. There was no visible evidence of the barrow. The ground surface is uneven and under a dense coverage of heather. There are a few deciduous trees on site. The clearing is surrounded by mature coniter trees.

The site of Round Barrow IV. is on the side of a clearing, west of a forest track. The site is covered by heather, and comprises of three large stones embedded in the ground, almost complete—ly covered by undergrowth. Some brushwood was present on site.

The site of Round Barrow V. is on verge, west of the forest track. The remains of the barrow measures 8 paces across. The surface is embedded with small stones. The site is partially cover—ed by brushwood and sawn sections of timber. A tree has been felled to the west of the site.

AM107 (REV.'88)

		rows/ Prehistoric / Bronze Age / Ea		
14	,	ite Scheduled/Survival within Scheduled Area/Condition	1 / 4 / C	15 Area
	(Bedd Emly	n round barrow - Unscheduled.)		
16	Land Class, on / 1 Runni / Track.	site / Coniferous Plantation 4. / ng water. Stream. / 11. Thoroughfar /		Serous Plantation 4. / ream. / 11. Thoroughfare
18	Site Status	S.A.Fi.	19 Area Status	
20	Owner(s)	Forestry Commission, Victoria House, Victoria Terrace, Aberystwyth, Dyfed. SY23 2DQ.		
21	Occupier(s)	Forestry Office, Clawdd Newydd, Ruthin, Clwyd.	,	

23 Works File

demission stating that the Forest District

ANCIENT MONUMENTS RECORD FORM

continuation form

01 Bryn Beddau Round Barrows. De 40.

(12 Description. cont.)

A mound of gravel remains on the northern edge of the site. The trees to the west have been thinned in the past.

North of Round Barrow I. the forest has been clear felled, and the area is supporting deciduous saplings. A few conifers remain along the north side of the track. Gale damage has occurred in several areas of the forest within scheduled area, causing trees to have been uprooted or partially blown over. A large clearing has been created alongside the stream bed where trees have been felled. There was also some evidence of gale damage in this area. West of the forest track, the clearing measured 34 paces across, and 20 paces across on the east side. The stream bed has also been cleared of vegetation. Thinning has taken place in the past within scheduled area, where single rows of trees have been felled and the tree stumps left insitu. On the south west side of the scheduled area, a stone measuring .5 m. high and .3 by .5 m. across, lies embedded alongside a forest track. In the same area, there is a boulder on the south side of the forest track. A further area of forest has been clear felled on the edge of the scheduled area, around the boulde known as 'Maen Llwyd'. The boulder stands approximately 1.6 m. high. The area around the boulder is covered by deciduous saplings.

A further round barrow lies north east of round barrow I. outside the scheduled area. The barrow known as 'Bedd Emlyn', is sited on a ridge and is covered by moss and heather and a few conifer seedlings. The barrow comprises of a low circular earthwork measuring .5 m in height. The centre of the barrow is marked by a depression measuring 6.3 m. across by 2 m. A large stone lies embedded at the east end of the depression, and other stones lie embedded below the turf. The barrow is surrounded by a clear felled area of forest which has been replanted with conifer trees. <2.>

SUGHT DEFRESSION.

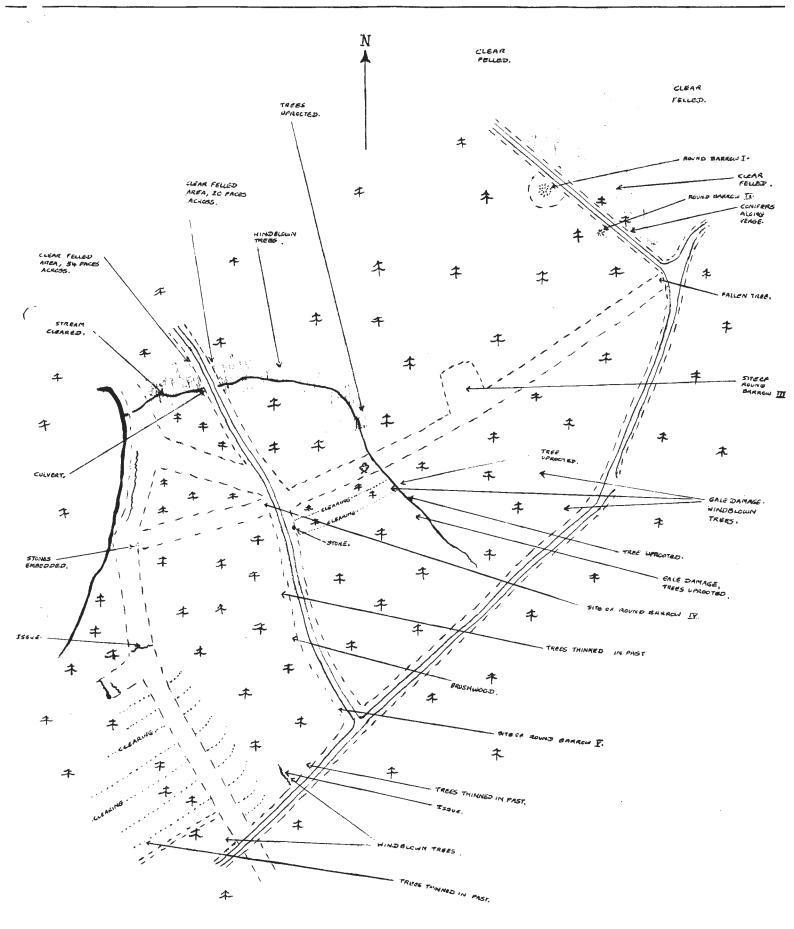
STONE.

CLEAR FELLED AREA.

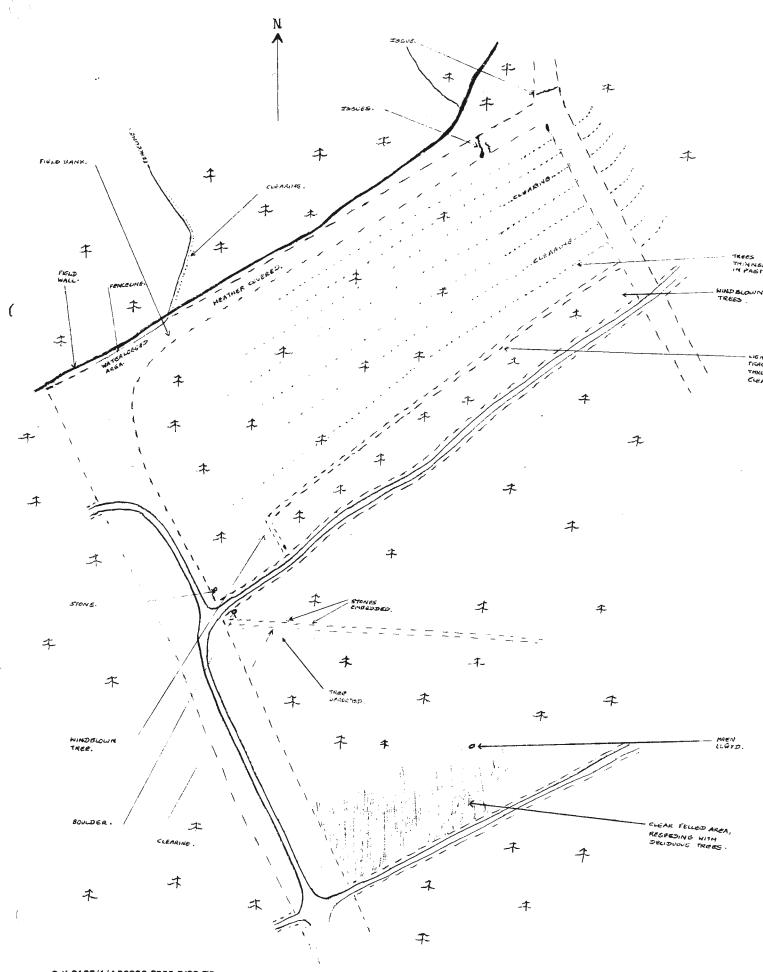
TRACK.

TURF STEPS
AND HANDRAIL.

Cdf 2011/1/A56884 3500 6/88 TP



Site	No:	Site	Name:		
25	Assessment o	f Impo	rtance of M	onument	
26	Scheduling P	rocedu	·e		
	Date	1	/19	/Recommended/IAM,	
		/	/19	/{Approved {Not Approved/PIAM,	
		/	/19	/(Recommended (Not Approved/Ancient Monuments Board	
		1	/19	/Notices Sent	
		/	/19	/Monument included in Schedule	
28	Archaeologic	cal Hist	ory: Event	/Name/Date	
29	Visits: Name	e/Date			



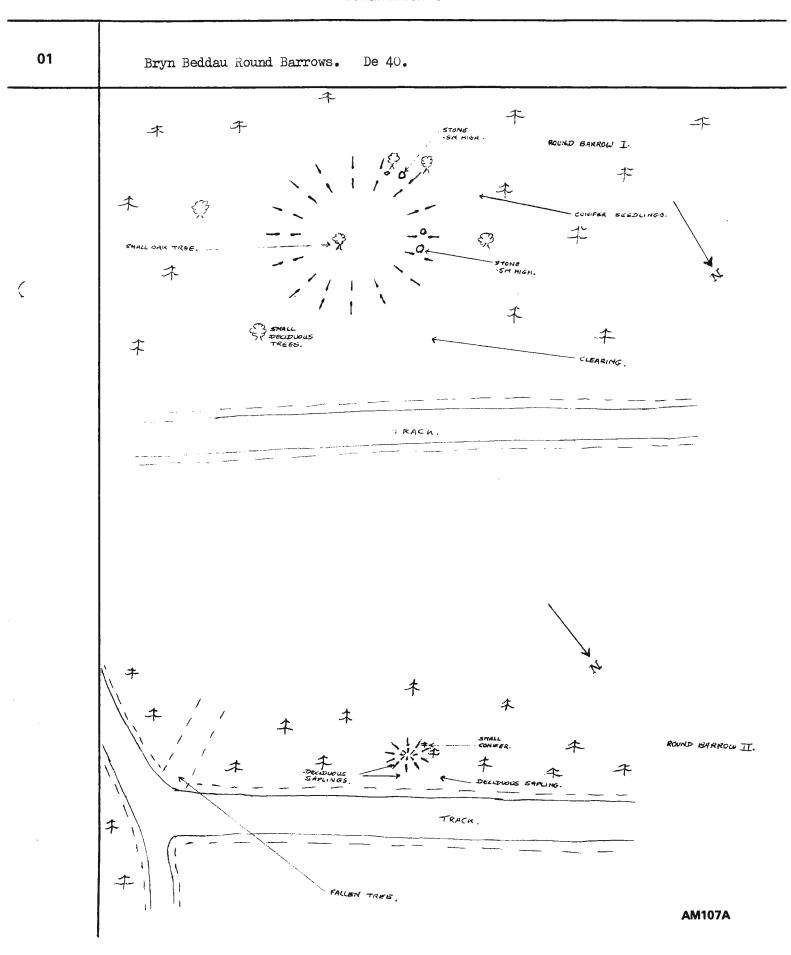
Site No: Site Name: 25 Assessment of Importance of Monument 26 Scheduling Procedure Date /19 /Recommended/IAM, /19 /(Approved (Not Approved/PIAM, /19 /(Recommended (Not Approved/Ancient Monuments Board /19 /Notices Sent /19 /Monument included in Schedule Monument not scheduled, de-scheduled because: 28 Archaeological History: Event/Name/Date Bedd Emlyn. / Excavation. / 15.9.1854 / Ref: Ellis Davies. / P. 92 - 95./ The Prehistoric and Roman Remains of Denbighshire. / 1929 / 29 Visits: Name/Date CAR 714) E.D. 24 /0.S. 63 / CAR 1679) E.D. 24 (CAR 715) R.C.A.M. 12 / O.S. 63 / CAR 711) E.D. 24 / R.C.A.M. 12 / O.S. 63 / CAR 712) 0.S. 63 / CAR 713) E.D. 24 / 0.S. 63 / Bell, L.M. / F.M.W. / 29.3.1989 / Bell, L.M. / F.M.W. / 8.5. 1989 / Sources: Source Type/Collection/Author/Date/Title/Other Desc. Text. / Clwyd Archaeological Record. / <1.7

Desc. Text. / (24 Site Management.) / Bell, L.M. / F.N.W. / 29.3.1989 & 8.5.1989 / <3.>

Desc. Text. / Bell, L.M. / F.M.W. / 1989 / <2.>

ANCIENT MONUMENTS RECORD FORM

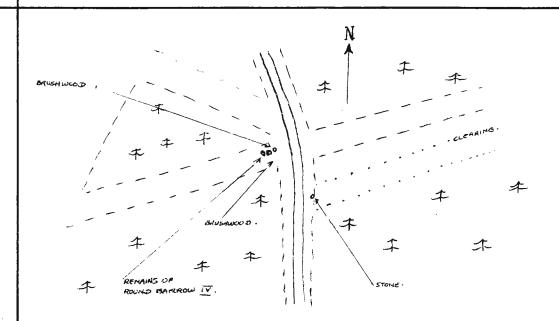
continuation form

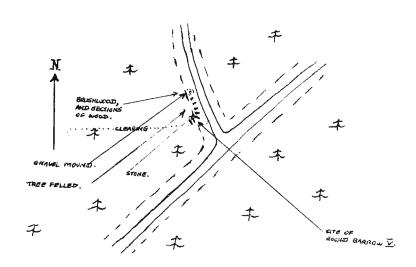


ANCIENT MONUMENTS RECORD FORM

continuation form

01 Bryn Beddau Round Barrows. De 40.





AM107A

100

CADW:WELSH HISTORIC MONUMENTS

Ancient Monuments Record Form

01	Site number	02	Cross reference			03 GR number
04	Court	05	County number		06 Loca Authority	Glyndŵr
07	Community Clocaenog		08 55 050528	09	Height OD 340	10 File number 1/0852/De40
11	Site Name Bryn Beddau Ro	ound E	arrows.			

Pound Barrow I, lies under an even coverage of bilberry & mountain grass. Some brushwood noted on site. An oak tree is growing in the depression in the interior. The barrow is sited close to the forest edge in an area supporting mountain ash & silver birch.

Round Barrow II, lies under a generous coverage of bilberry & fern. Some brushwood noted on site. Young deciduous trees encroaching on south & south west side of barrow. A mount —ain ash tree is growing on the northern side of the barrow. The barrow is sited on the northern edge of a forestry plantation. An embankment of top soil has been placed along the woodland edge on the south side of the forest track.

The site of Round Barrow III remains as previously described, with a ground coverage of heather & bilberry. A few mountain ash saplings are supported within the clearing. A small stream crosses over the southern side of the clearing.

Round Barrow V. The site of the former barrow remains as previously described, & under a dense coverage of briars & vegetation at the forest edge.

Round Barrow IV. The site of the former barrow lies under a coverage of bilberries, heatheturf, small conifer trees, & mountain ash saplings. A small embankment of stone & top soil has been placed along the roadside.

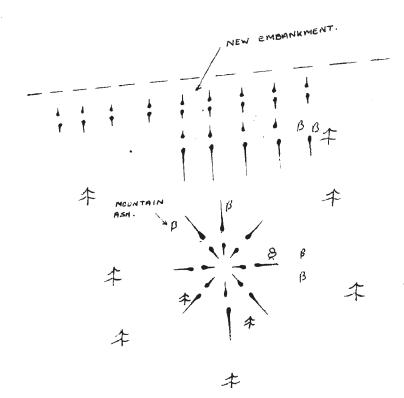
Maen Llwyd. The area of ground surrounding the stone has colonised with silver birch ash, 8 the area is inpenetrable at present. 4.

re!/Period – specific/Form Prehistoric / Bronze Aĝe /	Earthwork /	
duled/Survival within Scheduled Area/Conditio	1/4/C	15 Area
Coniferous Plantation 4 / cream / Other 11 Track /		niferous Plantation 4 / eam / Other 11 Track /
.A.M.	19 Area Status	
	Prehistoric / Bronze Aĝe / duled:Surviva within Scheduled Area/Condition Coniferous Plantation 4 / tream / Other 11 Track /	Prehistoric / Bronze Age / Earthwork / duled:Surviva: within Scheduled Area/Condition 1 / 4 / C Coniferous Plantation 4 / 17 Land class. around site Contream / Other 11 Track / Running Water 1 Str

.

De 40 Site Name S te No Bryn beddau Round Barrows. Assessment of Importance of Monument 26 Scheduling Procedure /Recommended/IAM, /19 (Not Approved/PIAM, . . . /19 /(Recommended (Not Approved/Ancient Monuments Board /19 /Notices Sent /19 /Monument included in Schedule 27 Monument not scheduled, de-scheduled because 28 Archaeologica History EventiName, Date 29 Visits Name Date Bell, L.M. / F.M.W. / 29.3.1989 / Bell, L.M. / F.M.W. / 8.5.1989 / Bell. L.M. / F.M.W. / 15.6.1995 / 30 Sources Source Type 'Collection/Author/Date/Title/Other Desc. Text / Bell, L.M. / F.M.W. / 1989 / < 5.> Desc. Text / (24 site Management) / Bell, L.M. / F.M.W. / 29.3.1989 & 8.5.1989 / 3. <4.> Desc. Text / Bell, L.M. / F.M.W. / 1516:1995 / Desc. Text / (24 Site Management) / Bell, L.M. / F.M.W. / 15.6.1995 /





CADW Scheduled Ancient Monument Record 2^3 SAM Information Section 1 (General Information) 100756-60

23170

SAM No:	DE040(DEN)	Al No: 7	File No: 0852	Schedule Ref: 9/0852/DE040(DEN)//R
AM Name:	Bryn Beddau R	ound Barrows		
NGR:	SJ050528	Additional NGR:		Scheduled: Yes
	1:50, 000	1:10, 000	1:2, 500	
Primary	116	SJ05SE	SJ0452	
Additional		SJ05SW	SJ0553	
Primary	Unitary A	Authority(UA):	Communi	ty:
	n glish: Denbighs Velsh: Sir Ddint		Clocaenog	
Additional En	glish:			
· v	Velsh:			
Area(Ha):	0.25	Class:Prehistoric	Funerary and Ritual	

CADW Scheduled Ancient Monument Record SAM Information Section 1 (General Information)

SAM No: DE040(DEN) SAM Name: Bryn Beddau Rou	nd Barrows			
Archaeological Histo	ory:				
Events	Name		Date		Source
Full excavation	Not Known		15 Se	pt 1854	10
Sources:					
Туре	Collection		Author	Year	Sourc
Descriptive text Title:	AM7	Other:			1
Мар	1:10,000 / 1:2,500		**************		7
Title: Current Scho	eduled Area	Other:	***********		
otograph Title:		Other:			8
ilue.			************		
Descriptive text Title:	CLwyd Arch Record	Other:			9
Descriptive text Title: The Prehisto	oric & Roman Remains of Denbi	Other: p	E Davies	1929	10
Descriptive text Title:	AM107	Other:	Bell L M	1989	3
Plan: sketch Title:	AM107	Other:	Bell L M	1989	4
~`otograph Title:	AM107	Other:	Bell L M	1989	5
Descriptive text Title:	A M 7r	Other:	Bunmam H B	1990	2
Photograph Title:	AM107	Other:	Bumham H B	1990	6
Descriptive text Title:	AM107	Other:	Bell L M	1995	11
Plan: sketch Title:	AM107	Other:	Bell L M	1995	12
Photograph Title:	A M 107	Other:	Bell L M	1995	13

CADW Scheduled Ancient Monument Record SAM Information Section 1 (General Information)

SAM No: DE040(DEN)	SAM Name: Bryn Beddau Roui	nd Barrows			
Sources:					
Туре	Collection		Author	Year	Source
Descriptive text Title: Internal Use O	SAM Management Plan	Other:	Rees S E	1995	14
Descriptive text Title:	AM107	Other:	Bell L M	1996	15
Descriptive text Title:	AM 107	Other:	Ackroyd Bell, LM	1998	16
Descriptive text Title:	AM 107	Other:	Ackroyd Bell, LM	1998	17

Section 1: (General						
Al No:DE04	DA	Al Name	: Bryn Be	eddau Round Barrows			
NGR:SJ048	305237 A	Altitude(m):	340 T	rust PRN:	Endex	PRN:	94745
Site Type (F	MW): Round	barrow					
Period G	eneral: Pre	historic			Date:		
\$	pecific: Bro	nze Age			Date.	· · 	
Site Type (B	road):			Site Type (Narrow):			
Compone	ents:						
		1-1 41-14		A. Al-Marat David Mara			
Sta	tus: Schedu	led Ancient N	ionumen	t; National Park; Managemen	t Agreement - Fores	stry Com	mission
Fo	m: Earthwo	ork		· · · · · · · · · · · · · · · · · · ·	Condition: F	air	
Proportion S	CH: Comple	te		Survival within SCH. Area:	Some		
Summa	ary:						
Section 2	: Internal us	e only - A.I. I	Monitori	ng			
Date 08/05/89	Name Bell L M		Office FMW	Purpose Routine	Condition		
Li	and Class O	n: Woodland	- Conife	rous Plantation; Open Fresh \	Vater - Running W	ater; Oth	er-
l and f	Olaca Araus	Thoroughfa					
Land	Jiass Aroun	Thoroughfa		rous Plantation; Open Fresh \	vater - Running vv	ater; Oth	er -
15/06/95	Bell L M		FMW	Routine	Stable		
La	and Class O			rous Plantation; Open Fresh \	Vater - Running W	ater; Oth	er -
Land 6	Class Aroun	Thoroughfa d: Woodland Water		rous Plantation; Other - Thor	oughfare; Open Fre	sh Wate	r- Running
05/12/96	Bell L M		FMW	Other	Improved		
La	ınd Class O	n: Other - Ve	erge; Woo	odland - Coniferous Plantatio	n; Other - Thorough	hfare	
Land (Class Aroun	d:Woodland	- Conife	rous Plantation			

Section 1: General						
Al No:DE040B		Al Name: Bryn	Beddau Round Barrows			
NGR:SJ04925289	Alti	tude(m): 340	Trust PRN:		Endex PRN:	98845
Site Type (FMW): Rou	ınd ba	arrow				
Period General:	Prehis	toric			Date:	
Specific: I	3ronz	e Age			——————————————————————————————————————	
Site Type (Broad):			Site Type (Narrow):			
Components:						
Form: Eart				<u> </u>	lition: Fair	
Proportion SCH: Com	plete		Survival within SCH. Area:	Some		
Summary:						
Section 2: Internal	use c	only - A.I. Monito	ring			
Date Name		Office	e Purpose	Condition	1	
Land Class	On:	~				
Land Class Aro	und:					

Section 1: General						
Al No:DE040C	Al Nam	e: Bryn I	Beddau Round Barrows			
NGR:SJ04985277 A	titude(m):	340	Trust PRN:		Endex PRN:	98846
Site Type (FMW): Round	parrow	_				
Period General: Prei	istoric				Date:	
Specific: Broa	ze Age				Date.	
Site Type (Broad):			Site Type (Narrow):			
Components:						
Status: Schedu	ed Ancient	Monume	ent; National Park; Manageme	nt Agreeme	nt - Forestry Con	nmission
Status: Schedul		Monume	ent; National Park; Manageme		nt - Forestry Con	nmission
	rk	Monume	ent; National Park; Management Survival within SCH. Area:	Con		nmission
Form: Earthwo	rk	Monume		Con		nmission
Form: Earthwo Proportion SCH: Comple	rk e		Survival within SCH. Area:	Con		nmission
Form: Earthwo Proportion SCH: Comple Summary:	rk e		Survival within SCH. Area:	Con	dition: Fair	nmission
Form: Earthwo Proportion SCH: Comple Summary: Section 2: Internal use Date Name	rk e only - A.I.	Monito	Survival within SCH. Area:	Con	dition: Fair	nmission

Section 1: General						
Al No:DE040D	Al Nam	e: Bryn B	eddau Round Barrows			
NGR:SJ05055297 Altitude(m): 340 To			Trust PRN:		Endex PRN:	98847
Site Type (FMW): Round	barrow					
Period General: Pro	ehistoric				Date:	
Specific: Bro	onze Age				Date:	
Site Type (Broad):			Site Type (Narrow):			
Components:						
Status: Sched	uled Ancient I	Monumer	nt; National Park; Manageme	nt Agreeme	nt - Forestry Con	nmission
Status: Sched		Monumer	nt; National Park; Manageme	- -	nt - Forestry Con	nmission
	ork		nt; National Park; Manageme	Con		nmission
Form: Earthw	ork			Con		nmission
Form: Earthw Proportion SCH: Compl	ork ete		Survival within SCH. Area:	Con		nmission
Form: Earthw Proportion SCH: Compl Summary:	ork ete		Survival within SCH. Area:	Con	dition: Fair	nmission
Form: Earthw Proportion SCH: Compl Summary: Section 2: Internal us Date Name	ork ete se only - A.i.	Monitori	Survival within SCH. Area:	Con	dition: Fair	nmission

	i: General						
AI No:DE	040E	Al Name	e: Bryn I	eddau Round Barrows			
NGR:SJ05105310 Altitude(m): 340		Trust PRN:		Endex PRN:	98848		
Site Type	(FMW): Round	l barrow					
Period	General: Pro	historic			Date:		
	Specific: Bro	nze Age				Date.	
Site Type	(Broad):			Site Type (Narrow):			
Compo	onents:						
Form: Earthwork					Condition: Fair		
	Form: Earthw	ork			Cond	dition: Fair	
	Form: Earthw n SCH: Compl			Survival within SCH. Area:		dition: Fair	
Proportio				Survival within SCH. Area:		dition: Fair	
Proportio	n SCH: Compl	ete	Monito			dition: Fair	
Proportio	n SCH: Compl	ete	Monito				
Surre Section Date	n SCH: Compl nmary: n 2: Internal us	ete se only - A.i.		ing	Some		

CADW Scheduled Ancient Monument Record Archaeological Item Information

Section 1: General							
Al No:DE040F Al Name: Bryn Beddau Round Barrows							
NGR:SJ05155306 Altitude(m): 340 Trust PRN:				rust PRN:		Endex PRN:	98849
Site Type (FMW): R	ound ba	arrow					
Period General: Prehistoric						Date:	
Specific:	Bronz	e Age				Date.	
Site Type (Broad):				Site Type (Narrow):			
Components:							
Form: Ea	rthwork				Conc	lition: Fair	
Proportion SCH: Co	mplete			Survival within SCH. Area:	: Some		
Summary:							
Section 2: Intern	al use (only - A.I. N	Monitor	ng			
Date Name	•		Office	Purpose	Condition	n	
Land Cla	ss On:	~					
Land Class A	round:						

CADW Scheduled Ancient Monument Record Archaeological Item Information

Section 1: 0	Seneral					
Al No:DE040)G	Al Name: Bryn	Be	ddau Round Barrows		
NGR:SJ 05	0528	Altitude(m): 0	Tr	ust PRN:		Endex PRN:
Site Type (F	MW): Stone					
Period G	eneral: Pre	historic		 		Date:
S	pecific: Lov	ver Palaeolithic				Date.
Site Type (B	road):			Site Type (Narrow):		
Compone	nts: 2 furthe	er small stones.				
Fo	m:				Con	dition: Good
Proportion S	CH: Comple	ete	S	urvival within SCH. Area:	Most	
Summa	ary:		-			
Section 2	: Internal us	e only - A.I. Monito	orin	g		
Date	Name	Offic	ce	Purpose	Condition	n
10/02/98	Bell L M	FMV	N	Routine	Stable	
Lá	and Class O	n: Grassland / Heat	hlar	nd - Heathland		
Land (Class Aroun	d:Woodland - Con	ifer	ous Plantation		

07/05/98

CADW Scheduled Ancient Monument Record SAM Visit Description Text

SAM No: DE040(DEN) | SAM Name: Bryn Beddau Round Barrows

Visit Date: 29/03/89

Visited By: Bell L M

Description Text:

Source: Clwyd Archaeological Record: Bryn Beddau Stone Circle. CAR 1679. Form/ Condition: Structure. Condition unknown. Site type/ Period: stone Circle. Prehistoric Desc. Type: Stone setting. Undated. Soil type: Loamy & silty podzolic soils. Davies noted a stone circle here some 319m SSW of CAR 713B. Consisting of a circle of irregular stone some standing 48 paces in circumference with a boulder in the centre. This site is probably destroyed.

Bryn Beddau Barrow. CAR 711. Form/Condition: Earthwork. Intact. Site type/Period. Round Barrow. Bronze Age. Descriptive Type: Earthwork. Undated. Soil type: Loamy & sitty surface water gley soils.

The remains of a barrow now consisting of a circular low wide bank 7m in diameter 2.5m wide, 0.5m high. Preserved in a clearing in the forest

Bryn Beddau Barrow. CAR 712. Form/ Condition: Earthwork. Intact. Site type/ Period. Round Barrow. Bronze Age. Descriptive type: Mound. Undated. Soil type: Loamy & silty podzolic soils. Heather covered cairn 10m in diameter 0.7m high, preserved in a forest clearing.

Bryn Beddau Barrow. CAR 713. Form/Condition: Structure. Unknown. Site type/Period: Round Barrow? Bronze Age? Desc. type: Stone setting. Undated. Soil type: Loamy & sitty podzolic soils. Davies noted a stone circle here composing 12 biggish stones about 4.5m in diameter. Now consists of a scatter of small and large stones, many uprooted. Probable remains of cairn.

Bryn Beddau Barrow B CAR 714. Form/ Condition: Structure. Destroyed. Site type/ Period: Stone Circle? Prehistoric? Round Barrow/ Bronze Age? Desc. typ: Documented only. Undated. Soil type: Loamy & silty water gley soils.

Davies noted two stone circles about 10m in diameter, 250 paces SW of CAR 713F. This area has since been afforested as they have presumably been destroyed, possibly remains of barrows.

Bryn Beddau Barrow. CAR 715. Form/ Condition: Earthwork. Unknown. Site type/Period: Round Barrow? Bronze Age? Stone Circle? Prehistoric? Description type: Earthwork. Undated. Soil type: Loamy and silty surface water gley soils.

The RCAHM noted a circular bank of earth upon which stones had been placed 13.7m in diameter some 45m east of CAR 713E. Probably the remains of a barrow. The OS notes that it may have been destroyed.

Source: Bell L M/ FMW/29.03.89/: Round Barrow 1 comprises of a low earthwork situated in a forest clearing. The earthwork stands 0.5m high on the north side, and measures 0.5m by 0.4m across the interior. The circumference measures 27 paces. The west side of the earthwork is marked by three large stones, and one smaller stone embedded in the earthwork. Two of the stones stand 0.5m in height. The earthwork is covered by turf and low undergrowth, and surrounded by small deciduous trees and conifer seedlings. Round Barrow 11, is situated 12 paces from the forest track. The barrow stands 0.6m in height and is covered by turf and low undergrowth. There is a depression at the centre of the barrow measuring 2m by 1.7m in depth. The barrow measures 26 paces in circumference. It is surrounded by small deciduous trees and forestry.

The site of Round Barrow III, is in a clearing measuring 36 paces across west to east, and 36 paces across north to south. There was no visible evidence of the barrow. The ground surface is uneven and under a dense coverage of heather. There are a few deciduous trees on site. The clearing is surrounded by mature conifer trees.

The site of Round Barrow IV, is on the side of a clearing, west of a forest track. The site is covered by heather, and comprises of three large stones embedded in the ground, almost completely covered by undergrowth. Some brushwood was present on site. The site of Round Barrow V, is on verge, west of the forest track. The remains of the barrow measures 8 paces across. The surface is embedded with small stones. The site is partially covered by brushwood and sawn sections of timber. A tree has been felled to the

12

Report Produced On: 07/05/98 Page

CADW Scheduled Ancient Monument Record **SAM Visit Description Text**

SAM No: DE040(DEN)

SAM Name: Bryn Beddau Round Barrows

west of the site. A mound of gravel remains on the northern edge of the site. The trees to the west have been thinned in the past.

North of Round Barrow 1, the forest has been cleared felled, and the area is supporting deciduous saplings. A few conifers remain along the north side of the track. Gale damage has occurred in several areas of the forest within scheduled area, causing trees to have been uprooted or partially blown over. A large clearing has been created alongside the stream bed where trees have been felled. There was also some evidence of gale damage in this area. West of the forest track, the clearing measured 34 paces across, and 20 paces across on the east side. The stream bed has also been cleared of vegetation. Thinning has taken place in the past within scheduled area, where single rows of trees have been felled and the tree stumps left in situ. On the south west side of the scheduled area, a stone measuring 0.5m high and 0.3m by 0.5m across, lies embedded alongside a forest track. In the same area, there is a boulder on the south side of the forest track. A further area of forest has been clear felled on the edge of the scheduled area, around the boulder known as 'Maen Llwyd' the boulder stands approximately 1.6m high. The area around the boulder is covered by deciduous saplings.

A further round barrow lies north east of round barrow 1, outside the scheduled area. The barrow known as 'Bedd Emlyn', is sited on a ridge and is covered by moss and heather and a few conifer seedlings. The barrow comprises of a low circular earthwork measuring 0.5m in height. The centre of the barrow is marked by a depression measuring 6.3m across by 2m. A large stone lies embedded at the east end of the depression, and other stones lie embedded below the turf. The barrow is surrounded by a clear felled area of forest which has been replanted with conifer trees. (Bedd Emlyn - Since Scheduled - De 201)

Visit Date: 08/05/89

Visited By: Bell L M

Description Text:

(see FMW visit description 29/03/89

Visit Date: 26/10/90

Visited By: Bumham H B

Description Text:

Source: Revision of Scheduled Area./ 18/03/1991/: The scheduled area has been greatly reduced and now only the ground around the 6 known features remains scheduled. A small area on the extreme south has been scheduled to include the ground around 'Maen Llwyd' standing stone.

Visit Date: 15/06/95

Visited By: Bell L M

Description Text:

Round Barrow1 (Forestry Site B), lies under an even coverage of bilberry and mountain grass. Some brushwood noted on site. An oak tree is growing in the depression in the interior. The barrow is sited close to the forest edge in an area supporting mountain ash and silver birch.

Round Barrow 11 (Forestry Site C), lies under a generous coverage of bilberry and fem. Some brushwood noted on site. Young deciduous trees encroaching on south and south west side of barrow. A mountain ash tree is growing on the northern side of the barrow. The barrow is sited on the northern edge of a forestry plantation. An embankment of top soil has been placed along the woodland edge on the south side of the forest track. The site of Round Barrow 111 (Forestry Site D) remains as previously described, with a ground coverage of heather and bilberry. A few mountain ash saplings are supported within the clearing. A small stream crosses over the southern side of the clearing. Round Barrow V, (Forestry Site F). The site of the former barrow remains as previously described, and under a dense coverage of briars and vegetation at the forest edge. Round Barrow IV

CADW Scheduled Ancient Monument Record SAM Visit Description Text

SAM No: DE040(DEN)

SAM Name: Bryn Beddau Round Barrows

(Forestry Site E). The site of the former barrow lies under a coverage of bilberries, heather and turf, small conifer trees, and mountain ash sapplings. A small embankment of stone and top soil has been placed along the roadside. Maen Llwyd (Forestry Site G). The area of ground surrounding the stone has colonised with silver birch and ash, and the area is impenetrable at present.

Visit Date: 05/12/96

Visited By: Bell L M

Description Text:

Round Barrow I, (Forestry Site B). Mature trees surrounding the site have been felled to create a clearing around the barrow. The ground cover has been cut and cleared, and root stumps treated on site. A post has been positioned on the edge of the site for photo monitoring. A ground coverage of bilberry remains on site. The appearance of the site is much improved, and the stone features are readily definable on site.

Round Barrow II, (Forestry Site C) All scrub has been removed and sapling growth cut back from site.

Round Barrow III (Forestry Site D). A slight rise could be identified within the clearing under winter vegetation and part covering of snow. Some stone presence could also be detected below the surface covering of bilberry.

The site of Round Barrow IV (Forestry Site E). Scrub and rowan has been removed from site. Stone prominent on mound.

The site of Round Barrow V (Forestry Site F). As described on previous FMW visit. 'Maen Llwyd' (Forestry Site G). An area of approximately 10m has been clear felled from around the perimeter of the stone. Root stumps have been treated to deter growth.

Visit Date: 10/02/98

Visited By: Bell L M

Description Text:

Sites subject to Forestry Management Plan.

Round Barrow I (Forestry Site B.)

The bilberry has been sprayed back on site and the appearance of the barrow is much improved. All trees have been felled on site.

Round Barrow II. (Forestry Site C.)

Bilberry spraying has worked well on site. The earthwork now lies under an even coverage of moss and pine needles, and the site is much improved in appearance.

Round Barrow III. (Forestry Site D.)

Bilberry has been sprayed back on site, and a reduction in the vegetation has revealed the presence of three stones on site. One stone protrudes 0.2 M. out of the ground, and is sited six paces to the north of the other two stones, which are sited two paces apart on the north western side of the cleaning.

The site of Round Barrow IV. (Forestry Site E.)

Bilberry has been sprayed on site. A reduction in the vegetation has revealed a large horizontal stone on site.

The site of Round Barrow V. (Forestry Site F.)

Bilberry and bracken has been sprayed back. The site is largely bramble covered. Some saplings remain on site.

'Maen Llwyd '. (Forestry Site G.)

All birch and conifer regeneration has been removed. The clearing is now largely covered by turf and heather. The smaller stone on the northern side of the clearing remains intact. A further stone discovered on site. This lies 2 paces to the west N.W. of Maen Llwyd, and

CADW Scheduled Ancient Monument Record SAM Visit Description Text

SAM No: DE040(DEN)	SAM Name: Bryn Beddau Round Barrows
	measures 0.4 M. by 0.6.5 M. across. The stone is of ' river washed ' appearance.

Full Management Report - Internal Use SAM Information Section 1 (General Information)

SAM No:	DE040(DEN)	Al No: 3	File No: 0852	Schedule Ref: 9/0	0852/DE040(DEN)//R
SAM Name:	Bryn Beddau Ro	ound Barrows			
******	Traditional	Qualifier	NGR-X	NGR-Y	Scheduled:
NGR	SJ050528	0	305000	352800	Yes
,	1:50, 000	1:10, 000	1:2, 500	42.4.6.6.4	
Primary	116	SJ05SE	SJ0452		
Additional		SJ05SW	SJ0553		
	Unitary Authori	ity(UA):	Community:		
	Denbighshire		Clocaenog		
Area(Ha):	0.25	Primary Class:	Prehistoric Funerary	and Ritual	
- ,		Additional Class:			
Summary:					
· · · · · · · · · · · · · · · · · · ·	•				

Full Management Report - Internal Use SAM Information Section 1 (General Information)

SAM No: DE040(DEN) SAM Name: Bryn Beddau Round Barrows

Archaeological History:

Events

Name

Not Known

Date

15 Sept 1854

Sources:

Full excavation

Type

Descriptive text

Collection

AM107

Author

Roberts K

Year 1999

Title:

Other:

Type Photograph

Title:

Collection

AM107

Author

Year 1999 Roberts K

Other: KR 24/99 27-36

Type

Collection

Welsh Heritage Assets Survey Round 3

Author

Year Earwood C

1999

Title:

Type

Descriptive text

Collection

Author

Year

Photographic Record

Title:

23.8.24

Other:

Other:

2003 L. Ackroyd-Bell

Type

Photographic Record

Title:

Negs: 22 & 21

Collection

Author L Ackroyd-Bell Year

2003

Type

Other:

Author Roberts K Year 1999

Title:

AM7r

Collection

Other:

Other:

Type

Title:

Descriptive text

Descriptive text

Collection

AM7

Author

Year

Type

Descriptive text

Collection

Author

Year

Title:

AM7r

Other:

1990

Type

Descriptive text

Collection AM107

Author Bell L M

Burnham H B

Year 1989

Title:

Other:

Report Produced On:

03/06/2004

Page

2

Full Management Report - Internal Use SAM Information Section 1 (General Information)

SAM No: DE040(DEN)	SAM Name: Bryn Beddau Rour	nd Barrows	
Туре	Collection	Author	Year
Plan: sketch	AM107	Bell L M	1989
Fitle:		Other:	
Туре	Collection	Author	Year
Photograph	AM107	Bell L M	1989
Title:		Other:	
Туре	Collection	Author	Year
Photograph	AM107	Burnham H	B 1990
Title:		Other:	
Туре	Collection	Author	Year
Мар	1:10,000 / 1:2,500		
Title: Current Sched	uled Area	Other:	
Туре	Collection	Author	Year
Photograph			
Title:		Other:	
Туре	Collection	Author	Year
Descriptive text	CLwyd Arch Record		
Title:		Other:	
Туре	Collection	Author	Year
Descriptive text		E Davies	1929
Title: The Prehistorio	c & Roman Remains of Denbi	Other: pp 92-95	
Туре	Collection	Author	Year
Descriptive text	AM107	Bell L M	1995
Title:		Other:	., - 1111
Гуре	Collection	Author	Year
Plan: sketch	AM107	Bell L M	1995
Title:	4000	Other:	· · ·
Туре	Collection	Author	Year
Photograph	AM107	Bell L M	1995
Title:		Other:	
Туре	Collection	Author	Year
Descriptive text	SAM Management Plan	Rees S E	1995
Title: Internal Use O	nly	Other:	

Full Management Report - Internal Use SAM Information Section 1 (General Information)

SAM No: DE040(DEN)	SAM Name: Bryn Beddau Round	Barrows		
Type	Collection		Author	Year
Descriptive text	AM107		Bell L M	1996
Title:		Other:		
Туре	Collection		Author	Year
Descriptive text	AM 107		Ackroyd Bell L M	1998
Title:		Other:		
Туре	Collection		Author	Year
Descriptive text	AM 107		Ackroyd Bell L M	1998
Title:		Other:		
[⊤] ype	Collection		Author	Year
Descriptive text	Am107		Ackroyd Bell L M	2003
Title:		Other:		
Туре	Collection		Author	Year
Photographic Record	Am107		Ackroyd Bell LM	2003
Title:		Other:		
Туре	Collection		Author	Year
Aerial photograph	Aerial Monitoring Programme		RCAHMW	2000
Title:		Other: 20	000/5092-65	

Full Management Report - Internal Use SAM Information: Section 2 (Internal use only)

AM No: DE04	O(DEN)	SAM Nam	ne: Bryn Bedda	au Round Barrows		
08/05/1989 Visit Notes:	Bell LM		FMW	Routine	Stable	1 No
26/10/1990 Visit Notes:	Burnham F	łВ	IAM	Scheduling		No
15/06/1995 Visit Notes:	Beil LM		FMW	Routine	Stable	2 No
05/12/1996 Visit Notes:	Bell LM		FMW	Other	Improved	3 Yes
10/02/19 <u>9</u> 8 Visit Notes:	Bell LM		FMW	Routine	Stable	3 No
30/09/1999 Visit Notes:	Roberts K		IAM	Scheduling	Improved	No
09/12/2003 Visit Notes:	Ackroyd Be	ell L M	FMW	Routine	Improved	4

Full Management Report - Internal Use Archaeological Item Information

Section 1: General

Altitude(m): 340 Trust PRN: 100758 Endex PRN: 98845

Qualifier:

NGR-X:

NGR-Y:

0

305090

353100

Sitetype (FMW): Round barrow

Period General: Prehistoric

Specific: Bronze Age

Sitetype (Broad): Sitetype (Narrow):

Broad Class: Religious, Ritual and Funerary

Components:

Status: Scheduled Ancient Monument; Management Agreement - Forestry Commission

Form: Earthwork Condition: Fair

Proportion SCH: Complete Survival within SCH. Area: Some

Summary:

Section 2: Internal use only - A.I. Monitoring

Date Name

Office

Purpose

Condition

30/09/1999 Roberts K

IAM

Scheduling

Improved

Land Class On: Grassland / Heathland - Heathland; Other - Verge

Land Class Around: Woodland - Coniferous Plantation; Other - Thoroughfare

09/12/2003 Ackroyd Bell L M

FMW

Improved

Land Class On: Grassland / Heathland - Heathland; Other - Verge

Land Class Around: Woodland - Coniferous Plantation; Other - Thoroughfare

Full Management Report - Internal Use **Archaeological Item Information**

Section 1: General Al No: DE040B Al Name: Barrow B Altitude(m): 340 **Trust PRN: 98847 Endex PRN:** Qualifier: NGR-X: NGR-Y: 305090 353100 Sitetype (FMW): Round barrow Period General: Prehistoric Date: Specific: Bronze Age Sitetype (Broad): Sitetype (Narrow): **Broad Class:** Religious, Ritual and Funerary Components: Status: Scheduled Ancient Monument; Management Agreement - Forestry Commission Condition: Fair Form: Earthwork Proportion SCH: Complete Survival within SCH. Area: Some Summary: Section 2: Internal use only - A.I. Monitoring Date **Purpose** Name Office Condition 30/09/1999 Roberts K IAM Scheduling **Improved** Land Class On: Grassland / Heathland - Heathland Land Class Around: Woodland - Coniferous Plantation **Improved** 09/12/2003 Ackroyd Bell L M Land Class On: Grassland / Heathland - Heathland

Land Class Around: Woodland - Coniferous Plantation

Full Management Report - Internal Use Archaeological Item Information

Section 1: General

Al No: DE040C Al Name: Barrow C

Altitude(m): 340 Trust PRN: 100756 Endex PRN: 98848

Qualifier:

NGR-X:

NGR-Y:

n

305090

353100

Sitetype (FMW): Round barrow

Period General: Prehistoric

Specific: Bronze Age

Sitetype (Broad): Sitetype (Narrow):

Broad Class: Religious, Ritual and Funerary

Components:

Status: Scheduled Ancient Monument; Management Agreement - Forestry Commission

Form: Earthwork Condition: Good

Proportion SCH: Complete Survival within SCH. Area: Some

Summary:

Section 2: Internal use only - A.I. Monitoring

Date Name

Office

Purpose

Condition

30/09/1999 Roberts K

IAM

Scheduling

Improved

Land Class On: Grassland / Heathland - Heathland; Other - Verge

Land Class Around: Woodland - Coniferous Plantation; Other - Thoroughfare

09/12/2003 Ackroyd Bell L M

FMW

Improved

Land Class On: Grassland / Heathland - Heathland; Other - Verge

Land Class Around: Woodland - Coniferous Plantation; Other - Thoroughfare

Full Management Report - Internal Use SAM Visit Description Text

SAM No: DE040(DEN) SAM Name: Bryn Beddau Round Barrows

Visit Date: 29/03/1989

Visited By: Bell L M

Description Text:

Source: Clwyd Archaeological Record: Bryn Beddau Stone Circle. CAR 1679. Form/ Condition: Structure. Condition unknown. Site type/ Period: stone Circle. Prehistoric Desc. Type: Stone setting. Undated. Soil type: Loamy & silty podzolic soils.

Davies noted a stone circle here some 319m SSW of CAR 713B. Consisting of a circle of irregular stone some standing 48 paces in circumference with a boulder in the centre. This site is probably destroyed.

Bryn Beddau Barrow. CAR 711. Form/Condition: Earthwork. Intact. Site type/Period. Round Barrow. Bronze Age. Descriptive Type: Earthwork. Undated. Soil type: Loamy & silty surface water gley soils.

The remains of a barrow now consisting of a circular low wide bank 7m in diameter 2.5m wide, 0.5m high. Preserved in a clearing in the forest

Bryn Beddau Barrow. CAR 712. Form/ Condition: Earthwork. Intact. Site type/ Period. Round Barrow. Bronze Age. Descriptive type: Mound. Undated. Soil type: Loamy & silty podzolic soils. Heather covered cairn 10m in diameter 0.7m high, preserved in a forest clearing.

Bryn Beddau Barrow. CAR 713. Form/Condition: Structure. Unknown. Site type/Period: Round Barrow? Bronze Age? Desc. type: Stone setting. Undated. Soil type: Loamy & silty podzolic soils. Davies noted a stone circle here composing 12 biggish stones about 4.5m in diameter. Now consists of a scatter of small and large stones, many uprooted. Probable remains of cairn.

Bryn Beddau Barrow B CAR 714. Form/ Condition: Structure. Destroyed. Site type/ Period: Stone Circle? Prehistoric? Round Barrow/ Bronze Age? Desc. typ: Documented only. Undated. Soil type: Loamy & silty water gley soils.

Davies noted two stone circles about 10m in diameter, 250 paces SW of CAR 713F. This area has since been afforested as they have presumably been destroyed, possibly remains of barrows.

Bryn Beddau Barrow. CAR 715. Form/ Condition: Earthwork. Unknown. Site type/Period: Round Barrow? Bronze Age? Stone Circle? Prehistoric? Description type: Earthwork. Undated. Soil type: Loamy and silty surface water gley soils.

The RCAHM noted a circular bank of earth upon which stones had been placed 13.7m in diameter some 45m east of CAR 713E. Probably the remains of a barrow. The OS notes that it may have been destroyed.

Source: Bell L M/ FMW/29.03.89/: Round Barrow 1 comprises of a low earthwork situated in a forest clearing. The earthwork stands 0.5m high on the north side, and measures 0.5m by 0.4m across the interior. The circumference measures 27 paces. The west side of the earthwork is marked by three large stones, and one smaller stone embedded in the earthwork. Two of the stones stand 0.5m in height. The earthwork is covered by turf and low undergrowth, and surrounded by small deciduous trees and conifer seedlings. Round Barrow 11, is situated 12 paces from the forest track. The barrow stands 0.6m in height and is covered by turf and low undergrowth. There is a depression at the centre of the barrow measuring 2m by 1.7m in depth. The barrow measures 26 paces in circumference. It is surrounded by small deciduous trees and forestry.

The site of Round Barrow III, is in a clearing measuring 36 paces across west to east, and 36 paces across north to south. There was no visible evidence of the barrow. The ground surface is uneven and under a dense coverage of heather. There are a few deciduous trees on site. The clearing is surrounded by mature conifer trees.

The site of Round Barrow IV, is on the side of a clearing, west of a forest track. The site is covered by heather, and comprises of three large stones embedded in the ground, almost completely covered by undergrowth. Some brushwood was present on site. The site of Round Barrow V, is on verge, west of the forest track. The remains of the barrow measures 8 paces across. The surface is embedded with small stones. The site is partially covered

Report Produced On: 03/06/2004

Full Management Report - Internal Use **SAM Visit Description Text**

SAM No: DE040(DEN)

SAM Name: Bryn Beddau Round Barrows

by brushwood and sawn sections of timber. A tree has been felled to the west of the site. A mound of gravel remains on the northern edge of the site. The trees to the west have been thinned in the past.

North of Round Barrow 1, the forest has been cleared felled, and the area is supporting deciduous saplings. A few conifers remain along the north side of the track. Gale damage has occurred in several areas of the forest within scheduled area, causing trees to have been uprooted or partially blown over. A large clearing has been created alongside the stream bed where trees have been felled. There was also some evidence of gale damage in this area. West of the forest track, the clearing measured 34 paces across, and 20 paces across on the east side. The stream bed has also been cleared of vegetation. Thinning has taken place in the past within scheduled area, where single rows of trees have been felled and the tree stumps left in situ. On the south west side of the scheduled area, a stone measuring 0.5m high and 0.3m by 0.5m across, lies embedded alongside a forest track. In the same area, there is a boulder on the south side of the forest track. A further area of forest has been clear felled on the edge of the scheduled area, around the boulder known as 'Maen Llwyd' the boulder stands approximately 1.6m high. The area around the boulder is covered by deciduous saplings.

A further round barrow lies north east of round barrow 1, outside the scheduled area. The barrow known as 'Bedd Emlyn', is sited on a ridge and is covered by moss and heather and a few conifer seedlings. The barrow comprises of a low circular earthwork measuring 0.5m in height. The centre of the barrow is marked by a depression measuring 6.3m across by 2m. A large stone lies embedded at the east end of the depression, and other stones lie embedded below the turf. The barrow is surrounded by a clear felled area of forest which has been replanted with conifer trees. (Bedd Emlyn - Since Scheduled - De 201)

Visit Date: 08/05/1989

Visited By: Bell L M

Description Text:

(see FMW visit description 29/03/89

Visit Date: 26/10/1990

Visited By: Burnham H B

Description Text:

Source: Revision of Scheduled Area./ 18/03/1991/: The scheduled area has been greatly reduced and now only the ground around the 6 known features remains scheduled. A small area on the extreme south has been scheduled to include the ground around 'Maen Llwyd'

standing stone.

Visit Date: 15/06/1995

Visited By: Bell L M

Description Text:

Round Barrow1 (Forestry Site B), lies under an even coverage of bilberry and mountain grass. Some brushwood noted on site. An oak tree is growing in the depression in the interior. The barrow is sited close to the forest edge in an area supporting mountain ash and silver birch.

Round Barrow 11 (Forestry Site C), lies under a generous coverage of bilberry and fern. Some brushwood noted on site. Young deciduous trees encroaching on south and south west side of barrow. A mountain ash tree is growing on the northern side of the barrow. The barrow is sited on the northern edge of a forestry plantation. An embankment of top soil has been placed along the woodland edge on the south side of the forest track. The site of Round Barrow 111 (Forestry Site D) remains as previously described, with a ground coverage of heather and bilberry. A few mountain ash saplings are supported within the clearing. A small stream crosses over the southern side of the clearing. Round Barrow V,

Full Management Report - Internal Use SAM Visit Description Text

SAM No: DE040(DEN)

SAM Name: Bryn Beddau Round Barrows

(Forestry Site F). The site of the former barrow remains as previously described, and under a dense coverage of briars and vegetation at the forest edge. Round Barrow IV (Forestry Site E). The site of the former barrow lies under a coverage of bilberries, heather and turf, small conifer trees, and mountain ash sapplings. A small embankment of stone and top soil has been placed along the roadside. Maen Llwyd (Forestry Site G). The area of ground surrounding the stone has colonised with silver birch and ash, and the area is impenetrable at present.

Visit Date: 05/12/1996

Visited By: Bell L M

Description Text:

Round Barrow I, (Forestry Site B). Mature trees surrounding the site have been felled to create a clearing around the barrow. The ground cover has been cut and cleared, and root stumps treated on site. A post has been positioned on the edge of the site for photo monitoring. A ground coverage of bilberry remains on site. The appearance of the site is much improved, and the stone features are readily definable on site.

Round Barrow II, (Forestry Site C) All scrub has been removed and sapling growth cut back from site.

Round Barrow III (Forestry Site D). A slight rise could be identified within the clearing under winter vegetation and part covering of snow. Some stone presence could also be detected below the surface covering of bilberry.

The site of Round Barrow IV (Forestry Site E). Scrub and rowan has been removed from site. Stone prominent on mound.

The site of Round Barrow V (Forestry Site F). As described on previous FMW visit. 'Maen Llwyd' (Forestry Site G). An area of approximately 10m has been clear felled from around the perimeter of the stone. Root stumps have been treated to deter growth.

Visit Date: 10/02/1998

Visited By: Bell L M

Description Text:

Sites subject to Forestry Management Plan.

Round Barrow I (Forestry Site B.)

The bilberry has been sprayed back on site and the appearance of the barrow is much improved. All trees have been felled on site.

Round Barrow II. (Forestry Site C.)

Bilberry spraying has worked well on site. The earthwork now lies under an even coverage of moss and pine needles, and the site is much improved in appearance.

Round Barrow III. (Forestry Site D.)

Bilberry has been sprayed back on site, and a reduction in the vegetation has revealed the presence of three stones on site. One stone protrudes 0.2 M. out of the ground, and is sited six paces to the north of the other two stones, which are sited two paces apart on the north western side of the clearing.

The site of Round Barrow IV. (Forestry Site E.)

Bilberry has been sprayed on site. A reduction in the vegetation has revealed a large horizontal stone on site.

The site of Round Barrow V. (Forestry Site F.)

Bilberry and bracken has been sprayed back. The site is largely bramble covered. Some saplings remain on site.

' Maen Llwyd '. (Forestry Site G.)

Full Management Report - Internal Use SAM Visit Description Text

SAM No: DE040(DEN)

SAM Name: Bryn Beddau Round Barrows

All birch and conifer regeneration has been removed. The clearing is now largely covered by turf and heather. The smaller stone on the northern side of the clearing remains intact. A further stone discovered on site. This lies 2 paces to the west N.W. of Maen Llwyd, and measures 0.4 M. by 0.6.5 M. across. The stone is of 'river washed' appearance.

Visit Date: 30/09/1999

Visited By: Roberts K

Description Text:

The Bryn Beddau round barrows were originally scheduled as a large area within which there were known to be a number of barrows. In 1990 this was reduced to six circles centred on known archaeological features - one standing stone (Maen Llwyd) and five barrows.

Α	Round barrow	SJ 0480 5237
В	Round barrow	SJ 0493 5289
С	Round barrow	SJ 0498 5277
D	Round barrow	SJ 0505 5297
Ε	Round barrow	SJ 0510 5310
F	Maen Llwyd Stone	SJ 050 528

Not all the locations scheduled under DE 040 demonstrate physical evidence for round barrows. Some are "site of" locations where finds have been recovered in the past. One could have been a mis-identification of a shooting butt.

Confusion regarding what sites exist and where they are led the Cadw warden, Mrs Lorna Ackroyd Bell to recommend during her 1998 visit that the trees and undergrowth be cleared from the scheduled areas, in order to clarify what remains are present and their condition. The Forest Enterprise responded by removing the young saplings growing on the sites followed by spraying to remove bilberry and heather. The scheduled areas are now visible as small cleared areas within the forestry.

The area of forestry containing DE 040 was visited by archaeologists in 1998 as part of the FE Welsh Heritage Assets survey. It also fell within the area investigated by the CPAT Funerary and Ritual Monument Survey of Denbighshire and East Conwy. Both surveys concluded that there was a need to revise the present site schedule to reflect the condition of the remains.

Since their discovery the barrows have been assigned a bewildering array of different numbers and labels. For the purposes of this discussion the Archaeological Item letters will be used (A, B, C etc) with the scheduled areas indicated on the Cadw SAM maps given in brackets afterwards.

Barrows B (d), D (c) and E (b) demonstrate physical remains of round barrows, in varying states of survival. All three will remain scheduled as three archaeological items in a single SAM record (now renamed archaeological items A, B and C respectively within this (DE040) record).

Archaeological Item A is listed on the SAM record as a barrow but refers to the location of Maen Lwyd, the standing stone. This will remain as a scheduled site but has now been given a separate SAM number (DE255).

Archaeological Item C (e) records a location cut by a forestry road where records indicate that a burial was found sometime in the 1960s. Today there is no evidence for a barrow

Report Produced On: 03/06/2004 Page 4

Full Management Report - Internal Use **SAM Visit Description Text**

SAM No: DE040(DEN)

SAM Name: Bryn Beddau Round Barrows

present at the location and it is proposed that it be de-scheduled.

It is not clear what Archaeological Item F (a) refers to since it only has a 6 figure grid reference. It is possible that it relates to the stone circle which has now been given its own schedule record (DE245).

In addition to the known prehistoric features which lie within the original area defined as DE040 there are a series of shooting butts, one of the most obvious of these lies just a short distance south of the barrow recorded at SJ 0510 5310 at NGR SJ 0515 5306. It is possible that this feature may have been mistaken for a barrow in the past resulting in some additional confusion.

In addition to these scheduled locations there are two other sites which have been scheduled independently of DE 040, a barrow at Bedd Emlyn (DE201) and a stone circle (DE245).

Visit Date: 09/12/2003

Visited By: Bell L M

Description Text:

De 40 A. The cairn lies under coverage of moss and turf. A number of stones are evident embedded in the ground. Selective felling has taken place in the surrounding forestry. All scrub and undergrowth has been removed from site.

De 40 B. The cairn is preserved in a forest clearing and lies under coverage of heather, turf and low herbage. The site is free of undergrowth and scrub.

De 40 C. The site is free of scrub and undergrowth, and lies under coverage of turf and low herbage. A number of large stones are embedded in the turf.

Full Management Report - Internal Use SAM Archaeological Item Description Text

SAM No: DE040(DEN) SAM Name: Bryn Beddau Round Barrows

Item No: DE040A Item Name: Barrow A

Visit Date: 30/09/1999 Visited By: Roberts K

Description Text: This cairn lies in a cleared area directly to the west of a forestry track. The ground here is

uneven and there is evidence for a quantity of stone being present beneath the surface. One large stone is visible above ground. There are no signs that this area has ever had trees planted on it so it should be in the same state as it was when it was scheduled.

Previous descriptions of this barrow by the Cadw warden can be found under the Visit Text

entries in this record.

Item No: DE040B Item Name: Barrow B

Visit Date: 30/09/1999 Visited By: Roberts K

Description Text: This cairn measures c. 10m and stands up to 0.7m high. It survives as a low ring of stony

material from which a number of large stones protrude.

The cairn has been cleared of much vegetation cover including young saplings following the

visit of the Cadw warden in 1998 although I noted that they are beginning to take hold once

again.

Item No: DE040C Item Name: Barrow C

Visit Date: 30/09/1999 Visited By: Roberts K

Description Text: Cairn surviving as a low circular bank 7m in diameter and 2.5m wide which stands to a

maximum height of 0.5m. The circumference was originally recorded as measuring 27 paces. The earthwork is mostly turf covered but on the west side there are three stones visible sticking out of the ground. Two of these stones are c. 0.5m high. An early

photograph of this site exists in the file showing the site in an open heathland which existed

here before the forest was planted.

Today the cairn is in a small clear area close to the forestry road. The Forest Enterprise have recently removed vegetation from the site including young saplings in response to a request from the area warden Mrs Lorna Ackroyd Bell. The undergrowth has also been sprayed back. Although still covered by some vegetation it is clear that there are a number

of stones present just beneath the surface suggesting that the cairn could be in reasonably

good condition.