# 1042

# Medieval & Post - Medieval Mills Scheduling Enhancement 2011-12

Part 01: Report & Gazetteer





Ymddiriedolaeth Archaeolegol Gwynedd Gwynedd Archaeological Trust

# Medieval & Post - Medieval Mills Scheduling Enhancement 2011-12

# Part 01: Report & Gazetteer

Project No. G2156

Report No. 1042

Prepared for: Cadw

April 2012

Written by: Robert Evans & Adele Burnett

Illustrations by: Adele Burnett

Cover Image: Llanengen Windmill (site 21)

Cyhoeddwyd gan Ymddiriedolaeth Achaeolegol Gwynedd Ymddiriedolaeth Archaeolegol Gwynedd Craig Beuno, Ffordd y Garth, Bangor, Gwynedd, LL57 2RT

Published by Gwynedd Archaeological Trust Gwynedd Archaeological Trust Craig Beuno, Garth Road, Bangor, Gwynedd, LL57 2RT

> Cadeiryddes/Chair - Yr Athro/Professor Nancy Edwards, B.A., PhD, F.S.A. Prif Archaeolegydd/Chief Archaeologist - Andrew Davidson, B.A., M.I.F.A.

# Contents

Summary	1
Introduction	1
Methodology	2
<ul> <li>2.1 Desk Top Study: HER, RCAHMW &amp; 25" County Series Map Search</li> <li>2.2 Desk Top Study: Historical Background &amp; Sources</li> <li>2.3 Desk Study: Categorisation</li> <li>2.4 Fieldwork</li> <li>2.5 Report</li> </ul>	2 2 5 7 7
The Technological Background	8
<ul> <li>3.1 Water Mills: Water Supply</li> <li>3.2 Water Mill Technology: Corn Mills</li> <li>3.3 Water Mill Technology: Fulling Mills</li> <li>3.4 Water Mill Technology: Other Water Mills</li> <li>3.5 Windmills</li> <li>3.6 Associated Features</li> </ul>	8 9 10 11 11 12
Survey Results	13
Discussion	14
Conclusion	15
Bibliography	16
<ul><li>7.1 Primary Sources</li><li>7.2 Secondary Sources</li></ul>	16 16

# Appendix I

The Gazetteer

# Appendix II

Scheduling Criteria

# THE MEDIEVAL AND POST-MEDIEVAL MILLS OF CAERNARVONSHIRE PART 1: REPORT AND GAZETTEER

## Summary

Gwynedd Archaeological Trust (GAT) has been commissioned by Cadw to identify the medieval and post-medieval sites of mills in Caernarvonshire, to assess their condition and, where appropriate, to recommend sites for Scheduling. The project has identified 486 mill or potential mill sites, through archive, cartographic and documentary research. Those sites showing potential as sites suitable for Scheduling were visited in the field. These sites vary in date from the medieval period through to the 19<sup>th</sup> century, and consist of a variety of site types and technologies. A database was created recording each of the mill sites individually with a unique site number. It is clear from the work carried out on this project that the quantity of data and potential for research on Caernarvonshire mills is vast. There are undoubtedly more mills of interest, and perhaps of Schedulable quality in Caernarvonshire and these can only be assessed after further documentary research and field work. Nine sites were identified that were considered worthy of Scheduling as Ancient Monuments, and a further six were considered to have some potential for Scheduling.

# **1. INTRODUCTION**

Gwynedd Archaeological Trust (GAT) has been commissioned to identify the medieval and post-medieval sites of mills in Caernarvonshire, to assess their condition and, where appropriate, to recommend sites for Scheduling. This was to be based on criteria laid down by Cadw, and this is noted in Appendix 2, and a database of all known mill sites was to be created. The project is funded by grant-aid from Cadw. Although there are a variety of mill types in Caernarvonshire, the project focused on mills that ground human and animal foodstuffs, such as corn mills, but also gorse and clover mills, and on fulling mills.

The importance of mills to the medieval and post-medieval economies in Wales is hard to over stress; grain formed both the main source of food for people and was an important source of food for animals. However, grain as harvested from the field cannot be digested and has to be crushed and ground before it can be incorporated into the human or animal diet. The earliest methods used to cope with this were hand querns but these were very labour intensive, limiting the quantities of grain that could be utilised. The introduction of the water-powered corn mill produced widespread changes by releasing labour, by increasing the supply of ground grain and by increasing the demand for improved roads and transport.

The use of water power was also used to drive fulling mills, or *pandai* (singular *pandy*) in Welsh. These contributed to the production of cloth by soaking and beating the woven material, to clean the fabric and consolidate the texture (Jack 1981, 70). Before the process was mechanised in the Middle Ages it had been a laborious task, carried out

using hands and feet (Parkinson 1984, 426). The introduction of the fulling mill therefore contributed to the expansion of the industry in Wales.

It was possible for mills to change function, due to changing economic circumstances favouring one type of mill over another and a number of corn mill sites are known to have become fulling and weaving mills in the later centuries. Pandy/Hafod y Wern fulling mill (PRN 9599; Figs 5-7; Plates 15, 16, 17 and 18), consisting of a main mill building, a small barn, a kiln and a large system of ditches forming the water management, was converted from a water corn mill to a fulling mill in 1748 (Walters 2000).

Despite the importance of mills to the medieval and post-medieval economies, there are many gaps in our knowledge. Documents reveal that both water and wind powered corn mills had spread widely through Wales by the 14th century, but we do not know when the technology first arrived, nor do we know very much about its development. Some information about their ownership and management can be found in archived accounts and other documents. In the 13th century, for example, most corn mills belonged to the Crown (Wiliam 1986, 26) but in later centuries many were owned by the estates and tenants were required to take their corn there for grinding (Parkinson 1990, 51). Some were also owned by the Church. We also know that fulling mills were in operation in medieval Wales but increased in value in the 18th and 19th centuries, expanding and involving all stages of cloth production. The information about fulling mills gained from documentary sources however is, likewise, limited.

The archaeological remains of mills therefore provide the greatest potential to increase our knowledge of these issues, and the identification, assessment and preservation of these sites is thus of the greatest importance.

# 2. METHODOLOGY

# 2.1 Desktop Study: HER, RCAHMW and 25inch County Series Map Search

The Gwynedd Historic Environment Record (HER) and Royal Commission on the Ancient and Historic Monuments of Wales (RCAHMW) data, using the *Coflein* online database, were queried to produce a list of known mill sites in Caernarvonshire. These included information from a significant quantity of work carried out by W.J. Crompton for the RCAHMW on mills in Llyn in 2010 and 2011. The Ordnance Survey 2<sup>nd</sup> edition 25inch County Series Map of Caernarvonshire, or 1:10 560 2<sup>nd</sup> edition maps where this is the only available information, were then examined in order to identify mill sites, or potential mill sites, that were not yet present in the HER or RCAHMW records. In addition to those named mills, the search relied heavily on the use of place name evidence and the following are the principal place names sought during the examination:

Argae – Dam Deintur – Tenter (usually found in Cae Deintur, refering to the stretching of cloth after fulling) Factory – refers to a developed fulling mill site, which carries out spinning, weaving and/or rolling Malu (occasionally found in Cae Malu) – to grind Melin – Mill Melin dwr – Water mill Melin eithin – Gorse mill Melin wvnt – Wind mill Odyn – Kiln (can refer to Lime kilns (odyn calch), but also to corn drying kilns) Olwyn – wheel (rarely used as a place name) Pandy – Fulling mill (*Pan* meaning to full, and *ty* meaning house) Pynfarch – Mill Pond Rhewyn – Leat Sluice Weir

# 2.2 Desktop Study: Historical Background and Sources

The importance of mills within the medieval economy means that they are included within medieval extents and accounts. The Extent of 1284 (Seebohm 1895), and the Extent of the Lands of the See of Bangor in 1306 (Ellis 1838, 93-115) provide additional evidence. In 1282 there were about 24 mills that belonged to the crown, and it is the survey of some of his possessions in 1335, which later became known as the *Record of Caernarfon* that provides the best evidence for Caernarfonshire mills, particularly in the commotes of Dinllaen and Cymydmaen, and milling in the 14<sup>th</sup> century (William 1986, 27). Money spent on the maintenance and construction of Royal mills is specified in account rolls (Lewis 1922, 256-75; Griffiths 1937, 50-70). Later accounts and extents of escheat lands provide additional evidence, and from later medieval times until the 17<sup>th</sup> century court rolls are a valuable source (Lewis and Davies 1954).

The medieval documents provide the name and approximate location of the mill (for example the commote or township in which it lies may be specified), along with details of its tenurial status, but the exact location is not defined, making the mills difficult to identify on the ground. Later documentation therefore has to be used to locate the site of the mills. The best sources are the estate manuscripts housed in the national and local archive repositories, which include rentals, leases, and most importantly maps. Evidence from the latter includes mills still operational in the 18th century, and the sites of former mills retained in place-name evidence. Many of the mills identified in this report are of post-medieval date, and estate manuscript collections have been of particular use in identifying the origins of these as well as giving further evidence of mills of medieval origin. These included the major estates of Glynllifon, Penrhyn, Vaynol, Nanhoron, Cefn Amwlch and Madryn. Good 18<sup>th</sup> century map evidence was uncovered for Pontfaen Mill, Llanfaglan (Gwynedd Archives XM/Maps/437/1) belonging to the Rector of Llandwrog, and Melin Llanwnda from the Garnons Estate Papers (Gwynedd Archives XM/Maps/437/11), which was otherwise only known to be a mill of 19<sup>th</sup> century date. A particularly informative mid 18<sup>th</sup> century plan of Seiont Mill, Caernarfon was identified within the town Corporation papers (Gwynedd Archives X/Vaynol 7417), and a detailed plan of the layout of Bodfean Mill dating to 1838 was identified in the Glynllifon papers, and indicated as having been present in 1773 (Gwynedd Archives XD2/6262,7833). A detailed plan of an unidentified mill was identified within the Glynllifon Archives which shows the detailed workings of an 18<sup>th</sup> century watermill (Gwynedd Archives XD2A/1631). The maps often depict the mill and water management systems in some detail, as the mills could form an important economic element of the estates. Tithe Maps and their accompanying apportionments, which cover almost all Caernarfonshire parishes between 1838 and 1850 have been a useful source for information about the mills, giving the landholder, occupier and extent of the mill holding of each mill at that time. These include those owned by smaller scale landowners, where estate papers are not thought to exist. Solicitors' papers also contained valuable material, including the Poole and Porth vr Aur collections. Mill Account Books survive from the late 19<sup>th</sup> century for Clennau and Llanwnda mills (Bangor MSS 0222). Late 19<sup>th</sup> century Sale Catalogues, documenting the breaking up of some of the landed estates, has proved to be a very useful resource. These include Felin Cerrig, Llanllyfni (Gwynedd Archives XM 755/1), and Bontnewydd Mill, sold in 1865 following insolvency (Bangor Archives JB63). The first and second edition Ordnance Survey maps of 25 inch to the mile dating from about 1888 to 1901 have been extensively used in this study, both for place names (see note on place names above), and for the evidence provided for the water management systems. They form the first fully detailed mapping of those mills still present in the landscape by that time. A full list of manuscript sources used is given in the bibliography, and includes collections at University of Wales, Bangor; National Library of Wales and Gwynedd Archives, Caernarfon.

Secondary literature sources are specified when used, and listed in the bibliography. Principal sources for the technology and economic history of medieval mills are *The Mills of Medieval England*, (Holt 1988), *Medieval England: Towns Commerce and Crafts 1086 – 1348* (Miller and Hatcher 1995), and for Wales one of the best sources

remains South Wales and the March 1284-1415: A social and agrarian study (Rees 1924). The origins of water power are discussed in *Millstone and Hammer* (Lewis 1997), and the development of the technology in The water-powered corn mills of England and Wales, and the Isle of Man: a Preliminary account of their development (Jones 1968) and more recently in Water and Wind Power (Watts 2000). Woollen mills are discussed in The Welsh Woollen Industry (Jenkins 1968). Detailed studies concerning medieval mills in north Wales are few, but include The Corn Mills of Llyn in the Fourteenth Century (Wiliam 1986), and works by Tucker describing medieval mills in north-east Wales. The mills journal *Melin*, which commenced publication in 1985 is of particular importance in the study of Welsh Mills, and has been extensively referenced in this study, along with articles from national and regional archaeological journals, such as Archaeologia Cambrensis and the Transactions of the Caernarfonshire Historical Society. Edmund Hyde-Hall in his Description of Caernarfonshire (1809-1811) notes mills within each parish at that time, which provides a valuable source for the location of mills at the turn of the 19<sup>th</sup> century, and also the general location of mills that had been lost by that time. The post-medieval history of Felin Faesog, Clynnog, has been discussed in detail by Sophia Pari-Jones in Echoes from a Water Wheel (2011).

## 2.3 Desktop Study: Categorisation

A total of 486 mill sites and potential mill sites were identified. The sites were examined on the Ordnance Survey 1<sup>st</sup>, 2<sup>nd</sup> and 3<sup>rd</sup> edition maps, recent aerial photographs and the 2011 Ordnance Survey Mastermap Digital Map in order to establish the current condition of the sites and to determine which may be suitable for Scheduling, based on the following Scheduling Criteria provided by Rick Turner, Cadw:

### Horse-powered mills

Any example of a horse-powered mill considered to date from pre-1750 should be recommended for scheduling. The use of horse gins in association with agricultural buildings will almost certainly post-date 1750.

#### **Windmills**

Any well-preserved windmill mound or cropmark showing a post-mill setting should be recommended for scheduling. In most cases, tower mills will be listed. Scheduling can be applied to derelict towers especially if they stand on earlier mounds.

#### Tidal mills

Tidal mills have very local distributions, and GAT have already undertaken a study on surviving examples on Anglesey. At other sites such as Carew, the mill building and dam are listed and the pond area is scheduled. Any additional examples should be considered for scheduling.

# Watermills

This is by far the largest category and can be broken down into different types of location/current usage.

1. Relict mill sites with evidence for their water power systems.

- 2. Mill buildings in use but retaining their relict power systems.
- 3. Mill buildings and their power systems both remain in use.

4. Mill buildings which survive but evidence for their power systems have been lost or buried.

Only the first two types could be considered for scheduling. Having broken this class down into the four types, it was possible to apply the SoS's criteria to those in types 1 and 2;

*Period:* All sites identifiable on the 1<sup>st</sup> edition OS, earlier maps or documents, which use a pre-1750 level of technology.

*Rarity:* This is not a rare category so target well-preserved examples which portray 'the typical and commonplace'.

*Documentation:* A rapid search method based on 1st edition OS and modern aerial photographs was applied in all areas, so evidence for documentation beyond this was looked for. Special examples might be presence on pre-1750 estate maps or disputes over water rights in specific catchments, where the documents enhance the physical evidence.

*Group Value*: This applies particularly to type 2, where the mill may be listed and the power system could potentially be Scheduled, e.g. as at St David's. This could also apply to the direct association with a manorial complex or within a village where there are other designated assets.

*Survival/condition:* This would need to be high both in the horizontal extent and in the vertical standing.

*Fragility/Vulnerability:* Probably not a very important criteria unless some immediate threats are shown.

*Diversity:* Not particularly relevant as the class of sites is well-defined. *Potential:* Probably applies best to sites suspected of early abandonment or use of unusual types of or primitive waterwheels.

The mill buildings tended to be only one component of a complex that could include ponds, leats, kilns, and other associated features, including surviving mill machinery. It was therefore necessary to consider all associated features as potentially part of the Scheduled area at each site (White 2008, 73). Descriptions in the HER and on Coflein were also consulted for the sites already present in these databases. Based on the desktop survey, the sites were placed into categories:

1 to 3 – Category 1 being sites with the highest potential.

4 – Not a contender: no longer a mill and no associated features present OR never was a mill site OR an industrial site OR already Scheduled.

5 – Needs further investigation: might be a good contender but the maps and aerial photographs do not provide enough information to place the site into a category OR it is a RCAHMW or HER site with a wrong (or dubious) NGR.

6 - Needs further investigation: may not be a mill related site.

7 - Forms part of another mill site: a feature that is or probably is part of another mill site.

**8** - Good but not suitable for Scheduling: a good site but not schedulable e.g. it is an intact building and therefore Listing is more appropriate OR it is already Listed.

# 2.4 Fieldwork

The desktop study identified sites that could potentially conform to the Scheduling criteria. Most of these sites fell into category 1, sometimes category 2. A sample of category 5 sites was also visited in order to assess the potential of this category. These sites were visited over a period of eight days between January and March 2012. The mills, associated buildings and water management systems were examined in the field. A photographic record of the mills was created and they were fully described on GAT pro forma designed for the purpose, based on the Scheduling criteria provided by Cadw. The information collected was entered onto a mills database which contains the bulk of the information related to this study.

# 2.5 Report

Once the fieldwork was complete, the results were drawn together to form the subject of this report.

The categories that were created as a result of the desktop study were updated in light of the fieldwork and to make them appropriate for appropriate Scheduling recommendations and also for integration into the Gwynedd HER.

The Scheduling recommendations take account of the views expressed by Peter White about the importance of Mill Sites with surviving relict technology and water management systems in mills dating to prior to the replacement of water power technology (White 2008).

# 3. THE TECHNOLOGICAL BACKGROUND

# 3.1 Water Mills: Water Supply

Water was used to power both corn and fulling mills. The first requirement for a water mill is a regular supply of water that can be carefully controlled to ensure the correct amount reaches the wheel at the appropriate time. Too little water and the mill cannot generate sufficient power, whereas if the water supply is poorly controlled flooding can occur, and it was not unknown for mills to be completely destroyed (Parkinson 1990, 43). Although it was possible to site a mill directly upon a river, it was more usual to build a weir across the river which would direct water down a leat, often known as a mill race, and into a mill pond where it would be stored. Sluice gates were used to control the supply of water to the pond and from the pond to the mill, and overflow leats were dug from the pond back to the stream. A further leat, usually known as a tail race, carried the water from the wheel back into the river. These water systems required considerable planning and construction and can often still be seen as prominent features of the landscapes surrounding mill sites.

The form of the water systems depended on a number of factors, including the path of the river and the local topography. As a result, significant variations in the length and construction of leats and mill ponds and the location of mills in relation to the water sources can be seen. Some mill races were relatively short, carrying water a few metres from river to mill pond. Others extended quite a distance across the landscape, such as the mill race of Felin Rhydhir (Figs 18-22; PRN 34291), near Efailnewydd, which reached 1.7km in length. Variations can also be seen in the length of tail races; Melin Bodwrdda (PRN 34233), near Aberdaron, was situated so close to the Afon Daron that the water leaving the waterwheel almost ran straight into the river. Mills were often placed near a bend in the river, so that leats took and returned the river's water in a roughly straight line (Watts 2002, 127) but occasionally the millers took advantage of other natural phenomena. The corn mill at Melin v Coed (PRN 34583), a village near Llanrwst, is situated between two rivers which meet further downstream. The mill race takes the water from one river and deposits it in the other just before they meet. Occasionally more unusual water systems were required in order to provide enough water to turn a wheel. Melin Madryn corn mill (PRN 34301), to the east of Tudweiliog, appears to have had problems with water supply since the site had two mill ponds fed with water from a number of sources, including the tail race of another mill (Crompton 2010).

The use of a leat and mill pond allowed not only better control of water but also a head of water so that overshot water wheels could be used. The machinery of a vertical mill would consist of an undershot or overshot wheel; in the former the water passed under the wheel and turned it using kinetic energy, whilst in the latter, which was much more efficient, it was the weight of the water that turned the wheel. Examples of both can be found in Caernarvonshire. The mill race to Hen-bandy (Figs 23-25; PRN 34441), a small fulling mill situated in relatively flat, wet lowland, to the north-west of Llanllyfni, carried water from the Afon Llyfni to an undershot wheel on the south-eastern side of the

building (Plates 11 and 12). The timber remnants of the overshot at Felin Forgan (Figs 26-29; PRN 34463), near Groeslon, are still present, although they have fallen slightly from their original position (Plate 13).

# 3.2 Watermill Technology: Corn Mills

Corn mill water wheels can be erected, and subsequently driven, in either the vertical or the horizontal planes. The latter is often considered the more primitive, and drives a vertical shaft that turns the millstone, with no gearing involved. The vertical wheel requires more water, but is capable of producing more power. Gearing is required to convert the power from the horizontal axle into the vertical spindle that drives the mill stone. The horizontal wheel was invented first, possibly near Byzantium, and the vertical wheel shortly after (by 240 BC) at Alexandria (Lewis 1997, 122). The invention spread west during the first century BC, and was probably introduced into Britain by the Romans (Watts 2000, 7). The distribution of surviving horizontal mills is largely confined to Ireland and the Scottish Islands, but archaeological evidence suggests they may have been more widely spread.

No certain water wheels have been identified in Roman Wales with the exception of one drainage wheel, and a possible water wheel for powering tilt hammers, at the Dolocothi gold mine (Burnham 1990, 161-168). There is archaeological evidence for the use of both vertical and horizontal mills in Anglo-Saxon England (Rahtz and Meeson 1992, 156-8), and by the 11th century the water powered corn mill was a common feature of the landscape, with an estimated 6,000 in England (Holt 1988, 7-8). Archaeological evidence from Ireland reveals the relatively common use of the horizontal water mill from the seventh century onwards, and the more occasional use of the vertical water mill from the same century (Rynne 1989, 21-5).

The use and development of horizontal and vertical wheels in Wales is less certain. No historical references to mills in north-west Wales prior to the sources of the 13th and 14th centuries have been found (the Domesday Book lists mills in eastern Wales in the 11th century). Neither is there any archaeological evidence for pre-medieval mills. We are not aware of any pre-modern (i.e. pre 1750) water mill which has been excavated in Wales. The date of introduction of the water mill into Caernarfonshire is therefore not known, but there appears to be an example of a horizontal mill at Bodysgallen Woods in the Conwy valley (PRN 34607) with a probable internal waterwheel. It functioned as a fulling mill.

Mills were undoubtedly a common feature in the landscape of medieval and early postmedieval Caernarfonshire, however, and can be traced through documentary evidence. Bulkeley Mill (Figs 30-32; PRN 34547; Plates 19 and 20), to the south-east of Rowen for example, is recorded as being worth £14 rent in 1696, and to have had new millstones brought from Penmon on Anglesey in 1720-1721 (Bangor Archives, Baron Hill MSS 4727 and 4752). In medieval and early post-medieval corn mills the wheel turned a large wooden axle, on the opposite end of which was a single wheel with cogs, which meshed with a small cog lying in the horizontal plane. This cog wheel turned a spindle which fitted into, and turned, the upper mill stone. All the parts were made of wood, with the exception of the bearings either side of the axle, and at either end of the spindle. The spindle required frequent renewal because of the heavy wear caused by their taking the full weight of the upper mill stone.

Throughout medieval times and up to the early 18th century the water wheel of a corn mill drove a single pair of stones. The gearing necessary to allow several pairs of stones to be powered from the one wheel was not developed until the late 17th century, and is unlikely to have reached north Wales much before 1725 - 1750 (Jones 1969, 311-12). The later 18th century also saw the introduction of cast iron gears. At least two pairs of mill stones were turned by a single waterwheel at Melin Trygarn (Figs 14-17; PRN 34258), near Botwnnog, the machinery still extant in the ruined building (Plate 4).

Corn was fed into the stones through a central hole via a hopper, and the ground grain was expelled round the perimeter of the stones, and forced out through a chute. The corn was ground between two round mill stones, of which only the upper turned. The efficiency of the mill was dependant, first upon the quantity of water available, and then upon the type of water wheel, the efficiency of the transmission, and the type and diameter of the mill stones. Hen Felin, Rhiw (PRN 34237) is described by Hyde-Hall as being in a place 'of springs so pellucid...to work a corn mill close upon the beach' (Hyde-Hall 1952, 304).

By the mid 19<sup>th</sup> century corn mills were being built on an industrial scale often in towns, and began to use steam rather than water power, precipitating a decline in the smaller scale local mills. An example of this type of mill is Snowdon Mill (PRN 12135), Porthmadog, built in 1862 (Berks and Jones 2009).

# 3.3 Watermill Technology: Fulling Mills

The production of woollen cloth involves a number of stages, including producing the wool itself, dyeing, carding, spinning and weaving (Parkinson 1984, 422). Mechanised fulling mills were developed in the early Middle Ages (Davidson 1987, 3) and were responsible for scouring and shrinking the woven cloth, to clean the fabric and consolidate the texture (Jack 1981, 70). The oil from the cloth was removed by soaking in a detergent, usually consisting of diluted stale urine and pigs' dung, then beating with fulling stocks (Parkinson 1984, 422-424). The mill's water wheel drove another wheel with tappits which lifted the wooden hammers and allowed them to fall onto the cloth. The cloth was then rinsed and dried on tenters. After this, the fibre of the cloth was thickened by soaking in hot soapy water and beating again, with stretching at regular intervals. The cloth was again dried on tenters then brushed with teasel heads and pressed (Parkinson 1984, 424).

The use of fulling mills is recorded in medieval times in Wales and documentary evidence has shown that over two hundred existed here before the end of Henry VIII's reign (Jack 1981, 70). Jack identified six pre-reformation fulling mills in Caernarfonshire *(ibid.* 75). Similar to corn mills, fulling mills developed over time. They were usually

smaller and of less value than corn mills until the 18th century when they began to incorporate mechanical carding, spinning and weaving machines. Fulling stocks were constructed almost entirely from wood until iron started to be used in the mid 19th century (Parkinson 1984, 426). By the late 19th to early 20th centuries cloth production by fulling mills in Wales had dropped dramatically, probably a result of less demand for the product and competition from mills elsewhere (Parkinson 1984, 422).

# 3.4 Watermill Technology: Other Watermills

Watermill technology has been used for the grinding of other material for use as animal feed, particularly clover and gorse, usually in the late 18<sup>th</sup> or early 19<sup>th</sup> century. A small gorse mill is noted at Ynys Goch (PRN 5298) within the farmyard, although it has now been converted. Gorse had been established as a fodder crop by the 17<sup>th</sup> century, and was often grown on poor quality land, but its use declined during the latter part of the 19<sup>th</sup> century. By the mid 18<sup>th</sup> century such mills were known as *Eithin*, and the more elaborate ones had a drum mechanism on two 'A' frames designed to convert the gorse into an edible pulp had begun to be built (Nash 2003, 16-32). Some of these mills are small, located in farmyards, and may not all have been identified in this survey.

Clover could also be crushed as an animal feed, and mills provided for the purpose, sometimes using water power. A clover mill with an adjacent kiln, Felin Isaf (PRN 34593) is located within the Conwy Valley. It is known to have existed from 1699 as a corn mill, but was only converted into a clover mill in 1809, when specific technology was inserted (Nash 1990, 3). Corn mills could readily be adapted for this purpose, but they are a rare feature in Caernarfonshire and usually date from around 1800, and little machinery is thought to survive.

# 3.5 Windmills

Windmills developed over a similar time period to water mills. Medieval records do not always distinguish between water and wind mills, and it is possible that some of the mills recorded in the medieval extents were wind mills. In Caernarvonshire, however, by far the majority is known to have been water mills; the topography and water supply here meant that water mills were usually the more natural choice and thus the county had fewer windmills that neighbouring Anglesey, where conditions were better suited to wind power.

Windmills were not unknown in Caernarvonshire, however, and their requirement to catch the breeze meant that they were usually situated in prominent locations within the landscape. Llanengan windmill (PRN 11,805), for example, has an elevated position overlooking the village to the south-west. Llanbedrog windmill (PRN 34263), although situated within the village, was positioned on what is probably a man-made mound, thus raising the mill above the surrounding structures.

The medieval mills were post mills, in which the milling machinery was contained within a timber framework suspended upon a single large post, thus making it easier to turn the

mill into the wind. As in the case of water mills, the sails of a windmill would have driven a single pair of stones, and it was not until the 18th century that gearing was developed to drive several pairs of mill stones from a single set of sails. This latter development was preferably housed within a stone tower mill. The majority were built close to existing water mill sites so enabling the miller to increase milling capacity, particularly during dryer times.

# **3.6 Associated Features**

Mills, especially corn mills, frequently had associated features and structures and could form part of a complex of buildings. In some instances the miller lived within the mill building but many had a separate house, either adjoining the mill or located nearby.

A corn drying kiln, or *odyn* in Welsh, is another feature often found with or near to corn mills. The kilns dried the grain to aid the milling process and to inhibit mould growth during storage. At Melin Bodwrdda (PRN 34233), a kiln has been inserted within a building next to and slightly later in date than the mill itself and part of the kiln's metalwork is still extant. Fragments of the kiln also survive well next to Melin Trygarn (PRN 34258).

Some millers maintained a smallholding and therefore agricultural buildings, frequently including pigsties, can be found associated with mills. Ranges of agricultural buildings, including pigsties, are clustered around both Felin Forgan (PRN 34463) and Melin Madryn (PRN 34301).

Mills needed to be on good roads to enable grain or cloth to be transported to and from the sites. Where mills were not on a main road, well built trackways could be created to provide easy access. Hen-bandy, Llanllyfni (PRN 34441), was situated in boggy lowland so a raised causeway was created to provide a route from the nearby bridge to the mill (Plate 12). Pandy (PRN 9,599), south of Waunfawr, had a wide track way running towards the west of the mill, and large slabs created a path from the bridge located to the north-east (Plate 15).

# 4.0 SURVEY RESULTS

The aim of this project is to identify medieval and post-medieval sites suitable for statutory protection. Cadw provided criteria to guide the identification of sites of national importance, and these are noted in Appendix 2. A full list of mills and associated structures identified in Caernarvonshire is given in Appendix 1.

Nine mill sites are considered to match the criteria provided by Cadw and to have the potential to be considered of national importance and thus suitable for Scheduling. A further six mills are of high quality and could be considered for Scheduling.

It must be emphasised that these lists are not exhaustive. Many of the mill sites fell into a category 5 as a result of the desktop survey (see above) and as a result most were not visited because their Scheduling potential was unknown. Of the category 5 sites visited, most were not of national importance but two met the Scheduling criteria. Some of the category 5 sites that were not visited may therefore be of national importance and an extended period of further fieldwork and evaluation would be required to determine this.

## **5.0 DISCUSSION**

In order to select mill sites in Caernarvonshire for Scheduling a list of medieval and postmedieval mills was put together by searching the GAT HER and RCAHMW records on Cofelin. The 2<sup>nd</sup> edition 25inch County Map of Caernarvonshire was also searched to identify mills and potential mill sites or associated features that were not yet on the HER or Coflein. The features on the list were assessed by examining the 1<sup>st</sup>, 2<sup>nd</sup> and 3<sup>rd</sup> edition 25inch County Maps of Caernarvonshire and recent aerial photographs. The sites that were considered potentially suitable for Scheduling were visited, as well as a sample of sites about which we could obtain very little data, and a list of mills that we recommend for Scheduling was then finalised.

From the research undertaken it was apparent that the current condition of mills in Caernarvonshire varies enormously. A great many mill buildings have been converted, usually into dwellings. Most of these have lost the milling machinery but occasionally machinery or fragments of it survive, either *in situ* or placed nearby. A few mills are still in operative and these tend to be open to the public, for example Felin-isaf (PRN 34593) in Conwy. Other mills have received little attention since they were last in use. Of these some are still roofed, such as Felin Aberdaron (PRN 24230), which apparently still contains machinery and is now designated as a Listed Building. Others have become ruinous and most of these have little or no machinery remaining, although Melin Trygarn (PRN 34258) shows that this is not always the case. Some mill buildings are no longer visible above ground or have been demolished and built over. The water management systems of water mills also vary in condition, from being a prominent feature in the landscape to completely lost or destroyed by subsequent works. In some cases only sections can be identified.

# **6.0 CONCLUSION**

The project has identified 486 mill or potential mill sites. These sites vary in date from the medieval period through to the 19<sup>th</sup> century, and consist of a variety of site types. It is clear from the work carried out on this project that the quantity of data and potential for research on Caernarvonshire mills is vast. There is little or no information in recent records about many of the mills identified and the time constraints of this project did not enable us to visit each of these sites to confirm their condition. There are undoubtedly more mills of interest, and perhaps of schedulable quality in Caernarvonshire and these can only be assessed after further documentary research and field work. Nine sites were identified that were considered worthy of Scheduling as Ancient Monuments, and a further six were considered to have some potential for Scheduling.

# 7.0 BIBLIOGRAPHY

### 7.1 Primary Sources

Bangor Archives 221 A Water Corn Grist Mill, Bontnewydd (Sale Catalogue)

Bangor Archives 222 Account books for Clennau and Llanwnda Mills

Bangor Archives, Baron Hill MSS 4727 Rent Roll of Creuddyn, Isaf, Uchaf, Bangor and Aber 1690-1696

Bangor Archives, Baron Hill MSS 4752 Rent Roll and Disbursements 1720-1721

Bangor Archives, Baron Hill MSS 4969 Valuation of the Bulkeley Estate in Caernarfonshire 1828

Bangor Archives, Freehold Accommodation Lands in the Parish of Llanaelhaiarn, Carnarvonshire, 1921

Gwynedd Archives XM/Maps/437/1 Maps of Sundry Tenements belonging to the Revd Mr William Griffith Rector of Llandwrog in the County of Caernarvon, Surveyed by John Foulkes 1767

Gwynedd Archives XM/Maps/437/11A Survey of Estates belonging to Richard Garnons Esq. in the Counties of Caernarfon and Anglesea 1813

Gwynedd Archives X/Vaynol 7417 Map of the Corporation Lands of the Town of Caernarfon

Gwynedd Archives XD2/6262,7833 Bodvean Mill Map and Lease

Gwynedd Archives XD2A/1631 Plan of an Unknown Watermill, Glynllifon MSS

Gwynedd Archives XM 755/1 Felin Cerrig, Llanllyfni (Sale Catalogue)

#### 7.2 Secondary Sources

Berks, T. and Jones, G.P. 2009 *Snowdon Mill: Porthmadog* (Unpublished GAT Report No. 806)

Burnham, B. C., 1990 'Dolaucothi: Roman mining revisited', in Burnham, B. C. and Davies J. L., 1990 *Conquest, Co-existence and Change* Trivium 25

Crompton, W.J. 2011 Information provided on Coflein RCAHMW database

Davidson, A. 2001 *The Medieval Mills of Anglesey. Archaeological Threat Related Assessment (G1591).* Unpublished GAT Report No. 405

Davidson, A. 1987 'An Anglesey Fulling Mill of the 18<sup>th</sup> and 19<sup>th</sup> Centuries', *Melin* 3, 3-10.

Davidson, A. and Kenney, J. 2001 Monastic Landscapes. GAT Unpublished Report 414

Ellis, H., 1838 *Registrum Vulgariter Nuncupatum*, '*The Record of Caernarvon*'. Record Commission, London.

Guise, B., and Lees, G., 1992 Windmills of Anglesey. Attic Books, Powys.

Holt, R., 1988 The Mills of Medieval England. Blackwell, Oxford.

Hyde-Hall, E. 1952 *A Description of Caernarvonshire (1809-1811)* (Caernarvonshie Historical Society Record Series Number 2)

Hyland, P. 2005 *The Herculaneum Pottery; Liverpool's Forgotten Glory* National Museums Liverpool & Liverpool University Press, Liverpool

Jack. R.I. 1981 'Fulling-Mills in Wales and the March before 1547', *Arch. Camb.CXXX*, 70-130.

Lewis, E. A., and Davies, E. C., 1954 *Records of the Court of Augmentations relating to Wales and Monmouthshire*. University of Wales Press, Board of Celtic Studies, University of Wales History and Law Series, No. 13.

Lewis, M. J. T., 1997 *Millstone and Hammer: The origins of water power*. University of Hull.

Lill, B.K., 2004 *The Development of Tal-y-Bont and Llandegai 1760-1850* Bangor University Unpublished Undergraduate Dissertation.

Miller, E., and Hatcher, J., 1995 Medieval England, Towns commerce and Crafts 1086-1348. Longman, London.

Nash, G.D. 1990 'Clover and Clover Mills', Melin 6, 2-10

Nash, G.D. 2003 'Gorse and Gorse Mills in Wales', Melin 19, 3-42

Pari- Jones, S. 2011 Echoes from a Water Wheel

Parkinson, A.J. 1984 'Fulling Mills in Merioneth', J. Merioneth Historical and Record Society XI. Part 4

Parkinson, A.J. 1990 'Mills in Cardiganshire (Part 1)', Melin 6, 43

Rees, C., 2012 *Results of Archaeological Works at Felin Rhyd Hir, Efailnewydd, near Pwllheli*, Unpublished C.R. Archaeology Report CR03-2012

Rees, W., 1924 South Wales and the March 1284-1415. Oxford.

Rees, W., 1975 *Calendar of Ancient Petitions relating to Wales*. University of Wales Press, Board of Celtic Studies, University of Wales History and Law Series, No. 28.

Rahtz, P., and Meeson, R., 1992 *An Anglo-Saxon Watermill at Tamworth*. CBA Research Report No 83, York.

Watts, M., 2000 Water and Wind Power. Shire Publications.

Watts, M. 2002 The Archaeology of Mills and Milling. Stroud

Walters, G. 2000 pers. Comm. Information on Coflein database

White, P. 2008 'The Statutory Protection of Watermills', Melin 24, 69-76

William, E. 1986 'The Corn Mills of Llŷn in the Fourteenth Century', Melin 2, 26-31

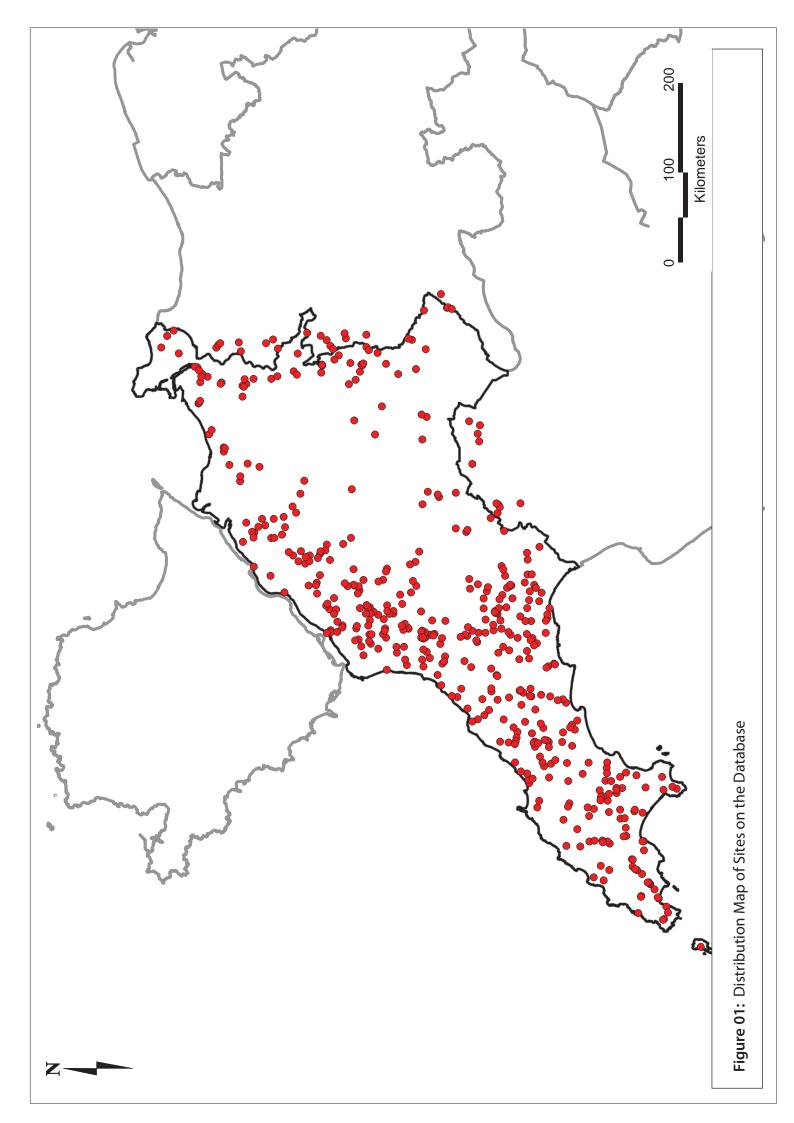




Plate 01: The millpond at Felin Trygarn, Bryncroes from the North-West



Plate 02: Felin Trygarn from the West



Plate 03: The wheel pit and waterwheel at Felin Trygarn, Bryncroes from the North-West



Plate 04: Felin Trygarn from the West, shwing the remains of the Hurst Frame and two millstones



Plate 05: Felin Rhyd-Hir from the West South West



Plate 06: The leat at Felin Rhyd-Hir from the South East




Plate 07: Felin Ynys Goch from the West South West, with the leat to the left




Plate 08: Felin Ynys Goch from the East South East, showing the wheel pit




Plate 09: Felin Isaf from the north





Plate 11: Pandy, Llanllyfni from the South West



Plate 12: The Leat at Pandy, Llanllyfni from the North North West



Plate 13: Felin Forgan from the North West showing Mill Wheel and Overshot



Plate 14: Felin Forgan from the North



Plate 15: Pandy from the West




Plate 16: The Inglenook fireplace within Pandy



Plate 17: Pandy from the North



Plate 18: The Leat West of Pandy where it enters the River



Plate 19: The Converted Felin Bulkeley from the West



Plate 20: The Leat of Felin Bulkeley from the West North West with Rowen Baptist Chapel



Plate 21: Penlan Flint Mill, Llandegai from the south-west



Plate 22: The interior of Penlan Flint Mill from the east

### **APPENDIX I: THE GAZETTEER**

# **Mill Sites**

**PRN 00885** Gwenddar Mill & Kiln Name: **Project reference number:** 0447 NGR: SH76317444 NPRN 24,400; 33,284 Listed Building reference number: 3199 Associated mill site: 885 **Relevant placename on OS 2nd edition** Mill Notes from OS 2nd edition map search: Notes from early Labelled 'Gwendder Mill (Flour)' on 1st edition map and 'Gwenddar Mill' on 2nd and 3rd eds and on maps and aerial Mastermap. The buildings on the early maps are present on Mastermap. Possible leat on early maps to NW.RC photograph labels corn-drying kiln 6m to S of mill building. Seamless AP - buildings are probably roofed - not v clear. Street View - mill building converted, big mill stone examination: leaning against it, no sign of wheel from the road; outbuildings (kiln?) visible haven't been converted. HER db description: late 18th century; overshot water wheel (not original) at the N end operates the milling machinery, parts of which may be original; graffiti on wall; wing added in 19th C; Condition: good; Corn drying kiln adjacent; Mill now derelict, but machinery basically intact. (SEE HER DB FOR FULL DESCRIP) RC description: mid 18th C mill building with added early 19th C cross wing. Restored and modernised in the late 20th C. It retains large 19th C overshot wheel and there is machinary in both ranges. Both ranges feature(d) cart entries. (SEE COFLEIN FOR FULL DESCRIP). Sources include measured drawings as part of emergency recording. LB - re-roofed at time of inspectio (1995); Large C19 iron overshot waterwheel to N gable of cross-wing; Some C19 milling machinery survives, though mostly collapsed. 2-bay later range with bolted collar truss. Still in situ (September 1995), a cast-iron corn grinder by Henry Bamford and Sons of Uttoxeter, dated Visited? Visit date: 02/02/2012 Notes from 2 storey mill. W wing and E wing both 2 storeys. Sketch in site visit notes. field visit: E wing - has possible cart entrance in-filled and turned into window. Possible grain store. No openings in wheel side. N windows in gable end (looking E) as well as modern chimney here. W wing - the mill; wheel attached to this wing (on NW side). Wheel is metal winged, wooden buckets. Small window above the wheel. This wing has a blocked door and an adjacent cart entrance which is infilled and turned into a windown (similar to that in E block). W wall of W wing has a doorway and 2 windows - can't be certain of their date. W wing is probably earlier than the E - the blocked door in the W wing is partially obscured by the E wing. The E wing is probably still early in date, however. 2 mill stones lean against the S facing wall of the E wing. Leat lives mill to SE; hollow is visible. Some internal machinery is believed to survive (pers comm (lady in house to N)). Surviving metal sluice for water to this mill is nr mill site 448 and is featured on 2nd edition map. Well preserved. A - National importance. Documentary

#### evidence:

#### Recommendation

Further work?

HER Category:

Α

i

PRN 00949; 945	Name: Corn Mill, Pentre'r Felin
Project reference	e number: 0437
NGR:SH8063696	531
NPRN 24,666	
Listed Building r	reference number: 17570
Associated mill s	ite:
Relevant placena	me on OS 2nd edition Mill
Notes from OS 2nd edition map search:	Mill race to S
Notes from early maps and aerial photograph examination:	<ul> <li>Labelled 'Mill (Corn)' on Denb 1st edition map and 'Corn Mill' on 2nd and 3rd eds. Labelled 'Pentre Felin' on Mmap. A building in the complex is also labelled Yr Odyn on Mmap, perhaps suggesting it was a corn drying kiln. Mill race to SE labelled on all 3 early maps. Sections of the mill race is present on Mastermap and labelled as 'Drain'. The buildings on the early maps are rep on Mmap, except a small one which is missing.</li> <li>Seamless AP - most buildings are roofed - one isn't visible. Part of mill race is obscured by trees, part runs through a field but isn't visible on Seamless AP.</li> <li>Google Earth - mill race is possibly visible in field. Street View - Yr Odyn is a dwelling. Mill building appears to be converted.</li> <li>PRN 945: 'Felin Isaf, 17th century water mill' PRN 949 'Watermill to be coverted. &lt;1&gt;'</li> <li>RC: '1. Mill on site since 1680. 2. Three storey mill. Most machinery intact and in place except enclosed waterwheel which is in very poor condition. Building converted to a house around the machinery.Site visited B.A.Malaws, 21 October 2000.'</li> <li>LB description also useful. LB dates don't match those of HER and RC.</li> </ul>
Visited?	Visit date:
Notes from field visit:	
Documentary evidence:	
Recommendation	1
Further work?	
HER Category:	А

PRN	01.736	Name:	Site of Fulling Mill, Dinlle
	0_,		

Project reference number: 0267

#### NGR:SH43595650

### NPRN

Listed Building reference number:

Associated mill site:

#### Relevant placename on OS 2nd edition

 Notes from OS
 HER site - NOT PRESENT ON 2ND edition MAP. NGR doubtful - see HER description.

 2nd edition map search:
 HER site - NOT PRESENT ON 2ND edition MAP. NGR doubtful - see HER description.

Notes from early Mentioned as a pre 1547 mill in Arch Cam CXXX 1981 p 75 maps and aerial photograph examination:

Visited? Visit date:

Notes from field visit:

Documentary evidence:

Recommendation Further work?

HER Category: U

### PRN 01,839 Name: Site of Fulling Mill, Rhedynogfelen

Project reference number: 0278

NGR: SH46005740

NPRN 16,795

Listed Building reference number:

Associated mill site:

Relevant placename on OS 2nd edition

Notes from OS 2nd edition map search:	HER site - NOT PRESENT ON 2ND edition MAP. See HER description.
Notes from early maps and aerial photograph examination:	Nothing present at this exact NGR on 1st, 2nd or 3rd edition maps or on Mastermap. Nothing visible here on Seamless AP. Rhedynogfelen just to NE are present on all 3 early maps and on Mmap. Some a roofed on Seamless AP the others are obscured by trees. Not visible from Google Earth Street View. Mentioned as a pre 1547 mill in Arch Cam CXXX 1981 p 75 RC - no descrip HER db - 'In 1291 Conwy Abbey had a fulling-mill on the granges of Rhedynogfelen and 'Hanoclyv'. It was of small value, for the whole granges were assessed at only 1 0s 8d or 1 1s 8d. <1>'
Visited?	<sup>7</sup> isit date:
Notes from field visit:	
Documentary evidence:	
Recommendation	
Further work?	
HER Category:	U

### PRN 01,993 Name: Site of Fulling Mill, Caernarfon

Project reference number: 0480

NGR: SH48006200

NPRN

Listed Building reference number:

Associated mill site:

Relevant placename on OS 2nd edition

Notes from OS 2nd edition map search:	HER site
Notes from early maps and aerial photograph examination:	<ul> <li>Site of. Approx NGR?</li> <li>No feature at this NGR on 1st or 3rd edition maps or on Mmap.</li> <li>HER description: 'At the Caernarvon town court held on november 5th 1394 mention was made of the water course of a fulling mill; the membrane is damaged and the entry is not fully legible. The next mention of a pandy in the town is in 1586 when Sir Richard Bulkely of Beaumaris granted Sir William Bolde of Caernarvon a substantial house and a fulling mill adjoining in the town, previously occupied by John Theweles.</li> </ul>
Visited? V Notes from field visit:	<sup>7</sup> isit date:
Documentary evidence:	
Recommendation Further work? HER Category:	D/U

### PRN 01853 Name: Site of Fulling Mill, Is Gwyrfai

Project reference number: 0294

NGR: SH45305910

NPRN

Listed Building reference number:

Associated mill site:

#### Relevant placename on OS 2nd edition

Notes from OS 2nd edition map search:	HER site - NOT PRESENT ON 2ND edition MAP. See HER description.
Notes from early maps and aerial photograph examination:	Not present at this NGR on 1st, 2nd and 3rd edition maps or on Mastermap. Mentioned as a pre 1547 mill in Arch Cam CXXX 1981 p 75

Visited? Visit date: Notes from field visit: Documentary evidence: Recommendation Further work? HER Category: U

### PRN 01929 Name: Site of Fulling Mill, Castellmai

Project reference number: 0308

NGR: SH47006000

NPRN

Listed Building reference number:

Associated mill site:

Relevant placename on OS 2nd edition

Notes from OS 2nd edition map search:	HER site - NOT PRESENT ON 2ND edition MAP AT THIS NGR. See HER descrip.
Notes from early maps and aerial photograph examination:	Site of fulling mill. At bottom left corner of grid square so NGR is dubious. HER description quotes a source stating it's ruinous. Mentioned as a pre 1547 mill in Arch Cam CXXX 1981 p 75 HER descrip: "New rent' of 3s 4d was received in 1423-4 by the pricipality from Dafydd Fychan ap Cynfrig, called 'Gurvey' (i.e. Gwyrfai), for his fulling mill in the township of 'Castell Math'. By 1532 the mill had lain in ruins for 'many years past'. <1> '
Visited?	/isit date:
Notes from field visit:	
Documentary evidence:	
Recommendation Further work?	

HER Category: U

PRN 02,813 Project reference 1	Name: Melin Llecheiddior number: 0167
NGR: SH47944346	5
NPRN 24,677	
Listed Building re	ference number:
Associated mill site	e:
Relevant placenan	ne on OS 2nd edition Melin
Notes from OS 2nd edition map search:	
Notes from early maps and aerial photograph examination:	Labelled 'Melin Llecheiddior (Corn)' on 1st edition, 2nd edition and 3rd edition maps and 'Melin Llecheiddior' on Mastermap. Mill race to N, present on all 3 early maps, labelled on 3rd ed. Water still a feature here on Mastermap. Mill Stream to SE, present on all 3 early maps, labelled on 3rd ed. Water still a feature here on Mastermap. Buildings are represented on Mastermap, some have been extended and other buildings added nearby.
	Seamless AP - buildings appear to be roofed. Mill race is visible. Mill stream also visible Google Earth 2009 - as Seamless AP HER description is useful. Listable?
Visited? V	isit date:
Notes from field visit:	
Documentary evidence:	
Recommendation	
Further work?	
HER Category:	A/B

### PRN 03861 Name: Woollen Factories, Dolgarrog

Factory

Project reference number: 0378

#### NGR: SH77396626

NPRN

Listed Building reference number:

Associated mill site:

Relevant placename on OS 2nd edition

Notes from OS Mill Leats to S. 2nd edition map search:

Notes from early maps and aerial photograph	Labelled 'Woollen Factories' on 1st edition, 2nd edition and 3rd edition maps. Not labelled on Mastermap. Buildings not present on Mastermap - one build just to the N on early maps is present on Mmap, labelled 'The Stables' on Mastermap.
examination:	Mill Lead present on all 3 early edition maps , labelled on the 2nd and 3rd eds, not represented on Mmap.
	Seamless AP and Google Earth 09 - all obscured by trees. Street View - not visible.
	PRN 3861- Name is 'site of'; description: 'Conwy Abbey's pandy at Ardda in Dolgarrog parish does not appear in the Dissolution accounts. <1>
	Listed in Arch Cam CXXX 1981 p 75 as a pre 1547 mill
Visited?	Visit date:
Notes from field visit:	
Documentary evidence:	
Recommendation	
Further work?	
HER Category:	D

### PRN 04,523 Name: Corn Drying Kiln, NW of Ty'n Dol

0478

Project reference number:

NGR:SH69415192

NPRN

Listed Building reference number:

Associated mill site:

Relevant placename on OS 2nd edition

Notes from OS<br/>2nd edition map<br/>search:HER siteNotes from early<br/>maps and aerial<br/>photograph<br/>examination:HER db description is useful. Possible early date.

В

Visited? Visit date:

Notes from field visit:

Documentary evidence:

Recommendation Further work?

HER Category:

#### PRN 05134 Name: Mill (Possible) - Remains of, Cwm Gwared

Project reference number: 0221

NGR:SH41304815

#### NPRN

Listed Building reference number:

Associated mill site:

Relevant placename on OS 2nd edition

Notes from OS 2nd edition map search:	HER site, not present on 2nd edition map.
Notes from early maps and aerial photograph examination:	Nothing present at this NGR on 1st, 2nd and 3rd edition maps. Seamless AP - obscured by trees. HER description - a little vague!
Visited?	Visit date:

Notes from field visit:

Documentary evidence:

#### Recommendation

Further work?

HER Category: U

#### PRN 05240; Name: **Corn Mill, Beddgelert** 6001 **Project reference number:** 0362 NGR: SH59334836 NPRN 24,690 Listed Building reference number: Associated mill site: Relevant placename on OS 2nd edition Mill Notes from OS 2nd edition map search: Notes from early Labelled 'Corn Mill' on 1st, 2nd and 3rd edition maps and 'Mill (Disused)' on Mastermap. The building is maps and aerial represented on Mastermap. Early maps show sluice and weir to N - not present on Mmap. photograph examination: Seamless AP and Google Earth - obscured by trees. Google Earth Street View - ruinous building perhaps visible through trees. PRN 5240 - 'Almost destroyed. <1>' PRN 6001 - No description but title is 'Site of' RC - states the build was described as probably mid 18th C and 'almost destroyed' in 1953.

Visited? Visit date: Notes from field visit: Documentary evidence: Recommendation Further work? HER Category: U

### PRN 05298 Name: GORSE MILL, YNYS GOCH, SARDIS

Project reference number: 0177

NGR: SH42634403

NPRN 411,630

Listed Building reference number:

Associated mill site:

Relevant placename on OS 2nd edition

Notes from OS	NPRN site. NOT labelled as mill on 2nd edition map.
2nd edition map	
search:	

Notes from early maps and aerial photograph examination:	Labelled as 'Ynys-goch' (ie not as a mill) on 1st, 2nd and 3rd edition maps and on Mastermap. The buildings on the early maps are represented on Mastermap, with some additions and extensions. Seamless AP - buildings all appear to be roofed. Same on Google Earth 2009. RC description - For cattlefeed. 2010 waterwheel was in situ but 2011 building was being converted and wheel moved 'for safekeeping'. HER - no description.
Visited? V	<b>isit date:</b> 25/03/2012
Notes from field visit:	<ul> <li>Former gorse mill. Wheel now detached and place near the track to mill 176. Wooden spokes with metal rim. Wooden buckets mostly decayed.</li> <li>Surviving gear wheel (iron) also present.</li> <li>No machinery is present within the former gorse mill itself, as it has been converted, with modern uPVC windows. The main mill is of two stories, with L-shaped range of a single storey, now part of the conversion but probably formerly used for storage etc areas for the mill.</li> <li>4 - Mill building survive but evidence for their power systems have been lost or buried C - District or local importance</li> </ul>
Documentary evidence:	Ynysgoch Farm was offered for sale by public auction in 1921. The land formed part of the endowment of the Dr William Lewis Charity, which raised funds to enable boys in the area to attend University. The description of the land does not include the mill (PRN 12942), suggesting it had gone out of use. It mentions a 'Water Power Mill on this Farm', which probably refers to the gorse mill (PRN 5298). (Freehold Accommodation Lands in the Parish of Llanaelhaiarn, Carnarvonshire, 1921; Bangor Archives).
Recommendation	
Further work?	
HER Category:	С

PRN 06,338 Project reference	0		
NGR:SH44175020	)		
NPRN 24,664			
Listed Building re	ference number:		
Associated mill sit	<b>e:</b> 0446		
Relevant placenan	ne on OS 2nd edition Felin		
Notes from OS 2nd edition map search:	Sluice and weir to N on 2nd edition map. Another weir to S.		
Notes from early maps and aerial photograph examination:	Labelled 'Felin-faesog' on 1st, 2nd and 3rd edition maps and on Mastermap. Mill buildings on early maps are represented on Mastermap. Seamless AP - most buildings appear to be roofed. Central building isn't v clear. Google Earth 2009 - as Seamless AP.		
	HER - no description in HER db. RC description - brief description. Doesn't mention current condition.		
Visited? V	isit date:		
Notes from field visit:			
Documentary evidence:			
Recommendation Further work? HER Category:	U		

### PRN 06,387 Name: Penrhyn Mill (Corn)

0354

Project reference number:

NGR:SH60007064

NPRN 40,754

Listed Building reference number:

Associated mill site:

Relevant placename on OS 2nd edition

Mill

Notes from OS HER & RC sites label this a flint mill. 2nd edition map says corn mill. 2nd edition map says corn mill. search:

Notes from early maps and aerial photograph examination:	<ul> <li>Labelled 'Penrhyn Mill (Corn)' on 1st, 2nd and 3rd edition maps. On e of the builds is labelled 'Penlan Mill Cottage' on Mastermap.</li> <li>Some builds rep on early maps are present on Mastermap.</li> <li>Mill race is labelled to S on all 3 early maps and is rep as water and labelled as a drain on Mmap.</li> <li>Seamless AP, Google Earth and Street View - some ruinous buildings? Street View only partially covers area. Mill race obscured by trees.</li> <li>RC Coflein - no description but has some black and white photos of mill features from the site.</li> <li>HER - no descrip</li> <li>A flint mill until 1818. The ground flint was used in potteries in Liverpool. At first the flint was sourced locally in North Wales but was then imported from Ireland and southern England (Hyland 2005, 23-24).</li> <li>The building is now ruinous but numerous features survive including leats and wheelshaft. The 1st, 2nd and 3rd edition 25 inch County Series Maps of Caernarvonshire label the mill as a corn mill so it is possible that it was converted to a corn mill after it went out of use as a flint mill.</li> </ul>
	isit date:
Notes from field visit:	
Documentary evidence:	
Recommendation	
Further work?	
HER Category:	U
PRN 06,467 Project reference	Name: Pandy, Tregarth number: 0345
NGR: SH59906763	
NPRN 40,828 Listed Building re	forance number:
Associated mill sit	
-	ne on OS 2nd edition Pandy
Notes from OS 2nd edition map search:	
Notes from early maps and aerial	Labelled 'Pandy' on 1st, 2nd and 3rd edition maps and on Mastermap. Mill pond present on 1st and 2nd eds and labelled on 3rd ed. No pond present here on Mastermap but the
photograph examination:	drains/leats from the pond are represented as water on Mastermap. The buildings present on the early maps are rep on Mastermap - some extensions/changes.
	Seamless AP - the buildings appear to be roofed. One section of a building at SH59896763 is perhaps
	ruinous.
	Google Earth - as Seamless AP. Street View - doesn't cover this area. HER - no description
Visited? V	RC Coflein - '18th century fulling mill - machinery removed.' isit date:

Visited? Notes from field visit: Documentary evidence:

Recommendation Further work? HER Category:

#### PRN 06,492 Name: Nant Mill, Betws Garmon

0475

U

Project reference number:

NGR: SH54675634

NPRN

Listed Building reference number:

Associated mill site: 0277?

Relevant placename on OS 2nd edition

Notes from OS HER site 2nd edition map search:

Notes from early<br/>maps and aerialNo mill labelled here on 1st, 2nd or 3rd edition maps. Weir to S labelled on 2nd and 3rd edition maps. Obscured by<br/>trees on Seamless AP.photograph<br/>examination:No description in HER db.<br/>Obscured by trees on Seamless AP, Google Earth and Google Street View.

Visited? Visit date: Notes from field visit: Documentary evidence:

Recommendation

Further work? HER Category:

PRN06399Name: Gelli Mill, Afon CroesorProject reference number:0428NGR: SH61864345NPRN 40,008

Listed Building reference number:

Associated mill site:

Relevant placename on OS 2nd edition

U

Notes from OS 2nd edition map search:	HER & RC site. NOT PRESENT ON 2ND edition MAP.
Notes from early maps and aerial photograph examination:Not covered by 25inch maps or 6inch 1st edition map. Mill isn't labelled here on 6inch 2nd edition map, 3rd 4th edition maps. Building is possibly present here though - not v clear. Possible structure (or remains of) is represented here on Mastermap. Seamless AP and Google Earth - obscured by trees. Not covered by street view.HER - no description on db. 	
Visited? V Notes from field visit:	isit date:
Documentary evidence:	
Recommendation Further work? HER Category:	U

PRN 06502 Project reference 1	Name: Melin-Maenan (Corn) number: 0379
NGR: SH79396576	i de la construcción de la constru
NPRN 24,678	
Listed Building ref	ference number:
Associated mill site	e:
Relevant placenan	ne on OS 2nd edition Melin
Notes from OS 2nd edition map search:	
Notes from early maps and aerial photograph examination:Labelled 'Melin-Maenan (Corn)' on 1st edition, 2nd edition and 3rd edition maps and 'Melir All but one building (only on 3rd ed) on early maps are present on Mastermap. NW building labelled 'Yr Odyn' on Mastermap, suggesting kiln?Mill Pond to S, present on all 3 early maps but only labelled on 3rd ed. The pond's sluices a all 3 maps. Leat labelled as drain on Mastermap.	
	Seamless AP - the buildings are roofed. Leat obscured by trees. Google Earth Street View - mill stone in a boundary wall. Cannot see any machinery etc but view is from wrong side. Buildings are probably domestic. No descriptions in HER db or on Coflein.

Notes from field visit:	<ul> <li>The mill is now coverted to an art studio. The survival of internal machinery is unlikely. 3 storey, gabled roof. Gable extends further on E side. The roof is modern. Stones below the eaves on the E side show evidence of some possible reconstruction. N gable : central door, 2 ground floor, 2 1st floor and 1 3rd flowindows.</li> <li>2 mill stones have been placed outside the mill - one leaning against a wall, the other supporting a sign for the studio. The wheel was probably on the E side - there was no access here but the wheel probably does not survive. S gable end - hard to see. 1 top floor window visible.</li> <li>W side of mill - 4 windows on 1st floor, 3 windows on ground floor as well as 1 cart entrance (now converted to window) on S end on ground floor. 4 windows on 2nd floor.</li> <li>The present building isn't medieval - possible site of medieval mill, reconstructed in post-med times? Although evidence isn't clear, the tail race would seem to join a stream flowing E - W then entering Nant Y Felin, to N of mill.</li> <li>Mill dam is situated to S of the mill. A leat is visible running from the dam along the W of the road. It probably crosses the road near the mill, at the lowest point. There is no access to the leat area by the hous but there appears to have been subsequent work, eg garden and landscaping. The dam is created by a wall running approx E - W between the road and river. It essentially created a pond area on the side of the river/stream. A sluice was situated at the N end of the mill pond, at the E side of the dam. A straight edg in the dam wall is visible at the site of the sluice. The mill pond formed a triangular area to the S of the dam wall is visible at the site of the sluice. The mill pond formed a triangular area to the S of the dam wall is on the view of the road. J, forming a bank that would have prevented an overfow. The mill pond is currently 'damp' but is no longer full of water.</li> <li>2 - mill buildings in use but retain their relict power systems. Features in wall</li></ul>	
Documentary evidence:		
Recommendation		
Further work?	Documentary.	

Further work?Documentary.HER Category:A/B

## PRN 08,850 Name: Bryn Eisteddfod Mill

**Project reference number:** 0479

NGR: SH78205980

NPRN

Listed Building reference number:

Associated mill site:

#### Relevant placename on OS 2nd edition

Notes from OS 2nd edition map search:	HER site
Notes from early maps and aerial photograph examination:	Building present but not labelled on the OS 1st, 2nd and 3rd edition maps. A building is present slightly to the E on Mastermap - same building? Seamless AP - obscured by trees. No description in HER db.

Visited? Visit date:

Notes from field visit:

Documentary evidence:

Recommendation Further work? HER Category:

### PRN 08820 Name: Crushing Mill

U

Project reference number: 0389

NGR:SH78616164

NPRN

Listed Building reference number:

Associated mill site:

Relevant placename on OS 2nd edition

Notes from OS 2nd edition map search:	HER site. NOT LABELLED ON 2ND edition MAP.	
Notes from early maps and aerial photograph examination:	<ul><li>Building present on early maps but not labelled as a mill - it's amongst a lead mine. Building is represented on Mastermap.</li><li>Seamless AP and Google Earth &amp; Street View - obscured by trees.</li><li>HER db - no description</li></ul>	
Visited? V	isit date:	
Notes from field visit:		
Documentary evidence:		
Recommendation		
Further work?		
HER Category:	U	

PRN	08829	Name:	<b>Coed Mawr</b>	Pool 57ft	Wheelpit
-----	-------	-------	------------------	-----------	----------

Project reference number: 0394

NGR: SH77985861

NPRN

Listed Building reference number:

Associated mill site:

#### Relevant placename on OS 2nd edition

Notes from OS 2nd edition map search:	HER site. Feature visible but not labelled on 2nd edition map. No obvious water supply	
Notes from early maps and aerial photograph examination:	Present on all 3 early maps and on Mastermap. Not clear on Seamless AP or Google Earth. Not covered by Street View. HER db - no description.	
Visited? V	isit date:	
Notes from field visit:		
Documentary evidence:		
Recommendation		
Further work?		
HER Category: U		

#### PRN 08830 Name: Coed Mawr Pool 14ft Wheelpit

Project reference number: 0395

NGR: SH77885852

NPRN

Listed Building reference number:

Associated mill site:

Relevant placename on OS 2nd edition

Notes from OS HER site. Building nearby on 2nd edition map. 2nd edition map search:

Notes from early<br/>maps and aerialPresent on all 3 early maps and on Mastermap.maps and aerial<br/>photograph<br/>examination:Present on all 3 early maps and on Mastermap.Kendes and SourceSeamless AP and Google Earth 09- obscured by trees. Not covered by Street View.HER db - no description.HER db - no description.

Visited? Visit date: Notes from field visit:

Documentary evidence:

Recommendation

Further work?

HER Category: U

#### PRN 08831 Name: Coed Mawr Pool 36ft Wheelpit

Project reference number: 0396

NGR:SH78105838

#### NPRN

Listed Building reference number:

Associated mill site:

#### Relevant placename on OS 2nd edition

Notes from OS HER site. Visible but not labelled on 2nd edition map. Related to mining. 2nd edition map search:

Notes from early Already in Coed Mawr Pool Lead Mine SAM CN332. maps and aerial photograph examination:

Visited? Visit date:

Notes from field visit:

Documentary evidence:

#### Recommendation

Further work?

HER Category: A

#### PRN 08994 Name: Aberllyn Mill

Project reference number: 0399

NGR: SH79595774

NPRN

#### Listed Building reference number:

Associated mill site:

#### Relevant placename on OS 2nd edition

Notes from OS<br/>2nd edition map<br/>search:HER site. Building present but not labelled on 2nd edition map.Notes from early<br/>maps and aerial<br/>photograph<br/>examination:HER site - no description in db.<br/>No building here on 1st edition map. Building present on 2nd edition , 3rd edition and Mastermap. Part of Aberllyn Lead<br/>Mines.<br/>Seamless AP and Google Earth 09- building is ruinous?

Visited? Visit date:

Notes from field visit:	
Documentary evidence:	
Recommendation Further work? HER Category:	U
PRN 09,599	Name: Pandy
Project reference	number: 0281
NGR: SH53565722	
NPRN	
Listed Building re	ference number:
Associated mill sit	e:
Relevant placenan	ne on OS 2nd edition Pandy
Notes from OS 2nd edition map search:	
Notes from early maps and aerial photograph examination:	Labelled ;Pandy' on 1st, 2nd and 3rd edition maps and on Mastermap. The building shown on the early maps is rep on Mastermap. Water running to and from the building is still rep as water on Mastermap, some labelled as drains.
examination.	Seamless AP - the building appears to be ruinous. Some of the water channels nearby are visible.
	HER description is useful - fulling mill, converted from a water corn mill in 1748. Some features still remain. Roof fell in recently.
Visited? V	isit date: 23/02/12
Notes from       Built of irregular, coarsed rubble. Some blocks are quite large. No surviving machinery. The wheel was on the N side. A mixture or round and angular stones make up the walls. The leat is still in water, but stagnant. As it approaches on the N side of the mill the leat has edging slabs and capstones of local stone. The path from the bridge covers and crosses the leat on/over the capstone slabs (photos 49 & 50. See also sketch on site visit form).	
	On the E side is a blocked doorway with a wooden lintel and a slit window (photos 55 & 56). The window is of 2 phases - it's partially blocked with quarried slate placed at an angle (perhaps following the original angle) so that the window is splayed.
	Plain S gable. Collapsed rubble at S end - probably from a chimney. On the W side is a blocked doorway. There was also another opening on the W side, indicated by a straight edge in the stonework. On the S end of the W side is a doorway, partially blocked - it was perhaps changed to a window at some point.
	Large fireplace in S of mill. 3.3m wide (whole fireplace, incl edges) and 1.5m deep. A small bread oven within the fireplace survives. A wooden lintel supports the stonework above the fireplace (may be good for dendrochronology).
	There is lots of collapsed rubble within the building, especially at the N end, including slate roof tiles. Yard and gate on SW side. A wall survives from the mill to the gate. Trackway leads from the gate to the
	W. Metal and wood fragments are dotted around the site.

Drainage channels are present to the S of the mill. There are remnants of a sluice near the location where the leat meets the river to the W of the mill. There is drystome walling along the river and leat in places. 1 - Relict mill site with evidence for water power system. Documentary evidence:

RecommendationScheduling?Further work?DocumentaryHER Category:A

#### PRN 11,189 Name: Pandy and Leats, Glynllifon - PRN - WRON

Project reference number:

NGR:SH46185535

#### NPRN

Listed Building reference number:

Associated mill site:

Relevant placename on OS 2nd edition

Notes from OS	HER site - NOTHING AT THIS NGR ON 2ND edition MAP.
2nd edition map	
search:	

0264

Notes from early In Gwern y Felin but this NGR is probably wrong. maps and aerial photograph examination:

Visited? Visit date: Notes from

Documentary evidence:

field visit:

Recommendation Further work?

HER Category: U

#### PRN 11,547 Name: Ty'n-y-coed

Project reference number: 0474

NGR: SH30653627

#### NPRN

Listed Building reference number:

Associated mill site:

#### Relevant placename on OS 2nd edition

Notes from OS Poss site of water wheel - landowner told RF that there was a waterwheel here and that there was a pond to 2nd edition map search:

Notes from early<br/>maps and aerial<br/>photographLabelled 'Ty'n-y-coed' on 1st, 2nd and 3rd edition maps and 'Tyn-y-coed Isaf' on Mmap. Water runs past the<br/>building on Mastermap and probably on the early maps. A pond is labelled to the S on Mastermap but not on the early<br/>maps. The building is unclear or obscured by trees on the Seamless AP.examination:

Visited? Visit date: Notes from field visit:

Documentary evidence:

#### Recommendation

Further work? HER Category:

#### PRN 11,769 Name: Felin Cochwillan

U

Project reference number: 0351

NGR:SH60156985

NPRN 24,661

Listed Building reference number: 3,669

Associated mill site:

#### Relevant placename on OS 2nd edition Felin

Notes from OS Mill races, weirs and sluices. 2nd edition map search:

Notes from early<br/>maps and aerialBuildings on early maps are rep on Mastermap.maps and aerial<br/>photographMill race labelled on Mastermap and visible on Seamless AP.weir on early maps to N present on Mmap.examination:

Visited? Visit date: Notes from field visit: Documentary evidence:

Recommendation Further work? HER Category:

### PRN 11,805 Name: Windmill (Corn)

0021

А

Project reference number:

NGR: SH29732757

NPRN 40,367

Listed Building reference number: 4,309

Associated mill site:

Relevant placename on OS 2nd edition

Windmill

Notes from OS 2nd edition map search:

Notes from early<br/>maps and aerial<br/>photographLabelled 'Windmill (Corn)' on 1st and 2nd edition maps and 'Old Windmill' on 3rd edition maps. 1st and 2nd edition<br/>maps have rectangular building just to SE of the circular windmill. This is not present on 3rd edition or<br/>Mastermap.examination:Mill building is visible but not clear or seamless AP.<br/>Mill building visible on 2009 Google Earth - roofless. Also some site photos on Google Earth (not APs show<br/>that mill is roofless and ruinous but still has some windows and doors remaining and is identifiable as a

Visited? Visit date: 20/03/2012

 
 Notes from field visit:
 Circular windmill of uncoarsed local rubble with some large blocks. Partially collapsed - lower 4 or 5m extant. Doorway openings on NNE and SSE sides. Ground floor window opening to the E. Possibly a blocked window on the ground floor, SW side. 1st floor window opening on S side, partly blocked. Large lintels.

Promiment location. The OS 2nd edition map shows that the windmill was within an area of small fields. Many of the field boundaries have been lost and the windmill now stands within one large field. The 2nd edition map also shows a square structure, probably a barn for corn storage, adjacent to the mill. This feature was not visible on the ground, but there is a platform next to the mill which was probably the structure's location. It would probably be identifiable archaeologically.

Scheduling seems more suitable than Listing for this site.

Documentary<br/>evidence:RecommendationScheduling?Further work?HER Category:A

PRN 11,806 Project reference		nill	
NGR:SH30603209	,		
NPRN 40,368			
Listed Building re	ference number: 19,631		
Associated mill sit	e:		
Relevant placename on OS 2nd edition Windmill			
Notes from OS 2nd edition map search:			
Notes from early maps and aerial photograph examination:	Labelled 'Old Windmill' on 1st and 2nd edition maps. Labelled 'Windmill (Disused)' on Mastermap. Seamless AP - visible, appears to be roofless. Google Earth 2009 - as Seamless AP RC and LB descriptions are useful.		
Visited? V	isit date:		
Notes from field visit:			
Documentary evidence:			
Recommendation			
Further work?			
HER Category:	А		

### PRN 11479 Name: Corn Mill, Porthamdog

**Project reference number:** 0432

NGR: SH57063895

**NPRN** 16,852

Listed Building reference number: 4431

Associated mill site:

Relevant placename on OS 2nd edition Mill

Notes from OS From 6inch map. 2nd edition map search:

Notes from early maps and aerial photograph examination:	Labelled 'Corn Mill' on 1st, 2nd and 3rd edition maps and Ty'r Felin on Mastermap. Seamless AP - building is roofed. Google Earth Street View - building is covered in scaffolding.	
	HER db description - 19th C; went out of use in the mid-20th C & the machinery was sold or scrapped; later 20th C the building was used for a variety of purposes; The building is now to be redeveloped into apartments. (See HER db for full descrip). RC description is useful and also states 'The mill was served by the narrow-gauge Croesor Tramway'. Doesn't state present condition. LB description is useful. Steam-powered flour mill. May now be out of date re current condition/description.	
Visited? Vi	isit date:	
Notes from field visit:		
Documentary evidence:		
Recommendation		
Further work?		
HER Category:	А	
PRN 11804 Project reference r	Name: Windmill number: 0451	
NGR: SH81698046		
NPRN 40,366		
Listed Building ref	ference number:	
Associated mill site	:	
Relevant placenam	e on OS 2nd edition Windmill	
Notes from OS 2nd edition map search:	Also noted by RC. Mill noted as disused on 2nd map	
Notes from early maps and aerial photograph examination:	Labelled 'Windmill (Disused)' on 1st, 2nd and 3rd edition maps and 'The Old Windmill' on Mastermap. Mastermap shows it has been extended since the early maps, although there's a small extension on the 3rd ed. Seamless AP and Seamless AP - building is roofed.	
	Street View - building is converted to dwelling.	
	HER: PRN 11804 'Stone rubble walls, dated 1704. Only the base remains.' PRN 4553 Mill remains on suggested barrow 'There is no evidence to suggest that the remains of the mill at SH 81698046 stand on a barrow. <1>' RC: Descrip is same as HER.	
Visited? Vi	isit date:	
Notes from field visit:		
Documentary evidence:		
Recommendation		
Further work?		
HER Category:	В	

#### PRN 11809 Name: Pant-yr-yn Woollen Factory

Project reference number: 0415

NGR:SH70874537

NPRN

Listed Building reference number: 4707

Associated mill site:

Relevant placename on OS 2nd edition Factory

Notes from OS Aqueduct 2nd edition map search:

Notes from early LB description - machinery still present, incl wheel. maps and aerial photograph examination:

Visited? Visit date:

Notes from field visit:

Documentary evidence:

Recommendation Further work?

HER Category: A

#### PRN 12,000 Name: Aqueduct at Castellmarch Project reference number: 0063

NGR: SH31472975

NPRN 26,195 & 86,332

Listed Building reference number: 4215 & 4215

Associated mill site:

Relevant placename on OS 2nd edition

Notes from OS 2nd edition map search:

Notes from early<br/>maps and aerial<br/>photograph<br/>examination:Not labelled but possibly present on 1st ed. Labelled on 2nd ed. Sluice labelled here on 3rd ed.<br/>Seamless AP - trees obscure feature.

Aqueduct

Visited? Visit date:

Notes from field visit:

Documentary evidence:

Recommendation

Further work? HER Category:

PRN 12,590	Name:	Nant
------------	-------	------

**Project reference number:** 0106

NGR: SH31093844

NPRN 31,406

Listed Building reference number: 4,616

U

Associated mill site:

Relevant placename on OS 2nd edition

Notes from OSMill mentioned in LB, RC & HER descriptions.2nd edition mapsearch:

Notes from early Labelled 'Nant' on 1st, 2nd and 3rd edition maps and Mastermap. maps and aerial Modern OS shows water/drain running by the building. This is present but not obviously water by the photograph buildings on early maps. examination: Seamless AP - buildings are roofed. LB description is useful. Mentions mill pond and threshing machines. Visited? Visit date: Notes from field visit: Documentary evidence: Recommendation Further work?

HER Category: A

#### **PRN 12135** Name: **Snowdon Woollen Factory** 0320

**Project reference number:** NGR: SH50566281

### NPRN Listed Building reference number:

Associated mill site:

Relevant placename on OS 2nd edition Factory

Notes from OS	HER has this as a former corn mill.
2nd edition map search:	

Notes from early Labelled 'Woollen Factory' on 1st edition, 'Snowdon Woollen Factory' on 2nd edition and 'Snowdon Bacon Factory' maps and aerial on 3rd ed. A Nursery is labelled here on Mastermap. Water channel/leat with weir and sluice is present on photograph all 3 early maps. A small section of the channel is present on Mastermap and labelled as a drain. Main examination: mill building is rep on Mastermap. There are some smaller buildings to the E on the early maps (most on 3rd ed), some of which may be present on Mastermap. Seamless AP - Main building is roofed. HER description - states the mill was recoded photographically in advance of conversion. Visited? Visit date: Notes from

field visit:

**Documentary** evidence:

### Recommendation

**Further work? HER Category:** С

#### PRN 12942 Name: **Felin Ynys Goch** 0176

**Project reference number:** 

NGR: SH42744411

NPRN 302,653

#### Listed Building reference number:

Associated mill site:

#### Relevant placename on OS 2nd edition

Notes from OS 2nd edition map search:	PRN & NPRN. NOT labelled as mill on 2nd edition map.
Notes from early maps and aerial photograph examination:	Building present but not labelled as a mill on 1st, 2nd and 3rd edition maps. Possible leat and pond present on all 3 maps. Building is present but not labelled on Mastermap. The possible leat is represented as water on Mastermap. Seamless AP - building appears ruinous. The possible leat is visible in patches between trees. Google Earth 2009 - as Seamless AP. HER description is useful.

Visited?	Visit date: 25/03/2012
Notes from field visit:	Situated within a broad valley north of Ynts-Goch Farm. The east gable survives to full height, with some roof tiles in place, although the rest of the building, which was a simple rectangle, has been demolished or collapsed to ground level or up to 5 courses. Most other material survives of the northern elevation of the building. The gable that survives had its wheel pit to the east of it, very close to the course of the Afon Erch. The stone lintelled opening for the wheel axle, two alcoves and a wooden linteled window with its wooden frame survive within the gable. The wheel pit survives in good condition to the east and the course of the stone lined leat with its sluice from the mill pond to the north can be seen. This indicates it would have been an overshot wheel. The mill pond has been filled in but its outline is traceable and the course of the north-south leat from the river north-east of the former mill pond can still be made out as an earthwork. The building is of uncoursed local rubblestone with larger blocks used as quoins, with a rubblestone core. Joist holes for the first floor and holes for rafters can be seen in the gable end. Demolished rubble surrounds the building, particularly to the west. These include fragments of millstone and decaying timber fragments with metal attachments. These may include parts of the hurt frame. To the east a small stone
	bridge without parapet crosses the river, giving an approach to the mill from the east as well as south-west from Ynys Goch. See Crompton and Davidson for more detail, particularly for information about alcoves and evidence for a pair of millstones. RC description - confirms ruinous state. A few features survive.
Documentary evidence:	Census of 1841 - refers to the farm but not the mill. This could mean that the mill is already out of use at this point or that perhaps some milling is carried out by the farmer. Census of 1919 also doesn't mention mill. (National Archives, Kew) Ynysgoch Farm was offered for sale by public auction in 1921. The land formed part of the endowment of the Dr William Lewis Charity, which raised funds to enable boys in the area to attend University. The description of the land does not include the mill, supporting the note above that it had gone out of use. It mentions a 'Water Power Mill on this Farm', which probably refers to the gorse mill (PRN 5298). (Freehold Accommodation Lands in the Parish of Llanaelhaiarn, Carnarvonshire, 1921; Bangor Archives).
Recommendation	Scheduling
Further work?	Documentary research
HER Category:	Α

#### PRN 15879 Name: Tidal Mill, Y Felinheli

**Project reference number:** 0444

NGR: SH52576786

#### NPRN

Listed Building reference number:

Associated mill site:

#### Relevant placename on OS 2nd edition

Notes from OS<br/>2nd edition map<br/>search:HER site. NOT LABELLED AT THIS NGR ON THE 25 INCH ANGL 2ND edition MAP. NGR probablyNotes from early<br/>maps and aerial<br/>photograph<br/>examination:Lock labelled here on Angl 2nd and 3rd edition maps and on Mmap.

Visited?Visit date:Notes from<br/>field visit:Documentary<br/>evidence:RecommendationFurther work?HER Category:D

PRN 16052	Name:	Sawmill and Related Features, Vaynol Par
<b>Project reference</b>	number:	0350

NGR:SH54476940

#### NPRN

Listed Building reference number:

Associated mill site:

Relevant placename on OS 2nd edition

Notes from OSHER site, NOT PRESENT AT THIS NGR ON 2ND edition MAP, See HER description.2nd edition mapsearch:

Notes from early This NGR is under industrial buildings. maps and aerial photograph examination:

U

Visited? Visit date: Notes from field visit:

Documentary evidence:

Recommendation

Further work?

HER Category:

PRN 17238	Name: Furnace Mill
Project reference	e number: 0466
NGR: SH7977721	7
NPRN 24,855	
Listed Building r	reference number: 83
Associated mill s	ite:
Relevant placena	me on OS 2nd edition Mill
Notes from OS 2nd edition map search:	
Notes from early maps and aerial photograph examination:	<ul> <li>Labelled 'Furnace Mill (Corn)' on 1st edition map and 'Furnace Mill' on 2nd edition map, on 6inch 4th edition and on Mastermap.</li> <li>Mill Race to S present but not labelled on 1st and 2nd edition maps, labelled 'Mill Race' on 4th edition 6inch map and 'Drain' on Mmap.</li> <li>Mill pond possibly present on 1st edition map, present on 2nd edition and 6inch 4th edition and lanelled 'Mill Pond' on Mmap.</li> <li>Seamless AP - building is roofed. Mill race and much of pond obscured by trees.</li> <li>RC descrip: The Old Mill was served by a mill race of Tudor origin and was used 2 centuries ago to carry water to provide power for a blast-furnace on banks of the R Conwy. The blast furnace has long ago disappeared; the power was subsequently used to turn the wheels of the corn mill and later to work the estate sawmills. Mill build in Italianate classical style, 1837.</li> </ul>
Visited?	Visit date:
Notes from field visit:	
Documentary evidence:	
Recommendation	1
Further work?	
HER Category:	Α

### PRN 17239 Name: Melin Cefn-Llanfair (Corn)

Project reference number: 0056 NGR: SH32673395

NGK: 5H52075

NPRN

Listed Building reference number:

Associated mill site: 0057? 482?

Relevant placename on OS 2nd edition Melin

Notes from OS Also sluices to N by Penrhyn-ydyn 2nd edition map search:

Notes from early	Labelled 'Melin Cefn-Llanfair (Corn)' on 1st, 2nd and 3rd edition maps and 'Melin Cefn-Llanfair' on		
maps and aerial	Mastermap.		
photograph	'Mill Stream' labelled to S and Mill Race labelled to N (at SH32513441) on 3rd edition map. Both are present		
examination:	but not labelled on 1st and 2nd eds. HER db states 'On OS ist edition map <1>' Seamless AP - mill race is visible (although looks like field boundary). Mill stream to S is lined by trees but visible in places, eg at SH32853380. Buildings are roofed but seem smaller than on early maps. Google Earth 2009 - as Seamless AP. See also 0057 and 0482. Jaggers, 1978, states the building is a good eg of a farmhouse, barn and mill combined; no machinery; wheelpit survives.		
Visited?	Visit date:		
Notes from field visit:			
Documentary evidence:			
Recommendation	n		
Further work?			
HER Category:	U		

### PRN 18954 Name: Pandy Saethon (Disused)

Project reference number: 0046

NGR: SH28853239

NPRN

## Listed Building reference number:

Associated mill site: 45, 47, 48

Relevant placename on OS 2nd edition Pandy

Notes from OS 2nd edition map search:

Sett entr	
Notes from earl maps and aeria photograph examination:	
Visited?	Visit date:
Notes from field visit:	

Documentary evidence:

#### Recommendation Further work?

HER Category: U

PRN 18959	Name: Felin Isaf (Corn)		
Project reference	number: 0038		
NGR: SH27313050	)		
NPRN 24,667			
Listed Building re	ference number:		
Associated mill sit	e:		
Relevant placenar	ne on OS 2nd edition Felin		
Notes from OS 2nd edition map search:			
Notes from early maps and aerial photograph examination:	Labelled 'Felin Isaf (Corn)' on 1st and 2nd edition maps and 'Felin Isaf (Disused)' on 3rd edition map. Mill race present on all 3 maps, labelled on 2nd edition map only. Seamless AP - lots of tree cover but buildings appear to be roofed. Google Earth 2009 - As seamless AP. RC description - useful description.		
Visited? V	/isit date:		
Notes from field visit:			
Documentary evidence:			
Recommendation			
Further work?			
HER Category:	В		

PRN 19661	Name:	<b>Corn-Drying Kiln, Llidiart Yspytty</b>
I KIN 17001	Tame.	Com-Drying Kim, Endart Tspytty

Project reference number: 0477

NGR: SH55644032

NPRN

Listed Building reference number:

Associated mill site:

Relevant placename on OS 2nd edition

Notes from OS HER site 2nd edition map search:

Notes from early HER description is useful - excavated corn-drying kiln - possible Roman date. maps and aerial photograph examination:

Visited? Visit date:

Notes from field visit:

Documentary evidence:

Recommendation

Further work? HER Category:

#### PRN 19907 Name: 'Mill Pond' and Sluice

В

Project reference number: 0172

NGR: SH51244360

NPRN

Listed Building reference number:

Associated mill site:

Relevant placename on OS 2nd edition Sluice

Notes from OS HM PRN labels this a mill pond. Probably from TG survey. Another pond 100m to SW on 2nd edition & 2nd edition map search:

Notes from early<br/>maps and aerial<br/>photograph<br/>examination:Sluice labelled on 1st. 2nd and 3rd edition maps and Mastermap. Pond is present on all 3 maps. Pond isn't<br/>shown on Mastermap but water continous to run through here.

Visited? Visit date: Notes from field visit: Documentary evidence:

Recommendation

Further work?

HER Category: U

#### PRN 19911 Name: Sluice & Pond N of Dolwgan Isa

Project reference number: 0171

NGR:SH51744327

NPRN

Listed Building reference number:

Associated mill site:

Relevant placename on OS 2nd edition Sluice

Notes from OSWater from sluice runs to Dolwgan Isa.2nd edition mapsearch:

Notes from early<br/>maps and aerial<br/>photograph<br/>examination:Sluice labelled on 1st. 2nd and 3rd edition maps. Pond is present on all 3 maps and on Mastermap. Water possibly<br/>runs past buildings at Dolwgan Isa.

Visited? Visit date: Notes from field visit:

Documentary

evidence:

Recommendation

Further work?

HER Category: U

# PRN 2002; Name: Site of Fulling Mill, Creuwrion 24799

Project reference number: 0481

NGR: SH60507200

NPRN 408572

Listed Building reference number:

Associated mill site:

Relevant placename on OS 2nd edition

Notes from OS 2nd edition map search:	HER site
Notes from early maps and aerial photograph	No feature here on the 1st, 2nd and 3rd edition maps or on Mastermap. Approx NGR?
examination:	PRN 2002 - Documentary evidence for a pandy at Creuwrion. PRN 24799 and NPRN 408572 (SH60497206) - cropmark of building and gully, interpreted as a possible mill (because of the documentary ref above) or folly. Coflein has online photos.

Visited?	Visit date:	
Notes from field visit:		
Documentary evidence:		
Recommendation	n	
Further work?		
HER Category:	U	
PRN 20064 Project reference	Name: e number:	Crawia Mills (Slate) 0330
<b>NGR:</b> SH5358641		
	1)	
<b>NPRN</b> 40,534		
Listed Building	reference nur	nber:
Associated mill s	ite:	
Relevant placena	ame on OS 21	nd edition Mill
Notes from OS 2nd edition map search:	'Tyddyn-y-f	elin' 160m to N.
Notes from early maps and aerial photograph examination:	buildings ar Weir to SE	rawia Mills (Slate)' on 1st edition and 2nd edition and 'New Crawia Slate Works' on 3rd edition maps. The re not labelled on Mastermap but most of the builds shown an the early maps are represented. and water channel from weir are present on all the maps P and Google Earth 2009 - obscured by trees. Not covered by street view.
	No descript	ions in HER or Cofelin.
Visited?	Visit date:	
Notes from field visit:		
Documentary evidence:		
Recommendation	n	
Further work?		
HER Category:	U	

#### PRN 20076 Name: Slate Mill, Clwt-y-bont

0324

Project reference number: NGR: SH57186313

NPRN 406,825 Listed Building reference number: 80,871 Associated mill site: Relevant placename on OS 2nd edition Notes from OS HER, RC & LB site. Labelled as 'Works' on 2nd edition map. 2nd edition map search: Notes from early Buildings present on all 3 early edition maps. Buildings to N of the road are not represented on Mastermap, maps and aerial although buildings are present here on the Seamless AP - probably new? They're not present on Google photograph Earth 2009. examination: Visited? Visit date: Notes from field visit: Documentary

evidence:

#### Recommendation

Further work? HER Category:

# PRN 20223Name:Ynys-y-pandy (Slate Mill)Project reference number:0214

А

NGR:SH54984329

NPRN Listed Building reference number: Associated mill site: Relevant placename on OS 2nd edition Pandy Notes from OS 2nd edition map search: Notes from early Labelled 'Ynys pandy' on 1st edition and 'Ynys-y-pandy' on 2nd and 3rd eds and on mastermap. One, possibly maps and aerial two buildings missing from Mastermap. Water still runs past the buildings on Mastermap. photograph examination: Seamless AP - one building is roofed - the other is unroofed? No description in HER. Visited? Visit date:

Notes from field visit:

Documentary evidence:

Recommendation Further work? HER Category:

## PRN 21156 Name: Copper Crushing Mill, Cwm Llan

Project reference number: 0443

U

NGR:SH62125205

NPRN

Listed Building reference number:

Associated mill site:

Relevant placename on OS 2nd edition

Notes from OSHER site. MILL NOT LABELLED ON 2ND edition MAP.2nd edition mapsearch:

Notes from early maps and aerial photograph examination:

Visited? Visit date:

Notes from field visit:

Documentary evidence:

Recommendation

Further work? HER Category: B

xxxvi

#### PRN 21947 Name: Felin-fawr Slate Works

Project reference number: 0341

NGR: SH61486635

#### **NPRN** 570

Listed Building reference number: Multiple LBs

Associated mill site:

Relevant placename on OS 2nd edition Felin

Notes from OS SAM CN297. Mill Cottage (now Felin Fawr?) to N. 2nd edition map search:

Notes from early LB, HER and RC descriptions show there's lots of extant features. maps and aerial photograph examination:

Visited? Visit date:

Notes from field visit:

Documentary evidence:

#### Recommendation

Further work?

HER Category: A

## PRN 22501 Name: Possible Wheel House, Bertheos

Project reference number: 0407

NGR: SH71935137

NPRN

Listed Building reference number:

Associated mill site:

#### Relevant placename on OS 2nd edition

Notes from OS<br/>2nd edition map<br/>search:HER site. Two aqueducts and a sluice.Notes from early<br/>maps and aerial<br/>photograph<br/>examination:Present on all 3 early maps and Mastermap. Seems to be obscured by trees on Seamless AP.<br/>Google Earth Street View doesn't extend this far.<br/>PRN descrip: 'A rubble-stone building with no roof overhanging the bank of the stream at the bottom of<br/>Bertheos farmstead. Possibly the location of a water wheel.'

Visited? Visit date:

Notes from field visit:	
Documentary evidence:	
Recommendation	
Further work?	
HER Category:	U
PRN 24,057 Project reference	Name: Melin Blwm (Saw Mill) number: 0388
NGR:SH79086112	
NPRN	
Listed Building re	ference number:
Associated mill sit	e:
Relevant placenan	ne on OS 2nd edition Melin
Notes from OS 2nd edition map search:	
Notes from early maps and aerial photograph examination:	Labelled 'Melin Blwm (Saw Mill)' on 1st and 2nd edition maps and 'Gwydyr Saw Mill' on 3rd edition map. The walls of some of the buildings are perhaps rep on Mastermap. Water channel shown here on Mastermap be be related to mill. Seamless AP - obscured by trees. Google Earth Street View - obscured by trees.
Visited? V	HER description - 'The site of a former water mill is now partially used as a car park for walkersThe remains of the mill are very overgrown, though upstanding masonry can be found amongst the undergrowth by the river' (See HER for complete description - useful) <b>isit date:</b> 17/02/12
Notes from field visit:	Quick look. Ruinous.
Documentary evidence:	
Recommendation	
Further work?	
HER Category:	В

PRN 24230 Project reference	Name: Felin (Corn) number: 0008			
NGR:SH17362647	7)			
<b>NPRN</b> 411,332				
Listed Building re	ference number: 19,992			
Associated mill sit	<b>e:</b> (008-013)			
Relevant placenar	ne on OS 2nd edition Felin			
Notes from OS 2nd edition map search:	Mill Race. Dam to NE (follow Mill Race). One of a no. of mill sites along same watercourse.			
Notes from early maps and aerial photograph	Present on 1st, 2nd and 3rd edition maps. Mill race present but not labelled on 1st edition map. Building appears to be roofed and mill race visible on seamless AP.			
examination:	LB - 19th C, wheel gone.			
	Google Earth Street View - Mill building seems overgrown. Mill race not visible on angle of photos.			
Visited? V	<b>'isit date:</b> 21/03/2012			
Notes from field visit:	Building is roofed but overgrown. Remnants of a water wheel, including axle, remain in situ. Some machinery is visible through an opening above the wheel pit, suggesting that there is potentially a lot of machinery remaing in situ. These features are possibly not visible during the summer months as they may be obscured by vegetation. Mill pond to NE of mill and leat traceable in accessible areas. Otherwise as RC and LB descriptions. Building already Listed. Pond and leat not schedulable.			
Documentary evidence:				
Recommendation				
Further work?				
HER Category:	А			

#### PRN 24799 Name: Creuwrion, possible mill site

**Project reference number:** 

# 0467

NGR: SH605720

NPRN 408572; 2002

Listed Building reference number:

Associated mill site:

Relevant placename on OS 2nd edition

Notes from OS 2nd edition map search:

Notes from early maps and aerial photograph examination:	RC descrip: Cropmarks recorded during RCAHMW aerial reconnaissance on 25th July 2006 show the footings of a rectangular building c.10m x 5m, orientated north-south, and set alongside a prominent earthwork gully, possibly a former water channel or trackway. The building foundations are notable in having an open-sided, porticoed entrance on the east side with 2 post-pads for columns or posts. In addition, the stonework on the corners protrudes slightly in a decorative manner. The cropmarks lie close to a documentary record of a fulling mill at Creuwrion (GAT HER 2002), but appear to represent not an industrial building but a more formal structure of some kind, possibly a house or folly. (images refs: AP_2006_3423-4).'
	Listed in Arch Cam CXXX 1981 p 75 as a pre 1547 mill
Visited? V	isit date:
Notes from field visit:	
Documentary evidence:	
Recommendation	
Further work?	
HER Category:	U

PRN	25726	Name:	<b>Dam and Pond? NE of Mount Pleasant</b>

0163

Project reference number:

NGR:SH35244388

NPRN

Listed Building reference number:

Associated mill site:

#### Relevant placename on OS 2nd edition

Notes from OS'Sheepfold' on 2nd ed. HM PRN labelled 'Dam & Pond'. Possibly not mill-related.2nd edition map<br/>search:

Notes from early maps and aerial photograph examination:

Visited? Visit date:

Notes from field visit:

Documentary evidence:

Recommendation Further work?

HER Category: U

#### PRN 25820 Name: Weir and Pond, Ty'n y Parc-mawr

**Project reference number:** 0256

NGR: SH46155450

NPRN

Listed Building reference number:

Associated mill site:

Relevant placename on OS 2nd edition Weir

Notes from OS Also another weir 187m to SE (HM PRN 25,821) 2nd edition map search:

Notes from early Sluice and pond labelled on the OS 2nd edition map. maps and aerial photograph examination:

Visited? Visit date: Notes from

field visit:

Documentary evidence:

Recommendation

**Further work? HER Category:** 

#### PRN 25861 **Felin-bach** Name: 0318

U

**Project reference number:** 

NGR: SH50536208

NPRN

Listed Building reference number:

Associated mill site:

Relevant placename on OS 2nd edition

Felin

Notes from OS 2nd edition map search:

Notes from early Labelled 'Felin-fach' on 1st edition, 'Felin-bach' on 2nd and 3rd eds and on Mastermap. Leat to S on 1st and maps and aerial 2nd edition maps, not on Mastermap. The no. of buildings around the mill increase as the maps progress. Most photograph are still present on Mastermap. examination: Seamless AP - obscured by trees.

Google Earth 2009 and Street View - obscured by trees.

Visited?

Visit date:

Notes from field visit:

Documentary evidence:

# Recommendation

Further work? HER Category:

### PRN 25874 Name: Windmill? Garden feature?

U

Project reference number: 0092

NGR: SH49063823

NPRN

Listed Building reference number:

Associated mill site:

Relevant placename on OS 2nd edition

 Notes from OS
 Circular building - possible windmill? In parkland so possibly a folly.

 2nd edition map search:
 Image: Search search

Notes from early<br/>maps and aerial<br/>photographNot present on 1st edition map, circular feature present on 2nd edition, circular feature with rectangular annexe to<br/>W on 3rd ed. Mastermap - rectangular annexe remains.seamless AP - obscured by trees.examination:

Visited? Visit date: Notes from field visit: Documentary evidence:

Recommendation

Further work?

HER Category: U

PRN	26060	Name:	Power	House	N	of (	Glasfryn	

Project reference number: 0156

NGR: SH40194275

#### NPRN

Listed Building reference number:

Associated mill site:

Relevant placename on OS 2nd edition Mill race; Sluice

Notes from OS 2nd edition map search:	Mill race (HM PRN 19,107) and sluice to E.
Notes from early maps and aerial photograph examination:	Not present on 1st edition map. Building present but not labelled on 2nd edition map. Mill Race is labelled on 2nd ed. Building labelled 'Power House' and mill race is labelled on 3rd edition map. Power House is not rep on Mastermap (although perhaps slight blip in field boundary). Mill race is labelled as 'General Feature' in metadata of Mastermap (ie not 'water'). Seamless AP - obscured by trees

Google Earth - as Seamless AP.

Visited? Visit date:

Notes from field visit:

Documentary evidence:

### Recommendation Further work?

HER Category: U

## PRN 26176 Name: Water Wheel (disused)

0058

Project reference number:

NGR: SH23803405

NPRN

Listed Building reference number:

Associated mill site:

Relevant placename on OS 2nd edition Water wheel

Notes from OS<br/>2nd edition map<br/>search:On Mastermap, not on 2nd edition map.Notes from early<br/>maps and aerial<br/>photograph<br/>examination:Water wheel not present on 1st and 2nd edition maps, although direction of water appears to be controlled.<br/>3rd edition map - water wheel not labelled but possibly represented by rectangular feature. Pond and sluice 35m to<br/>NW.Motes from early<br/>maps and aerial<br/>photograph<br/>examination:Water wheel not labelled 'Water Wheel (disused)'

Visited? Visit date:

Notes from field visit:

Documentary evidence:

## Recommendation

Further work? HER Category:

### PRN 27047 Name: Factory NE of Cefn-isa

В

Project reference number: 0150

NGR: SH49284129

NPRN

Listed Building reference number:

Associated mill site:

Relevant placename on OS 2nd edition Factory

Notes from OS Weir to N. 2nd edition map search:

Notes from early<br/>maps and aerialLabelled 'Factory' on 1st, 2nd and 3rd edition maps. Not labelled on Mastermap. Buildings/structures on early<br/>maps are matched on Mastermap.Photograph

Seamless AP - obscured by trees. Google Earth 2009 - as Seamless AP

Visited? Visit date: Notes from field visit:

Documentary evidence:

examination:

Recommendation Further work?

HER Category: U

PRN 27138 Project reference r	Name:       Pandy Mill (Corn), Machno Falls         number:       0404
NGR: SH80795325	
NPRN 40829	
Listed Building ref	erence number:
Associated mill site	:
Relevant placenam	e on OS 2nd edition Pandy; Mill
Notes from OS 2nd edition map search:	
Notes from early maps and aerial photograph examination:	Labelled 'Pandy Mill (Corn)' on 1st edition, 2nd edition and 3rd edition maps and 'Pandy Mill' on Mastermap. Most of the buildings here on early maps are rep on Mastermap - one is missing. Seamless AP - not v clear and some buildings obscured by trees. Google Earth Street View - difficult to see because of vegetation but mill buildings are possibly ruinous or overgrown.
Visited? Vi	sit date:
Notes from field visit:	
Documentary evidence:	
Recommendation	
Further work?	
HER Category:	U
PRN 27733 Project reference r	Name: Corn Mill, Ysbyty Ifan number: 0411
NGR: SH84164881	
NPRN 24,902	
Listed Building ref	erence number: 18308
Associated mill site	: 0412
Relevant placenam	e on OS 2nd edition Mill
Notes from OS 2nd edition map search:	Mill race and sluices to S.
Notes from early maps and aerial photograph examination:	Labelled 'Corn Mill' on 1st, 2nd and 3rd edition maps and 'Mill (Disused)' on Mastermap. Mill race to S labelled on 1st, 2nd and 3rd edition maps and present and labelled as a Drain on Mastermap. Aqueduct labelled on 1st edition map just to S of mill - not labelled on Mastermap.
Cammadon.	LB - retains machinery, although it was 'to a large degree replaced in the late C19'. Present mill probably rebuild of much earlier one. 'The SW side has a large wheel pit with external pitchback, iron-rimmed waterwheel of approximately 4m diameter; wooden struts and paddles survive, no visible foundry plate.' See LB db for full description. RC description - owned by NT 'who are repairing the building and restoring the waterwheel and machinery.' RC description useful - see Coflein for full descrip, photo and sources.

Visited? Visit date: Notes from field visit: Documentary evidence: Recommendation Further work? HER Category: A

# PRN 27735Name:Pandy, Ysbyty IfanProject reference number:0412

NGR: SH84224870

#### NPRN

Listed Building reference number:

Associated mill site: 0411

Relevant placename on OS 2nd edition Pandy

Notes from OS Labelled 'Pandy' on 1st edition map, not 2nd ed. 2nd edition map search:

Notes from early maps and aerial photograph examination:	Present on all 3 early edition maps but only labelled 'Pandy' on 1st and 3rd eds. Not labelled on 2nd edition map and labelled 'Pandy Isaf' Mastermap. Buildings are represented on Mastermap. Drain connecting 411's mill race to River Conwy runs past the pandy - possible water source? It is rep on all 3 early maps and labelled as a drain on Mastermap.						
	Seamless AP - buildings appear to be roofed. Drain is visible. Google Earth - drain is less obvious. I get the feeling the building is now domestic but thre's no direct evidence for this from APs. Google Earth Street View - barely visible.						
Visited?	Visit date:						
Notes from field visit:							
Documentary evidence:							
Recommendation	n						
Further work?							
HER Category:	U						

PRN	28124	Name:	Penprys	Factory	(Woollen.
T TATA	2012-	1 vanie.	renprys	I actory	(WOULDIN

**Project reference number:** 0111 NGR: SH34993959 NPRN Listed Building reference number: Associated mill site: Relevant placename on OS 2nd edition Factory Notes from OS 2nd edition map search: Notes from early Labelled 'Pen-prys Factory (Woollen)' on 1st edition map, 'Penprys Factory (Woollen, Disused) on 2nd edition maps and aerial map, 'Penprys Factory' on 3rd edition and 'Ffatri' on Mastermap. Mill race to NE on the 3 early maps? Two photograph smaller buildings present on the early maps are not present on Mastermap. The remaining building is roofed on the Seamless AP. Ponds are visible to N and NE on Seamless AP. examination: Google Earth 2009 - mostly obscured by trees. Visited? Visit date: Notes from field visit: **Documentary** evidence: Recommendation **Further work? HER Category:** U

### PRN 28417 Name: Ffridd-pandy Project reference number: 0185

NGR: SH50274541

**NPRN** Listed Building reference number: Associated mill site: Relevant placename on OS 2nd edition Pandy Notes from OS 2nd edition map search: Notes from early Labelled 'Fridd-pandy' on 1st, 2nd and 3rd edition maps and on Mastermap. Water running towards building on maps and aerial 2nd and 3rd edition maps is labelled as a drain on Mastermap. photograph Seamless AP - building is possibly ruinous. examination: Google Earth 2009 - possibly ruinous.

Visited? Visit date:

Notes from field visit:
Documentary evidence:
Recommendation
Further work?

HER Category: U

# PRN 29390 Name: Felin-wen (Flour)

Project reference	number: 0321
NGR: SH50966318	3
NPRN	
Listed Building re	ference number:
Associated mill sit	e:
Relevant placenan	ne on OS 2nd edition Felin
Notes from OS 2nd edition map search:	PRN 29390 Corn drying kiln to SW. Mill race to E. 'Tyddyn Corn' 400m to E.
Notes from early maps and aerial photograph examination:	Labelled 'Felin-wen (Flour)' on 1st edition, 2nd edition and 3rd edition maps and Y Felin Wen on Mastermap. Mill race to S present on early maps and Mastermap and labelled on 2nd and 3rd eds. Weir and sluice labelled on most of the early maps and weir labelled on Mmap. Most buildings rep on early maps are present on Mastermap. Seamless AP - not v clear but most of the builds appear to be roofed. Mill race obscured by trees. Google Earth 2009 - AS Seamless AP. Street View - obscured by trees.
Visited? V Notes from	PRN 29390 - HER description implies it's a good eg of a kiln. isit date:
field visit:	
Documentary evidence:	
Recommendation	
Further work?	
HER Category:	U

PRN 29440 Project reference i	Name: Corn Mill, Bodfean number: 0088				
NGR: SH33043769					
NPRN 409,126					
Listed Building re	ference number:				
Associated mill site	e:				
Relevant placenan	ne on OS 2nd edition Mill				
Notes from OS 2nd edition map search:	Sluices and weirs along river to NW.				
Notes from early maps and aerial photograph examination:	Labelled 'Corn Mill' on 1st and 2nd edition and 'Corn Mill (Disused)' on 3rd edition maps. Labelled 'Mill (disised) on Mastermap. Mill dam, pond and leat present on all the early maps. Mill dam labelled on each. A couple of buildings are not present on Mastermap. Pond and leat are present on Mastermap. Seamless AP - mostly covered by trees so cannot see condition of buildings or pond and leat. Google Earth 2009 - as Seamless AP. HER - Neglected state and overgrown RC description - has lots of info and suggests it was unusually sophisticated. May be worth getting in touch with them for more info.				
Visited? V	isit date: 25/01/2012				
Notes from field visit:	Unable to access mill site - now completely surrounded by woodland and track is on private land. A shoot was taking place here on day of visit. Mill pond was possibly just visible in places through the trees.				
	Leat to N of Yr-efail survives v well (photos 7&8). The section from the rd to the SE is visible and extends out of sight to an inaccesible area. Here the leat is about 1.6m wide. It has probably silted up slightly because it would have gone beneath the road. Cut channel may be revetted - moss covered at the moment. Leat probably should be scheduled if the mill is scheduled. Weir visible from road over estate wall, looking SW. Poss scheduling candidate based on RC descrip, but needs site visit to mill building to confirm				
	1 - Relict mill site with evidence for water power system. E - Site needing further investigation.				
Documentary evidence:	Caernarfon Archives XD2/6262 Draft lease of October 11th 1838 with plan of new mill. The documents state that the mill is rebuilt at this date. The plan shows that the leat is on the current course. XD2/7857. March 1799 (before the mill was rebuilt). Richard Williams tenant pays £34 annual rent in half-yearly instalments. XD2/7833. 1773. Mill rented with Bryn y Gorse by Richard Williams for £24 annual rent. Mill was part of Bodfean Estate				
Recommendation	Possible scheduling candidate				
Further work?	Contact RC. Documentary.				
HER Category:	A				

PRN 29464Name:Felin-EsgobProject reference number:0357NGR: SH58807120NPRN 305,476Listed Building reference number:

Associated mill site:

Relevant placenan	ne on OS 2nd edition Felin
Notes from OS 2nd edition map search:	
Notes from early maps and aerial photograph examination:	Labelled 'Felin-Esgob (Corn)' on 1st edition and 'Felin-Esgob' on 2nd and 3rd edition maps. Some walls are rep on Mastermap - perhaps indicating the buildings are ruinous. Seamless AP - obscured by trees. Google Earth 2009 - as Seamless AP. Street View doesn't extend here. HER and RC descrips imply the site is no longer extant.
Visited? V	isit date:
Notes from field visit:	
Documentary evidence:	
Recommendation	
Further work?	
HER Category:	U

PRN 29503	Name:	Wardle Storeys Factory, I	Former Site of,
-----------	-------	---------------------------	-----------------

Project reference number: 0355

NGR: SH59367113

NPRN

Listed Building reference number:

Associated mill site:

Relevant placename on OS 2nd edition

Notes from OS HER site - NOT PRESENT ON 2ND edition MAP. See HER descrip. 2nd edition map search:

Notes from early maps and aerial photograph examination:

Visited? Visit date: Notes from

field visit:

Documentary evidence:

Recommendation

Further work?

HER Category: D

#### PRN 29705 Name: Penychen Mill, Afon Wen

Project reference number: 0476

NGR:SH43803750

#### NPRN

Listed Building reference number:

Associated mill site:

Relevant placename on OS 2nd edition

Notes from OS HER site 2nd edition map search:

Notes from early<br/>maps and aerial<br/>photograph<br/>examination:HER description: 'Documentary records indicate the presence of a medieval mill on the west bank of the<br/>Afon Wen. The location of this is unknown. <1> <2>' Trust Report G1854, Rep 551; Trust Report G1854,<br/>report G1854, Rep 551; Trust Report G1854, Rep 551; Trust Report G1854,<br/>report G1854, Rep 551; Trust Report G1854, Rep 551; Trust Report G1854,<br/>report G1854, Rep 551; Trust Report G1854, Rep 551; Trust Report G1854,<br/>report G1854, Rep 551; Trust Report G1854, Rep 551; Trust Repor

Visited? Visit date:

Notes from field visit:

Documentary evidence:

#### Recommendation

Further work?

HER Category: U

#### PRN 29838 Name: Corn Mill, Bontnewydd

Project reference number: 0297

NGR: SH48335984

NPRN 24,658

Listed Building reference number:

Associated mill site: 298

#### Relevant placename on OS 2nd edition Mill

Notes from OS Sluices, mill race and weir to E. 2nd edition map search: Notes from early Labelled 'Corn Mill' on 1st, 2nd and 3rd edition maps and 'Caer Felin' on Mastermap. Mill race to NE labelled maps and aerial on all 3 early edition maps. A small section of mill race is present on Mastermap. photograph One main building present on early maps is rep on Mastermap. The others have been extended/replaced examination: or lost. Seamless AP - main mill building is roofed. Mill race isn't visible - much is obscured by trees. Google Earth 2009 - as Seamless AP. Google Earth Street View - main build is partially visible. Appears to be in good condition. Visited? Visit date: 20/01/2012

li

Notes from field visit:	Mill race: No access to mill race area. Earthwork traces visible as 2 banks in places between trees from other side of the river. Mill race near the guaging station has been trashed.
	Mill building: See report in HER for full descrip. Substantial survival of original fittings - windows, lintels, hipped roof. Rendered stone. No surviving machinery. Upper mill stone on floor outside mill building, on its N side.
	River; weir visible. Bank where leat returned water to river has been modified?
Documentary evidence:	Bangor University Archives: SALE Catalogue 221. Mill sold after insolvency on 30 September 1855.
Recommendation	Listing?
Further work?	
HER Category:	А

PRN 30571	Name:	Kiln
Project reference	e number:	0001

NGR:SH16292552

#### NPRN

Listed Building reference number:

Associated mill site:

Relevant placename on OS 2nd edition Kiln

Notes from OS<br/>2nd edition map<br/>search:No obvious mill. Next to a harbour/slipway. One other building just to its W.Notes from early<br/>maps and aerial<br/>photograph<br/>examination:Not present on Mastermap.<br/>Feature just to N of point on seamless AP. There's a building just to W of the point on the AP that's probably<br/>the same as that to the W on the 2nd edition map.<br/>LABELLED AS LIMEKILN ON 3RD edition MAP.Visited?Visit data:

Visited?	Visit date:			
Notes from field visit:				
Documentary evidence:				
Recommendati	on			
Further work?				
HER Category	: U			

PRN 30708 Project reference	Name: number:	<b>Mill dam,</b> 0327	Nant-y-waun		
NGR:SH71725956	5				
NPRN					
Listed Building re	ference nur	nber:			
Associated mill site	e:				
Relevant placenan	ne on OS 21	nd edition	Mill dam		
Notes from OS 2nd edition map search:					
Notes from early maps and aerial photograph examination:	labelled on associated r from the S of	Pond is present on all 3 early edition maps and Mastermap. 'Mill Dam' labelled on 2nd and 3rd eds. Sluice is labelled on all 3 eds. Water appears to run to Tal-y-waun 160m to S, which seems most likely to be the associated mill? 2nd and 3rd edition maps show a sluice at Tal-y-waun and 3rd edition map shows water running from the S of the buildings. The two largest buildings shown on the early maps are represented on Mastermap.			
	Seamless A	P - The buildin	gs appear roofed. The water channels aren't obvious but the photo isn't v clear.		
	isit date:				
Notes from field visit:					
Documentary evidence:					
Recommendation					
Further work?					
HER Category:	U				
PRN 30931 Project reference i	Name: number:	Felin Pent	tir (Corn)		
NGR:SH57096728	3				
NPRN					
Listed Building re	ference nur	nber:			
Associated mill site	e:				
Relevant placenan	ne on OS 21	nd edition	Felin		
Notes from OS 2nd edition map search:					
Notes from early maps and aerial photograph examination:	ed map. No on all 3 earl	buildings prese y edition maps	i)' on 1st edition, 'Felin Pentir (Corn)' on 2nd edition and 'Felin Pentir (Disused)' on 3rd ent on Mastermap but nearby bridge is called Pont y Felin. Mill race is labelled and is labelled as a drain on Mastermap. lings and mill race obscured by trees.		

on all 3 early edition maps and is labelled as a drain on Mastermap. Seamless AP - site of buildings and mill race obscured by trees. Google Earth 2009 - as Seamless AP. Street View - obscured by trees.

Visited? Visit date: Notes from field visit: Documentary evidence: Recommendation Further work? U

## PRN 31125 Name: Melin-Ffridd-lwyd (Corn)

Project reference number: 0090

NGR: SH43893760

NPRN 411,545

Listed Building reference number:

Associated mill site:

Relevant placename on OS 2nd edition Melin

Notes from OS<br/>2nd edition map<br/>search:See DC Amendments table / ask DC about this area re mills.Notes from early<br/>maps and aerial<br/>photograph<br/>examination:Labelled 'Melin-Ffridd-lwyd (Corn)' on 1st edition and 2nd edition and 'Melin-Ffridd-lwyd (Disused)' on 3rd edition<br/>maps and aerial<br/>photograph<br/>examination:Labelled 'Melin-Ffridd-lwyd (Corn)' on 1st edition and 2nd edition and 'Melin-Ffridd-lwyd (Disused)' on 3rd edition<br/>maps and aerial<br/>photograph<br/>examination:Labelled 'Melin-Ffridd-lwyd (Corn)' on 1st edition and 2nd edition and 'Melin-Ffridd-lwyd (Disused)' on 3rd edition<br/>maps. Not labelled on Mastermap. Appears to be leat and possible pond on the early maps. Mastermap and<br/>Seamless AP shows the area is now more built up than it was on the early maps. Possible pond area is now<br/>partly built over.<br/>Google Earth 2009 - some of the buildings now demolished??

HER description - modern buildings grouped around a 19th C industrial build, probably a woollen mill. Coflein - no descrip.

Visited? Visit date: Notes from field visit: Documentary evidence: Recommendation Further work? HER Category: U

PRN 32555	Name: Felin Isaf (Corn)		
Project reference i	number: 0207		
NGR:SH52524273			
NPRN 24,665			
Listed Building re	ference number:		
Associated mill site	e:		
Relevant placenan	ne on OS 2nd edition Felin		
Notes from OS 2nd edition map search:			
Notes from early maps and aerial photograph examination:	Labelled 'Melin Isaf (Corn)' on 1st edition, 'Felin Isaf (Corn)' on 2nd and 3rd edition maps and 'Felin Isaf' on Mastermap. Northernmost building of the complex is labelled 'Ty'r Odyn' on Mastermap. Seamless AP - Appears to be ruinous. RC description - roofless but sounds v impressive with leat from E (not sure which feature on early maps - needs more time).		
Visited? V	isit date: 23/02/12		
Notes from field visit:	<ul> <li>Roofless and unstable structure. 3 storey mill built of regular, coursed local masonry. Gable-ended. Large worked blocks, 75cm x 40cm. The blocks show marks from the blasting of the stone during quarrying, helping to date their production. Blocked windows.</li> <li>Extension and wheel pit to S.</li> <li>Cart entrance in N side of mill.</li> <li>No surviving machinery.</li> <li>Clear evidence of stone-lined tail race leading to river.</li> <li>Mill race survives well. It no longer contains water. The mill race serves Pandy Clenenney (206) too.</li> <li>1 - Relict mill site with evidence for water power system.</li> </ul>		
Documentary evidence:			
Recommendation	Scheduling?		
Further work?			
HER Category:	Α		

PRN	34224	Name:	Poss Leat?

Project reference number: 0002

NGR:SH15622536

NPRN

Listed Building reference number:

Associated mill site:

**Relevant placename on OS 2nd edition** F

Notes from OS Poss leat. May not be related to a mill. 2nd edition map search:

Notes from early maps and aerial photograph examination:	Looks the same on 1st, 2nd and 3rd edition maps. 'Leat' runs past outbuildings. Cannot see it on AP because of tree cover.
Visited?	Visit date:
Notes from field visit:	
Documentary evidence:	
Recommendatio	n
Further work?	
HER Category:	U
PRN 34225	Name: Pwll-melyn
Project referenc	e number: 0003
NGR:SH149025	81
NPRN	

Listed Building re	ference number:
Associated mill site	<b>e:</b> 004
Relevant placenan	ne on OS 2nd edition Melyn
Notes from OS 2nd edition map search:	Building labelled 'Pwll-melyn' on 2nd edition map. Present but not labelled on Mastermap. Melyn not melin. There's a pond 100m to NW (004). May not be related.
Notes from early maps and aerial photograph examination:	Melyn not melin therefore unlikely to be a mill site.
Visited? V	isit date:
Notes from field visit:	
Documentary evidence:	
Recommendation Further work?	
HER Category:	С

#### PRN 34226 Name: Pwll Bron-llwyn

Project reference number: 0004

NGR: SH14822593

#### NPRN

Listed Building reference number:

Associated mill site: 003

Relevant placename on OS 2nd edition Pwll

Notes from OSPond labelled Pwll Bron-llwyn on OS 2nd edition map. Possibly the the pond referred to in 003 (PRN 34225)2nd edition mapPwll-melyn. Pond is present but larger on Mastermap.search:

Notes from early maps and aerial photograph examination:

Visited? Visit date:

Notes from field visit:

Documentary evidence:

#### Recommendation

Further work?

HER Category: U

## PRN 34227 Name: Leat and pond

Project reference number: 0005

NGR: SH11692174

NPRN

#### Listed Building reference number:

Associated mill site:

#### Relevant placename on OS 2nd edition

Notes from OS<br/>2nd edition map<br/>search:Prob nothing mill-related.Notes from early<br/>maps and aerial<br/>photograph<br/>examination:Looks the same on 1st, 2nd and 3rd edition maps.<br/>Is visible on seamless AP.

Visited? Visit date: Notes from field visit: Documentary evidence:

Recommendation **Further work? HER Category:** 

#### **PRN 34228** Kiln (Disused) Name:

0006

U

**Project reference number:** 

NGR: SH17222637

**NPRN** 

Listed Building reference number:

007;008 Associated mill site:

Relevant placename on OS 2nd edition Kiln

Notes from OS Town context. 007 35m to E. 2nd edition map search: Notes from early 006 & 007: Labelled on the 1st and 2nd edition maps. Not labelled on the 3rd edition map but circular features maps and aerial could rep the kilns. Each of the maps show features that could rep the kilns but none of the maps puts these photograph features in the same spot. Therefore NGRs need confirmation. examination: Could be limekilns but there's a corn mill approx 140m to NE. Visited? Visit date: Notes from field visit:

Documentary evidence:

# Recommendation

Further work? **HER Category:** 

#### PRN 34229 Name: Kiln (Disused) .

U

Project reference number:	0007	
NGR: SH17242636		
NPRN		
Listed Building reference number:		
Associated mill site: 006;	008	
Relevant placename on OS 2	and edition Kiln	

Notes from OS 2nd edition map search:	Town context. 006 35m to W.
Notes from early maps and aerial photograph examination:	006 & 007: Labelled on the 1st and 2nd edition maps. Not labelled on the 3rd edition map but circular features could rep the kilns. Each of the maps show features that could rep the kilns but none of the maps puts these features in the same spot. Therefore NGRs need confirmation. Could be limekilns but there's a corn mill approx 140m to NE.
Visited? V Notes from field visit:	'isit date:
Documentary evidence:	
Recommendation Further work? HER Category:	U
inter caregory.	

## PRN 34231 Name: Felin-nant

Project reference number: 0009

NGR: SH18252681

NPRN 411,333

Listed Building reference number:

Associated mill site: (008-013)

### Relevant placename on OS 2nd edition

U

Notes from OS Dam to SW (follow Mill Race). One of a no. of mill sites along same watercourse (008-013). 2nd edition map search:

Felin

Notes from early maps and aerial photograph examination:	Present and labelled on 1st, 2nd and 3rd edition maps. Not present on Mastermap Cannot be seen on seamless map because of tree cover. RC description - only small fragment of stone wall is visible, heavily overgrown.
Visited?	Visit date:
Notes from field visit:	
Documentary evidence:	
Recommendation	1

Further work? HER Category:

#### **PRN 34232** Name: Melin-Bodwrdda Mill House **Project reference number:** 0010 NGR: SH18852729 NPRN 16,518 Listed Building reference number: 20,007 Associated mill site: (008-013) Relevant placename on OS 2nd edition Melin Notes from OS LB & NPRN aren't the mill. One of a number of mill features along same watercourse (008-013). 2nd edition map search: Notes from early Present and labelled on 1st, 2nd and 3rd edition maps. But not right next to water so melin name might come maps and aerial from another mill along the same watercourse? RC description confirms that this appears to be cottage photograph associated with mill 0011. examination: Covered by trees on seamless map. Visited? Visit date: 20/03/2012 Notes from Viewed from road. Single storey cottage with 2 windows on E side. Gable ended chimneys. Rubble built. field visit: This is probably the house associated with mill site 011 (PRN 34233). The OS 2nd edition map as shows a small building next to the house - Crompton implies that this was another mill, but this is questionable. **Documentary** evidence: Recommendation **Further work? HER Category:** В

# PRN 34233 Name: Melin Bodwrdda

Project reference number: 0011

NGR: SH18942736

NPRN 411,334

Listed Building reference number:

Associated mill site: (008-013)

Relevant placename on OS 2nd edition

Notes from OSRC site. Building not labelled on OS. One of a number of mill features along same watercourse (008-013).2nd edition mapsearch:

Notes from early maps and aerial photograph examination:	Building present but not labelled on 1st, 2nd and 3rd edition maps. Sluice labelled just to N on all three maps. Just one building present on 1st edition map. 2nd and 3rd edition maps show a building attached to the NW of the original and another smaller separate building to the NW. Seamless AP shows the larger building that is present on the 2nd and 3rd edition maps -the building is still roofed. This building is also shown on Mastermap. The other two buildings are not represented on Mastermap and trees obscure their locations on the Seamless AP. See Coflein for good description.
Visited? V	<b>'isit date:</b> 20/03/2012
Notes from field visit:	Odyn - Crompton's (RC) 'later building' is an odyn/corn-drying kiln. The odyn is a rubble stone building. Massive blocks have been used in the building's construction. The brick forming the kiln element of the building appears inserted because it abutts the main rubble walls of the building. The bricks are blue-red in colour, stretcher bond, forming a curve up to the main floor joist for the upper floor. The joist is original. The lst floor floor is not original. The kiln itself is late. Some metalwork remains. The building has an original 2 part door on the S side. It has another door on the upper floor on the W gable end. 1st floor internally - A frame trusses visible. The rafters and roof have been replaced and reslated. Crompton states that this building isn't on the OS 1st edition map but does appear on the 2nd edition, pinpointing a construction window.
	Mill building - gabled, uncoarsed rubble built. Considerably older than the adjacent odyn. The roof has collapsed. Bits of woodwork survive. There is a door opening at ground floor level on the S side, with shallow stone voussoir. There is another door at 1st floor level in the W gable. Window in the S side, with voussoir as before. Also ventilation slit in S side. Stone lined wheel pit to E of the building. There are fragments of machinery here but the wheel has gone. The tail race is virtually non existant as the water runs straight into the river from the mill. The leat running to the mill is not accessible. Fragments of machinery are visible inside the mill. The whole mill site is heavily overgrown and a large scale tyredump here makes access difficult.
	Mill site 10 (PRN 34232) is probably the miller's house.
Documentary evidence:	
Recommendation	Mill- schedule. Odyn- LB?
Further work?	Documentary
HER Category:	A/B
PRN 34234	Name: Pandy-Bodwrdda
Project reference	
NGR: SH19062745	
NPRN 411,335	
Listed Building re	ference number:
Associated mill sit	<b>de:</b> (008-013)
Relevant placenan	ne on OS 2nd edition Pandy
Notes from OS 2nd edition map search:	One of a number of mill features along same watercourse (008-013).

Notes from early	Labelled as Pandy-Bodwrdda on the 1st, 2nd and 3rd edition maps. All three maps show total of three
maps and aerial	buildings.
photograph	Mastermap only shows the easternmost building.
examination:	All 3 builds concealed by trees on Seamless AP.
	See Coflein for useful description - mill building is roofless, but walls and gables to full height. Waterwheel

Visited?	Visit date:
Notes from field visit:	Not easily accessible - no public footpath/access. RC description suggests it's a good example.
Documentary evidence:	
Recommendatio	on
Further work?	
HER Category:	В

# PRN 34235 Name: Turbine House?

Project reference number: 0013

NGR:SH19062757

**NPRN** 411,343

Listed Building reference number:

Associated mill site:

Relevant placename on OS 2nd edition

Notes from OS 2nd edition map search:	RC site. Nothing on 2nd edition map. See Coflein. One of a number of mill features along same watercourse (008-013).
Notes from early maps and aerial photograph examination:	Not present on 1st and 2nd edition map but present with aqueduct and sluice on 3rd edition map. A feature at this location is present on Mastermap. Concealed by trees and shadow on Seamless AP. Google Earth 2009 AP - fewer shadows but lots of tree cover.
Visited? V	isit date:
Notes from field visit:	
Documentary evidence:	
Recommendation	
Further work?	
HER Category:	С

PRN	34236	Name:	Corn	Mill?
	34430	rame.	COLI	

**Project reference number:** 0014

NGR: SH22682791

NPRN 24,674 Listed Building reference number: Associated mill site: Relevant placename on OS 2nd edition Notes from OS RC site. Nothing here on 2nd edition map. No description in Coflein. 2nd edition map search: Notes from early No features here on 1st, 2nd and 3rd edition maps. No water nearby. maps and aerial Building called Rhiwenfa near this NGR on Mastermap (modern - not present on the 3 early maps) photograph Rhiwenfa is present on the Seamless AP. examination: No description in Coflein. Wrong NGR? Visited? Visit date: Notes from field visit: Documentary evidence: Recommendation **Further work? HER Category:** U

#### PRN 34237 **Hen-felin** Name: **Project reference number:** 0015

NGR: SH23692790

NPRN

Listed Building reference number:

Associated mill site: 0016

Relevant placename on OS 2nd edition

Notes from OS 0016 is 140m to N. 2nd edition map search: Notes from early Present on 1st, 2nd and 3rd edition maps, labelled 'Hen-felin'. maps and aerial Buildings are present on Mastermap, still labelled 'Hen-felin'. Watercourse (leat?) running past is still photograph present on Mastermap. examination: Northernmost building is visible on seamless AP - it appears to be roofless (BUT see below). The other buildings are obscured by trees. Much of the watercourse is visible on the seamless AP. Google Earth - northernmost building appears to be roofed. Otherwise, as seamless AP. Margaret Dunn told AAB it's worth a visit.

Visited? Visit date: 20/03/2012

Notes from field visit:	Gable ended building, orientated NE-SW. Blocked entrance on NE end. Set into the bank/hillside. The wheel pit and opening for the wheel axle is on the SW side. It would have been an overshot wheel. The wheel pit is deep and stone lined. The leat (natural stream) passes the mill from the W. It is still in water. There is no machinery remaining. The building is roofless. It is constructed of uncoarsed local rubble and includes some large blocks. There is a large buttress on the SW corner. The NE gable has mostly collapsed and a tree is growing through this area. The whole site is overgrown. The outbuilding to the N has recently been re-roofed. The outbuilding to the W is obscured by trees. 1 - Relict mill site with evidence for water power system.	
Documentary evidence:		
Recommendation	Scheduling?	
Further work?	Documentary	
HER Category:	А	
PRN 34238 Name: Ty'r-felin Project reference number: 0016 NGR: SH23682806 NPRN		
Listed Building reference number:		
Associated mill sit	e: 0015	

# Relevant placename on OS 2nd edition Felin

Notes from OS 0015 is 140m to S. 2nd edition map search:

Notes from early Not near watercourse. Probably house named after mill to S (0015) maps and aerial photograph examination:

Visited? Visit date: Notes from

field visit:

Documentary evidence:

# Recommendation

Further work? HER Category: C PRN 34239 Trefollwyn Name:

0017

**Project reference number:** 

NGR: SH26902797

NPRN

Listed Building reference number:

Associated mill site:

Relevant placename on OS 2nd edition Ollwyn

Notes from OS From Olwyn to Ollwyn? Not v convincing perhaps. No obvious water supply. Also Trefollwyn bach 360m 2nd edition map search:

Notes from early maps and aerial photograph examination:

Visited? Visit date: Notes from

field visit:

Documentary evidence:

Recommendation Further work? **HER Category:** 

#### **PRN 34240** Leat (disused) next to Na Name: 0018

**Project reference number:** 

NGR: SH29432556

**NPRN** 

Listed Building reference number:

Associated mill site:

Relevant placename on OS 2nd edition Leat

Notes from OS 'Leat (disused)' labelled on Mastermap and possibly visible on 2nd edition map. 2nd edition map search: Notes from early Leat present on 3rd edition map, not definite on 1st and 2nd.

maps and aerial Labelled as 'Leat (disused)' on Mastermap. Runs to buildings at Nant to the N. photograph Just about visible on Seamless AP examination: N part of leat visible on Google Earth 2009 but S part not clear.

Visited? Visit date: Notes from field visit:

Documentary evidence:

Recommendation

Further work? HER Category:

## PRN 34241 Name: Sluice SW of Plas Neigwl

D

**Project reference number:** 0019 NGR: SH27092890 **NPRN** Listed Building reference number: Associated mill site: 0020 Relevant placename on OS 2nd edition Sluice Notes from OS 2nd edition map search: Notes from early Only labelled on 2nd edition map but seems to be present on 1st. Weir labelled here on 3rd. maps and aerial Not present/labelled on Mastermap. photograph Nothing visible on seamless AP but there are numerous trees possibly in the way. examination: Water runs towards Plas Neigwl. Visit date: Visited? Notes from field visit: **Documentary** evidence: Recommendation Further work? **HER Category:** U

#### PRN 34242 Name: Sluice S of Plas Neigwl

Project reference number: 0020

NGR: SH27272884

#### NPRN

Listed Building reference number:

Associated mill site: 0019

Relevant placename on OS 2nd edition Sluice

Notes from OS 2nd edition map search:

Notes from early<br/>maps and aerial<br/>photographLabelled on 2nd edition map, not 1st Mastermap. Two sluices labelled here on 3rd edition map.<br/>Nothing visible on seamless AP - trees.Water runs towards Plas Neigwl.examination:

Visited? Visit date:

Notes from field visit:

Documentary evidence:

#### Recommendation

Further work? HER Category:

# PRN 34243 Name: Bryn-yr-odyn

U

Project reference number: 0022

NGR:SH29522405

 NPRN

 Listed Building reference number:

 Associated mill site:

 Relevant placename on OS 2nd edition
 Odyn

 Notes from OS and edition map search:

 Notes from early place name - name remains Bryn-yr-odyn on 1st, 2nd and 3rd edition maps. It's Bryn 'Rodyn on Mastermap. No features on maps or APs.

 Notes from early and aerial photograph

 No features on maps or APs.

Visited? Visit date:

Notes from field visit:

Documentary evidence:

Recommendation Further work? **HER Category:** 

#### PRN 34244 Name: Tyddyn-peiswyn 0023

Е

# **Project reference number:**

NGR: SH29742453

NPRN

Listed Building reference number:		
Associated mill site	e:	
Relevant placenan	ne on OS 2nd edition Peiswyn	
Notes from OS 2nd edition map search:	Peiswyn means 'chaff' in English	
Notes from early maps and aerial photograph examination:	Place name - name remains Tyddyn-peiswyn on 1st, 2nd, 3rd eds and Mastermap maps.	
Visited? V	isit date:	
Notes from field visit:		
Documentary evidence:		
Recommendation		
Further work?		
HER Category:	С	

#### PRN 34245 Name: Corn Farm

Project reference number: 0024

NGR:SH30882569

#### NPRN

Listed Building reference number:

Associated mill site:

Relevant placename on OS 2nd edition Corn

Notes from OS Welsh dictionary has a number of translations for corn. Horse-gin here on 2nd edition so possible power from that. 2nd edition map search:

Notes from early<br/>maps and aerial<br/>photograph<br/>examination:Place name - remains the same on 1st to 3rd edition and Mastermap maps. Corn can also mean promontory,<br/>point; mountain top or cairn. probably not a mill-related site.

Visited? Visit date:

Notes from field visit:

Documentary evidence:

#### Recommendation

Further work?

HER Category: U

## PRN 34246 Name: Melin Soch

Project reference number: 0025

NGR: SH31142857

NPRN 411,676

Listed Building reference number:

Associated mill site:

#### Relevant placename on OS 2nd edition

Notes from OS<br/>2nd edition map<br/>search:Mill Race to NWNotes from early<br/>maps and aerial<br/>photograph<br/>examination:Labelled 'Melin Soch (Corn) on 1st, 2nd and 3rd edition maps. Mill Race and dam to N (present but not labelled<br/>on 1st edition, labelled on 2nd and 3rd) Labelled Melinsoch on Mastermap.<br/>Building visible and roofed on seamless AP. Mill race just visible in parts on seamless AP.<br/>Google Earth 2009 as seamless AP.<br/>Useful description in Coflein - states mill building has been converted to a house.

Melin

Visited? Visit date:

Notes from field visit: Documentary evidence: Recommendation Further work?

HER Category: B

# PRN 34247Name:Tyddyn-cornProject reference number:0026

NGR:SH24332985

#### NPRN

Listed Building reference number:

Associated mill site:

examination:

#### Relevant placename on OS 2nd edition Corn

Notes from OS<br/>2nd edition map<br/>search:Welsh dictionary has a number of translations for corn. Sluice to N.Notes from earlyPlace name - remains the same on 1st to 3rd edition and Mastermap maps. Corn can also mean promontory,

 Notes from early
 Place name - remains the same on 1st to 5rd edition and Mastermap maps. Corn can also mean promotion

 maps and aerial
 point; mountain top or cairn. Probably not a mill-related site.

 photograph
 Place name - remains the same on 1st to 5rd edition and Mastermap maps. Corn can also mean promotion

Visited? Visit date: Notes from field visit: Documentary evidence: Recommendation Further work?

HER Category: U

## PRN 34248 Name: Site of Water Wheel 1, Me

Project reference number: 0027

NGR: SH21702929

**NPRN** 411,541

Listed Building reference number:

Associated mill site:

#### Relevant placename on OS 2nd edition

Notes from OS 2nd edition map search:	Identified from RC point.
Notes from early maps and aerial photograph examination:	RC site - building present at this NGR but not labelled on the 1st, 2nd and 3rd edition maps. Seamless AP - building is roofed, trees cover waterwheel spot. Google Earth 2009 - as Seamless AP. RC states that the building's been converted but some associated features still exist.
Visited? V	isit date:
Notes from field visit:	
Documentary evidence:	
Recommendation	
Further work?	
HER Category:	В

# PRN 34249Name:Site of Water Wheel 2, MeProject reference number:0028

NGR:SH21652920

NPRN 411,542

Listed Building reference number:

Associated mill site:

#### Relevant placename on OS 2nd edition

Notes from OS 2nd edition map search:	Identified from RC point.
Notes from early maps and aerial photograph examination:	RC site - building present at this NGR but mill/waterwheel not labelled on the 1st, 2nd and 3rd edition maps. Seamless AP - building is roofed, waterwheel spot is in shadow. Google Earth 2009 - building is roofed, waterwheel spot is covered by trees. RC description - pond filled in but some features survive. Doesn't mention if building has been converted.
Visited? V	'isit date:

Visited? Notes from field visit: **Documentary** evidence:

Recommendation **Further work? HER Category:** 

#### **PRN 34250** Factory Pen-y-caerau (Woollen) Name: 0029

**Project reference number:** 

NGR: SH20022817

NPRN 411,341

Listed Building reference number:

Associated mill site:

Relevant placename on OS 2nd edition

В

Factory

Notes from OS 2nd edition map search:

Notes from early Labelled as Factory Pen-y-caerau (Woollen) on 1st, 2nd and 3rd edition maps. Leat and pond to NE is present maps and aerial on all 3 maps. photograph Buildings and pond present on Mastermap. examination: Seamless AP - leat is lined by trees but just about visible in places. Pond is covered by trees. Buildings aren't very clear. Google Earth 2009 - leat as seamless AP. Buildings slightly clearer - NW building appears to be roofed.

RC description - factory building lost its roof and upper storey. Some features still present. House is now private residence. Contemp photo shows some features.

Visited? Visit date: Notes from

field visit:

**Documentary** evidence:

Recommendation

**Further work?** 

**HER Category:** A/B

PRN 34251 Project reference	Name: Felin-uchaf (Corn) number: 0030
NGR:SH20452874	L .
NPRN 411,338	
Listed Building re	ference number:
Associated mill sit	e: Felin
Relevant placenan	ne on OS 2nd edition Felin
Notes from OS 2nd edition map search:	
Notes from early maps and aerial photograph examination:	Labelled 'Felin-uchaf (Corn)' on the 1st, 2nd and 3rd edition maps. Seamless AP - buildings are roofed. The water channel (leat?) used to fill mill ponds to NE is visible. Google Earth 2009 - as Seamless AP. RC description - being converted into dwelling but some features survive.
Visited? V	isit date:
Notes from field visit:	
Documentary evidence:	
Recommendation	
Further work?	
HER Category:	С

#### PRN 34252 Pyllau Peiriannau Name: 0031

**Project reference number:** 

NGR: SH20572895

NPRN

Listed Building reference number:

0029 & 003 Associated mill site:

Relevant placename on OS 2nd edition Peririannau

Notes from OS Peiriant = machine. Associated with the mills to the S? 2nd edition map search:

Present but not labelled on 1st edition map, labelled 'Pyllau Peiriannau' on 2nd and 3rd edition maps and Notes from early maps and aerial photograph examination:

Visited? Visit date:

Notes from field visit:

Documentary evidence:

Recommendation Further work? **HER Category:** 

#### PRN 34253 Cyll-y-felin Name:

U

**Project reference number:** 0032

NGR: SH17542832

NPRN 25700? Possibly has wrong NGR

Listed Building reference number:

Associated mill site: 0033

Relevant placename on OS 2nd edition Felin

Notes from OS One building here possibly has a horse-gin. See 2nd edition map. 2nd edition map search:

Notes from early Labelled 'Cyll-y-felin' on 1st and 2nd edition maps and 'Cyll-y-felin-fawr' on 3rd ed. maps and aerial Buildings are roofed on Seamless AP. photograph Google Earth 2009 - as Seamless AP. examination:

Visited? Visit date:

Notes from field visit:

Documentary evidence:

#### Recommendation

**Further work? HER Category:** 

PRN	34254	Name:	Cyll-y-felin bach
-----	-------	-------	-------------------

U

Project reference number:	0033	
NGR: SH17452837		
NPRN		
Listed Building reference nu	mber:	
Associated mill site: 0032		
Relevant placename on OS 2	and edition	Felin

Notes from OS 2nd edition map search:	
maps and aerialtowphotographSeaexamination:rui	belled 'Cyll-y-felin bach' on 1st, 2nd and 3rd edition maps. Possible leat (could be field boundary) from river vards buildings visible on all 3 maps. Imless AP - southernmost building appears to have gone, although it is present on Mastermap so perhaps nous? Northernmost building is roofed. Central building is not present on 1st, 2nd and 3rd edition maps. bogle Earth 2009 - as Seamless AP.
Visited? Visit	date:
Notes from field visit:	
Documentary evidence:	
Recommendation	
Further work?	
HER Category:	U
PRN 34255 Na Project reference num	me: Old Kiln ber: 0034
NGR: SH15642871	
NPRN	
Listed Building refere	nce number:
Associated mill site:	
Relevant placename or	n OS 2nd edition Kiln
Notes from OS 2nd edition map search:	
maps and aerial Not	belled 'Kiln' on 1st edition and 'Old Kiln' on 2nd edition maps. Not labelled on 3rd edition map. t visble on Seamless AP ( not very clear) ogle Earth 2009 also not v clear.
Visited? Visit of	date:
Visited? Visit of Notes from field visit:	date:
Notes from	date:

Further work? HER Category:

U

## PRN 34256 Name: Mill Pond, Bron-llwyd

0035

Project reference number: NGR: SH24303017

NPRN 411,685 Listed Building reference number: Associated mill site: Relevant placename on OS 2nd edition Mill Pond Notes from OS Also sluice 145m to S at Bron-llwyd-bach 2nd edition map search: Notes from early 'Mill Pond' labelled on 1st, 2nd and 3rd edition maps. Water runs past building just to E. maps and aerial Labelled as 'Pond' on Mastermap. photograph Seamless AP- Pond is obscured by trees. Building to the E is roofed. examination: Google Earth 2009 - as Seamless AP RC description - turbines survive Visited? Visit date: Notes from field visit: **Documentary** evidence:

#### Recommendation

Further work?

HER Category: C

#### PRN 34257 Name: Olwyn/Olwen Fawr Project reference number: 0036

NGR: SH20543187

NPRN

Listed Building reference number:

Associated mill site:

#### Relevant placename on OS 2nd edition Olwyn

Notes from OS<br/>2nd edition map<br/>search:Olwen on 2nd edition map, Olwyn on Mastermap.Notes from early<br/>maps and aerial<br/>photograph<br/>examination:Olwen-fawr on 1st, 2nd and 3rd edition maps. Olwyn Fawr on Mastermap.

Visited? Visit date:

Notes from field visit:	
Documentary evidence:	
Recommendation Further work? HER Category:	U
PRN 34258 Project reference 1 NGR: SH23513176	
NPRN 411,401	
Listed Building re	ference number:
Associated mill sit	
Relevant placenan	ne on OS 2nd edition Melin
Notes from OS 2nd edition map search:	
Notes from early maps and aerial photograph examination:	Labelled 'Melin Trygarn (Corn)' on 1st, 2nd and 3rd edition maps. Trees obscure the buildings and features on Seamless AP. Google Earth 2009 - as Seamless AP. RC description is useful - lots of features, not all in good condition.
Visited? V	isit date: 02/03/2012
Notes from field visit:	Fantastic site with remarkable preservation in all areas. Mill pond surrounded by retaining walls. Now dry. Wall blocked up where sluice let water flow along leat to mill. The leat channel from the mill pond to the overshot wheel is built of drystone rubble. Surviving wheelpit with metal fragments of waterwheel is still in situ on the SW gable end of the mill. The rest of the mill is much collapsed, although a collapsed section of the roof timbers survive withsome roof tiles in situ. A fallen tree has caused much damage to the mill building. Entrance at NE gable, although that gable is mainly collapsed. Internal machinery substantially survives, including 2 pairs of millstones, resting on a timber milling platform, driveshaft and a substantial quantity of gears and cogs in situ. At least 18th C. Also inside are some wooden cart poles that attached to a horse. A 3rd millstone is in the undergrowth on the NE side. Two blocked entrances on the NE side.
	Odyn - a gabled building built into the bank. Corn-drying kiln and store. Doorway on the SW. Kiln features survive inside. Doorway at 1st floor level on SE side. It was built into the bank so that grain could enter the building at 1st floor level. The building is roofless but the gable survives at the SE side - heavily collapsed at NW side.
	Full course of leat traceable from river to mill pond. The leat makes an odd 'kink' as if avoiding something near Ty-isaf ruin. Overflow to SW of millpond (photos 59 & 60)
	Original access track survives as a cart track.
	1 - Relict mill site with evidence for water power system. A - National importance.

Documentary evidence:	In 1844 the landowner was Elizabeth Trygarn Griffith of the Carreglwyd Estate (mainly based in Anglesey) and the tenant was Richard Roberts and the mill and land covered approximately 11 acres (Bryncroes tithe 1844).	
	X5C 652(G) 1919 sale of Garreglwyd Estate Trygarn Farm. This probably included the mill although this	
Recommendation	Scheduling	
Further work?	Building survey. Documentary.	
HER Category:	А	

## PRN 34259 Name: Water Wheel N of Llwyndy

Project reference number: 0039

NGR: SH29193086

NPRN

Listed Building reference number:

Associated mill site:

Relevant placename on OS 2nd edition Water wheel

Notes from OS<br/>2nd edition map<br/>search:Sluices to E at SH29533089 and SH29763087Notes from early<br/>maps and aerial<br/>photographPresent on 1st, 2nd and 3rd edition maps. Visible but not labelled on Mastermap. Visible on Seamless AP but<br/>not clear enough to determine condition.

Visited? Visit date: Notes from field visit: Documentary evidence:

Recommendation Further work?

examination:

HER Category: U

#### PRN 34260 Name: Water Wheel

Project reference number: 0040

NGR:SH27063176

#### NPRN

Listed Building reference number:

Associated mill site:

Relevant placename on OS 2nd edition Water Wheel

Notes from OS<br/>2nd edition map<br/>search:NOT on 2nd edition map. Labelled on Mastermap.Notes from early<br/>maps and aerial<br/>photograph<br/>examination:Not present on 1sr edition map. Perhaps there on 2nd and 3rd eds but not labelled.<br/>Seamless AP - not visible because of tree cover.<br/>Google Earth - as Seamless AP.

Visited? Visit date: Notes from

field visit:

Documentary evidence:

#### Recommendation

Further work? HER Category:

## PRN 34261 Name: Melin Horon (Corn)

U

Project reference number: 0041

NGR: SH28343189

NPRN 409,207

Listed Building reference number: 19628 & 19629

Associated mill site:

Relevant placename on OS 2nd edition Melin

Notes from OS 2nd edition map search:

Notes from early<br/>maps and aerialLabelled on 1st, 2nd and 3rd edition maps.buildings are roofed on Seamless AP.photograph<br/>examination:RC and LB descriptions are useful. Some photos are in Coflein.

Visited? Visit date:

Notes from field visit:

Documentary evidence:

Recommendation Further work? HER Category:

PRN 34262	Name:	Mill Pond
Project reference	e number:	0042

А

NGR: SH29113172

#### NPRN

Listed Building reference number: Associated mill site:

Relevant placename on OS 2nd edition

Notes from OS<br/>2nd edition map<br/>search:Labelled as 'Mill Pond' on 1st and 2nd edition maps.<br/>Labelled as 'Pond' on Mastermap.<br/>Covered by trees on Seamless AP.Notes from early<br/>maps and aerial<br/>photograph<br/>examination:Labelled as 'Mill Pond' on 1st and 2nd edition maps.<br/>Covered by trees on Seamless AP.

Water runs past buildings at Ysgubor Fawr - mill site??

Mill Pond

Visited? Visit date: Notes from field visit: Documentary evidence: Recommendation Further work? HER Category: U

lxxx

#### PRN 34263 Name: Windmill (Disused)

Project reference number: 0043

NGR:SH32033192

#### NPRN

Listed Building reference number:

Associated mill site:

Relevant placename on OS 2nd edition Windmill

Notes from OS 2nd edition map search:

Notes from early<br/>maps and aerial<br/>photograph'Windmill (Disused)' labelled on 1st, 2nd and 3rd edition maps.<br/>Labelled as 'The Windmill' on Mastermap.<br/>Not v clear on Seamless AP.examination:Google Eart 2009 - as Seamless AP.

Shown as derelict in 1897 photo on postcard.

Visited? Visit date: 02/03/2012

Notes from<br/>field visit:It is situated in a private garden so it is not possible to assess whether any foundations of the mill survive.field visit:Some visibility from the Ship Inn carpark. Curved enclosure wall to S of mill is visible and survives. It is on<br/>a mound - possibly a relict windmill mound. The area is heavily overgrown. There is some possibility of<br/>survival of mill features. The house next to/connected to the mil survives and is pebble dashed.

Potentially of high importance because windmills are rare in this area.

Documentary evidence:

#### Recommendation

Further work?DocumentaryHER Category:A/B

#### PRN 34264 Name: Corn Mill, Saethon

Project reference number: 0045

NGR: SH29533276

NPRN 24,688

Listed Building reference number:

Associated mill site: 46, 47, 48

Relevant placename on OS 2nd edition

Notes from OS RC site not labelled as mill on 2nd edition map. 2nd edition map search:

Notes from early maps and aerial photograph examination:	<ul> <li>Not labelled as a mill on 1st and 2nd edition maps or on Mastermap. Water runs past one building, LB 19619</li> <li>but LB description doesn't say it's a mill.</li> <li>Seamless AP - most buildings seem roofed.</li> <li>Google Earth 2009 - as Seamless AP.</li> <li>RC - no description in Coflein.</li> </ul>
	*
Visited?	Visit date:
Notes from field visit:	
Documentary evidence:	
Recommendation	n
Further work?	
HER Category:	U

PRN 34265Name:Saethon Factory (Woollen)Project reference number:0047NGR: SH28793264			
NPRN 408,149	NPRN 408,149		
Listed Building re	ference number: 20,132		
Associated mill sit	<b>45</b> , 46, 48		
Relevant placenar	ne on OS 2nd edition Factory		
Notes from OS 2nd edition map search:			
Notes from early maps and aerial photograph examination:	Labelled as 'Saethon Factory (Woollen)' on 1st, 2nd and 3rd edition maps. Labelled as 'Y Ffatri' on Mastermap. Seamless AP - main buildings appear roofed. Two smaller buildings to the N aren't clear. Google Earth - one of the two smaller buildings is roofed, the other is still unclear. RC and LB descriptions are useful.		
Visited? V	/isit date:		
Notes from field visit:			
Documentary evidence:			
Recommendation			
Further work?			

**HER Category:** 

А

PRN 34266	Name: Hen-Odyn	
Project reference	number: 0048	
NGR: SH28393269		
NPRN		
Listed Building re	ference number:	
Associated mill sit	e: 45, 46 & 4	
Relevant placenan	ne on OS 2nd edition Odyn	
Notes from OS 2nd edition map search:		
Notes from early maps and aerial photograph examination:	Labelled 'Hen-Odyn' on 1st, 2nd and 3rd edition maps and Henodyn on Mastermap. Buildings appear to be roofed on Seamless AP. More recent buildings have been built around those present on 2nd edition map.	
Visited? V	isit date:	
Notes from field visit:		
Documentary evidence:		
Recommendation		
Further work?		
HER Category:	U	
PRN 34267 Project reference	Name: Felin-ganol (Corn) number: 0049	
NGR: SH23763201		
<b>NPRN</b> 411,340		
Listed Building reference number:		
Associated mill site:		
Relevant placename on OS 2nd edition Felin		
Notes from OS 2nd edition map search:		
Notes from early maps and aerial photograph examination:	Labelled 'Felin-ganol' on 1st edition map, 'Felin-ganol (Corn)' on 2nd and 3rd eds and Felin Ganol on Mastermap. Seamless AP - features not visible through trees. Google Earth 2009- part of the building closest to the river can be seen to be roofed. The building to the NW is roofed.	

Visited? Visit date: 02/03/2012

Notes from field visit:	Mill is ruinous structure with blocked entrance on NE side. Remnants of ancilliary structures. Wheel was on SW side (not accessible). Evidence of leat (mill race?) between mill and river (photos 21&22). Plenty of collapsed rubble inside ruin, including mill stone. Pair of cottages adjacent to mill. Steps up to 1st floor on southernmost cottage indicate that the S was probably formerly a barn and that the N end was the miller's house. Replacement of windows on S cottage indicate that they are relatively new. S cottage was probably a grain store. The ruined mill building is currently forming part of the garden and contains pots etc. Potentially schedulable. See site visit form for sketch.
Documentary evidence:	1 - Relict mill site with evidence for water power system. A - National importance
Recommendation	Scheduling?
Further work?	Documentary
HER Category:	А

# PRN 34268 Name: Felin Meyllteyrn (Corn)

Project reference	number: 0050
NGR: SH23883259	
NPRN 411,339	
Listed Building re	ference number:
Associated mill sit	<b>e:</b> 0051;0070?
Relevant placenan	ne on OS 2nd edition Felin
Notes from OS 2nd edition map search:	
Notes from early maps and aerial photograph examination:	<ul> <li>Felin Meyllteyrn (Corn)' labelled on 1st, 2nd and 3rd edition map. Mill race labelled to N on all 3 maps.</li> <li>Labelled Felin Meyllteyrn ' on Mastermap.</li> <li>Seamless AP - buildings appear to be roofed. Pond is obscured by trees. Mill race is visible beyond trees to N at SH23873281</li> <li>Google Earth 2009 - as Seamless AP.</li> <li>RC description is useful.</li> <li>See also 0051.</li> </ul>
Visited? V	isit date:
Notes from field visit:	
Documentary evidence:	
Recommendation	
Further work?	
HER Category:	В

### PRN 34269 Name: Mill Pond, Sluice & Race

Project reference number: 0051

NGR: SH23883347

NPRN

Listed Building reference number:

Associated mill site: 0050

Relevant placename on OS 2nd edition

Mill pond & sluice

Notes from OS 2nd edition map search:

Notes from earlyProbably associated with 0050maps and aerialLabelled 'Mill Pond' on 1st, 2nd and 3rd edition map.photographVisible on Seamless AP and Google Earth 2009.examination:Visible on Seamless AP and Google Earth 2009.

Visited? Visit date:

Notes from field visit:

Documentary evidence:

#### Recommendation

Further work? HER Category:

PRN 34270	Name:	Old Mill
Project reference	e number:	0052

В

NGR:SH21043283

**NPRN** 411,342

Listed Building reference number:

Associated mill site:

#### Relevant placename on OS 2nd edition

Notes from OS 2nd edition map search:

Notes from early	Labelled 'Old Mill' on 1st and 2nd edition maps. Possible small leat on 1st ed. Not present on 3ed edition and
maps and aerial	Mastermap.
photograph	Seamless AP - site obscured by trees.
examination:	Google Earth 2009 - site obscured by trees.

Mill

Visited? Visit date:

Notes from field visit:

Documentary evidence:

Recommendation

Further work? HER Category:

#### PRN 34271 Name: ?Gyfelin-bach

U

**Project reference number:** 0053

NGR: SH19403254

NPRN

Listed Building reference number:

Associated mill site:

**Relevant placename on OS 2nd edition** Gyfelin??

 Notes from OS
 Gyfelan on Mastermap and nextdoor hse in 2nd edition map

 2nd edition map
 search:

Notes from early<br/>maps and aerial<br/>photograph<br/>examination:'Gyfelin-bach' on 1st and 2nd eds, 'Gyfelan-bach' on 3rd edition and 'Gyfelan Bach' on Mastermap. Building<br/>to SE is 'Gyfelan-fawr' on all 3 early maps.<br/>Seamless - is now considerably more developed. Not sure if original building remains.

Visited? Visit date: Notes from field visit: Documentary evidence:

Recommendation

Further work? HER Category: U

PRN 34272	Name:	Cae'r-odyn	
Project reference	number:	0054	
NGR: SH1977336	4		
NPRN			
Listed Building r	eference nu	mber:	
Associated mill si	te:		
Relevant placena	me on OS 2	nd edition	Odyn
Notes from OS 2nd edition map search:			
Notes from early maps and aerial photograph examination:	•	' on 1st edition, 'Cae opears to be roofed o	r-odyn' on 2nd edition and 3rd edition and Cae'r Odyn or n Seamless AP.
Visited?	Visit date:		
Notes from field visit:			
Documentary evidence:			
Recommendation	L		
Further work?			
HER Category:	U		

#### PRN 34273 Name: Gallt-y-felin Project reference number: 0055

NGR: SH27453346

field visit:

NPRN Listed Building reference number: Associated mill site: Relevant placename on OS 2nd edition Felin Notes from OS 2nd edition map search: Notes from early Building present but not labelled on 1st edition map, labelled 'Gallt-y-felin' on 2nd and 3rd edition maps and maps and aerial Mastermap. No obvious water supply. photograph Building is roofed on Seamless AP. examination: Google Earth 2009 - building is roofed. Visited? Visit date: Notes from

Mastermap.

Documentary evidence:

Recommendation Further work? HER Category:

## PRN 34274 Name: Mill Dam and Sluice, Ty-isaf

U

Project reference number: 0057

NGR:SH31423464

NPRN

Listed Building reference number:

Associated mill site: 0056?

Relevant placename on OS 2nd edition

Notes from OS 2nd edition map search:

Notes from early<br/>maps and aerial<br/>photographMill Dam labelled on 1st, 2nd and 3rd edition maps. Sluice labelled on 2nd and 3rd eds.Associated with 0056 to the SE?<br/>Seamless AP - dam and pond are obscured by trees.<br/>Google Earth 2009 - as Seamless AP

Mill dam, sluice

Visited? Visit date:

Notes from field visit:

Documentary evidence:

#### Recommendation

Further work? HER Category:

PRN 34275Name:Sluice, Gellewig FarmProject reference number:0059

U

NGR: SH25262991

NPRN

Listed Building reference number:

Associated mill site:

Relevant placename on OS 2nd edition Sluice

 Notes from OS

 2nd edition map

 search:

 Notes from early

 Sluice labelled on the OS 2nd edition map.

 maps and aerial

 photograph

 examination:

 Visited?
 Visit date:

 Notes from

 field visit:

Documentary evidence:

#### Recommendation Further work?

HER Category: U

## PRN 34276 Name: Sluice, Plas-newydd

0060

Project reference number:

NGR: SH20872924

NPRN

#### Listed Building reference number:

Associated mill site:

Relevant placename on OS 2nd edition Sluice

Notes from OS 2nd edition map search:

Notes from early Sluice labelled on the OS 2nd edition map. maps and aerial photograph examination:

U

Visited? Visit date:

Notes from field visit:

Documentary evidence:

Recommendation Further work?

HER Category:

#### PRN 34277 Sluice, SW of Trewen Name:

**Project reference number:** 0061

NGR: SH26303048

NPRN

Listed Building reference number:

Associated mill site:

Relevant placename on OS 2nd edition Sluice

Notes from OS 2nd edition map search:

Notes from early Sluice labelled on the OS 2nd edition map. maps and aerial photograph examination:

Visited? Visit date:

Notes from field visit:

Documentary evidence:

Recommendation

**Further work? HER Category:** 

#### PRN 34278 Aqueduct W of Ty'n-llan Name: 0062

U

**Project reference number:** 

NGR: SH26332999

NPRN

Listed Building reference number:

Associated mill site:

Relevant placename on OS 2nd edition Aqueduct Notes from OS Also pond and overflow 120m to N.

2nd edition map search:

Notes from early Not labelled on 1st and 3rd edition maps. Labelled on 2nd ed. maps and aerial Seamless AP - not visible. photograph examination:

Visited? Visit date: Notes from field visit:

Documentary evidence:

## Recommendation Further work?

HER Category:

### PRN 34279 Name: Sluice & Pond, Coed-y-fro

Project reference number: 0064

NGR:SH29723021

NPRN

Listed Building reference number:

Associated mill site:

Relevant placename on OS 2nd edition Sluice

U

Notes from OS 2nd edition map search:

Notes from early Sluice and pond labelled on the OS 2nd edition map. maps and aerial photograph examination:

Visited? Visit date: Notes from field visit:

Documentary evidence:

Recommendation Further work?

HER Category: U

PRN 34280	Name: Sluice NE of Plas-newydd
Project reference	e number: 0065
NGR:SH2976308	37
NPRN	
Listed Building r	reference number:
Associated mill s	ite:
Relevant placena	me on OS 2nd edition Sluice
Notes from OS 2nd edition map search:	
Notes from early maps and aerial photograph examination:	Pond present on 1st, 2nd and 3rd edition maps. Sluice labelled on 2nd and 3rd eds. Water runs past small building.
Visited?	Visit date:
Notes from field visit:	
Documentary evidence:	
Recommendation	1
Further work?	
HER Category:	U

Sluice

#### PRN 34281 Sluice & Pond NW of Plas-Name: 0449

**Project reference number:** 

NGR: SH29543089

NPRN

Listed Building reference number:

Associated mill site:

Relevant placename on OS 2nd edition

Notes from OS 2nd edition map search:

Notes from early Sluice and sluice labelled on the OS 2nd edition map. maps and aerial photograph examination:

Visited?	Visit date:
Notes from field visit:	
Documentary evidence:	
Recommendati	on
Further work?	
HER Category	: U

# PRN 34282Name:Sluice, Pond & Building SProject reference number:0066

NGR: SH30993041

#### NPRN

Listed Building reference number:

Associated mill site:

Relevant placename on OS 2nd edition Sluice

-	
Notes from OS 2nd edition map search:	
Notes from early maps and aerial photograph examination:	<ul> <li>Pond and building present on 1st, 2nd and 3rd edition maps. Sluice labelled on 2nd and 3rd eds. Water from sluice runs past the building.</li> <li>Mastermap - Pond is labelled. There's a smaller building roughly where the building on the early maps is located.</li> <li>Seamless AP - trees and not v clear.</li> </ul>
Visited?	Visit date:
Notes from field visit:	
Documentary evidence:	
Recommendation	a
Further work?	
HER Category:	U

#### PRN 34283 Name: Sluice & (?)Pond W of Bry

**Project reference number:** 0067

NGR: SH30553144

NPRN

Listed Building reference number:

Associated mill site:

Relevant placename on OS 2nd edition

Notes from OS 2nd edition map search:

Notes from early Sluice labelled on the OS 2nd edition map. maps and aerial photograph examination:

Visited? Visit date:

Notes from field visit:

Documentary evidence:

Recommendation

**Further work? HER Category:** U

#### **PRN 34284** Sluice, Henllys Newydd Name: 0068

**Project reference number:** 

NGR: SH31443189

NPRN

Listed Building reference number:

Associated mill site:

Relevant placename on OS 2nd edition

Notes from OS 2nd edition map search:

Notes from early Not present on 1st edition map. Dam visible and sluice labelled on 2nd ed. Water runs past buildings. No 25inch maps and aerial map for 3rd ed. photograph Seamless AP - not visible. examination:

Sluice

Visited? Visit date: Notes from field visit:

Documentary evidence:

## Recommendation

Further work? HER Category:

## PRN 34285 Name: Sluice SW of Bryn-y-gro

U

Project reference number: 0069

NGR:SH32643185

NPRN

Listed Building reference number:

Associated mill site:

Relevant placename on OS 2nd edition

Notes from OS 2nd edition map search:

Notes from early Sluice labelled on the OS 2nd edition map. maps and aerial photograph examination:

U

Visited? Visit date:

Notes from field visit:

Documentary evidence:

Recommendation Further work?

HER Category:

PRN 34286 Name: Sluice & (?)Pond SE of Me
Project reference number: 0070
NGR: SH23673253
NPRN
Listed Building reference number:
Associated mill site: 0050?
Relevant placename on OS 2nd edition Sluice
Notes from OS 2nd edition map search:
Notes from early Associated with 0050? Sluice labelled on the OS 2nd edition may maps and aerial photograph examination:
Visited? Visit date:
Notes from field visit:
Documentary evidence:
Recommendation
Further work?
HER Category: U

#### PRN 34287 Name: Sluice & Pond, Hendre 0071

**Project reference number:** 

NGR: SH27643416

NPRN

Listed Building reference number:

Associated mill site:

Relevant placename on OS 2nd edition

Notes from OS 2nd edition map search:

Notes from early Sluice and pond labelled on the OS 2nd edition map. maps and aerial photograph examination:

Sluice

Visited?Visit Jate:Notes from<br/>field visit:-Documentary<br/>evidence:-Recommendation-Further work?-HER Category:U

# PRN 34288Name:Sluice N of The Old RectoProject reference number:0072

NGR: SH26663401

#### NPRN

Listed Building reference number:

Associated mill site:

Relevant placename on OS 2nd edition Sluice

Notes from OS 2nd edition map search:

Notes from early Sluice labelled on 2nd edition but labelled as reservoir on 3rd ed. maps and aerial photograph examination:

Visited? Visit date: Notes from field visit:

Documentary evidence:

Recommendation

Further work?

HER Category: U

#### PRN 34289 Name: Pond & Sluice, S of Cefna

**Project reference number:** 0073

NGR: SH23263509

NPRN

Listed Building reference number:

Associated mill site:

Relevant placename on OS 2nd edition

Notes from OS Pond on 2nd edition map. Sluice on Mastermap. 2nd edition map search:

Notes from early maps and aerial photograph examination:

Visited? Visit date: Notes from

field visit:

Documentary evidence:

Recommendation **Further work?** 

**HER Category:** D

PRN 34290	Name:	Sluice & water wheel(?) SW of Pen-y-foel
Project reference	number:	0074

**Project reference number:** 

NGR: SH25223539

NPRN

Listed Building reference number:

Associated mill site:

Relevant placename on OS 2nd edition

Notes from OS 2nd edition map search:

Notes from early Pond present and sluice labelled on 2nd and 3rd edition maps. Neither present on 1st ed. 2nd and 3rd edition maps maps and aerial show small rectangular feature 20m to W - could be a water wheel? photograph Seamless map - not v clear. examination: Google Earth 2009 - slightly clearer picture but still not obvious.

Sluice

Visited? Visit date: Notes from field visit:

Documentary evidence:

#### Recommendation

Further work? HER Category:

#### PRN 34291 Name: Rhyd-hir Mill (Corn)

0075

U

Project reference number:

NGR: SH34593577

NPRN 409,208

search:

Listed Building reference number:

Associated mill site: 0076

Relevant placename on OS 2nd edition Mill

Notes from OS Leat/mill race extends from near 0076 to 0075 2nd edition map

Notes from early Labelled as 'Rhyd-hir Mill (Corn)' on 1st, 2nd and 3rd edition maps. Mill race (v long) present on all 3. maps and aerial 1st edition - labels sluices. photograph 2nd and 3rd edition - labels sluices and mill pond and the mill race. examination: Mastermap - labels 'Rhyd-hir ' and 'Mill (disused)' Seamless AP - buildings appear to be roofed although some have perhaps been altered. Mill pond seems to be grassed over. Most of the mill race can be followed on the AP. Google Earth - as Seamless AP. RC description is useful and has photos. The original name of the mill was Melin Bodvel/Bodfel and it was part of the Bodfel Estate. A medieval mill named Bodfel is listed (Rees 2012, 21). The location of the medieval mill is uncertain but it is possible that it was on the site of the present mill (Rees 2012, 21). A carved date-stone with date of 1667, presumably belonging to the Bodfel phase of the mill, was reused above the shaft of the waterwheel (Rees 2012, 22). Much of the Bodfel Estate, including the corn mill, was sold in 1671 (Rees 2012, 23). The present buildings are probably late 18th C in date (Rees 2012, 26). Visited? Visit date: 02/03/2012 Notes from Converted mill building but with surviving waterwheel. (See Crompton description, RCAHMW), Possible field visit: overflow visible just to N of bridge. Former mill house ruinous but being renovated. The mill pond survives to NE of the mill - its bank is visible from the road (no access for a closer look). No access to the long mill race. There appears to be good preservation of water management features. The outbuildings survive well, associated with the millhouse that's being converted. The leat/water management systems could be scheduled. The buildings are more of a candidate for Listing. 2 - Mill buildings in use but retain their relict power systems. A - National importance. **Documentary** evidence:

**Recommendation** Scheduling and Listing?

Further work?DocumentaryHER Category:A

#### PRN 34292 Name: Melin Llannor (Corn)

0076

Project reference number:

NGR: SH35053688

**NPRN** 411,677

Listed Building reference number:

Associated mill site: 0075

Relevant placename on OS 2nd edition Melin		
Notes from OS 2nd edition map search:	Leat extends from near 0076 and 0075. Weir just to W and another to N at SH35413712.	
Notes from early maps and aerial photograph examination:	Labelled 'Melin Llannor (Corn)' on 1st, 2nd and 3rd edition maps. Mill dam and weir labelled on all 3 maps. Leat/mill race extends to 0075 (leat is visible on AP - see 0075). As described in RC descrip, the corn mill is now covered by sheds but on Seamless AP some features are not covered by sheds, although still perhaps destroyed. May need further investigation to see what	
Visited? V	isit date: 02/03/2012	
Notes from field visit:	Obscured by modern Dutch barns and other features. No observable features noted. See RCAHMW for further description.	
	D - damaged or minor site.	
Documentary evidence:		
Recommendation		
Further work?		

HER Category: D

## PRN 34293 Name: Felin-fach (Corn Mill)

Project reference number:0077NGR: SH36423542NPRN 411,679Listed Building reference number:Associated mill site:0078Relevant placename on OS 2nd editionFelinNotes from OS

2nd edition map seacrch:

Notes from early maps and aerial photograph examination:	Labelled 'Felin-fach (Disused)' on 1st edition and 'Felin-fach' on 2nd and 3rd edition maps. Mill race visible and mill dam labelled on all 3 maps. Labelled as Felin Bach on Mastermap. Seamless AP- mill race is obscured by trees. Area of mill dam appears to be grassed over. Buildings are roofed. Google Earth 2009 - parts of mill race possibly visible (although it could be the nearby field boundary).
Visited? V	/isit date:
Notes from field visit:	
Documentary evidence:	
Recommendation	
Further work?	
HER Category:	C
PRN 34294	Name: Felin-uchaf
Project reference	number: 0078
NGR:SH36973573	3
NPRN	
Listed Building re	ference number:
Associated mill sit	<b>e:</b> 0077
Relevant placenar	ne on OS 2nd edition Felin
Notes from OS 2nd edition map search:	Poss leat from river starting SH37233589
Notes from early maps and aerial photograph examination:	<ul> <li>Building doesn't appear to be present on 1st edition map, although there is another build across the rd.</li> <li>Felin-uchaf is labelled on 2nd and 3rd edition maps and Mastermap.</li> <li>No obvious water supply but river is nearby - difficult to distinguish water, tracks and field boundaries here on the early maps.</li> <li>Seamless AP - Building is roofed and extended/replaced.</li> <li>Where's Felin-isaf?</li> <li>Google Earth 2009 - As Seamless AP?</li> </ul>
Visited? V	<b>'isit date:</b> 02/03/2012
Notes from field visit:	<ul> <li>Mill house - 2 storey, gable ended with chimneys, rubble built with 3 bays. Porch extension on N side.</li> <li>Substantial modern rebuilding towards E. Small extension at W (modern). Fully converted. Unlikely to be surviving machinery. Water management system is hard to identify. Not schedulable.</li> <li>Mill buildings survive but evidence for their power systems have been lost or buried.</li> </ul>
	<ul> <li>4 - Mill buildings survive but evidence for their power systems have been lost or buried.</li> <li>C - District or local importance.</li> </ul>
Documentary evidence:	
Recommendation	
Further work?	
HER Category:	C

#### **PRN 34295** Old Windmill, NW of Penda Name:

**Project reference number:** 0079

NGR: SH36663593

NPRN

Listed Building reference number:

Associated mill site:

#### Relevant placename on OS 2nd edition Windmill

Notes from OS 2nd edition map search:	Something still visible here on Cadw AP.
Notes from early maps and aerial photograph examination:	Labelled 'Old Windmill' on 1st, 2nd and 3rd edition maps. Not present on Mastermap. Circular feature visible here on Seamless AP but it's not clear if there are upstanding remains. Google Earth 2009 - not clear - being ploughed out?
Visited? V	isit date: 02/03/2012
Notes from field visit:	No visible upstanding remains or visible features. Feature visible on seamless AP is a feeder or parchmark? Features may be extant below ground level. Geophysics may be useful. Needs more evidence before a scheduling decision can be made. The windmill is situated in a long field that looks like a posible strip field - the presence of the windmill (ie taking the area out of agricultural use) may have led to the preservation of the field boundaries enclosing the mill site. The access track is probably related to
Documentary evidence:	
Recommendation	

Further work?	Geophysics?
HER Category:	U

#### PRN 34296 **Woollen Factory** Name: 0080

**Project reference number:** 

NGR: SH37433513

#### NPRN

Listed Building reference number:

Associated mill site:

Relevant placename on OS 2nd edition Factory

Notes from OS Not a mill? 2nd edition map search:

Notes from early Buildings present but not labelled on 1st edition map. Labelled 'Woollen Factory' on 2nd and 3rd eds. No maps and aerial obvious water supply but early maps are v crowded here. Not labelled on Mastermap. No modern OS photograph water present here. examination:

Visited?	Visit date:	
Notes from field visit:		
Documentary evidence:		
Recommendatio	n	
Further work?		
HER Category:	U	
PRN 34297 Project reference	Name: Yr-odyn e number: 0081	
NGR: SH394536	33	
NPRN		
Listed Building	reference number:	
Associated mills	site:	
Relevant placen	ame on OS 2nd edition Odyn	
Notes from OS 2nd edition map search:		
Notes from early maps and aerial photograph examination:	Labelled 'Yr-odyn' on 1st, 2nd and 3rd edition maps and on Mastermap. The building here appears to be roofed on Seamless AP and remained a similar shape in all the maps. Corn mill (0082) approx 500m to NE.	
Visited?	Visit date:	
Notes from field visit:		
Documentary evidence:		
Recommendatio	n	
Further work?		
HER Category:	U	

PRN 34298 Project reference	Name: Melin Berch (Corn)			
NGR: SH39863669				
NPRN 411,477				
Listed Building re	ference number:			
Associated mill site:				
Relevant placename on OS 2nd edition Melin				
Notes from OS 2nd edition map search:				
Notes from early maps and aerial photograph examination:	Labelled 'Mill (Corn) on 1st edition map, 'Melin Berch (Corn)' on 2nd edition and 3rd ed. Labelled 'Felin' on Mastermap. Mastermap also has label 'Hall' in a spot near the mill. Poss mill race on early maps at SH39803671 from weir to NW?? Seamless AP - all the buildings appear to be roofed. The possible mill race isn't visible. Google Earth 2009 - as Seamless AP. Coflein - no description.			
Visited? V	isit date: 25/01/2012			
Notes from field visit:	<ul> <li>Mill building converted to village hall. Modern retaining wall obscures any evidence of where leat starts.</li> <li>Lower building extension (not nec new extension) on E of mill building. Now rendered. Would have been where wheel was situated.</li> <li>New porch on main entrance.</li> <li>UPVC windows. Eastern window on S side was once longer and wider and has been infilled to match the size of the other windows.</li> <li>Roof isn't original.</li> <li>All machinery likely to have been removed. Main building is built of local rubble stone.</li> <li>May be evidence of leat in field to NW but leat is built over in the area close to the mill (modern housing).</li> <li>No access to leat area beyond there houses.</li> <li>No access inside. Visible only from road. Not Listable or Schedulable.</li> <li>4 - Mill buildings survive but evidence for their power systems have been lost or buried. C - District or local importance.</li> </ul>			
Documentary evidence:				
Recommendation	None			
Further work?				
HER Category:	C			

PRN 34299	Name:	Cae-corn
Project reference number:		0083
NGR: SH361436	76	

NPRN Listed Building reference number:

Associated mill site:

Relevant placename on OS 2nd edition Corn

Notes from OS 2nd edition map search:	A no. of meanings for 'Corn' in English. Also Corn-bach 120m to SW.	
Notes from early maps and aerial photograph examination:	Corn can mean 'promontory, point; mountain top or cairn'	
Visited?	Visit date:	
Notes from field visit:		
Documentary evidence:		
Recommendation		
Further work?		
HER Category:	U	
PRN 34300 Project reference	Name: Felin-eithin number: 0084	
NGR:SH2814362	1	
NPRN 411,681		
Listed Building r	eference number:	
Associated mill si		
	me on OS 2nd edition Felin	
Notes from OS 2nd edition map search:		
Notes from early maps and aerial photograph examination:	Labelled 'Felin-eithin' on 1st, 2nd and 3rd edition maps and on Mastermap. Early maps show possible small local leat to E, starting at SH28213622. Mastermap and Seamless AP show more recent buildings around the mill. Seamless AP - not clear enough to be certain that mill is roofed. Possible small leat feature isn't visible. Google Earth 2009 - Mill building is roofed. Possible leat feature isn't visible. RC description is useful - may be farm mill as opposed to corn.	
Visited?	Visit date: 25/01/2012	
Notes from field visit:	<ul> <li>Altitude 239.9ft. Topography - on W facing valley slope.</li> <li>Course rubble stone building with barn at N end. Now blocked up with corrugated iron - formerly open barn. Sections of the building in-filled with stone.</li> <li>S section is probably the mill - not accessible. Visible only from road. No evidence for waterwheel from road - if present would have been at S end.</li> <li>Prob original roof present.</li> <li>Evidence for artificial watercourses, possibly heading towards Melin Madryn.</li> <li>No access inside</li> </ul>	
	4 - Mill buildings survive but evidence for their power systems lost or buried. B - Regional importance	
Documentary		

evidence:

RecommendationDocumentary researchFurther work?DocumentaryHER Category:B

# PRN 34301Name:Melin Madryn (Corn)Project reference number:0085

NGR:SH27783639

NPRN 411,680

Listed Building reference number:

Associated mill site: 0084

Relevant placename on OS 2nd edition	Melin
--------------------------------------	-------

Notes from OS 2nd edition map search:	Sluices not labelled on 2nd edition map.
Notes from early maps and aerial photograph examination:	Labelled 'Madryn Mill (Corn)' on 1st edition, 'Melin Madryn (Corn)' on 2nd edition and 3rd edition maps and 'Melin Madryn' on Mastermap. All 3 early maps show large mill ponds and leats to S. Seamless AP and Mastermap show buildings have been added nearby since early maps. Seamless AP - buildings appear to be roofed. Mill ponds visible - northern one still contains water - the other full of vegetation?? Google Earth - as Seamless AP. RC description is useful.
Visited?	Visit date: 25/01/2012
Notes from field visit:	Altitude 67m OD. Topography - within valley below Carn Fadryn. Main mill building - 3 storey. On ground floor cart entrance on E side. 2 floors above have 2 single light windows each. Single chimney to gabled roof. Wheel would be to N. No access inside (view from road

only) but there no evidence noted of surviving machinery. Mill building is uncoursed rubble masonry with dressed stones on coaching entrance on voussoired lintel. Madryn Estate date stone of 1854 in E gable end.

Outbuildings - probable barn and possible animal shed survive to WSW. Pigstyes further to WSW. Mill ponds survive to S - not accessible. Evidence of leat clearly survives to W. Other artificial watercourses noted but not fully understood. OS 2nd edition notes dovecot within mill pond. Main watercourse is un-named on map. Water sustem is unusual - designed to maximise pressure/flow of water in a slowflowing area.

**Documentary** NLW. Llandudwen Tithe Map of 1848. Shows owner to be Charles Wynn and mill in tenancy of William evidence:

Recommendation	Documentary research
Further work?	Documentary.
HER Category:	В

#### PRN 34302 Name: Sluice and Pond, Nyffryn

Project reference number: 0086

NGR: SH26303691

#### NPRN

Listed Building reference number:

Associated mill site:

Relevant placename on OS 2nd edition Sluice

Notes from OS Pond (35m x 11m max) & sluice SW of Nyffryn. 2nd edition map search:

Notes from early Sluice and pond labelled on the OS 2nd edition map. maps and aerial photograph examination:

Visited? Visit date:

Notes from field visit:

Documentary evidence:

#### Recommendation

Further work?

HER Category: U

#### PRN 34303 Name: Tydweiliog Mill (Corn) Project reference number: 0087

NGR: SH23363666

NPRN 402,171

Listed Building reference number:

Associated mill site:

Relevant placename on OS 2nd edition

Notes from OS 2nd edition map search:

Mill

Notes from early<br/>maps and aerial<br/>photographLabelled 'Corn Mill' on 1st edition, 'Tydweiliog Mill (Corn)' on 2nd and 3rd edition maps an 'Y Felin' on<br/>Mastermap. Mill pond and leat present on all 3 early maps, mill pond is labelled on 3rd ed.<br/>Seamless AP - 2 of the 3 builds on early maps are roofed, the other isn't clear enough to make out. Mill<br/>pond full of vegetation but retains its shape. Not clear enough to see leat plus some trees in the way.<br/>Google Earth 2009 - as Seamless AP.<br/>RC description is useful - main part of mill demolished, NW wing remains but no machinery...

Documentary evidence:

# Recommendation

Further work? HER Category:

# PRN 34304 Name: Sluice and (?)Pond at Tyd

В

Project reference number: 0089

NGR:SH39763727

#### NPRN

Listed Building reference number:

Associated mill site:

Relevant placename on OS 2nd edition

Notes from OSSluice and possible pond west of Tyddyn-Meilir.2nd edition map<br/>search:Suice and possible pond west of Tyddyn-Meilir.

Notes from early maps and aerial photograph examination:

Visited? Visit date:

Notes from field visit:

Documentary evidence:

# Recommendation

Further work? HER Category: U

#### PRN 34305 Name: Hen Felin/Corn Mill

Project reference number: 0091

NGR: SH50133796

NPRN 411,796

Listed Building reference number:

Associated mill site:

#### Relevant placename on OS 2nd edition

Notes from OS 2nd edition map search:	RC site - building present but not labelled as mill on 2nd edition map.
Notes from early maps and aerial photograph examination:	Building present but not labelled as mill on 1st, 2nd or 3rd edition maps. Labelled as 'Hen Felin' on Mastermap. It's also on 'Lon Felin' on Mastermap. Seamless AP - the building is roofed. RC description is useful.
Visited? V Notes from field visit:	'isit date:
Documentary evidence:	
Recommendation Further work?	

**HER Category:** C

### PRN 34306 Name: Sluice and Pond, Parciau

Project reference number: 0093

NGR: SH49433823

NPRN

Listed Building reference number:

Associated mill site:

Relevant placename on OS 2nd edition

Sluice

Notes from OS 2nd edition map search:

Notes from early Sluice and pond labelled on the OS 2nd edition map. maps and aerial photograph examination:

Documentary evidence:

# Recommendation

Further work? HER Category:

## PRN 34307 Name: Sluice, Bron Eifion

U

Project reference number: 0094

NGR: SH48733841

NPRN

Listed Building reference number: 21614

Associated mill site:

Relevant placename on OS 2nd edition

Notes from OSSluice at Bron Eifion Farm shown on OS 1:2500 2nd edition map.2nd edition mapsearch:

Sluice

Notes from early maps and aerial photograph examination:

Visited? Visit date:

Notes from field visit:

Documentary evidence:

Recommendation

Further work?

HER Category:

U

#### **PRN 34308** Name: Corn Mill, Llanystumdwy

**Project reference number:** 0095

NGR: SH47373846

#### NPRN

Listed Building reference number:

Associated mill site:

Relevant placename on OS 2nd edition Mill

Notes from OS Corn Mill labelled on OS 1:2500 2nd edition map/ 2nd edition map search:

Notes from early Labelled 'Corn Mill' on 1st and 2nd edition maps and not labelled on 3rd edition map. Labelled 'Felin Bach' on maps and aerial Mastermap. photograph Seamless AP - appear to be roofed but not v clear. examination:

Visited? Visit date: Notes from

field visit:

**Documentary** evidence:

#### Recommendation

**Further work?** 

**HER Category:** U

#### **PRN 34309** Name: Saw Mill, Chwilog 0096

**Project reference number:** 

NGR: SH43593826

NPRN 411,544

Listed Building reference number:

Associated mill site:

Relevant placename on OS 2nd edition

Notes from OS 2nd edition map search:

Notes from early Labelled 'Saw Mills' on 1st edition, 2nd edition and 3rd edition maps. Next to river. maps and aerial Mastermap - main building is slightly different shape - possible section removed. Not labelled. photograph Seamless AP - building is roofed. examination: Google Earth - in shade of tree. Not v clear. Coflein - no descrip.

Mill

Notes	from
field	visit:

Documentary evidence:

Recommendation Further work? HER Category:

## PRN 34310 Name: Corn Mill, Chwilog

0097

U

Project reference number:

NGR: SH43463845

NPRN 411,543

Listed Building reference number:

Associated mill site:

Relevant placename on OS 2nd edition Mill

Notes from OS Felin name used in buildings to N. 2nd edition map search:

Notes from early<br/>maps and aerial<br/>photograph<br/>examination:Labelled 'Corn Mill' on 1st, 2nd and 3rd edition maps. Mill race and pond present on all 3, mill race labelled on<br/>3rd ed.<br/>Labelled 'Trefin' on Mastermap but next to 'Pont-y-Felin' and other 'Felin' buildings by association to the<br/>N.<br/>Seamless AP - building is roofed. Pond area grassed over. Line of mill race visible - possible change in vegetation.

Google Earth 2009 - as Seamless AP. Coflein - no description.

Visited? Visit date: Notes from field visit: Documentary evidence: Recommendation Further work?

U

HER Category:

PRN 34311 Project reference NGR: SH40213811		
Listed Building re	ference number.	
Associated mill sit		
	ne on OS 2nd edition Pandy	
Notes from OS 2nd edition map search:	Building labelled 'Hen-bandy' on OS 1:2500 2nd edition map.	
Notes from early maps and aerial photograph examination:	Labelled 'Hen-pandy' on 1st edition and 'Hen-bandy' on 2nd and 3rd edition maps and Mastermap. Seamless AP - building is roofed. Perhaps a dwelling. Google Earth 2009 - as Seamless AP.	
Visited? V Notes from field visit:	isit date:	
Documentary evidence:		
Recommendation Further work? HER Category:	U	
HER Category.	0	

#### PRN 34312 Sluice, Ty Du isaf Name: **Project reference number:** 0099

NGR: SH36683897

NPRN

Listed Building reference number:

Associated mill site:

#### Relevant placename on OS 2nd edition Sluice

Notes from OS 2nd edition map Sluice labelled on OS 1:2500 2nd edition map. search:

Notes from early maps and aerial photograph examination:

Documentary evidence:

Recommendation Further work? HER Category:

PRN 34313 Name: Sluice, Pond & possible Waterwheel S of Plas Project reference number: 0100

NGR: SH35093838

NPRN

Listed Building reference number:

Associated mill site:

Relevant placename on OS 2nd edition Sluice

U

Notes from OSSluice and pond on OS 1:2500 2nd edition map.2nd edition mapsearch:

Notes from early<br/>maps and aerialPoss water wheel to S on 2nd and 3rd edition maps? And Mastermap?maps and aerial<br/>photograph<br/>examination:Comparing the second secon

Visited? Visit date: Notes from field visit: Documentary evidence:

U

Recommendation

Further work? HER Category:

cxiv

#### PRN 34314 Name: Bryn-yr-odyn

Project reference number: 0101

NGR: SH35253857

NPRN

Listed Building reference number:

Associated mill site:

Relevant placename on OS 2nd edition Odyn

Notes from OS 2nd edition map search:

Notes from early<br/>maps and aerial<br/>photograph<br/>examination:Labelled 'Bryn-yr-odyn' on 1st, 2nd and 3rd edition maps and 'Bryn Rodyn' on Mastermap.<br/>Buildings here appear to be roofed on Seamless AP.

Visited? Visit date:

Notes from field visit:

Documentary evidence:

#### Recommendation

Further work? HER Category:

#### PRN 34315 Name: Pandy Project reference number: 0102

U

NGR: SH35333886

NPRN Listed Building reference number: Associated mill site: Relevant placename on OS 2nd edition Pandy Notes from OS 2nd edition map search: Notes from early Labelled 'Pandy' on 1st, 2nd and 3rd edition maps and on Mastermap. Possible leat to N on all maps. 1st edition maps maps and aerial shows 3 buildings, 2nd and 3rd eds show a 4th build to the W, perhaps lighter in structure. Mastermap photograph shows the 3 original builds. examination: Seamless AP - not v clear. Shows the 3 buildings, most northwestern one is perhaps roofless. Google Earth 2009 - the same building is also possibly roofless. The APs also show some other structures nearby, not on the early maps. Trees to N obscure possible leat.

Documentary evidence:

# Recommendation

Further work? HER Category:

#### PRN 34316 Name: Waterwheel, Ty Newydd

U

Project reference number: 0103

NGR: SH34523838

NPRN

Listed Building reference number:

Associated mill site:

Relevant placename on OS 2nd edition Water wheel

U

 Notes from OS
 NOT labelled on 2nd edition map. Labelled on Mastermap. Sluices to N & W.

 2nd edition map search:
 NOT labelled on 2nd edition map. Labelled on Mastermap. Sluices to N & W.

Notes from early<br/>maps and aerial<br/>photographNot labelled on 1st, 2nd or 3rd edition maps.Seamless AP - not v clear but doesn't seem to be visible.<br/>Google Earth 2009 - not visible.examination:

Visited? Visit date: Notes from field visit: Documentary evidence:

Recommendation

Further work? HER Category:

cxvi

#### PRN 34317 Name: Sluice, Boduan

Project reference number: 0104

NGR: SH32643819

#### NPRN

Listed Building reference number:

Associated mill site: 0088?

Relevant placename on OS 2nd edition Sluice

Notes from OS In parkland next to fish pond. 2nd edition map search:

Notes from early Poss associated with mill 0088 to SE. Or it's part of fish pond (labelled here on 1st ed) garden feature. maps and aerial photograph examination:

Sluice

Visited? Visit date:

Notes from field visit:

Documentary evidence:

#### Recommendation

Further work?

HER Category: U

## PRN 34318 Name: Sluice, Glanrafon

Project reference number: 0105

NGR: SH32393898

NPRN

Listed Building reference number:

Associated mill site:

Relevant placename on OS 2nd edition

Notes from OS 2nd edition map search:

Notes from early Sluice labelled on the OS 2nd edition map. maps and aerial photograph examination:

Notes from field visit:		
Documentary evidence:		
Recommendation		
Further work?		
HER Category:	U	
PRN 34319 Project reference r	Name:Corn Mill, Pont Edernnumber:0107	
NGR: SH27753985		
NPRN 409,239		
Listed Building ref	erence number:	
Associated mill site	2:	
Relevant placenam	ne on OS 2nd edition Mill	
Notes from OS 2nd edition map search:		
Notes from early maps and aerial photograph examination:	Labelled 'Corn Mill' on 1st, 2nd and 3rd edition maps and 'Hen Felin' on Mastermap. Mill race and pond ro SE. Leat continuing to NW. Appears to be roofed on Seamless AP. Google Earth 2009 - buildings are roofed. Leats obscured by trees on both APs. RC description is useful - includes photos.	
Visited? Vi	isit date: 27/02/2012	
Notes from field visit:	Quick visit - Mill on E bank of river, with mill house furthest to the E. Mill building is an E-W range in three sections, with a slate date stone above the former cart entrance in the middle one ?[1767]. Wheel to the W on the river bank on the N-S orientated range. Wheel pit, leats etc obscured by modern garden. Known to have been rebuilt in early 19th C and converted into a dwelling. Not schedulable.	
Documentary evidence:	Caernarfon Archives XD32/1172. Cefn Amwlch Estate survey 1812. Edern Mill (with house and croft) valued at £160. Quite a valuable mill. Caernarfon Archives XD32/1176. Plan of mill house. Not dated but around 1800.	
Recommendation		
Further work? HER Category:	В	

## PRN 34320 Name: Sluice, W of Glan Rafon

Project reference number: 0108

NGR: SH28493961

NPRN

Listed Building reference number:

Associated mill site:

Relevant placename on OS 2nd edition Sluice

Notes from OS 2nd edition map search:

Notes from early Sluice labelled on the OS 2nd edition map. maps and aerial photograph examination:

Visited? Visit date:

Notes from field visit:

Documentary evidence:

Recommendation

Further work? HER Category: U

#### PRN 34321 Name: Sluice, E of Coed Glan-yr Project reference number: 0109

Sluice

NGR: SH32803914

NPRN

Listed Building reference number:

Associated mill site:

Relevant placename on OS 2nd edition

Notes from OS 2nd edition map search:

Notes from early Sluice labelled on the OS 2nd edition map. maps and aerial photograph examination:

Documentary evidence:

Recommendation

Further work? HER Category:

U

PRN 34322 Project reference	Name: Sluice, Frochas number: 0110
NGR: SH33473941	l
NPRN	
Listed Building re	ference number:
Associated mill sit	e:
Relevant placenar	ne on OS 2nd edition Sluice
Notes from OS 2nd edition map search:	
Notes from early maps and aerial photograph examination:	Sluice not labelled but pond present on 1st edition map, pond present and sluice labelled on 2nd edition and 3rd edition maps. Water from sluice appears to run past buildings at Frochas on all 3 maps. Pond and sluice not present on Mastermap but water running towards buildings is present. Not visible on Seamless AP.
Visited? V	'isit date:
Notes from field visit:	
Documentary evidence:	
Recommendation	
Further work?	
HER Category:	U

PRN 34323 Project reference i	Name: Bod-eilan Mill (Corn) number: 0112
NGR: SH34583995	
NPRN 411,678	
Listed Building re	ference number:
Associated mill site	e:
Relevant placenan	ne on OS 2nd edition Mill
Notes from OS 2nd edition map search:	
Notes from early maps and aerial photograph examination:	Labelled 'Bodeilan Mill (Corn)' on 1st edition and 'Bod-eilan Mill (Corn)' on 2nd and 3rd edition maps and 'Felin Penprys' on Mastermap. Mill race present on all 3 early maps , labelled on 2nd and 3rd eds. Seamless AP - mill race visible in places. Main building roofed. Some smaller builds on 2nd edition map are no longer extant or are unroofed - not clear. Google Earth 2009 - as Seamless AP. RC description is useful - some features survive. Sounds more like Listing candidate.
Visited? V	isit date:
Notes from field visit:	
Documentary evidence:	
Recommendation	
Further work?	
HER Category:	A/B
PRN 34324 Project reference i NGR: SH35183998	
NPRN	
Listed Building re	ference number:

Associated mill site:

Relevant placename on OS 2nd edition

Sluice

Notes from OS 2nd edition map search:

Notes from early Labelled on 2nd and 3rd edition map. Possibly present on 1st ed. Water from sluice appears to run past buildings at photograph examination:

Documentary evidence:

# Recommendation

Further work? HER Category:

#### PRN 34325 Name: Sluice and Pond, N of Cur

U

**Project reference number:** 0114

NGR:SH37173925

NPRN

Listed Building reference number:

Associated mill site:

Relevant placename on OS 2nd edition Sluice

Notes from OS 2nd edition map search:

Notes from early Labelled on 2nd and 3rd edition maps. Maybe present on 1st ed. Water perhaps runs past Cwr Coed buildings. maps and aerial photograph examination:

Visited? Visit date: Notes from field visit: Documentary

evidence:

Recommendation Further work?

HER Category: U

PRN 34326	Name:	Sluice N of I	Hendrefeinws	5	
Project reference	number:	0115			
NGR: SH3877398	3				
NPRN					
Listed Building r	eference nu	mber:			
Associated mill si	te:				
Relevant placena	me on OS 2	nd edition	Sluice		
Notes from OS 2nd edition map search:					
Notes from early maps and aerial photograph examination:	Sluice labe	lled on 1st, 2nd and	l 3rd edition maps.	Water runs past bu	ilding at Hendrefeinws.
Visited?	Visit date:				
Notes from field visit:					
Documentary evidence:					
Recommendation	l				
Further work?					
HER Category:	U				

## PRN 34327 Name: Wool Factory Project reference number: 0116

NGR: SH40413914

NPRN 300,330

Listed Building reference number:

Associated mill site:

Relevant placename on OS 2nd edition

Notes from OS 2nd edition map search:

Notes from early<br/>maps and aerial<br/>photographLabelled 'Wool Factory' on 1st and 2nd edition and 'Woollen Factory' on 3rd edition maps. Labelled 'Factory' on<br/>Mastermap. Mill race to NW present on all 3 early maps and labelled on 3rd edition map.photograph<br/>examination:Seamless AP - Mill race possibly visible in places, but mostly covered by trees. (Mill race appears as drain on<br/>Mastermap so may still be visible on ground). Most of the mill buildings appear to have been replaced on<br/>AP (and Mastermap).<br/>Google Earth 2009 - as Seamless AP. RC description - doesn't state what features remain.

Factory

Visited?	Visit date:
Notes from field visit:	
Documentary evidence:	
Recommendatio	n
Further work?	
HER Category:	U

#### PRN 34328 Windmill (Pumping) Name: 0117

**Project reference number:** 

NGR: SH30524069

#### NPRN

Listed Building reference number:

Associated mill site:

Relevant placename on OS 2nd edition Windmill

Notes from OS 2nd edition map search:

**Notes from early** Grid ref should probably be SH30564069. maps and aerial Not present on 1st edition map, labelled 'Windmill (Pumping)' on 2nd edition and not present on 3rd edition or photograph Mastermap. Seamless AP - small feature on AP at SH30564068 - could be sheep/bush/dog... examination:

Visited? Visit date: Notes from field visit: Documentary evidence: Recommendation Further work? **HER Category:** U

## PRN 34329 Name: Y FELIN, NEFYN

Project reference number: 0118

NGR:SH30874079

NPRN 411,684 Listed Building reference number: Associated mill site: Relevant placename on OS 2nd edition Notes from OS NOT labelled on 2nd edition map. RC site. 2nd edition map search: Notes from early Building present but not labelled on 1st, 2nd and 3rd edition maps. Labelled 'Y Felin' on Mastermap. maps and aerial Seamless AP - building is roofed but not v clear. photograph RC description - thinks it likely the mill was on this site. examination: Visited? Visit date: Notes from field visit: Documentary evidence: Recommendation **Further work?** 

## PRN 34330 Name: Sluice, NE of Llain-hir

U

**Project reference number:** 0119

NGR: SH31594091

**HER Category:** 

NPRN

Listed Building reference number:

Associated mill site:

Relevant placename on OS 2nd edition Sluice

Notes from OS 2nd edition map search:

Notes from early Labelled on 2nd and 3rd edition maps. Not labelled on 1st edition but pond is present. Water possibly runs past buildings maps and aerial photograph examination:

Visited? Visit date:

Notes from

field visit:

Documentary evidence:

Recommendation Further work? HER Category: U

# PRN 34331 Name: Sluice and Pond, S of Tre

Project reference number: 0120

NGR: SH31004030

NPRN

Listed Building reference number:

Associated mill site:

Relevant placename on OS 2nd edition Sluice

Notes from OS 2nd edition map search:

Notes from early<br/>maps and aerial<br/>photograph<br/>examination:Sluice labelled on 2nd and 3rd edition maps and on Mastermap. Not labelled on 1st edition map but pond appears to<br/>be present. Water runs past buildings to NW.

Visited? Visit date: Notes from field visit: Documentary evidence: Recommendation Further work?

HER Category: D

#### PRN 34332 Name: Sluice and Pond, NE of Ty

Project reference number: 0121

NGR: SH35024011

#### NPRN

Listed Building reference number:

Associated mill site:

Relevant placename on OS 2nd edition Sluice

Notes from OS 2nd edition map search:

Notes from early<br/>maps and aerial<br/>photograph<br/>examination:Sluice labelled on 2nd and 3rd edition map but not on 1st edition, although pond is present. Pond is labelled on<br/>Mastermap. Water from sluice possibly runs past buildings to SW.

Visited? Visit date:

Notes from field visit:

Documentary evidence:

#### Recommendation

Further work? HER Category:

#### PRN 34333 Name: Sluice, Pond & Leat, Gors Project reference number: 0122

D

NGR: SH36104025

NPRN Listed Building reference number:

Associated mill site:

Relevant placename on OS 2nd edition Sluice

**Notes from OS** (?)Leat runs past building.

2nd edition map search:

Notes from early<br/>maps and aerialSluice labelled on 2nd and 3rd edition map but not on 1st edition, although pond is present. Pond is labelled as<br/>'Water' on Mastermap. Water from sluice possibly runs past buildings to SW. Possible leat on early maps runs<br/>towards Gors Goch buildings to SE.examination:

Visited? Visit date:

Notes from

field visit:

Documentary evidence:

Recommendation Further work? HER Category: D

#### PRN 34334 Name: Sluice and Pond, Plashen

Project reference number: 0123

NGR: SH45983981

NPRN

Listed Building reference number:

Associated mill site:

Relevant placename on OS 2nd edition Sluice

Notes from OS 2nd edition map search:

Notes from early Sluice labelled on the OS 2nd edition map. maps and aerial photograph examination:

U

Visited? Visit date: Notes from

field visit: Documentary

evidence:

### Recommendation

Further work? HER Category:

PRN 34335Name:Sluice, NW of Bettws-fawrProject reference number:0124NGR: SH46523998

NPRN

Listed Building reference number:

Associated mill site: 135

Relevant placena	ame on OS 2nd edition Sluice
Notes from OS 2nd edition map search:	
Notes from early maps and aerial photograph examination:	Sluice labelled on 2nd and 3rd edition maps. Water possibly runs past builds to S. Possibly associated with aqueduct to N (mill site 0135)
Visited?	Visit date:
Notes from field visit:	
Documentary evidence:	
Recommendation	n
Further work?	
HER Category:	U
PRN 34336	Name: Factory, E of Bettws-fawr
Project reference	e number: 0125
NGR: SH4681399	97
NPRN	
Listed Building	reference number:
Associated mill s	ite:
Relevant placena	ame on OS 2nd edition Factory
Notes from OS 2nd edition map search:	
Notes from early maps and aerial photograph examination:	<ul> <li>Labelled 'Factory' on 1st, 2nd and 3rd edition maps and 'Factory Cottage' on Mastermap. Early maps show 3 or 4 buildings. Only two are present on Mastermap. Possible long mill race to NE.</li> <li>Seamless AP - main building is roofed. The other building present on Mastermap is obscured by trees.</li> <li>The sites of the other structures are also obscured by trees. The possible mill race is perhaps just visible occassionally between patches of trees.</li> <li>Google Earth 2009 - as Seamless AP.</li> </ul>
Visited?	Visit date:
Notes from field visit:	
Documentary evidence:	
Recommendation	n
Further work?	
HER Category:	U

#### PRN 34337 Name: Aqueduct, Talhenbont

**Project reference number:** 0126

NGR:SH46223949

#### NPRN

Listed Building reference number:

Associated mill site:

Relevant placename on OS 2nd edition Aqueduct

Notes from OS In parkland so could be related to garden feature?? 2nd edition map search:

Notes from early Aqueduct labelled on OS 2nd edition map. maps and aerial photograph examination:

Visited? Visit date:

Notes from field visit:

Documentary evidence:

#### Recommendation

Further work?

HER Category: U

## PRN 34338 Name: Sluice and Pond, Penstumllyn Ganol

Project reference number: 0127

NGR: SH50933912

NPRN

Listed Building reference number:

Associated mill site:

Relevant placename on OS 2nd edition

Sluice

Notes from OS<br/>earch:

Suice labelled on 1st and 2nd edition maps . Not labelled but pond present on 3rd edition and Mastermap. Water<br/>runs past buildings to S.

Visited? Visit date: Notes from field visit: Documentary evidence:

Recommendation Further work? HER Category:

## PRN 34339 Name: Pond and Sluice, Ystumllyn

Project reference number: 0128

NGR: SH51883883

NPRN

Listed Building reference number:

Associated mill site:

Relevant placename on OS 2nd edition Sluice

U

Notes from OS Water from sluice runs towards building. 2nd edition map search:

Notes from early maps and aerial photograph examination: Sluice labelled on 2nd edition map. Not labelled on 1st or 3rd eds but pond is present on 3rd edition map. Water runs past a small outbuilding.

Visited? Visit date:

Notes from field visit:

Documentary evidence:

#### Recommendation

Further work? HER Category:

# PRN 34340 Name: Careg-y-felin

U

Project reference number:	0129	
NGR: SH52084016		
NPRN		
Listed Building reference nu	mber:	
Associated mill site:		
Relevant placename on OS 2	nd edition	Felin

Notes from OS 2nd edition map search:	
Notes from early maps and aerial photograph examination:	<ul> <li>Labelled 'Careg-y-felin' on 1st, 2nd and 3rd edition maps and on Mastermap. Leats/drains run past on all the maps.</li> <li>Some of the builds may match those on Mastermap and Seamless AP. Buildings appear to be roofed on</li> </ul>
Visited?	Visit date:
Notes from field visit:	
Documentary evidence:	
Recommendatio	n
Further work?	
HER Category:	U

#### PRN 34341 Name: Threshing Barn, Braich-y-saint 0130

**Project reference number:** 

NGR: SH51094026

NPRN

#### Listed Building reference number: 15378

Associated mill site:

#### Relevant placename on OS 2nd edition

Notes from OS 2nd edition map search:	NOT labelled on 2nd edition map. LB describes building as threshing barn.
Notes from early maps and aerial photograph examination:	Building is present but not labelled on the 1st, 2nd and 3rd edition maps. Present on Mastermap. The building is roofed on the Seamless AP.
Visited? Vi Notes from	isit date:

field visit:

Documentary evidence:

Recommendation **Further work?** 

**HER Category:** U

#### PRN 34342 Name: Sluice and Pond, Ynys-ddu 0131

**Project reference number:** 

NGR: SH50204050

NPRN

Listed Building reference number:

Associated mill site:

Relevant placename on OS 2nd edition Sluice

Notes from OS 2nd edition map search:

Notes from early Sluice and pond labelled on the OS 2nd edition map. maps and aerial photograph examination:

Visited? Visit date:

Notes from field visit:

**Documentary** evidence:

## Recommendation

**Further work? HER Category:** 

#### Melin Rhyd-y-benllig (Corn) **PRN 34343** Name:

**Project reference number:** 0132

NGR: SH48734007

NPRN 411,331, 411,331 & 24,683

#### Listed Building reference number:

Associated mill site:

#### Relevant placename on OS 2nd edition Melin

U

Notes from OS NPRN 411331 is a kiln which is NOT labelled on 2nd edition map. 2nd edition map search: Notes from early Labelled 'Melin Rhyd-y-benllig (Corn)' on the 1st, 2nd and 3rd edition maps and 'Melin Rhyd-y-benllig' on maps and aerial Mastermap. Corn drying kiln (identified by RC) is present on the maps but not labelled specifically as a photograph kiln. Mill race present on all 3 early maps, labelled on 3rd ed. examination: The buildings on the early maps are represented on Mastermap. Seamless AP - Mill race is visible in sections that aren't covered by trees. Corn drying kiln is obscured by trees. The other buildings appear to be roofed.

RC description - mill building has been converted to a dwelling. Kiln is partly ruinous.

Visited?Visit date:Notes from<br/>field visit:Documentary<br/>evidence:Recommendation<br/>Further work?B

## PRN 34344 Name: Sluice, Cefn-isa Project reference number: 0133

NGR:SH48754073

#### NPRN

Listed Building reference number:

Associated mill site:

Relevant placename on OS 2nd edition Sluice

Notes from OS 2nd edition map search:

**Notes from early** Labelled on 2nd and 3rd edition map. Water possibly runs past buildings to S. **maps and aerial photograph** 

Visited? Visit date: Notes from field visit:

Documentary evidence:

examination:

Recommendation

Further work?

HER Category: U

## PRN 34345 Name: Weir SW of Glan yr Afon

Project reference number: 0134

NGR: SH47294059

#### NPRN

Listed Building reference number:

Associated mill site:

Relevant placename on OS 2nd edition Weir

Notes from OS 2nd edition map search:

Notes from early Weir labelled on the OS 2nd edition map. maps and aerial photograph examination:

Visited? Visit date:

Notes from field visit:

Documentary evidence:

#### Recommendation

Further work? HER Category:

#### PRN 34346 Name: Aqueduct N of Betws-fawr Project reference number: 0135

U

Project reference number: NGR: SH46574017

NPRN

Listed Building reference number:

Associated mill site: 0124

Relevant placename on OS 2nd edition Aqueduct

Notes from OS 2nd edition map search:

Notes from early<br/>maps and aerial<br/>photograph<br/>examination:See 0124<br/>Labelled on 2nd edition map. Not labelled on 1st and 3rd eds.

Documentary evidence:

Recommendation Further work? HER Category:

## PRN 34347 Name: Sluice at Rhos-gyll-fawr

U

Project reference number: 0136

NGR: SH45384062

#### NPRN

Listed Building reference number:

Associated mill site:

Relevant placename on OS 2nd edition Sluice

Notes from OS 2nd edition map search:

Notes from early Sluice labelled on the OS 2nd edition map. maps and aerial photograph examination:

Visited? Visit date: Notes from field visit:

Documentary evidence:

Recommendation

Further work?

HER Category: U

#### **PRN 34348** Name: Melin Pen-Coed (Corn) **Project reference number:** 0137 NGR: SH44534041 NPRN 24,662 Listed Building reference number: Associated mill site: Relevant placename on OS 2nd edition Melin Notes from OS 'Waterwheel (disused)' labelled on Mastermap. 'Tyddyn-y-felin' to SE. 2nd edition map search: Notes from early Labelled 'Melin Pen-Coed (Corn)' on 1st, 2nd and 3rd edition maps and Felin Bencoed on Mastermap. The maps and aerial waterwheel is also labelled on 'Mastermap'. photograph examination: Buildings on early map match those on Mastermap. Seamless AP - buildings appear to be roofed (the building to the NW is less clear). RC description is useful. Machinery inside removed. Visited? Visit date: Notes from field visit: Documentary evidence: Recommendation **Further work?**

HER Category: B

# PRN 34349 Name: Sluice, Plas Du

Project reference number: 0138

NGR:SH41134032

#### NPRN

Listed Building reference number:

Associated mill site:

Relevant placename on OS 2nd edition Sluice

Notes from OS 2nd edition map search:

Notes from early Sluice labelled on the OS 2nd edition map. maps and aerial photograph examination:

Visited?	Visit date:
Notes from field visit:	
Documentary evidence:	
Recommenda	tion
Further work	:?
HER Categor	y: U

# PRN 34350Name:Factory Plas-duProject reference number:0139

NGR: SH40264024

#### NPRN

Listed Building reference number:

Associated mill site: 0140

Relevant placename on OS 2nd edition Factory

Notes from OS 2nd edition map search:

Notes from early<br/>maps and aerial<br/>photographLabelled 'Factory Plas-du' on 1st, 2nd and 3rd edition maps and Mastermap.Main building is present on Mastermap.Main building is present on Mastermap.Not obviously roofed on Seamless AP.Google earth 2009 - not v clear.

Visited? Visit date: Notes from field visit: Documentary evidence: Recommendation Further work?

HER Category: U

PRN	34351	Name:	Melin Plas-du	
	34331	Trainc.	IVICIIII I IAS-UU	ι.

**Project reference number:** 0140

NGR: SH40324038

NPRN 24,679 Listed Building reference number: Associated mill site: 0139 Relevant placename on OS 2nd edition Melin Notes from OS 2nd edition map search: Notes from early Labelled 'Melin Plas-du (Corn)' on 1st, 2nd and 3rd edition maps. A depot 'Melin Plas-du (Depot)' is labelled maps and aerial on Mastermap. photograph The mill buildings present on the early maps appear to be matched on Mastermap - perhaps slightly examination: altered. Seamless AP - buildings appear to be roofed. Google Earth 2009 - as Seamless AP Visited? Visit date: 25/01/2012 Notes from Topography - low-lying in valley bottom near river. field visit: Long single-storey and attic building, consisting of uncoursed rubble stone under a pitched slate roof. Southern gable end has ventilation slit from apex to gable end. Dormer window on SW facing side. Entrance on SW facing side. Small rough roof slates, suggest some antiquity, 18th C? Wheel would have been on S facing side - wheel no longer present. Former pigstye shown on 2nd edition map survives to W of mill building. Other outbuildings appear lost. Surviving evidence of leat noted, including partial survival of stone part of sluice across stream, S of mill (photos 33 & 34). Modern structures surround mill. Date slab not seen (mentioned in RC descrip). No access to building - see RC descrip. Current usage: 1/2. Possible national importance due to potential early date (as noted in RC descrip) **Documentary** evidence: Recommendation Schedulable?Need research **Further work?** Documentary.

**HER Category:** A/B

#### **PRN 34352** Sluice, Bod-eilias Name:

0141

**Project reference number:** 

NGR: SH31844161

**NPRN** 

Listed Building reference number: Associated mill site: Relevant placename on OS 2nd edition Notes from OS 2nd edition map

Sluice

search:

Notes from early Sluice labelled on the OS 2nd edition map. maps and aerial photograph examination:

U

Visited? Visit date:

Notes from field visit:

Documentary evidence:

Recommendation

Further work?

HER Category:

PRN 34353 Project reference	Name: Melin Carnguwch (Corn) number: 0142
NGR:SH3630419	0
NPRN 411,716; 1	6,519
Listed Building re	eference number:
Associated mill sit	te:
Relevant placenar	me on OS 2nd edition Melin
Notes from OS 2nd edition map search:	
Notes from early maps and aerial photograph examination:	Labelled 'Melin Carnguwch (Corn)' on 1st, 2nd and 3rd edition maps and 'Melin Carnguwch' on Mastermap. Poss leat to NE on early maps. Two buildings on early maps are represented on Mastermap, although they appear smaller on Mastermap. A 3rd build on early maps to SW is not on Mastermap.
	Seamless AP - half of NW building seems to be roofed, the other half is perhaps unroofed. The other remaining building on Mastermap is perhaps ruinous? Or obscured by a tree?
	RC descrips are useful
Visited? V	/isit date:
Notes from field visit:	
Documentary evidence:	
Recommendation	
Further work?	

HER Category: C

PRN 34354 Project reference	Name: Felin (Corn) number: 0143
NGR: SH37424101	
NPRN 24,668	
Listed Building re	ference number:
Associated mill sit	e:
Relevant placenan	ne on OS 2nd edition Felin
Notes from OS 2nd edition map search:	
Notes from early maps and aerial photograph	Labelled 'Melin (Corn)' on 1st edition, 'Felin (Corn)' on 2nd and 3rd edition maps and 'Felin' on Mastermap. Mill race and mill dam to NW labelled on all 3 early maps.
examination:	Mastermap - main mill building is present but extended.
	Seamless AP - mill build is roofed. Part of mill race is perhaps visible but not v clear. Google Earth 2009 - as Seamless AP
Visited? V	isit date: 27/02/12
Notes from field visit:	Quick visit - Converted mill, Building survives but no machinery or evidence of leat. No evidence of surviving water management features.
Documentary evidence:	
Recommendation	
Further work?	
HER Category:	C

# PRN 34355Name:Pond and 2 SluicesProject reference number:0144

NGR: SH39324139

NPRN

Listed Building reference number:

Associated mill site:

Relevant placename on OS 2nd edition Sluice

Notes from OS<br/>2nd edition map<br/>search:Reservoirs nearby.Notes from early<br/>maps and aerial<br/>photograph<br/>examination:Prob associated with reservoirs.

Documentary evidence:

Recommendation

Further work? HER Category:

#### PRN 34356 Name: Sluice, Pencaenewydd

0145

U

Project reference number:

NGR: SH40694114

NPRN

Listed Building reference number:

Associated mill site:

Relevant placename on OS 2nd edition Sluice

Notes from OS Just N of smithy. 2nd edition map search:

Notes from early<br/>maps and aerialLabelled on 2nd and 3rd edition maps. Not labelled on Mastermap but a drain runs past here on Mmap. Smithy<br/>labelled just to S on 2nd and 3rd edition maps. No mill is labelled on the early maps here but 'The Mill House'<br/>is labelled on Mastermap at SH40714108 and 'Mill Cott' at SH40664106.examination:Assoc with mill site 140, 830m to SW??

Visited? Visit date: Notes from field visit: Documentary evidence:

Recommendation

Further work?

HER Category:

U

#### PRN 34357 Name: Sluice N of Tyddyn-uchaf

**Project reference number:** 0146

NGR: SH40944154

#### NPRN

Listed Building reference number:

Associated mill site: 145?

Relevant placename on OS 2nd edition Sluice

Notes from OS 2nd edition map search:

Notes from early Labelled on 2nd and 3rd edition maps. Linked to mill site 145? maps and aerial photograph examination:

Visited? Visit date:

Notes from field visit:

Documentary evidence:

#### Recommendation

Further work? HER Category:

#### PRN 34358 Name: Sluice NE of Tyddyn Uchaf Project reference number: 0147

U

NGR: SH41004147

NPRN Listed Building reference number: Associated mill site: Relevant placename on OS 2nd edition Sluice Notes from OS 2nd edition map search: Notes from early Sluice labelled on the OS 2nd edition map. maps and aerial photograph examination:

Notes from field visit:	
Documentary evidence:	
Recommendation	
Further work?	
HER Category:	U

#### PRN 34359 Name: Sluice and Pond SE og Ty-croes **Project reference number:** 0148 NGR: SH44464150 NPRN Listed Building reference number: Associated mill site: Relevant placename on OS 2nd edition Sluice Notes from OS 2nd edition map search: Sluice and pond labelled on the OS 2nd edition map. Notes from early maps and aerial photograph examination: Visited? Visit date: Notes from field visit:

Documentary evidence:

Recommendation

Further work?

HER Category: U

#### PRN 34360 Name: Sluice NW of Capel y Beirdd

Project reference number: 0149

NGR: SH46874164

#### NPRN

Listed Building reference number:

Associated mill site:

Relevant placename on OS 2nd edition Sluice

Notes from OS 2nd edition map search:

Notes from early Sluice labelled on the OS 2nd edition map. maps and aerial photograph examination:

Visited? Visit date:

Notes from field visit:

Documentary evidence:

#### Recommendation

Further work? HER Category:

## PRN 34361Name:Sluice, Ymwlch BachProject reference number:0151

U

NGR: SH51334213

NPRN Listed Building reference number: Associated mill site: Relevant placename on OS 2nd edition Sluice Notes from OS 2nd edition map search: Notes from early Sluice labelled on the OS 2nd edition map. maps and aerial photograph examination:

Documentary evidence:

Recommendation Further work? HER Category:

### PRN 34362 Name: Sluice, Tyddyn Mawr

U

Project reference number: 0152

NGR:SH50334284

#### NPRN

Listed Building reference number:

Associated mill site:

Relevant placename on OS 2nd edition Sluice

Notes from OS 2nd edition map search:

Notes from early Sluice labelled on the OS 2nd edition map. maps and aerial photograph examination:

Visited? Visit date: Notes from field visit:

Documentary evidence:

Recommendation

Further work?

HER Category: U

PRN 34363	Name: Tyddyn-felin
Project reference	number: 0153
NGR:SH47554266	5
NPRN	
Listed Building re	ference number:
Associated mill sit	e:
Relevant placenan	ne on OS 2nd edition Felin
Notes from OS 2nd edition map search:	
Notes from early maps and aerial photograph examination:	Labelled 'Tyddyn-felin' on 1st and 2nd edition maps and 'Tyddyn-y-felin' on 3rd edition map and Mastermap. Most of the buildings appear to be represented on Mastermap, although there have been some alterations and new buildings. Seamless AP - buildings are roofed.
Visited? V	'isit date:
Notes from field visit:	
Documentary evidence:	
Recommendation	
Further work?	
HER Category:	U

Sluice

# PRN 34364Name:Sluice, HendyProject reference number:0154

NGR:SH47234245

NPRN

Listed Building reference number:

Associated mill site:

Relevant placename on OS 2nd edition

Notes from OS 2nd edition map search:

Notes from early Sluice labelled on the OS 2nd edition map. maps and aerial photograph examination:

Documentary evidence:

#### Recommendation Further work?

HER Category:

#### PRN 34365 Name: Sluice, Cefn-pen-coed

0155

U

Project reference number:

NGR:SH45494263

NPRN

Listed Building reference number:

Associated mill site:

Relevant placename on OS 2nd edition Sluice

Notes from OS 2nd edition map search:

Notes from early Sluice labelled on the OS 2nd edition map. maps and aerial photograph examination:

Visited? Visit date: Notes from

field visit: Documentary

evidence:

#### Recommendation Further work?

HER Category: U

#### PRN 34366 Name: Sluice, Carnguwch-bach

Project reference number: 0157

NGR: SH36814232

NPRN

Listed Building reference number:

Associated mill site:

Relevant placename on OS 2nd edition Sluice

Notes from OS 2nd edition map search:

Notes from early Sluice labelled on the OS 2nd edition map. maps and aerial photograph examination:

Visited? Visit date:

Notes from field visit:

Documentary evidence:

### Recommendation

Further work? HER Category: U

### PRN 34367 Name: Sluice and Waterwheel, Bryn Celyn

Project reference number: 0158

NGR: SH35664201

NPRN

Listed Building reference number:

Associated mill site:

#### Relevant placename on OS 2nd edition Sluice

Notes from OS<br/>2nd edition map<br/>search:Water runs past outbuilding. Sheep dip labelled here on Mastermap.Notes from early<br/>maps and aerial<br/>photograph<br/>examination:Sluice labelled on 2nd edition map, not on 1st and 3rd eds. Pond present on 1st, 2nd and 3rd edition maps.Notes from early<br/>maps and aerial<br/>photograph<br/>examination:Sluice labelled on 2nd edition map, not on 1st and 3rd eds. Pond present on 1st, 2nd and 3rd edition maps.

Documentary evidence:

Recommendation Further work? HER Category:

С

PRN 34368Name:Sluice and Pond N of GwyniasaProject reference number:0159
NGR: SH35264212
NPRN
Listed Building reference number:
Associated mill site:
Relevant placename on OS 2nd edition Sluice
Notes from OS 2nd edition map search:
Notes from early Sluice and pond labelled on the OS 2nd edition map. maps and aerial photograph examination:
Visited? Visit date:
Notes from field visit:
Documentary evidence:
Recommendation
Further work?
HER Category: U

#### PRN 34369 Name: Sluice NW of Lithfaen Fawr

Project reference number: 0160

NGR: SH35144292

NPRN

Listed Building reference number:

Associated mill site:

Relevant placename on OS 2nd edition Sluice

Notes from OS 2nd edition map search:	Water from sluice perhaps runs past outb of Lithfaen Fawr.
Notes from early maps and aerial photograph examination:	
Visited?	Visit date:

Notes from field visit:

Documentary evidence:

#### Recommendation

Further work? HER Category:

#### PRN 34370 Name: Sluice NW of Fridd Project reference number: 0161

U

Project reference number: NGR: SH34944223

NPRN

Listed Building reference number:

Associated mill site:

#### Relevant placename on OS 2nd edition Sluice

Notes from OS<br/>2nd edition map<br/>search:Water from sluice perhaps runs alongside Fridd buildings.Notes from early<br/>maps and aerial<br/>photograph<br/>examination:Sluice labelled on 2nd and 3rd edition maps. Pond present on all 3 early edition maps.

Documentary evidence:

Recommendation Further work? HER Category:

U

PRN 34371 Name: Sluice & Pond SE of Pistyll Farm	
Project reference number: 0162	
NGR: SH32864225	
NPRN	
Listed Building reference number:	
Associated mill site:	
Relevant placename on OS 2nd edition Sluice	
Notes from OS 2nd edition map search:	
Notes from early Sluice and pond labelled on the OS 2nd edition map. maps and aerial photograph examination:	
Visited? Visit date:	
Notes from field visit:	
Documentary evidence:	
Recommendation	
Further work?	
HER Category: U	

PRN	34372	Name:	Sluice,	Hafod
-----	-------	-------	---------	-------

Project reference number: 0164

NGR: SH37734342

NPRN

Listed Building reference number:

Associated mill site:

Relevant placename on OS 2nd edition Sluice

Notes from OS 2nd edition map search:

Notes from early Sluice labelled on the OS 2nd edition map. maps and aerial photograph examination:

Visited? Visit date:

Notes from field visit:

Documentary evidence:

Recommendation

Further work? HER Category: U

#### PRN 34373 Name: Sluice W of Coed Cae Du Project reference number: 0165

Sluice

**Project reference number:** NGR: SH45904329

NPRN

Listed Building reference number:

Associated mill site:

Relevant placename on OS 2nd edition

Notes from OS 2nd edition map search:

Notes from early Sluice labelled on the OS 2nd edition map. maps and aerial photograph examination:

Documentary evidence:

Recommendation Further work?

HER Category:

U

PRN 34374 Name: Sluice N of Capel Bryn-engan
Project reference number: 0166
NGR:SH45244386
NPRN
Listed Building reference number:
Associated mill site:
Relevant placename on OS 2nd edition Sluice
Notes from OS 2nd edition map search:
Notes from early Sluice labelled on the OS 2nd edition map. Probably reservoir-related. maps and aerial photograph examination:
Visited? Visit date:
Notes from field visit:
Documentary evidence:
Recommendation
Further work?
HER Category: U

PRN 34375 Project reference	Name:	Sluice, Bryn-yr-efail-uchaf 0168
NGR: SH48884354		0100
	T	
NPRN		
Listed Building re		nber:
Associated mill sit		
Relevant placenar	ne on OS 2	nd edition Sluice
Notes from OS 2nd edition map search:	Associated	with smithy?
Notes from early maps and aerial photograph examination:		a 1st, 2nd and 3rd edition maps. Water running to sluice is present on Mastermap and visible on P. Water from sluice possibly ran past buildings at Bryn-yr-efail-uchaf.
Visited? V	isit date:	
Notes from field visit:		
Documentary evidence:		
Recommendation		
Further work?		
HER Category:	U	
PRN 34376 Project reference	Name: number:	<b>Pandy</b> 0169
NGR:SH49634384		
NPRN 16,968		
Listed Building re	ference nui	mber:
Associated mill sit		
Relevant placenar		nd edition Pandy
Notes from OS 2nd edition map search:		
Notes from early maps and aerial photograph examination:	Three build	andy' on 1st edition, 2nd edition and 3rd edition maps. Two labels on Mastermap: 'Pandy' and 'Pandy Bach' dings are represented on Mastermap - one appears to have been extended slightly. A few ldings on early edition maps are not on Mastermap. Water running past Pandy is represented as astermap.

Visited? Visit date: Notes from field visit: Documentary evidence: Recommendation Further work? U

### PRN 34377 Name: Sluice and Pond N of Ty-newydd

Project reference number: 0170

NGR:SH50274370

#### NPRN

Listed Building reference number:

Associated mill site:

Relevant placename on OS 2nd edition Sluice Notes from OS Water from sluice runs past outbuildings at Ty-newydd. 2nd edition map search: Notes from early Sluice labelled on 1st. 2nd and 3rd edition maps. Pond is present on all 3 maps. Water from sluice runs past maps and aerial outbuildings at Ty-newydd on all 3 maps. Pond is present on Mastermap but water running towards Typhotograph newydd is not. Line of the water is visible on Seamless AP. examination: Visited? Visit date: Notes from field visit: **Documentary** evidence: Recommendation

## Further work?

HER Category: U

PRN 34378	Name: House; Flour Mill, Moelfre-fawr
Project reference	number: 0173
NGR: SH39974406	
NPRN 410,372	
Listed Building re	ference number:
Associated mill sit	e:
Relevant placenan	ne on OS 2nd edition
Notes from OS 2nd edition map search:	RC site, sitename 'FELIN MOELFRE, FORMERLY MOELFRE MAWR'. Not labelled as mill on 2nd edition
Notes from early maps and aerial photograph	Building present but not labelled as a mill on 1st, 2nd and 3rd edition maps. Mastermap - building is present.
examination:	Seamless AP - building is roofed.
	RC description - doesn't give much info about mill features. Mentions dendro work and gives links to reports
Visited? V	isit date:
Notes from field visit:	
Documentary evidence:	
Recommendation	
Further work?	
HER Category:	U

### PRN 34379 Name: Corn Mill, Cae'r-wrach

Project reference number: 0174

NGR:SH40924474

NPRN 96,444

Listed Building reference number:

Associated mill site:

#### Relevant placename on OS 2nd edition

Notes from OS<br/>2nd edition map<br/>search:RC site, sitename 'CAE'R WRACH', type 'Corn Mill'. Not labelled as mill on 2nd edition map.Notes from early<br/>maps and aerial<br/>photographBuilding present but not labelled as a mill on 1st, 2nd and 3rd edition maps. Water runs past building.<br/>Mastermap - building is present.<br/>Seamless AP - building is roofed.<br/>RC - no description in Coflein. Reference to 1990 sales particulars.

Notes from field visit:		
Documentary evidence:		
Recommendation Further work? HER Category:	n U	
PRN 34380 Project reference NGR:SH412644'		
NPRN		
Listed Building 1	reference number:	
Associated mill s		
Relevant placena	ame on OS 2nd edition Sluice	
Notes from OS 2nd edition map search:		
Notes from early maps and aerial photograph examination:	Sluice labelled on 2nd and 3rd edition maps. Pond present on all 3 early maps. Labelled as a reservoir on Mastermap. Water runs past v small build on all 3 early edition maps. Remnants of building possibly visible on	I
Visited?	Visit date:	
Notes from field visit:		
Documentary evidence:		
Recommendation	n	
Further work?		
HER Category:	U	

PRN 34381 Project reference	Name: Store and Mill at Ysgubor-fawr number: 0178		
NGR: SH4348447			
NPRN			
Listed Building re	ference number: 22007		
Associated mill sit	e:		
Relevant placenar	ne on OS 2nd edition		
Notes from OS 2nd edition map search:	LB site. NOT labelled as mill on 2nd edition map.		
Notes from early maps and aerial photograph examination:	Building is present but not labelled as a mill on 1st, 2nd or 3rd edition maps or on Mastermap. The building is amongst the group of buildings labelled as Ysgubor-fawr on all the maps. Seamless AP - not clear enough to make out possible associated water features. Google Earth - tree cover blocks much of view.		
Visited? V	'isit date:		
Notes from field visit:			
Documentary evidence:			
Recommendation			
Further work?			
HER Category:	A		

Weir

# PRN 34382Name:Weir E of Llecheiddior-uchafProject reference number:0179

NGR: SH47784434

NPRN

Listed Building reference number: Associated mill site: 0167 Relevant placename on OS 2nd edition Notes from OS 2nd edition map search:

Notes from early Weir labelled on the OS 2nd edition map. maps and aerial photograph examination:

Visited? Visit date:

Notes from field visit:

Documentary evidence:

Recommendation Further work? HER Category:

### PRN 34383 Name: Sluice and Pond SW of Llystyn-uchaf

Project reference number: 0180

NGR:SH48404437

NPRN

Listed Building reference number:

Associated mill site:

Relevant placename on OS 2nd edition Sluice

D

Notes from OS Water perhaps runs to Llystyn-isaf to S. 2nd edition map search:

U

Notes from early Sluice and pond labelled on the OS 2nd edition map. maps and aerial photograph examination:

Visited? Visit date:

Notes from field visit:

Documentary evidence:

#### Recommendation

Further work? HER Category:

PRN 34384 Nam Project reference numbe		FACTORY/Woollen Mill?	
NGR:SH49714406			
NPRN 412,218			
Listed Building reference number:			
Associated mill site: 0	169; 0183		
Relevant placename on (	<b>OS 2nd edition</b> Fa	actory	

Notes from OS 2nd edition map search:	NPRN name: PEN-Y-BONT FACTORY, GARNDOLBENMAEN, SITE OF; NPRN Sitetype: Woollen Mill
Notes from early maps and aerial photograph examination:	Labelled 'Factory' on 1st and 2nd edition maps and 'Factory (Disused)' on 3rd edition map. RC description - the building has been demolished, 'its site marked by a bank of stones which underpin a modern dwelling'. Mentions that it was fed by reservoir to NE, which still exists as a pond on Mastermap and is visible on Seamless AP (sluice at reservoir is mill site 183) and its tailrace fed Tyn Coed Pandy (NPRN 16968), 230 metres to the south-south-west (mill site 169).
Visited? V Notes from field visit:	isit date:
Documentary evidence:	
Recommendation Further work? HER Category:	C

<b>PRN 34</b>	385 Nai	ne: Dam	and Sluice	SW o	of Bryn-moel
---------------	---------	---------	------------	------	--------------

Project reference number: 0182

NGR: SH49944411

#### NPRN

Listed Building reference number:

Associated mill site:

Relevant placename on OS 2nd edition Dam; Sluice

Notes from OS 2nd edition map search:

Notes from early Sluice and dam labelled on the OS 2nd edition map. maps and aerial photograph examination:

Visited? Visit date: Notes from field visit:

Documentary evidence:

Recommendation

Further work?

HER Category:

U

#### PRN 34386 Name: **Reservoir and Sluice W of Bryn-moel**

**Project reference number:** 0183

NGR: SH49834417

NPRN

Listed Building reference number:

Associated mill site: 0181

#### Relevant placename on OS 2nd edition

Reservoir; Sluice

Notes from OS 2nd edition map search:

Notes from early Part of 0181. Sluice and reservoir labelled on the OS 2nd edition map. maps and aerial photograph examination:

Visited? Visit date:

Notes from field visit:

Documentary evidence:

#### Recommendation

**Further work? HER Category:** 

#### PRN 34387 Sluice S of Braich-garw Name: 0184

С

**Project reference number:** 

NGR: SH51394538

NPRN

#### Listed Building reference number:

Associated mill site:

#### Relevant placename on OS 2nd edition Sluice

Notes from OS Water possibly runs from sluice to Braich-garw. 2nd edition map search:

Notes from early Labelled on 1st, 2nd and 3rd edition maps. Water and sluice not present on Mastermap but channel is possibly maps and aerial visible on Seamless AP. photograph examination:

Documentary evidence:

Recommendation Further work?

HER Category:

U

PRN 34388	Name: Dam and Sluice, Afon Blaen-y-cae
Project reference	
NGR: SH49014523	3
NPRN	
Listed Building re	ference number:
Associated mill sit	e:
Relevant placenan	ne on OS 2nd edition Dam; Sluice
Notes from OS 2nd edition map search:	Water runs towards Blaen-y-cae buildings to W.
Notes from early maps and aerial photograph examination:	Labelled on 2nd and 3rd edition maps. Dam and sluice not on Mastermap. Water from sluice on 2nd and 3rd eds ran to SE and a drain is rep in parts here on Mastermap. Dam is visible on Seamless AP.
Visited? V	'isit date:
Notes from field visit:	
Documentary evidence:	
Recommendation	
Further work?	
HER Category:	U

#### PRN 34389 Name: Sluice NW of Derwin Bach

Project reference number: 0187

NGR:SH47534527

#### NPRN

Listed Building reference number:

Associated mill site:

Relevant placename on OS 2nd edition Sluice

Notes from OS 2nd edition map search:

Notes from early Sluice labelled on the OS 2nd edition map. maps and aerial photograph examination:

U

Visited? Visit date:

Notes from field visit:

Documentary evidence:

#### Recommendation

Further work? HER Category:

#### PRN 34390 Name: Pond and Sluice, Llethyrddu Project reference number: 0188

Project reference number: NGR: SH40064578

 NPRN

 Listed Building reference number:

 Associated mill site:

 Relevant placename on OS 2nd edition
 Sluice

 Notes from OS and edition map search:

 Notes from early maps and aerial photograph examination:
 Pond present on 1st, 2nd and 3rd eds and on Mastermap. Sluice labelled on 2nd and 3rd eds. Water from sluice runs past buildings at Llethyrddu.

field visit:		
Documentary evidence:		
Recommendation		
Further work?		
HER Category:	U	
PRN 34391 Project reference		
NGR: SH38824505		
<b>NPRN</b> 411,247		
Listed Building re	ference number:	
Associated mill sit	e:	
Relevant placenar	ne on OS 2nd edition Melin	
Notes from OS 2nd edition map search:	Sluice to NE	
Notes from early maps and aerial photograph examination:	Labelled 'MELIN PEN-LLECHOG (Corn)' (but title case) on 1st, 2nd and 3rd edition maps and 'MELIN PEN- LLECHOG' on Mastermap. The buildings on early maps are present on Mastermap (except one small one) and roofed on Seamless AP.	
	RC description - converted to dwelling 'lower part of the wheelpit is said to be covered over inside the modern	
Visited? V	isit date: 27/02/12	
Notes from field visit:	Quick visit - Converted mill. No evidence for machinery.	
Documentary evidence:		
Recommendation		
Further work?		
HER Category:	С	

Notes from

PRN 34392 Name:	Factory (Woollen), LLANAELHAEARN
-----------------	----------------------------------

0190 **Project reference number:** 

NGR: SH38264559

NPRN 411,248

Listed Building reference number:

Associated mill site:

Relevant placename on OS 2nd edition Factory

Notes from OS 2nd edition map search:	Two sluices and pond to E.
Notes from early maps and aerial photograph examination:	Labelled 'Factory (Woollen)' on 1st and 2nd edition maps, 'Woollen Factory' on 3rd edition and 'Holvista-Dorcot' on Mastermap. The building present on the early maps is represented on Mastermap - slightly different shape. Small building to N of main build on 1st edition is missing on all the other maps. Building is roofed on Seamless AP. Pond to E is present on early maps and Mastermap and visible on Seamless AP. Leat's not visible on Seamless because of tree cover. RC description is useful.

Visit date: Visited? Notes from field visit: Documentary evidence: Recommendation

**Further work? HER Category:** С

#### PRN 34393 **Aqueduct and Sluice, Elernion** Name: 0191 **Project reference number:**

NGR: SH37824633

NPRN

Listed Building reference number:

Associated mill site:

Relevant placename on OS 2nd edition

Aqueduct; Sluice

Notes from OS 2nd edition map search:

Notes from early maps and aerial photograph examination:	Sluice labelled on 1st edition, aqueduct and sluice on 2nd and 3rd edition maps. Appear to be channeling water towards the builds at Elernion. Sluice and aqueduct aren't on Mastermap. Possible leat running from stream/river from SE (not present on Mastermap). Seamless AP - obscured by trees.
Visited? V	/isit date:
Notes from field visit:	
Documentary evidence:	
Recommendation	
Further work?	
HER Category:	U

PRN 34394	Name:	Sluice NE of Llwyn-yr-aethnen
Project reference	number:	0192

NGR: SH37584698

NPRN				
Listed Building ref	Listed Building reference number:			
Associated mill site	:			
Relevant placenam	e on OS 2nd edition	Sluice		
Notes from OS 2nd edition map search:				
Notes from early Sluice labelled on the OS 2nd edition map. maps and aerial photograph examination:				
Visited? Vi	sit date:			
Notes from field visit:				
Documentary evidence:				
Recommendation				
Further work?				
HER Category:	U			

#### PRN 34395 Name: Sluice NW of Hengwm

Project reference number: 0193

NGR:SH43704696

#### NPRN

Listed Building reference number:

Associated mill site:

Relevant placename on OS 2nd edition Sluice

Notes from OS Water runs past house/buildings. 2nd edition map search:

Notes from early Labelled on 2nd and 3rd edition maps. Water still present here on modern OS. Water possibly runs past builds at photograph examination:

Visited? Visit date:

Notes from field visit:

Documentary evidence:

#### Recommendation

Further work?

HER Category: U

### PRN 34396 Name: Sluice, NW of Terfynau

Project reference number: 0194

NGR: SH46514622

NPRN

Listed Building reference number:

Associated mill site:

Relevant placename on OS 2nd edition Sluice

Notes from OS<br/>2nd edition map<br/>search:Water from sluice possibly heads towards TrefynauNotes from early<br/>maps and aerial<br/>photograph<br/>examination:Pond present on 1st, 2nd and 3rd edition maps. Sluice labelled on 2nd and 3rd edition maps. Water possibly heads<br/>towards builds at Terynau.<br/>Neither pond nor sluice present on Mastermap but field boundary follows edge of pond.Visited?Visit date:<br/>Notes from

field visit:

Documentary evidence:

Recommendation Further work? HER Category:

#### PRN 34397 Name: Sluice, NW of Derwyn Uchaf

Project reference number: 0195

NGR:SH46684632

NPRN

Listed Building reference number:

Associated mill site:

Relevant placename on OS 2nd edition Sluice

U

Notes from OS 2nd edition map search:

Notes from early Labelled as sluice on 1st, 2nd and 3rd edition maps. Pump labelled here on Mastermap. maps and aerial photograph examination:

Visited? Visit date:

Notes from field visit:

Documentary evidence:

Recommendation

Further work? HER Category:

PRN 34398 Name: Sluice, S of Derwyn-fawr Project reference number: 0196

U

NGR:SH47544603

NPRN

Listed Building reference number:

Associated mill site:

Relevant placename on OS 2nd edition Sluice

Notes from OS 2nd edition map search:	
Notes from early maps and aerial photograph examination:	Sluice labelled on 2nd and 3rd edition map. Possibly present but not labelled on 1st ed. Not present on Mastermap. Water possibly ran past building at Derwyn-fawr to N.
Visited? V	/isit date:
Notes from field visit:	
Documentary evidence:	
Recommendation	
Further work?	
HER Category:	U
PRN 34399	Name: Sluice, S of Nantcyll-ganol
Project reference	
NGR: SH47774673	3
NPRN	
Listed Building re	ference number:
Associated mill sit	e:
Relevant placenar	ne on OS 2nd edition Sluice
Notes from OS 2nd edition map search:	
Notes from early maps and aerial photograph examination:	Sluice labelled on 2nd and 3rd edition maps. Possibly present but not labelled on 1st ed. Drain here Mastermap. Water possibly ran past buildings at Nantcyll-ganol.
Visited? V	/isit date:
Notes from	
field visit:	
Documentary evidence:	
Recommendation	
Further work?	
HER Category:	U

#### **PRN 34400** Sluice to waterwheel, W of Gilfach Name:

**Project reference number:** 0198

NGR: SH52524690

NPRN

Listed Building reference number:

Associated mill site:

Relevant placename on OS 2nd edition Sluice

Notes from OS 2nd edition map search:	River seems to flow downhill towards Gilfach
Notes from early maps and aerial photograph examination:	<ul> <li>Sluice labelled on 1st, 2nd and 3rd edition maps. Not labelled on Mastermap but still represents water here.</li> <li>Water runs past Gilfach to E.</li> <li>LB description labels waterwheel at Gilfach, so sluice is probably associated with this.</li> <li>RC description - waterwheel for electricity generation??</li> <li>Seamless AP - larger builds are roofed. Smaller ones to S are roofless (according to RC description - obscured by trees on AP. RC description implies the build with waterwheel isn't one of the roofless ones)</li> <li>Google Earth 2009 - obscured by trees.</li> </ul>
Visited?	Visit date:
Notes from field visit:	
Documentary evidence:	
Recommendation	

Further work? **HER Category:** 

PRN 34401	Name:	Sluice, E of Brithdir Mawr
<b>Project reference</b>	number:	0199

**Project reference number:** 

NGR: SH53604696

NPRN

Listed Building reference number:

Associated mill site:

Relevant placename on OS 2nd edition Sluice

С

Notes from OS 2nd edition map search:

Notes from early Sluice labelled on 1st, 2nd and 3rd edition maps. Not labelled on Mastermap but water from sluice still present maps and aerial as a drain. Water appears to run to a building at Brithdir Mawr then back into river. The building is present photograph on Mastermap but obscured by trees on Seamless AP. 'Drain' also obscured by trees. examination:

Visited? Visit date: Notes from field visit: Documentary evidence: Recommendation Further work? HER Category: U

# PRN 34402Name:Sluice, S of Moelfre QuarriesProject reference number:0200

NGR: SH52184501

#### NPRN

Listed Building reference number:

Associated mill site:

Relevant placename on OS 2nd edition Sluice

Notes from OS Also described as Reservoir 2nd edition map search:

Notes from early Sluice labelled on the OS 2nd edition map. maps and aerial photograph examination:

U

Visited? Visit date: Notes from field visit:

Documentary evidence:

Recommendation

Further work?

HER Category:

PRN 34403	Name: Sluice, S of Ty'n Llan Farmhouse
Project reference	<b>number:</b> 0201
NGR:SH5265448	37
NPRN	
Listed Building r	eference number:
Associated mill s	ite:
Relevant placena	me on OS 2nd edition Sluice
Notes from OS 2nd edition map search:	
Notes from early maps and aerial photograph examination:	Labelled on 2nd and 3rd edition maps. Possibly present on 1st ed. Not labelled on Mastermap but the water is represented and labelled as 'drain'. Water appears to run past building at Ty'n Llan.
Visited?	Visit date:
Notes from field visit:	
Documentary evidence:	
Recommendation	1
Further work?	
HER Category:	U

## PRN 34404Name:Ynys Pandy, S of Bryncir FactoryProject reference number:0202

NGR: SH52774223

NPRN

Listed Building reference number:

Associated mill site:
0203

Relevant placename on OS 2nd edition
Pandy

Notes from OS and edition map search:

Notes from early placenary placenary and appear to be roofed on Seamless AP. Named after pandy 130m to NE (mill site 203)?

Notes from field visit:			
Documentary evidence:			
Recommendation			
Further work?			
HER Category:	C		
PRN 34405 Project reference	Name: Brynkir Factory (Flannel); Brynkir Wooll number: 0203		
NGR: SH52864234	L Contraction of the second		
NPRN 91,665			
Listed Building re	ference number:		
Associated mill sit	<b>e:</b> 0202		
Relevant placenan	ne on OS 2nd edition Factory		
Notes from OS 2nd edition map search:			
Notes from early maps and aerial photograph examination:	Labelled 'Brynkir Factory (Flannel)' on 1st, 2nd and 3rd edition maps and 'Brynkir Woollen Mill' on Mastermap. Mill race labelled to SE on all 3 early maps and on Mastermap. Mastermap labels it as water (ie it's not dried up) Waterwheel labelled on Mastermap. One of the buildings on early maps now missing from Mastermap? Or possibly added to. Seamless AP - mill race is visible and v clear. All buildings appear to be roofed.		
Visited? V	isit date:		
Notes from field visit:			
Documentary evidence:			
Recommendation			
Further work?			

HER Category: A/B

#### PRN 34406 Name: Weir, N of Efail Uchaf

Project reference number: 0204

NGR: SH52684252

#### NPRN

Listed Building reference number:

Associated mill site: 205; 206;

Relevant placename on OS 2nd edition Weir

Notes from OS 2nd edition map search:

Notes from early Weir labelled on the OS 2nd edition map. Probably associated with 203 and 206. maps and aerial photograph examination:

Visited? Visit date:

Notes from field visit:

Documentary evidence:

#### Recommendation

Further work? HER Category:

А

#### PRN 34407 Name: Sluice, N of Efail Uchaf

Project reference number: 0205

NGR: SH52634253

NPRN Listed Building reference number: Associated mill site: 204; 206; Relevant placename on OS 2nd edition Sluice Notes from OS 2nd edition map search: Notes from early Sluice labelled on the OS 2nd edition map. Probably associated with 203 and 206. maps and aerial photograph examination:

Notes from field visit:					
Documentary evidence:					
Recommendation					
Further work?					
HER Category:	A				
PRN 34408 Project reference 1	Name: Pandy Clenenney number: 0206				
NGR: SH52544267					
NPRN 411,632					
Listed Building ref	ference number:				
Associated mill site	e: 204; 205;				
Relevant placenan	ne on OS 2nd edition Pandy				
Notes from OS 2nd edition map search:					
Notes from early maps and aerial photograph	Labelled 'Pandy Clenenney' on 1st edition, 2nd edition and 3rd edition map and 'Brooklands' on Mastermap. Mill race to SE labelled on all 3 early maps and on Mastermap. Mastermap labels it as water (ie it's not dried up)				
examination:	The buildings present on the early maps appear to be represented on Mastermap. Seamless AP - Buildings appear to be roofed and mill race is perhaps visible in places but mostly obscured by trees. Google Earth 2009 - as Seamless AP. RC description - useful. Building converted.				
Visited? V	isit date: 23/02/12				
Notes from field visit:	2 storey. Converted to house. No surviving machinery likely to be present. Building shares a leat with Felin Isaf (207).				
Documentary evidence:					
Recommendation					
Further work?					
HER Category:	C				

PRN	34409	Name:	Weir, SE of C	il Drygwr
	01102	1 10011101	,,,,,,,,,,,,,,,,,,,,,,,,,,,,,,,,,,,,,,,	

Project reference number: 0208

NGR: SH53884291

#### NPRN

Listed Building reference number:

Associated mill site:

Relevant placename on OS 2nd edition Weir

Notes from OS 2nd edition map search:

Notes from early Weir labelled on the OS 2nd edition map. maps and aerial photograph examination:

Visited? Visit date:

Notes from field visit:

Documentary evidence:

#### Recommendation

Further work? HER Category:

## PRN 34410Name:Sluice, E of Bryn CelynProject reference number:0209

U

NGR: SH 53974037

NPRN Listed Building reference number:

Associated mill site:

Relevant placename on OS 2nd edition Sluice

Notes from OS<br/>2nd edition map<br/>search:Also noted as having a ReservoirNotes from early<br/>maps and aerial<br/>photograph<br/>examination:Sluice labelled on the OS 2nd edition map.

Notes from field visit:		
Documentary evidence:		
Recommendation		
Further work?		
HER Category:	U	

#### PRN 34411 Sluice, NW of Gwernddwyryd Name: **Project reference number:** 0210 NGR: SH53084070 **NPRN** Listed Building reference number: Associated mill site: Relevant placename on OS 2nd edition Sluice Notes from OS Also noted to be a Reservoir 2nd edition map search: Notes from early Reservoir labelled on 1st, 2nd an 3rd eds and sluice labelled on 2nd and 3rd edition map. Water runs towards maps and aerial buildings at Gwernddwyryd, which has a rotary quern findspot (PRN 2356) photograph examination: Visited? Visit date: Notes from field visit: Documentary evidence: Recommendation Further work?

HER Category: U

PRN 34412	Name: Felin, Pentrefelin (CORN MILL)
Project reference	number: 0211
NGR: SH52783965	5
NPRN 411,683	
Listed Building re	ference number:
Associated mill sit	e:
Relevant placenar	ne on OS 2nd edition Felin
Notes from OS 2nd edition map search:	
Notes from early maps and aerial photograph examination:	Labelled 'Felin' on 1st edition and 2nd edition maps and 'Cartref' on 3rd edition and Mastermap A building is represented on Mastermap. Seamless AP - building appears to be roofed but not v clear. Google Earth 2009 - as Seamless AP.
	RC description - the building here is not the mill - Cartref replaced it. Leat still present.
Visited? V	/isit date:
Notes from field visit:	
Documentary evidence:	
Recommendation	
Further work?	
HER Category:	D

Sluice

#### PRN 34413 Name: Sluice, S of Bron-y-gadair 0212

**Project reference number:** 

NGR: SH52433945

NPRN

Listed Building reference number:

Associated mill site:

Relevant placename on OS 2nd edition

Notes from OS 2nd edition map search:

**Notes from early** Sluice labelled on the OS 2nd edition map. maps and aerial photograph examination:

Documentary evidence:

### Recommendation

Further work? HER Category:

#### PRN 34414 Name: Sluice, N of Cwt Defaid

0213

U

Project reference number:

NGR: SH53973990

NPRN

Listed Building reference number:

Associated mill site:

Relevant placename on OS 2nd edition Sluice

Notes from OS Connected to Reservoir 2nd edition map search:

Notes from early Sluice labelled on the OS 2nd edition map. maps and aerial photograph examination:

Visited? Visit date:

Notes from field visit:

Documentary evidence:

### Recommendation

Further work? HER Category: U

#### PRN 34415 Name: Sluice, Terfyn

Project reference number: 0215

NGR: SH39044748

#### NPRN

Listed Building reference number:

Associated mill site:

Relevant placename on OS 2nd edition Sluice

Notes from OS 2nd edition map search:

Notes from early Sluice labelled on the OS 2nd edition map. maps and aerial photograph examination:

#### Visited? Visit date:

Notes from field visit:

### Documentary evidence:

#### Recommendation

Further work? HER Category:

#### PRN 34416 Name: Sluice NW of Cors-y-wlad Project reference number: 0216

Sluice

U

Project reference number: NGR:SH44404770

NPRN Listed Building reference number:

Associated mill site:

Relevant placename on OS 2nd edition

Notes from OS 2nd edition map search:

Notes from early Sluice labelled on the OS 2nd edition map. maps and aerial photograph examination:

Notes from field visit:	
Documentary evidence:	
Recommendation Further work?	
HER Category:	U

Project reference number:

NGR: SH47224734

#### PRN 34417 Name: Pant-glas Mill (Corn)

0217

NPRN 411,479	
Listed Building re	eference number:
Associated mill sit	te:
Relevant placenar	me on OS 2nd edition Mill
Notes from OS 2nd edition map search:	Weirs and sluice to E
Notes from early maps and aerial photograph examination:	Labelled 'Pant-glas Mill (Corn)' on 1st edition and 2nd edition maps, 'Pant-glas Mill (Disused)' on 3rd edition map and 'Y Felin' on Mastermap. Main building on early edition maps is present on Mastermap. A couple of smaller buildings on early maps to W are not represented on Mastermap. Seamless AP - the building appears to be roofed. Google Earth 2009 - not v clear and tree cover. RC description is useful - building is derelict and overgrown, wheel pit obliterated by stream, wheel no longer present, buildings of unkown purpose.
Visited? V	7isit date: 23/02/12
Notes from field visit:	Ruinous building. Rubble built. It has not been redeveloped but is occupied for some purpose - part of a garden? Stonework survives showing where the tail-race re-entered the river. The mill was not observed closely because it has private access, but the description seems as per
Documentary evidence:	
Recommendation	
Further work?	
HER Category:	U

#### Sluice, Tan-y-ffordd **PRN 34418** Name:

**Project reference number:** 0218

NGR: SH47374756

NPRN

Listed Building reference number:

Associated mill site:

Relevant placename on OS 2nd edition Sluice

Notes from OS 2nd edition map search:

Notes from early Sluice labelled on the OS 2nd edition map. maps and aerial photograph examination:

Visited? Visit date:

Notes from field visit:

Documentary evidence:

Recommendation

**Further work? HER Category:** U

#### **PRN 34419 Sluice N of Taiduon** Name: 0219

**Project reference number:** 

NGR: SH48204722

NPRN

Listed Building reference number:

Associated mill site:

Relevant placename on OS 2nd edition

Notes from OS 2nd edition map search:

Notes from early Labelled on 2nd and 3rd edition map, possibly present on 1st ed. Water possibly runs past Taiduon. maps and aerial photograph examination:

Sluice

Documentary evidence:

Recommendation

Further work? HER Category:

#### PRN 34420 Name: Corn Mill

U

**Project reference number:** 0220

NGR: SH40384859

NPRN 24,671

Listed Building reference number:

Associated mill site:

Relevant placename on OS 2nd edition

Notes from OSRC site: 'GYRN GOCH WATER MILL'. Building present but not labelled on 2nd edition map. 'Pont y Felin'2nd edition maplabelled on 2nd edition just to E.search:

Notes from early<br/>maps and aerial<br/>photographBuilding present but not labelled on 1st, 2nd and 3rd edition maps. Building not present on Mastermap.RC description - mill has been demolished, new road covers the course of the former mill leat, Ty'r Felin,<br/>across the road, may have been the mill house.

Visited? Visit date: Notes from field visit: Documentary evidence:

Recommendation

Further work? HER Category: D

#### PRN 34421 Name: Pond and Sluice, Caerau

Project reference number: 0222

NGR:SH47134809

#### NPRN

Listed Building reference number:

Associated mill site:

Relevant placename on OS 2nd edition Sluice

Notes from OS Sluice labelled and pond visible on 2nd edition map. 2nd edition map search:

Notes from early<br/>maps and aerial<br/>photograph<br/>examination:Pond present on 1st, 2nd and 3rd edition maps and labelled on Mastermap. Sluice labelled on 2nd edition map.Water from sluice possibly runs past buildings at Caerau.

Sluice

Visited? Visit date:

Notes from field visit:

Documentary evidence:

#### Recommendation

Further work?

HER Category: U

#### PRN 34422 Name: Sluice, Penrhiwau

Project reference number: 0223

NGR: SH40504922

NPRN Listed Building reference number:

Associated mill site:

Relevant placename on OS 2nd edition

Notes from OS 2nd edition map search:

Notes from early Sluice labelled on the OS 2nd edition map. maps and aerial photograph examination:

Documentary evidence:

Recommendation Further work? HER Category:

## PRN 34423Name:Sluice, Erw-wenProject reference number:0224

U

• NGR: SH44984989

#### NPRN

Listed Building reference number:

Associated mill site:

Relevant placename on OS 2nd edition Sluice

Notes from OS 2nd edition map search:

Notes from early Sluice labelled on the OS 2nd edition map. maps and aerial photograph examination:

Visited? Visit date: Notes from field visit: Documentary

evidence:

Recommendation

Further work?

HER Category: U

#### PRN 34424 Name: Sluice, Llyn Cwm Dulyn

Project reference number: 0225

NGR: SH48964976

#### NPRN

Listed Building reference number:

Associated mill site:

Relevant placename on OS 2nd edition Sluice

Notes from OS At edge of lake. 2nd edition map search:

Notes from early Sluice labelled on the OS 2nd edition map. maps and aerial photograph examination:

Visited? Visit date:

Notes from field visit:

Documentary evidence:

#### Recommendation

Further work?

HER Category: U

#### PRN 34425 Name: Sluice, S of Ty-coch

Project reference number: 0226

NGR: SH41745039

NPRN Listed Building reference number: Associated mill site: Relevant placename on OS 2nd edition Sluice Notes from OS 2nd edition map search: Notes from early Labelled on 2nd and 3rd edition map. Water possibly runs past building.

photograph examination:

Documentary evidence:

Recommendation Further work? HER Category:

#### PRN 34426 Name: Sluice, S of Penarth

U

Project reference number: 0227

NGR:SH42905077

#### NPRN

Listed Building reference number:

Associated mill site:

Relevant placename on OS 2nd edition Sluice

Notes from OS Not obviously mill-related 2nd edition map search:

Notes from early Sluice labelled on the OS 2nd edition map. maps and aerial photograph examination:

U

Visited? Visit date: Notes from field visit: Documentary evidence: Recommendation

Further work? HER Category:

#### PRN 34427 Name: Melin Bryn-y-gro

Project reference number: 0229

NGR:SH46385040

NPRN 411,071

Listed Building reference number:

Associated mill site:

Relevant placename on OS 2nd edition Melin

Notes from OS Sluice 250m to SE - probably not related. 2nd edition map search:

Notes from early<br/>maps and aerial<br/>photographLabelled 'Melin Bryn-y-gro' on 1st edition and 2nd edition maps and on Mastermap, labelled 'Melin Bryn-y-gro<br/>(Corn)' on 3rd edition map. Main buildings on early maps are rep on Masermap - some v small structures<br/>aren't.examination:Seamless AP - buildings appear to be roofed.<br/>Google Earth 2009 - as Seamless AP.

Visited? Visit date: Notes from field visit: Documentary

evidence:

### Recommendation

Further work? HER Category: C

#### PRN 34428 Name: Saw Mill, Nasareth Project reference number: 0230

NGR: SH47035018

NPRN

Listed Building reference number:

Associated mill site:

Relevant placename on OS 2nd edition

Saw mill

Notes from OS 2nd edition map search:

Notes from early<br/>maps and aerial<br/>photographLabelled 'Saw Mill' on 2nd and 3rd edition maps. Buildings represented on Mastermap.<br/>Seamless AP - buildings are possibly ruinous.buildings and aerial<br/>photograph<br/>examination:LB and HER descrips for Eisteddfa-isaf state that the mill is now ruinous.

Documentary evidence:

Recommendation

Further work? HER Category:

#### PRN 34429 Name: Sluice, Lleuer-bach

U

**Project reference number:** 0231

NGR: SH44825161

NPRN

Listed Building reference number:

Associated mill site:

Relevant placename on OS 2nd edition Sluice

Notes from OS 2nd edition map search:

**Notes from early** Labelled on 2nd and 3rd edition map. Water from sluice possibly runs past buildings at Lleuer-bach. **maps and aerial photograph** 

examination: Visited? Visit date:

Visited? Notes from field visit:

Documentary evidence:

Recommendation Further work?

HER Category: U

PRN 34430 Project reference r	Name: Sluice, S of Lleuer-fawr number: 0232
NGR: SH45525194	
NPRN	
Listed Building ref	ference number:
Associated mill site	
Relevant placenam	ne on OS 2nd edition Sluice
Notes from OS 2nd edition map search:	
Notes from early maps and aerial photograph examination:	Labelled on 2nd and 3rd edition map. Water from sluice possibly runs past buildings at Lleuer-fawr.
Visited? Vi	isit date:
Notes from field visit:	
Documentary evidence:	
Recommendation	
Further work?	
HER Category:	U
PRN 34431 Project reference r NGR: SH47535102	
NPRN 411,143	
Listed Building ref	ference number:
Associated mill site	2:
Relevant placenam	ne on OS 2nd edition Pandy
Notes from OS 2nd edition map search:	
Notes from early maps and aerial	Labelled 'Pandy-hen' on 1st, 2nd and 3rd edition maps and on Mastermap. Buildings on early maps are present on Mastermap.
photograph examination:	Seamless AP - buildings are ruinous?
	RC description - ruinous.

cxci

Visited?	Visit date:
Notes from field visit:	Visit on 23/02/12 but unable to access the site.
Documentary evidence:	
Recommendatio	n
Further work?	
HER Category:	U

PRN 34432 Project reference	Name: Pandy number: 0234
NGR:SH47435151	
NPRN 96,464	
Listed Building re	ference number:
Associated mill sit	e:
Relevant placenar	ne on OS 2nd edition Pandy
Notes from OS 2nd edition map search:	
Notes from early maps and aerial photograph	Labelled 'Pandy' on 1st, 2nd and 3rd edition maps and 'Ty-gwyn-uchaf' on Mastermap. Main building on early maps is present on Mastermap, smaller building to N is missing.
examination:	Seamless AP - building appears to have roof.
	RC description - main building isn't pandy. Exact location of pandy is uncertain, may be small building to east of main house, close to a seasonal stream.
Visited? V	isit date:
Notes from field visit:	
Documentary evidence:	
Recommendation	
Further work?	
HER Category:	U

#### PRN 34433 Name: Sluice, NW of Pandy-hen

Project reference number: 0235

NGR: SH47365114

#### NPRN

Listed Building reference number:

Associated mill site:

Relevant placename on OS 2nd edition Sluice

Notes from OS 2nd edition map search:

Notes from early Sluice labelled on the OS 2nd edition map. maps and aerial photograph examination:

#### Visited? Visit date:

Notes from field visit:

### Documentary evidence:

#### Recommendation

Further work? HER Category:

#### PRN 34434 Name: Sluice N of Maen-y-gaseg Project reference number: 0236

U

NGR: SH49045127

NPRN Listed Building reference number: Associated mill site: Relevant placename on OS 2nd edition Sluice Notes from OS 2nd edition map search: Notes from early Sluice labelled on the OS 2nd edition map. maps and aerial photograph examination:

Notes from field visit:				
Documentary evidence:				
Recommendation Further work?				
HER Category:	U			
PRN 34435 Project reference i	Name: Melin y Cim (Corn) number: 0237			
NGR: SH43885235				
NPRN 411,186				
Listed Building re	ference number:			
Associated mill site	e:			
Relevant placenan	ne on OS 2nd edition Melin			
Notes from OS 2nd edition map search:				
Notes from early maps and aerial photograph				
examination:	Seamless AP - existing builds are roofed.			
	RC description - buildings added to and converted. Leat tracable.			
Visited? V	isit date:			
Notes from field visit:				
Documentary evidence:				
Recommendation				
Further work?	C			
HER Category:	C			

#### PRN 34436 Name: Sluice, Eithinog-wen

Project reference number: 0238

NGR:SH44675248

NPRN

Listed Building reference number:

Associated mill site:

Relevant placename on OS 2nd edition Sluice

Notes from OS 2nd edition map search:

Notes from early Sluice labelled on the OS 2nd edition map. maps and aerial photograph examination:

Visited? Visit date:

Notes from field visit:

Documentary evidence:

#### Recommendation

Further work? HER Category:

#### PRN 34437 Name: Woollen Factory Project reference number: 0239

U

NGR:SH45805232

NPRN 411,629

Listed Building reference number:

Associated mill site:

# Relevant placename on OS 2nd edition Notes from OS Mill race & weir to E

2nd edition map search:

Notes from early<br/>maps and aerial<br/>photograph<br/>examination:Labelled 'Slate Works' on 1st edition, 'Woollen Factory' on 2nd edition and 3rd edition maps and not labelled on<br/>Mastermap. The buildings on early maps are represented on Mastermap. Mill race to E labelled on 1st,<br/>2nd and 3rd edition maps and labelled as a drain on Mastermap.examination:A the the thild the provided on the provided o

Seamless AP - buildings appear to be roofed. Mill race obscured by trees. Google Earth 2009 - Mill race possibly visible in places.

Factory

RC description - couldn't access the description on Coflein.

Visited?Visit date:Notes from<br/>field visit:-Documentary<br/>evidence:-Recommendation-Further work?-HER Category:U

#### PRN 34438 Name: Corn Mill, Llanllyfni Project reference number: 0240

NGR: SH47145206

#### NPRN

Listed Building reference number:

Associated mill site:

Relevant placename on OS 2nd edition Mill

Notes from OSNGR is over label not mill building.2nd edition mapsearch:

С

Notes from early Labelled 'Corn Mill' on 2nd and 3rd edition maps. Buildings present but not labelled on 1st ed. Labelled 'Y Felin' maps and aerial on Mastermap. The main buildings on the early maps are represented on Mastermap. There are a couple photograph of small buildings/structures just to the SW that aren't present on Mastermap (they may not have been examination: related to the mill). Water labelled 'Issues' runs past the buildings on Mastermap, so possible water source is still present? Possibly same watercourse as mill site 234. Seamless AP - the buildings appear to be roofed. Google Earth 2009 Street View shows (what is poss) the mill building with a hole in the roof and possibly being used as an outbuilding. Mostly obscured by house in front though. Visited? Visit date: 23/02/12 Notes from Brief visit - mill building is in poor condition. Not schedulable. field visit: Documentary evidence:

#### Recommendation

Further work?

HER Category:

PRN 34439 Project reference	Name:Dol-y-felinnumber:0241
NGR:SH47745209	9
NPRN	
Listed Building re	eference number:
Associated mill sit	te:
Relevant placenan	me on OS 2nd edition Felin
Notes from OS 2nd edition map search:	Dol means meadow?
Notes from early maps and aerial photograph examination:	Labelled 'Dol-felin' on 1st edition, 'Dol-y-felin' on 2nd edition and 3rd edition maps and 'Dolfelin' on Masterma The buildings on the early edition maps are represented on Mastermap, with some possible alterations. Seamless aP - the buildings appear to be roofed.
examination:	Were these buildings the mill or were they named after the meadow/field??
Visited? V	/isit date:
Notes from field visit:	
Documentary evidence:	
Recommendation	
Further work?	
HER Category:	U
PRN 34440 Project reference of NGR: SH47925239	
NPRN	
Listed Building re	eference number:
Associated mill sit	
	me on OS 2nd edition Water wheel
Notes from OS 2nd edition map search:	

Notes from early<br/>maps and aerial<br/>photographWater Wheel labelled on 1st and 2nd edition maps and possibly present on 3rd edition and Mastermap. 1st edition labels<br/>Aqueduct to SE. Mastermap shows that water still follows line of aqueduct. Early edition maps also show possible<br/>leat in field to E.examination:Early edition maps and possibly present on 3rd edition maps also show possible<br/>leat in field to E.

Seamless AP and Google Earth 2009 - waterwheel location obscured by trees. Possible leat to E not visible.

Visited? Visit date:

Notes from field visit:

Documentary evidence:

#### Recommendation

Further work?

HER Category: U

#### PRN 34441 Name: Hen-bandy

Project reference number: 0243

NGR: SH47025226

**NPRN** 96,463

Listed Building reference number:

Associated mill site:

Relevant placename on OS 2nd edition

Pandy

Relevant placenan	ne on OS 2nd edition Pandy
Notes from OS 2nd edition map search:	
Notes from early maps and aerial photograph examination:	Labelled 'Hen-bandy' on 1st, 2nd and 3rd edition maps. The building is not present on Mastermap. Seamless AP ang Google Earth 2009 - possibly something still visible here but not v clear. RC description - building is ruinous but a few features remain.
Visited? V	isit date: 23/02/12
Notes from field visit:	Rectangular ruin with massive masonry, surviving 3 coarses high in places. Collapsed rubble from the building is noted internally and externally but the corners and the plan are still intact. The building was constructed of loose, local rubble. There is a possible doorway on the SW side; there are 2 possible edge stones and a gap in the wall. The stones currently situated in the possible doorway are not at the correct angle for the line of the wall and therefore possinly form part of the fallen masonry. No surviving machinery. The wheel was located in the now v wet ground to the SE. The leat from the river to the mill is not clear but it probably ran just the mill-side of the old field boundary running NE from the mill to the river. Trees are visible along this line, perhaps following the wetter ground. The tail race, alongside the footpath, still forms a drainage ditch and joins the river to the W side of the bridge. Slate and rubble slabs form a crossing of the mill race where the footpath crosses the race on the approach to the pandy. Water therefore followed the mill race from the NE of the pandy, past the wheel on the pandy's SE, then followed the tail race, under the slate and rubble slab bridge, back to the river (see sketch on site visit form). Near the mill the leats have silted up and contain stagnant water in places. The trackway from the bridge to the mill appears to be on a raised causeway, providing access along a boggy area.
Documentary evidence:	
Recommendation	Scheduling?
Further work?	Documentary
HER Category:	A

PRN 34442 Project reference	Name: Felin-gerig number: 0244
NGR: SH47175235	;
NPRN	
Listed Building re	ference number:
Associated mill sit	e:
Relevant placenan	ne on OS 2nd edition Felin
Notes from OS 2nd edition map search:	
Notes from early maps and aerial photograph examination:	'Felin-gerig' labelled on 1st, 2nd and 3rd edition maps and on Mastermap. Buildings appear to be roofed on Seamless AP.
Visited? V	isit date:
Notes from field visit:	
Documentary evidence:	Caernarfon Archives XM755/1, 'Plan of Felin Gerrig in the Parish of Llanllyfni Carnarvonshire Divided into Lots for Sale'. September 1879. Lots 4 to 7 were already built and are present on the 2nd edition map. Lots 8 to 22 were never built. The proposed lots were to be built over the leat, suggesting the mill was no longer
Recommendation	
Further work?	
HER Category:	U

# PRN 34443Name:Sluice E of Caer EnganProject reference number:0245

NGR: SH47825252

NPRN

Listed Building reference number:

Associated mill site:

Relevant placename on OS 2nd edition Sluice

Notes from OS 2nd edition map search:

Notes from early Sluice labelled on the OS 2nd edition map. maps and aerial photograph examination:

Documentary evidence:

Recommendation

Further work? HER Category:

#### PRN 34444 Name: Factory (Woollen)

U

**Project reference number:** 0246

NGR: SH47145252

NPRN 411,187; 411,145

Listed Building reference number:

Associated mill site:

Relevant placename on OS 2nd edition Factory

Notes from OS Mill race to E. RC has slate works here too. 2nd edition map search:

Notes from early<br/>maps and aerial<br/>photograph<br/>examination:Labelled 'Factory (Woollen)' on 1st edition and 2nd edition maps, 'Bryn-factory' on 3rd edition and 'Hen Felin' on<br/>Mastermap. Mill race to NE labelled on 1st an 2nd edition maps, present but not labelled on 3rd edition and labelled<br/>as a Drain on Mastermap. Still rep as water on Mastermap.<br/>Buildings on early maps appear to be represented on Mastermap.<br/>Seamless AP - mill race is visible.

RC descrips NPRN 411144 and 411187 are useful - some conversions and rebuildings but a few features

Visited?	Visit date:		
Notes from field visit:			
Documentary evidence:			
Recommendation	on		
Further work?			
HER Category:	С		

#### PRN 34445 Name: Sluice S of Gwernoer Farm

Project reference number: 0247

NGR:SH50085248

#### NPRN

Listed Building reference number:

Associated mill site:

Relevant placename on OS 2nd edition Sluice

Notes from OS Prob associated with quarries. 2nd edition map search:

Notes from early Sluice labelled on the OS 2nd edition map. maps and aerial photograph examination:

Visited? Visit date:

Notes from field visit:

Documentary evidence:

#### Recommendation

Further work?

HER Category: U

#### PRN 34446 Name: Sluice, Tal-y-mignedd-isaf

Project reference number: 0248

NGR: SH52975296

NPRN Listed Building reference number: Associated mill site: Relevant placename on OS 2nd edition Sluice

Notes from OS 2nd edition map search:

Notes from early Sluice labelled on 2nd and 3rd edition maps. Possible leat. Water may lead to buildings at Tal-y-mignedd-isaf photograph examination:

Notes from field visit:
Documentary evidence:
Recommendation
Further work?
HER Category:

## PRN 34447Name:Sluice and Leat, NE of Y GarnProject reference number:0249

**Project reference number:** NGR: SH55675299

#### NPRN

Listed Building reference number:

Associated mill site:

Relevant placename on OS 2nd edition Sluice

U

Notes from OS Prob not mill related 2nd edition map search:

Notes from early Sluice labelled on the OS 2nd edition map. maps and aerial photograph examination:

U

Visited? Visit date: Notes from field visit: Documentary evidence: Recommendation

Further work? HER Category:

PRN 34448	Name: Aqueduct and Sluice, SE of Pen-yr-allt
Project reference	number: 0250
NGR:SH4817539	1
NPRN	
Listed Building ro	ference number:
Associated mill si	e:
Relevant placena	ne on OS 2nd edition Aqueduct; Sluice
Notes from OS 2nd edition map search:	
Notes from early maps and aerial photograph examination:	Sluice labelled on 2nd and 3rd edition map. Aqueduct labelled on 2nd ed. Possibly to divert water around buildings?? Water possibly runs past small building. Water still present on Mastermap.
Visited?	/isit date:
Notes from field visit:	
Documentary evidence:	
Recommendation	
Further work?	
HER Category:	U

#### PRN 34449 Name: Aqueduct and Sluice, Gelli-ffrydiau

0251

Project reference number:

NGR: SH52255356

NPRN

Listed Building reference number:

Associated mill site:

Relevant placename on OS 2nd edition

Aqueduct; Sluice

Notes from OS 2nd edition map search:

Notes from early Labelled on 2nd and 3rd edition maps. Water appears to run to buildings at Gelli Ffrydiau. maps and aerial photograph examination:

Documentary evidence:

Recommendation Further work? **HER Category:** 

PRN 34450	Name:	Weir, Sluices and Aqueduct, Simdde-dyllu
<b>Project reference</b>	number:	0252

**Project reference number:** 

NGR: SH53545333

NPRN

Listed Building reference number:

Associated mill site:

Relevant placename on OS 2nd edition

Weir; Sluices, Aqueducy

Notes from OS Associated with copper mine 2nd edition map search:

U

Notes from early Sluice, weir and aqueduct labelled on the OS 2nd edition map. maps and aerial photograph examination:

Visited? Visit date: Notes from

field visit:

**Documentary** evidence:

Recommendation

Further work? **HER Category:** U

#### PRN 34451 Name: Sluice, Tan-y-bwlch

Project reference number: 0253

NGR:SH55395360

NPRN

Listed Building reference number:

Associated mill site:

Relevant placename on OS 2nd edition Sluice

Notes from OS 2nd edition map search:

Notes from early Sluice labelled on the OS 2nd edition map. maps and aerial photograph examination:

Visited? Visit date:

Notes from field visit:

Documentary evidence:

Recommendation

Further work? HER Category:

#### PRN 34452 Name: Sluice, E of Ty Mawr Project reference number: 0254

U

NGR: SH44095422

NPRN

Listed Building reference number:

Associated mill site:

Relevant placename on OS 2nd edition

Notes from OS 2nd edition map search:

Notes from early Sluice labelled on the OS 2nd edition map. maps and aerial photograph examination:

Sluice

Documentary evidence:

Recommendation Further work? HER Category:

U

PRN 34453 Name: Weir and Sluice NE of Pont Plas-newydd
Project reference number: 0255
NGR: SH44725440
NPRN
Listed Building reference number:
Associated mill site:
Relevant placename on OS 2nd edition Sluice; Weir
Notes from OS 2nd edition map search:
Notes from early Sluice and weir labelled on the OS 2nd edition map. maps and aerial photograph examination:
Visited? Visit date:
Notes from field visit:
Documentary evidence:
Recommendation
Further work?
HER Category: U

PRN 34454 Name: Sluice, Cae Uchaf
Project reference number: 0257
NGR: SH48305403
NPRN
Listed Building reference number:
Associated mill site: 0250
Relevant placename on OS 2nd edition Sluice
Notes from OS 2nd edition map search:
Notes from early Sluice labelled on the OS 2nd edition map. Part of mill site 250 system? maps and aerial photograph examination:
Visited? Visit date:
Notes from field visit:
Documentary evidence:
Recommendation
Further work?
HER Category: U
PRN 34455 Name: Sluice and Pond, Bron Dinas Project reference number: 0258

NGR:SH48735435

NPRN

Listed Building reference number:

Associated mill site:

Relevant placename on OS 2nd edition Sluice

Notes from OS 2nd edition map search:	Water runs to Bron Dinas (NPRN 411,347)
Notes from early	1st edition map - sluice and pond not present.
maps and aerial	2nd edition map - sluice labelled and pond present. Water possibly runs towards building at Bron Dinas
photograph	3rd edition map - pond still present but sluice not labelled.
examination:	Mastermap - pond present but not labelled.

Visited?	Visit date:
Notes from field visit:	
Documentary evidence:	
Recommendati	on
Further work?	
HER Category	: U

PRN 34456	Name:	Sluice and Pond, Uwchlaw'r-rhos
Project reference number:		0259

NGR: SH48065452

#### NPRN

Listed Building reference number:

Associated mill site:

Relevant placename on OS 2nd edition Sluice Water runs past building of Uwchlaw'r-rhos (LB and NPRN 401,159) Notes from OS 2nd edition map search: Notes from early Pond possibly present on 1st edition map, pond and sluice labelled on 2nd edition map, pond present but sluice not maps and aerial labelled on 3rd edition and on Mastermap. Water possibly runs past builds at Uwchlaw'r-rhos. photograph examination: Visited? Visit date: Notes from field visit: Documentary evidence: Recommendation Further work? **HER Category:** U

#### PRN 34457 Name: Sluice NW of Cae-Forgan

Project reference number: 0260

NGR: SH48535470

#### NPRN

Listed Building reference number:

Associated mill site:

Relevant placename on OS 2nd edition Sluice

Notes from OS 2nd edition map search:

Notes from early Sluice labelled on the OS 2nd edition map. maps and aerial photograph examination:

Visited? Visit date:

Notes from field visit:

Documentary evidence:

#### Recommendation

Further work? HER Category:

## PRN 34458Name:Sluice, MeillionyddProject reference number:0261

U

NGR: SH50975459

NPRN Listed Building reference number: Associated mill site: Relevant placename on OS 2nd edition Sluice Notes from OS 2nd edition map search: Notes from early Labelled on 2nd edition map only. Next to buildings at Meillionydd. maps and aerial photograph examination:

field visit:			
Documentary evidence:			
Recommendation			
Further work?			
HER Category:	U		
PRN 34459 Project reference	Name: Aqueduct, Caeronwy number: 0262		
NGR: SH52025480	)		
NPRN			
Listed Building re	eference number: 22404		
Associated mill sit	æ:		
Relevant placenar	ne on OS 2nd edition Aqueduct		
Notes from OS 2nd edition map search:			
Notes from early maps and aerial photograph	Not labelled but appears to be present on 1st edition map, labelled on 2nd edition, not labelled and possibly not present on 3rd edition and Mastermap.		
examination:	LB description - 'There was formerly a water wheel in front of the dairy powering a small butter mill.'		
	Seamless AP - building is roofed.		
Visited? V	/isit date:		
Notes from field visit:			
Documentary evidence:			
Recommendation			
Further work?			
HER Category:	U		

Notes from

#### PRN 34460 Name: Corn Mill, Glynllifon

**Project reference number:** 0263 NGR: SH45505530 NPRN 406,301 Listed Building reference number: 20,443; 20,444 Associated mill site: Relevant placename on OS 2nd edition Notes from OS RC & LB site - building present but NOT labelled on 2nd edition map. Lots of weirs to E & S on 2nd edition map. 2nd edition map search: Notes from early Building present but not labelled on 1st, 2nd and 3rd edition maps. Labelled 'Melin Glanrafon' on Mastermap. maps and aerial photograph Seamless AP - building is roofed. examination: The leat is a LB (20444) and the mill is a sep LB (20443) Visited? Visit date: Notes from field visit: **Documentary** evidence: Recommendation **Further work? HER Category:** А

#### PRN 34461 Name: Sluice, Bryn-eithin Project reference number: 0265

NGR: SH49925561

NPRN Listed Building reference number: Associated mill site: Relevant placename on OS 2nd edition Sluice Notes from OS 2nd edition map search: Notes from early maps and aerial photograph examination:

Notes from field visit:	
Documentary evidence:	
Recommendation	
Further work?	
HER Category: U	
PRN 34462 Name: Project reference number:	Sluice, The Paddock 0266
NGR: SH50205561	
NPRN	
Listed Building reference	umber:
Associated mill site:	
Relevant placename on OS	2nd edition Sluice
Notes from OS 2nd edition map search:	
Notes from early Sluice la maps and aerial photograph examination:	belled on 2nd edition map and not labelled but possibly present on 3rd ed. Situated next to buildings.
Visited? Visit date:	
Notes from field visit:	
Documentary evidence:	
Recommendation	
Further work?	
HER Category: U	

#### PRN 34463 Name: Felin Forgan (Corn)

Project reference number: 0268

NGR: SH48025664

#### NPRN

Listed Building reference number:

Associated mill site: 271

Relevant placename on OS 2nd edition Felin

Notes from OS 2nd edition map search:	Sluices to E
Notes from early maps and aerial photograph examination:	Labelled 'Felin Forgan (Corn)' on 1st, 2nd and 3rd edition maps and 'Felin Forgan' on Mastermap. Buildings on the early maps are represented on Mastermap. Seamless AP - two of the larger buildings are roofed, a smaller one isn't clear and the others are obscured by trees. Google Earth 2009 - as Seamless AP.
Visited? V	isit date: 20/01/2012
Notes from field visit:	<ul> <li>Leat present.</li> <li>Two storey mill building with lean-to extension to W; original windows on S facing side (public footpath side); cart entrance on S; roof appears to be original and in reasonable condition; massive slate lintel. Inside not accessible; used for storage, which obscures view through window.</li> <li>Wheel pit with overshot wheel present on the S. Timber from overshot is still present but decaying and fallen from original position slightly. Other features are present near overshot area nut hard to see from footpath. Buckets have gone from the wheel but the metallic wheel itself remains in situ. Spokes are wooden and present.</li> <li>Mill race running from wheel to river overgrown but present and silted up.</li> <li>Associated, probably contemporary structure to the S - slate pillars at front; metal brackets attaching them to roof; slate roof; collapsed at SW end; some surviving timber framework; N side has slate facing and is not covered by roof [photos 47&amp;48].</li> <li>Other structures/outbuildings to rear of mill building.</li> <li>Pigsties to S of mill.</li> </ul>
Documentary evidence:	NLW. Tithe map of the parish of Llandwrog 1842. Shows Felin Forgan to have been owned and occupied by the miller William Williams - ie privately owned by the miller.
Recommendation	Listing or scheduling.
Further work? HER Category:	Documentary and possibly full building recording. A

PRN 34464 Name: Melin Llwyn-gwalch

0269

Project reference number: NGR: SH47225650

NPRN Listed Building reference number: Associated mill site:

Relevant placename on OS 2nd edition Melin

Notes from OS 2nd edition map search:			
Notes from early maps and aerial photograph examination:	Labelled 'Melin Llwyn-gwalch (Corn)' on 1st edition, 2nd edition and 3rd edition maps and 'Melin Llwyn-gwalch' on Mastermap. Mill pond labelled on all 3 early maps and its extent is labelled as 'General Feature' in Mastermap metatdata.		
	Google Earth - leats/drains from pond, matching those on early edition maps, are hazy but visible. Buildings are roofed. Seamless AP is less clear.		
Visited?	7 <b>isit date:</b> 20/01/2012		
Notes from field visit:	A 3 storey converted mill; upvc windows but original openings remain; vousoirred windows. Semi-circular and quarter-circular windows to third floor on S face. Hipped roof, probably original. Central chimney. All machinery removed. Mill stone placed ornamentally to the W at the rear of the mill. One outbuilding survives to the E. Mill pond, now completely filled in was to the NW. Leat and mill race not clearly visible from the ground.		
Documentary evidence:			
Recommendation			
Further work?			
HER Category:	С		
PRN 34465 Project reference	Name: Bryn-yr-odyn number: 0270		

NGR: SH47635683

NPRN

Listed Building reference number:			
Associated mill sit	te:		
Relevant placename on OS 2nd edition Odyn			
Notes from OS 2nd edition map search:	'Bryn Rodyn Farm' on modern Mastermap		
Notes from early maps and aerial photograph examination:	Labelled 'Bryn-yr-odyn' on 1st, 2nd and 3rd edition maps and 'Bryn Rodyn Farm' on Mastermap. Mills 269 and 268 are situated to the S, so could be related to them?		
Visited? V	/isit date:		
Notes from field visit:			
Documentary evidence:			
Recommendation			
Further work?			
HER Category:	U		

PRN 34466	Name:	Tryfan Factory (Wool and Cloth)
Project reference		0271
NGR: SH4826565	8	
NPRN		
Listed Building r	eference nu	mber:
Associated mill si	ite:	
Relevant placena	me on OS 2	nd edition Factory
Notes from OS 2nd edition map search:		
Notes from early maps and aerial photograph examination:	Mastermap The buildir small build to W which	ng (next to the Tryfan Factory label) rep on early maps is present on Mastermap. A couple of s just to S are shown on the early maps. One is represented on Mastermap. A long building just is present on early maps (but may not be associated with the mill) is not on Mastermap. AP - main mill build appears to be roofed. Small building to S is not visible - photo may not be
Visited?	Visit date:	
Notes from field visit:		
Documentary evidence:		
Recommendation	ı	
Further work?		
HER Category:	U	
PRN 34467	Name:	Sluice, Hafod Talog
Project reference	number:	0272
NGR: SH4931567	0	
NPRN		
Listed Building r	eference nu	mber:
Associated mill si	ite: 268	
Relevant placena	me on OS 2	nd edition Sluice
Notes from OS 2nd edition map search:		
Notes from early maps and aerial photograph examination:	Sluice labe	lled on the OS 2nd edition map.

Visited?	Visit date:
Notes from field visit:	
Documentary evidence:	
Recommendati	on
Further work?	
HER Category	: U

## PRN 34468Name:Sluice E of Bryngwyn StationProject reference number:0273

NGR: SH49895605

### NPRN

Listed Building reference number:

Associated mill site:

Relevant placename on OS 2nd edition Sluice

Notes from OS 2nd edition map search:

Notes from early Sluice labelled on the OS 2nd edition map. Possibly related to reservoir. maps and aerial photograph examination:

Visited? Visit date: Notes from field visit:

Documentary evidence:

Recommendation

Further work?

### PRN 34469 Name: Sluice, NE of Glan-y-gors-uchaf

Project reference number: 0274

NGR:SH50855630

### NPRN

Listed Building reference number:

Associated mill site:

Relevant placename on OS 2nd edition Sluice

Notes from OS 2nd edition map search:

Notes from early Sluice labelled on the OS 2nd edition map. maps and aerial photograph examination:

Visited? Visit date:

Notes from field visit:

Documentary evidence:

### Recommendation

Further work? HER Category:

### PRN 34470 Name: Sluice, E of Tafarn Dywarch Project reference number: 0275

Project reference number: NGR: SH50215629

NPRN Listed Building reference number: Associated mill site: Relevant placename on OS 2nd edition Sluice Notes from OS 2nd edition map search: Notes from early Sluice labelled on the OS 2nd edition map.

U

maps and aerial photograph examination:

Notes from field visit:	
Documentary evidence:	
Recommendation	
Further work?	
HER Category:	U
PRN 34471 Project reference	Name: Sluice, SW of Tros-y-gol number: 0276
NGR: SH5374566	8
NPRN	
Listed Building re	eference number:
Associated mill si	te:
Relevant placena	me on OS 2nd edition Sluice
Notes from OS 2nd edition map search:	
Notes from early maps and aerial photograph examination:	Sluice labelled on the OS 2nd edition map. Pond also present. Water possibly runs towards buildings.
Visited?	Visit date:
Notes from field visit:	
Documentary evidence:	
Recommendation	
Further work?	
HER Category:	U

PRN 34472Name:Pond and Sluice, NE of Plas-isafProject reference number:0277
NGR:SH54985623
NPRN
Listed Building reference number:
Associated mill site:
Relevant placename on OS 2nd edition Sluice
Notes from OS 2nd edition map search:
Notes from early Sluice labelled on the OS 2nd edition map. Probably garden-related. maps and aerial photograph examination:
Visited? Visit date:
Notes from field visit:
Documentary evidence:
Recommendation
Further work?
HER Category: U
PRN 34473 Name: Cae'r-odyn
Project reference number: 0279

NGR: SH49805734

NPRN

Listed Building reference number:

Associated mill site:

Relevant placename on OS 2nd edition

Notes from OS 2nd edition map search:

Notes from early<br/>maps and aerial<br/>photograph<br/>examination:Labelled 'Cae'r-odyn' on 1st, 2nd and 3rd edition maps and on Mastermap. Most of the buildings here present<br/>on the early maps are represented on Mastermap.

Odyn

Visited?Visit date:Notes from<br/>field visit:Documentary<br/>evidence:RecommendationFurther work?HER Category:U

## PRN 34474Name:Sluice and Pond, GaerwenProject reference number:0280

NGR: SH50165785

### NPRN

Listed Building reference number:

Associated mill site:

Relevant placename on OS 2nd edition Sluice

Notes from OS 2nd edition map search:

Notes from early Sluice labelled on the OS 2nd edition map. maps and aerial photograph examination:

Visited? Visit date: Notes from field visit:

Documentary evidence:

Recommendation

Further work?

### PRN 34475 Name: Sluice and Pond, Ty'n-yr-onen

Project reference number: 0282

NGR: SH53785891

### NPRN

Listed Building reference number:

Associated mill site:

Relevant placename on OS 2nd edition Sluice

Notes from OS 2nd edition map search:

 Notes from early maps and aerial photograph examination:
 Sluice and pond present on 1st, 2nd and 3rd edition maps. Pond present on Masermap. Runs towards building at Ty'n-yr-onen.

Visited? Visit date:

Notes from field visit:

Documentary evidence:

### Recommendation

Further work? HER Category:

PRN 34476 Name: Sluice S of Pen-y-bryn

U

Project reference number: 0283

NGR:SH50685825

NPRN Listed Building reference number: Associated mill site: Relevant placename on OS 2nd edition Sluice Notes from OS Another sluice 170m to NW 2nd edition map search:

**Notes from early** Sluice labelled on the OS 2nd edition map. Probably related to reservoir. maps and aerial photograph examination:

U

### PRN 34477 Name: Aqueduct, Pen-y-bryn

Project reference number: 0284

NGR: SH50655849

### NPRN

Listed Building reference number:

Associated mill site:

Relevant placename on OS 2nd edition Aqueduct

Notes from OS Sluice and pond 100m to SE 2nd edition map search:

Notes from early Aqueduct labelled on the OS 2nd edition map. Seamless AP - Buildings here now ruinous. maps and aerial photograph

photograph examination:

Visited? Visit date: Notes from field visit: Documentary evidence:

Recommendation

Further work?

### PRN 34478 Name: Sluice, SE of Erw

Project reference number: 0285

NGR: SH50945860

### NPRN

Listed Building reference number:

Associated mill site:

Relevant placename on OS 2nd edition Sluice

Notes from OS 2nd edition map search:

Notes from early Sluice labelled on the OS 2nd edition map. maps and aerial photograph examination:

### Visited? Visit date:

Notes from field visit:

Documentary evidence:

### Recommendation

Further work? HER Category:

### PRN 34479 Name: Sluice S of Hafotty Wernlas

U

Project reference number: 0286

NGR: SH49955817

NPRN Listed Building reference number: Associated mill site: Relevant placename on OS 2nd edition Sluice Notes from OS 2nd edition map search: Notes from early Sluice labelled on the OS 2nd edition map. maps and aerial photograph examination:

Notes from field visit:
Documentary evidence:
Recommendation
Further work?
HER Category: U
PRN 34480Name:Pond and sluice, WernlaswenProject reference number:0287
NGR: SH49205828
NPRN
Listed Building reference number:
Associated mill site:
Relevant placename on OS 2nd edition Sluice
Notes from OS 2nd edition map search:
<b>Notes from early</b> Sluice land pond abelled on the OS 2nd edition map. Pond labelled as reservoir on 1st edition map. <b>photograph</b> examination:
Visited? Visit date:
Notes from field visit:
Documentary evidence:
Recommendation
Further work?
HER Category: U

### PRN 34481 Name: Sluice and pond, E of Cae Hen

Project reference number: 0288

NGR: SH49975871

### NPRN

Listed Building reference number:

Associated mill site:

Relevant placename on OS 2nd edition Sluice

Notes from OS 2nd edition map search:

Notes from early Sluice and pond labelled on the OS 2nd edition map. maps and aerial photograph examination:

Visited? Visit date:

Notes from field visit:

Documentary evidence:

### Recommendation

Further work? HER Category:

## PRN 34482Name:Sluice, Plas BodadenProject reference number:0289

U

NGR:SH48645848

NPRN Listed Building reference number: Associated mill site: Relevant placename on OS 2nd edition Notes from OS

2nd edition map search:

Notes from early Sluice labelled on the OS 2nd edition map. maps and aerial photograph examination:

Sluice

Notes from field visit:	
Documentary evidence:	
Recommendation	
Further work?	
HER Category:	U
PRN 34483 Project reference	Name:Sluice, Garthnumber:0290
NGR: SH47635814	•
NPRN	
Listed Building re	ference number:
Associated mill sit	e:
Relevant placenan	ne on OS 2nd edition Sluice
Notes from OS 2nd edition map search:	Water runs towards Garth buildings.
Notes from early maps and aerial photograph examination:	Pond present on 1st, 2nd and 3rd edition maps and Mastermap. Sluice labelled on 2nd and 3rd edition maps. Water runs past outbuildings at Garth.
Visited? V	isit date:
Notes from field visit:	
Documentary evidence:	
Recommendation	
Further work?	
HER Category:	U

### PRN 34484 Name: Sluice, N of Pont Glan-rhyd

Project reference number: 0291

NGR:SH47625838

### NPRN

Listed Building reference number:

Associated mill site:

Relevant placename on OS 2nd edition Sluice

Notes from OS 2nd edition map search:

Notes from early Sluice labelled on the OS 2nd edition map. maps and aerial photograph examination:

Visited? Visit date:

Notes from field visit:

Documentary evidence:

### Recommendation

Further work? HER Category:

### PRN 34485 Name: Felin Wndaf (Corn) Project reference number: 0292

U

NGR: SH46575824

NPRN

Listed Building reference number:

Associated mill site:

Relevant placename on OS 2nd edition Felin

Notes from OSMill race and sluice to E.2nd edition mapsearch:

Notes from early<br/>maps and aerialLabelled 'Felin Wndaf (Corn)' on 1st, 2nd and 3rd edition maps and 'Felinwnda' and 'Rhyd-y-felin' on<br/>Mastermap. Mill race to SE is labelled on all 3 early maps. North-western section of mill race is present on<br/>Mastermap (labelled as 'Drain'). Most of the builds present on the early maps are rep on Mastermap -<br/>some smaller builds are not and some have been extended.

Seamless AP - mill race is faintly visible. The remaining buildings appear to be roofed. Google Earth Street View - buildings nearest the road appear to be domestic.

**Visited? Visit date:** 20/01/2012

Notes from field visit:	Site visit from edge of property and river crossing only. No access to mill building or mill race. Buildings converted. Conforms with Mastermap data. Row of cottages by stream to W of mill. No evidence of waterwheel. Mill building converted to domestic dwelling to survival of machinery unlikely. Building roofed. No public access to mill race area. Leat and tail race probably filled in. Part of mill race labelled as drain on Mmap. New buildings ENE to mill. Current usage: 4. Regional importance
Documentary evidence:	Caernarfon Archives XM/MAPS/437/11. Shown on 'A Survey of Estates belonging to Richard Garnons Esq in the counties of Carnarfon and Anglesea 1813', on 'Plas Llanwnda' map. Consisted of 9a 2r 36p. William Williams tenant.
Recommendation	None
Further work?	
HER Category:	В

### PRN 34486 Name: Sluice, Plas

Project reference number: 0293

NGR: SH46865843

### NPRN

Listed Building reference number:

Associated mill site:

Relevant placename on OS 2nd edition

Notes from OS 2nd edition map search:

Notes from early Sluice labelled on 2nd and 3rd edition map. Drains/channels/leats are present on all early maps. maps and aerial photograph

Sluice

examination:

Visited? Visit date: Notes from

field visit: Documentary

evidence:

Recommendation

Further work?

### PRN 34487 Name: Melin Pont-faen (Corn)

**Project reference number:** 0295

NGR: SH46315932

NPRN

Listed Building reference number:

Associated mill site:

Relevant placename on OS 2nd edition Melin

Notes from OS 2nd edition map search:	Mill race and sluice to E.
Notes from early maps and aerial photograph examination:	Labelled 'Felin Bont-faen (Corn)' on 1st edition, 'Melin Bont-faen (Corn)' on 2nd edition and "Melin Bont-faen (Disused)' on 3rd edition map and 'Bont Faen' on Mastermap. One building on early maps is missing from Mastermap. Mill race labelled to E on all 3 early maps. Only v small section of mill race present on Mastermap (at SH46545939), labelled as a drain. Seamless AP - remaining buildings appear to be roofed. Mill race isn't visible.
	Google Earth 2009 - mill race is perhaps visible.
Visited? V	isit date: 20/01/2012
Notes from field visit:	<ul> <li>To E side of road near bridge is a surviving section of the mill race. It's overgrown but the revetment wall is present on the N edge and probably also the S. About 3 m wide. The sluice is gone but a change in the riverside makeup shows where it was.</li> <li>Mill race to W of the road is filled in. In the western wall of the road (the field side), looking E is a large stone, perhaps associated with the spot where the mill race once passed [photos 9 &amp; 10]. Overflow channel into river on NW side of bridge.</li> <li>Mill building (easternmost building) converted or rebuilt - no evidene of surviving machinery.</li> <li>Hollow of leat visible to S of westernmost building, nut filled in.</li> <li>Westernmost building extension is 20th C brick built with corrgated iron.</li> <li>Platform to N of easternmost building - significant drop to level area by the river. Possibly man-made terrace.</li> <li>Drop is v stoney.</li> <li>The mill race is next to a listed bridge - Pont Faen.</li> <li>See site visit form for sketch.</li> </ul>
Documentary evidence:	Caernarfon Archives XM/Maps/437/1. 'Map of Sundry Tenemants to the Revd Mr William Griffith, Rector of Llandwrog in the county of Caernarfon', No. 7. Dated to 1767. A corn mill - shows leat and mill with waterwheel and bridge.
Recommendation	None
Further work?	
HER Category:	В

## PRN 34488Name:Sluice, Glan-yr-afonProject reference number:0296

NGR: SH47095960

NPRN

Listed Building reference number:

Associated mill site:

Relevant placename on C	OS 2nd edition	Sluice
-------------------------	----------------	--------

Notes from OS 2nd edition map search:

Notes from early Sluice labelled on the OS 2nd edition map. maps and aerial photograph examination:

U

Visited? Visit date:

Notes from field visit:

Documentary evidence:

Recommendation Further work? HER Category:

### PRN 34489 Name: Woollen Factory, Bontnewydd

Project reference number: 0298

NGR: SH48615976

### NPRN

Listed Building reference number:

Associated mill site: 297

### Relevant placename on OS 2nd edition Factory

Notes from OS 2nd edition map search:	Sluices to N & S. 'Dol-y-pandy' building 180m to N.
Notes from early maps and aerial photograph examination:	Labelled 'Wool Factory' on 1st edition, 'Woollen Factory' on 2nd edition and 3rd edition maps. The buildings on the early maps are present but not labelled on Mastermap. Seems to use same mill race as mill 297 to NW. Seamless AP - buildings are possibly ruinous. Partially obscured by trees.
	Google Earth 2009 - as seamless AP. Jaggers 1978, states there are 2 waterwheels, one of them an undershot wheel, but only scant remains left.
Visited? V	isit date:
Notes from field visit:	
Documentary evidence:	
Recommendation	
Further work?	
HER Category:	U

### PRN 34490 Name: Sluice, Gwredog-isaf

Project reference number: 0299

NGR:SH50615938

NPRN

Listed Building reference number:

Associated mill site:

Relevant placename on OS 2nd edition Sluice

Notes from OS 2nd edition map search:

Notes from early Sluice labelled on the OS 2nd edition map. maps and aerial photograph examination:

Visited? Visit date:

Notes from field visit:

Documentary evidence:

### Recommendation

Further work? HER Category:

### PRN 34491 Name: Sluice, N of Ty-gwyn Project reference number: 0300

U

NGR:SH52605937

NPRN

Listed Building reference number:

Associated mill site:

### Relevant placename on OS 2nd edition

Notes from OS 2nd edition map search:

Notes from early Sluice labelled on the OS 2nd edition map. maps and aerial photograph examination:

Sluice

Notes from field visit:

Documentary evidence:

### Recommendation Further work?

HER Category:

### PRN 34492 Name: Sluice, NE of Pant Afon

U

Project reference number: 0301

NGR: SH52255958

NPRN

Listed Building reference number:

Associated mill site:

Relevant placename on OS 2nd edition Sluice

Notes from OS 2nd edition map search:

Notes from early Sluice labelled on the OS 2nd edition map. maps and aerial photograph examination:

Visited? Visit date: Notes from field visit:

Documentary evidence:

Recommendation

Further work? HER Category: U

#### PRN 34493 Name: Sluice and Pond, Graig Lwyd Farm

**Project reference number:** 0302

NGR: SH53165993

NPRN

Listed Building reference number:

Associated mill site:

Relevant placename on OS 2nd edition Sluice

Notes from OS 2nd edition map search:

Notes from early Sluice and pond labelled on the OS 2nd edition map. Water runs past buildings at Graig Lwyd Farm. maps and aerial photograph examination:

Sluice

Visited? Visit date:

Notes from field visit:

Documentary evidence:

Recommendation

**Further work? HER Category:** 

#### **PRN 34494 Sluice and Pond NE of Frondeg** Name: 0303

**Project reference number:** 

NGR: SH53075946

NPRN

Listed Building reference number:

Associated mill site:

Relevant placename on OS 2nd edition

U

Notes from OS 2nd edition map search:

Notes from early Sluice and pond labelled on the OS 2nd edition map. maps and aerial photograph examination:

Notes from field visit:

Documentary evidence:

## Recommendation

Further work? HER Category:

### PRN 34495 Name: Water Wheel, Gilfach Ddu

U

**Project reference number:** 0304

NGR:SH58526022

NPRN 33,613

Listed Building reference number:

Associated mill site:

Relevant placename on OS 2nd edition

Notes from OSRC & SAM site. NOT LABELLED ON 2ND edition MAP.2nd edition mapsearch:

Notes from early maps and aerial photograph examination:

Visited? Visit date:

Notes from field visit:

Documentary evidence:

Recommendation

Further work?

PRN 34496 Project reference NGR: SH550600 NPRN 308,337 Listed Building re				
Associated mill sit	e:			
Relevant placenar	ne on OS 2nd edition			
Notes from OS 2nd edition map search:	RC site - NO MILL HERE ON 2ND edition MAP. See RC description on Coflein.			
Notes from early maps and aerial photograph examination:	RC descrip: Corn mill near Dinorwig, precise location unknown, two and a half storey stone built mill house, mill machinery intact in photos of 1963. 2003.05.09/RCAHMW/SLE			
Visited? V	'isit date:			
Notes from field visit:				
Documentary evidence:				
Recommendation				
Further work?				
HER Category:	U			

### PRN 34497 Name: Sluice, Tyndrwfwl

**Project reference number:** 0306

NGR:SH53526004

NPRN Listed Building reference number:

Associated mill site:

Relevant placename on OS 2nd edition Sluice

Notes from OS 2nd edition map search:

Notes from early Sluice labelled on the OS 2nd edition map. maps and aerial photograph examination:

Notes from field visit:

Documentary evidence:

Recommendation Further work? HER Category:

### PRN 34498 Name: Sluice, Glan-y-gors Project reference number: 0307

U

Project reference number: NGR: SH53106070

### NPRN

Listed Building reference number:

Associated mill site:

Relevant placename on OS 2nd edition Sluice

Notes from OS 2nd edition map search:

Notes from early Sluice labelled on the OS 2nd edition map. maps and aerial photograph examination:

Visited? Visit date: Notes from field visit: Documentary

evidence:

Recommendation

Further work?

### PRN 34499 Name: Seiont Mill (Corn)

Project reference number: 0309

NGR:SH48726138

NPRN 24,689

Listed Building reference number:

Associated mill site: 0310

### Relevant placename on OS 2nd edition Mill

Notes from OS 2nd edition map search:	Mill race, sluices and weir to N. Mill site 0310 is 170m to W.
Notes from early maps and aerial photograph examination:	Labelled 'Seiont Mill (Corn)'on 1st, 2nd and 3rd edition maps. Mill House is labelled on Mastermap. Some of the buildings present on early maps have been changed/replaced or are gone. Mill race is labelled on all 3 early maps and labelled as 'Mill Stream (dis)' on Mastermap. Seamless AP - Mill House appears to be roofed. Mill race is obscured by trees. Google Earth - as Seamless AP.
	RC - no description on Cofelin.
Visited? V	<b>isit date:</b> 20/01/2012
Notes from field visit:	Mill race itself thought to survive but not accessed (behind gates in private land). Mill site itself completely redeveloped. Minor or damaged site.
Documentary evidence:	Caernarfon Archives X/Vaynol/7417. 'Plans of Lands belonging to the Corporation of the Town of Caernarvon'. Not dated but probably mid 18th C. Shows mill and miller's house in simple form (doesn't
Recommendation	
Further work?	
HER Category:	D

### PRN 34500 Name: Mill races, sluice and weirs, Glan-morfa

Project reference number: 0310

NGR: SH48476141

NPRN

Listed Building reference number:

Associated mill site: 0309

Relevant placename on OS 2nd edition

Mill race; weir; sluice

Notes from OS Mill site 0309 is 170m to E. 2nd edition map search:

Notes from early maps and aerial photograph examination:	Prob associated with the Glan-morfa Slate Works, labelled here on all 3 early edition maps. Some of the slate works buildings as shown on the early edition maps are present on Mastermap. The mill race is not present on Mastermap. Some of the weirs are labelled on Mmap. Seamless AP - remaining building is roofed. Mill race isn't visible but the image isn't v clear. Google Earth 2009 - as Seamless AP. Google Earth Street View - mostly obcsured by trees.
Visited? V	/isit date:
Notes from field visit:	
Documentary evidence:	
Recommendation	
Further work?	
HER Category:	U
DDN 24501	Norman Dell's XX - How Freddom

### PRN 34501 Name: Peblig Woollen Factory

Project	reference	number:	0311

NGR: SH49146195

### NPRN

### Listed Building reference number:

Associated mill site:

### Relevant placename on OS 2nd edition Factory

Notes from OS 2nd edition maj search:	Mill races, sluices and weirs to SW and NE, aqueducts to SW. 'Tyddyn Pandy' 270m to W & 240M to NW.
Notes from earl maps and aeria photograph examination:	
	Seamless AP - the building currently present at mill building's location is roofed. Google Earth - as Seamless AP.
Visited?	Visit date:
Notes from field visit:	

Documentary evidence:

### Recommendation Further work?

### PRN 34502 Name: Sluice and Pond, Gorseddau

Project reference number: 0312

NGR: SH53436102

NPRN

Listed Building reference number:

Associated mill site:

Relevant placename on OS 2nd edition Sluice

Notes from OS 2nd edition map search:

Notes from early Sluice labelled on the OS 2nd edition map. Water possibly runs past building. maps and aerial photograph examination:

Visited? Visit date:

Notes from field visit:

Documentary evidence:

### Recommendation

Further work? HER Category:

### PRN 34503 Name: Woollen Factory Project reference number: 0313

U

**NGR:**SH57866111

NPRN

### Listed Building reference number:

Associated mill site:

### Relevant placename on OS 2nd edition Factory

Notes from OS<br/>2nd edition map<br/>search:Labelled 'Factory Cottages' on 2nd edition map and 'Woollen Factory' on 1st ed. Sluices to NE.Notes from early<br/>maps and aerial<br/>photograph<br/>examination:Labelled 'Woollen Factory' on 1st edition map. Buildingsare present but not labelled on 2nd edition and 3rd edition and<br/>on Mastermap. Buildings to NE are labelled 'Factory Cottages' on 2nd edition and 3rd edition and on Mastermap.<br/>Poss mill race/leat to NE on all maps.<br/>Seamless AP - buildings are obscured by trees.<br/>Google Earth - as Seamless AP. Street view doesn't cover this area.

Visited?

Visit date:

Notes from field visit:

Documentary evidence:

Recommendation

Further work? HER Category:

### PRN 34504 Name: Pont Felin uchaf

U

**Project reference number:** 0314

NGR: SH57846295

NPRN

Listed Building reference number:

Associated mill site:

Relevant placename on OS 2nd edition Felin

Notes from OS Bridge. Not sure where the associated Felin is. 2nd edition map search:

Notes from early<br/>maps and aerial<br/>photograph<br/>examination:Bridge present but not labelled on 1st edition map. Labelled 'Pont Felin-uchaf' on 2nd and 3rd eds and on<br/>Mastermap. Aqueduct by bridge on 1st and 2nd edition maps. Building at SH57806293 next to river on all maps

Visited? Visit date: Notes from field visit: Documentary

evidence:

Recommendation

Further work? HER Category: U

PRN 34505 Project reference	Name: Corn Mill number: 0315		
NGR:SH56106263	;		
NPRN			
Listed Building re	ference number:		
Associated mill sit	e:		
Relevant placenan	ne on OS 2nd edition Mill		
Notes from OS 2nd edition map search:	Mill race, aqueduct and sluices.		
Notes from early maps and aerial photograph examination:	Labelled 'Corn Mill' on 1st and 2nd edition map but the mill building isn't present or labelled on 3rd edition or Mastermap. Street is called 'Felin Terrace' on Mastermap. Mill race and aqueduct labelled on 1st and 2nd ed map. The water channels are still represented on 3rd edition and Mastermap. Seamless AP - mill building no longer extant. Image isn't clear enough to identify mill race. Google Earth 2009 and Street View - as Seamless AP.		
Visited? V	isit date:		
Notes from field visit:			
Documentary evidence:			
Recommendation			
Further work?			
HER Category:	С		

## PRN 34506Name:Sluice and pond, CilgwythwchProject reference number:0316

NGR: SH51816227

NPRN Listed Building reference number: Associated mill site: Relevant placename on OS 2nd edition Sluice Notes from OS Water runs past outbuilding 2nd edition map search: Notes from early Sluice and pond labelled on the OS 2nd edition map. maps and aerial photograph examination:

Documentary evidence: Recommendation Further work? HER Category:	U		
PRN 34507 Project reference 1 NGR:SH51206302			
NPRN			
Listed Building re	ference number:		
Associated mill sit	e:		
Relevant placenan	ne on OS 2nd edition Factory		
Notes from OS 2nd edition map search:			
Notes from early maps and aerial photograph examination:	Labelled 'Woollen Factory' on 1st, 2nd and 3rd edition maps and 'Ty Felin' and 'Y Gladys' on Mastermap. The larger building on the early maps is represented on Mastermap but the smaller buildings are not. Pond 80m to S on all maps may be a mill pond. Seamless AP - the building is roofed. Google Earth Street View - Limited visibility. Building appears to be domestic now.		
Visited? V	isit date:		
Notes from field visit:			
Documentary evidence:			
Recommendation			
Further work?			
HER Category:	U		

Notes from field visit:

PRN 34508	Name: Bod-rhal Flour Mill		
Project reference	<b>number:</b> 0319		
NGR: SH5000623	31		
NPRN 24,675			
Listed Building r	eference number:		
Associated mill s	ite:		
Relevant placena	me on OS 2nd edition Mill		
Notes from OS 2nd edition map search:	Mill race, sluices and weir.		
Notes from early maps and aerial photograph examination:	Labelled 'Bod-rhal Flour Mill' on 1st edition and 2nd edition and 'Old Mill' on 3rd ed. Mill race from weir to E labelled on all 3 maps and rep as water, labelled Centre of Stream, on Mastermap. Weir also labelled on Mastermap.		
	Mill buildings are no longer present on Mastermap, although a few walls may remain in places.		
	Seamless AP - modern housing estate. Mill race obscured by trees. Google Earth 2009 - as Seamless AP. Not covered by Google Street View. RC - no description on Coflein.		
Visited?	Visit date:		
Notes from field visit:			
Documentary evidence:			
Recommendation	1		
Further work?			
HER Category:	U		

### PRN 34509 Name: Pandy, N of Pont Rhythallt

**Project reference number:** 

### Pandy, N of Pont Rhythallt 0322

Pandy

NGR:SH54426381

**NPRN** 16,644

Listed Building reference number:

Associated mill site:

Relevant placename on OS 2nd edition

Notes from OS 2nd edition map search:

Notes from early maps and aerialLabelled 'Pandy' on 1st, 2nd and 3rd edition maps and 'Pandy Cottage' on Mastermap, implying it converted. Main building is present on Mastermap. A smaller outb to NW is not represented on M photograph			
examination:	Seamless AP - building appears to be roofed. Google Earth 2009 - Not v clear. As Seamless AP.		
	Google Earth Street View - visible in distance.		
	RC - no description in Cofelin, it sources text;graphic;photo;cartographic in Caernarvonshire Parish Files		
Visited?	/isit date:		
Notes from field visit:			
Documentary evidence:			
Recommendation			
Further work?			
HER Category:	U		

### PRN 34510 Name: Sluice and Pond, Celyn-mawr

Project reference number: 0323

NGR: SH56826374

NPRN

### Listed Building reference number:

Associated mill site:

### Relevant placename on OS 2nd edition Sluice

Notes from OS Another sluice is 65m to SE. 2nd edition map search:

Notes from early Sluice labelled on the OS 2nd edition map. maps and aerial photograph examination:

Visited? Visit date: Notes from

field visit:

Documentary evidence:

Recommendation Further work?

PRN	34511	Name:	Sluice, Dryll
-----	-------	-------	---------------

**Project reference number:** 0325

NGR: SH57106368

NPRN

Listed Building reference number:

Associated mill site:

Relevant placename on OS 2nd edition Sluice

Notes from OS 2nd edition map search:

Notes from early Sluice labelled on the OS 2nd edition map. maps and aerial photograph examination:

Visited? Visit date:

Notes from field visit:

Documentary evidence:

Recommendation

**Further work? HER Category:** 

#### PRN 34512 Name: PEN-Y-BENGLOG MILL 0326

U

**Project reference number:** 

NGR: SH64006000

NPRN 24,684

Listed Building reference number:

Associated mill site:

Relevant placename on OS 2nd edition

RC site - NO FEATURE ON 2ND edition MAP AT THIS NGR. See Coflein. Notes from OS 2nd edition map search: Notes from early RC site. NGR is bottom left of grid square therefore probably approximate. maps and aerial No mill present at this NGR on the early maps or Mastermap. photograph No description in Cofelin. examination:

Notes from field visit:

Documentary evidence:

Recommendation

Further work? HER Category: U

PRN 34513 Project reference i		<b>Sluice, Per</b> 0328	thi-isaf
NGR:SH56346401			
NPRN			
Listed Building re	ference nu	mber:	
Associated mill site	e:		
Relevant placenan	ne on OS 2	nd edition	Sluice
Notes from OS 2nd edition map search:			
Notes from early maps and aerial photograph examination:	Sluice labe	lled on the OS 2n	d edition map.
Visited? V	isit date:		
Notes from field visit:			
Documentary evidence:			
Recommendation			
Further work? HER Category:	U		

Project reference number: 0329
NGR: SH56656492
NPRN
Listed Building reference number:
Associated mill site:
Relevant placename on OS 2nd edition Sluice
Notes from OS 2nd edition map search:
Notes from early Sluice labelled on the OS 2nd edition map. Water runs past outbuilding. maps and aerial photograph examination:
Visited? Visit date:
Notes from field visit:
Documentary evidence:
Recommendation
Further work?
HER Category: U

## PRN 34515Name:Vaynol Mill (Corn)Project reference number:0331

NGR: SH53296429

### NPRN

Listed Building reference number:

Associated mill site:

Relevant placename on OS 2nd edition Mill

Notes from OS 2nd edition map search:

Notes from early

maps and aerial

photograph

examination:

Labelled 'Vaynol Mill (Corn)' on 1st, 2nd and 3rd edition maps. Mastermap shows some of the buildings have been reduced or replaced and lost. Water channel to W is present on all the maps, labelled 'Drain' on Mastermap. Weir to E labelled on all the maps.

	Seamless AP and Google Earth 2009 - Remaining/replaced buildings are roofed. Water channel is most obscured by trees.	
	Google Earth Street View shows millstone leaning against wall to the site. The buildings are obscured by hedges/walls.	
Visited?	Visit date:	
Notes from field visit:		
Documentary evidence:		
Recommendation	n	
Further work?		
HER Category:	U	

# PRN 34516Name:Sluice and Weir, GlanrafonProject reference number:0332

Project reference number
NGR: SH52356418

### NPRN

Listed Building reference number:					
Associated mill site:					
Relevant placename on OS 2nd edition Sluice; Weir					
Notes from OS Buildings at river bank - could be mill related?? 2nd edition map search:					
Notes from early Sluice and weir labelled on the OS 2nd edition map. maps and aerial photograph examination:					
Visited? Visit date:					
Notes from field visit:					
Documentary evidence:					
Recommendation					
Further work?					
HER Category:	U				

PRN 34517 Name: Erw'r-odyn
Project reference number: 0333
NGR: SH53276511
NPRN
Listed Building reference number:
Associated mill site:
Relevant placename on OS 2nd edition Odyn
Notes from OS 2nd edition map search:
Notes from early Labelled 'Erw'r-odyn' on 1st, 2nd and 3rd edition maps. maps and aerial photograph examination:
Visited? Visit date:
Notes from field visit:
Documentary evidence:
Recommendation
Further work?
HER Category: U
PRN 34518 Name: Sluice SF of Cors

#### Sluice, SE of Gors PRN 34518 Name: 0334

**Project reference number:** 

NGR: SH56006496

NPRN

Listed Building reference number:

Associated mill site:

Relevant placename on OS 2nd edition

Notes from OS 2nd edition map search:

Notes from early Sluice labelled on the OS 2nd edition map. Water runs past outbuildings. maps and aerial photograph examination:

Sluice

Notes from field visit:

Documentary evidence:

Recommendation

Further work? HER Category:

U

PRN 34519 Project reference r		,	-hob
NGR:SH55756543			
NPRN			
Listed Building ref	ference nu	mber:	
Associated mill site	2:		
Relevant placenam	ne on OS 2	nd edition	Sluice
Notes from OS 2nd edition map search:			
Notes from early maps and aerial photograph examination:	Sluice labe	lled on the OS 2n	d edition map.
Visited? Vi	isit date:		
Notes from field visit:			
Documentary evidence:			
Recommendation			
Further work? HER Category:	U		

Project reference number: 0336
NGR: SH56486537
NPRN
Listed Building reference number:
Associated mill site:
Relevant placename on OS 2nd edition Sluice
Notes from OS 2nd edition map search:
Notes from early Sluice and pond labelled on the OS 2nd edition map. Water possibly runs towards buildings - 3rd edition map. maps and aerial photograph examination:
Visited? Visit date:
Notes from field visit:
Documentary evidence:
Recommendation
Further work?
HER Category: U
PRN 34521 Name: Pond and Sluice, Tros-y-waen-bach
Project reference number: 0337
NGR: SH57176589
NPRN
Listed Building reference number:
Associated mill site:
Relevant placename on OS 2nd edition Sluice
Notes from OS 2nd edition map search:

Notes from early Sluice and pond labelled on the OS 2nd edition map. maps and aerial photograph examination:

Visited? Visit date:

Notes from field visit:

Documentary evidence:

Recommendation Further work? HER Category:

### PRN 34522 Name: Sluice, Tyddyn-du

0338

U

Project reference number:

NGR:SH63616580

NPRN

Listed Building reference number:

Associated mill site:

Relevant placename on OS 2nd edition Sluice

Notes from OS 2nd edition map search:

Notes from early Sluice labelled on the OS 2nd edition map. maps and aerial photograph examination:

#### Visited? Visit date:

Notes from field visit:

Documentary evidence:

#### Recommendation Further work?

HER Category:

PRN	34523	Name:	Old Dam	(Remains	of), Af	on Llafar
		1 (001110)	Old Dam	(10011101115)	01), 111	

0339

Project reference number: NGR:SH65076535

**NGR.** 51105070.

NPRN

Listed Building reference number:

Associated mill site:

Relevant placename on OS 2nd edition Dam

U

Notes from OS 2nd edition map search:	Not nec. associated with a mill.
Notes from early maps and aerial photograph examination:	Old Dam labelled on the OS 2nd edition map.
Visited? Vi	isit date:
Notes from field visit:	
Documentary evidence:	
Recommendation	
Further work?	
HER Category:	U

#### PRN 34524 Name: Mill race, Bethesda 0340

**Project reference number:** 

NGR: SH62196673

NPRN

## Listed Building reference number:

Associated mill site:

#### Relevant placename on OS 2nd edition

Relevant placenar	me on OS 2nd edition Mill race
Notes from OS 2nd edition map search:	Another mill race 75m to SE. Mill Street just to NE.
Notes from early maps and aerial photograph examination:	Aqueduct labelled on 1st edition, mill races on 2nd edition and 3rd edition maps. Weirs and sluices present on all 3 earlt maps. Mill races, aqueduct weirs and sluices are not present on Mastermap. 2nd and 3rd edition maps label 'Mill Street' at SH62536671. 3rd edition map labels 'Dressing Mill (Slate)' at SH62146674, probably referring to building at SH62186674 which doesn't appear to be present on Mastermap. Seamless AP and Google Earth - not clear if building is extant. Trees obscure mill races. Google Earth Street View - doesn't cover this area.
Visited?	/isit date:
Notes from field visit:	
Documentary evidence:	
Recommendation	
Further work?	
HER Category:	U

PRN 34525 Project reference	Name: Felin-uchaf e number: 0342
NGR: SH567066	80
NPRN	
Listed Building	reference number:
Associated mill s	ite:
Relevant placena	ame on OS 2nd edition Felin
Notes from OS 2nd edition map search:	
Notes from early maps and aerial photograph	Labelled 'Felin-uchaf' on 1st, 2nd and 3rd edition maps and on Mastermap. Pond present on all the early maps and labelled on Mastermap. Most of the buildings on the early maps are rep on Mmap.
examination:	Seamless AP - the buildings are roofed.
	Google Earth Street View - Possibly some mill-related machinery is visible over the river behind the house. Buildings nearest the road appear to be domestic. Those furthest from the road aren't visible.
Visited?	Visit date:
Notes from field visit:	
Documentary evidence:	
Recommendation Further work?	n
HER Category:	U
PRN 34526 Project reference	
NGR: SH560266	19
NPRN	
-	reference number:
Associated mill s	
_	ame on OS 2nd edition Sluice
Notes from OS 2nd edition map search:	
Notes from early maps and aerial photograph examination:	Present on 2nd and 3rd edition maps. Water runs past/through building at Ynys-Llecharian. Pond and drain labelled on Mastermap.
Visited?	Visit date:

Notes from field visit:

Documentary evidence:

Recommendation

Further work? HER Category:

U

PRN 34527 Name: Melin Coetmor Project reference number: 0346
NGR: SH61066776
NPRN 24,676
Listed Building reference number:
Associated mill site:
Relevant placename on OS 2nd edition Melin
Notes from OS 2nd edition map search:
Notes from early maps and aerial photograph examination:Labelled 'Felin y Coetmor' on 1st edition, 'Melin Coetmor' on 2nd edition, 3rd edition maps and Mastermap. Main building is represented on Mastermap, a slight extension shown on 2nd and 3rd eds is missing. A smaller building just to E on 2nd and 3rd eds is also missing from Mmap. Seamless AP - building appears to be roofed. Google Earth 2009 - as Seamless AP. Google Earth Street View - building is in good condition. Possible millstone in front boundary wall. Not visible from river side. Possibly now domestic? 
Visited? Visit date:
Notes from field visit:
Documentary evidence:
Recommendation
Further work?
HER Category: U

PRN 34528	Name: Pandy, Tregarth
Project reference	number: 0347
NGR: SH60866889	
NPRN	
Listed Building re	ference number:
Associated mill sit	e:
Relevant placenan	ne on OS 2nd edition Pandy
Notes from OS 2nd edition map search:	
Notes from early maps and aerial photograph examination:	Labelled 'Pandy' on 1st, 2nd and 3rd edition maps and on Mastermap. Buildings present on the early maps are mostly rep on Mastermap. Water supply not obvious. Seamless AP - buildings appear to be roofed. Google Earth 20090 - as Seamless AP Google Earth Street View - Pandy not visible from road - obscured by trees.
Visited? V	isit date:
Notes from field visit:	
Documentary evidence:	
Recommendation	
Further work?	
HER Category:	U

## PRN 34529 Name: Felin-hen

Project reference number: 0348
NGR: SH59076799
NPRN
Listed Building reference number:
Associated mill site: 345
Relevant placename on OS 2nd edition Felin
Notes from OS 2nd edition map search:
Notes from early maps and aerial photographLabelled 'Felin-hen' on 1st and 2nd edition maps and Mastermap and 'Felin -hen' as well as 'Felin-hen (Con on 3rd edition map. Most of the builds present on the early maps are represented on Mastermap.Mill pond probably present on 1st and 2nd edition maps but labelled on 3rd ed.examination:Shares watersource with mill site 345 to SE. Some of this water channel is represented on Mastermap. Seamless AP - not v clear and some builds obscured by trees. Google Earth - as Seamless AP Google Earth Street View - obscured by trees.

Visited?Visit date:Notes from<br/>field visit:Documentary<br/>evidence:RecommendationFurther work?HER Category:U

#### PRN 34530 Name: Coed Howel Mill (Corn) Project reference number: 0349

NGR:SH58716923

#### NPRN

Listed Building reference number:

Associated mill site: 0449

Relevant placename on OS 2nd edition Mill

Notes from OS Mill race and mill pond to S. 2nd edition map search:

Notes from early Labelled 'Coed Howel Mill (Corn)' on 1st edition and 2nd edition maps, 'Coed Howel Mill (Disused)' on 3rd edition map maps and aerial and "Coed-Howel Mill (Dis)' on Mastermap. photograph Some mill builds shown on early maps are present on Mastermap but many builds associated with the mill examination: are not. Mill Pond labelled on 1st and 2nd edition maps to S at SH58676865, not present on 3rd edition maps. (Mill Pond pron associated with site 449). Mill race to S of 0349. Small section of mill race is present on Mastermap and labelled as a drain. Visited? Visit date: Notes from field visit: Documentary evidence:

Recommendation Further work?

HER Category: U

Name:Corn-drying kiln and other featuresnumber:0352
3
ference number:
e:
ne on OS 2nd edition
RC site - NOT PRESENT ON 2ND edition MAP. See Coflein.
RC description - 'Site of Iron Age hut circle, excavated during Coedydd Aber project by John Roberts and Bob Johnston. Found on excavation to have been built around a pre-existing Bronze Age standing stone, and then later re-used (possibly in the medieval period) as the site of a corn-drying kiln.'
isit date:
В

## PRN 34532 Name: Sluice, Maes-y-groes

Project reference number: 0353

NGR:SH60907020

NPRN Listed Building reference number: Associated mill site: Relevant placename on OS 2nd edition Sluice Notes from OS 2nd edition map search: Notes from early shuice labelled on the OS 2nd edition map. Water runs past buildings. maps and aerial photograph examination:

Visited? Visit date:

Notes from field visit:
Documentary evidence:
Recommendation
Further work?
HER Category:

U

PRN 34533	Name: Threshing Barn & Engine House, Home Farm
Project reference	number: 0356
NGR: SH59467136	
NPRN	
Listed Building re	ference number: 23,450
Associated mill sit	e:
Relevant placenan	ne on OS 2nd edition
Notes from OS 2nd edition map search:	LB site. Building present but not labelled on 2nd edition map.
Notes from early maps and aerial photograph examination:	Another threshing barn at LB 23449? LB 23451 is an engine house.
Visited? V	isit date:
Notes from field visit:	
Documentary evidence:	
Recommendation	

Further work? HER Category:

А

PRN 34534 Project reference	Name:City Steam Mills (Corn)number:0358
NGR: SH58357241	
NPRN 305,483	
Listed Building re	ference number:
Associated mill site	e:
Relevant placenan	ne on OS 2nd edition Mill
Notes from OS 2nd edition map search:	
Notes from early maps and aerial photograph	Labelled 'City Steam Mills (Corn)' on 1st edition and 2nd edition maps (no 1:2500 3rd ed). Sluice on Afon Adda 95m to NW. Mill and sluice not present on Mastermap.
examination:	RC - no description in Coflein.
Visited? V Notes from field visit:	isit date:
Documentary evidence:	
Recommendation	
Further work?	
HER Category:	D

### PRN 34535 Name: Wern-y-pandy Project reference number: 0359

NGR: SH67147169

NPRN 406,416

Listed Building reference number:

Associated mill site:

Relevant placename on OS 2nd edition Pandy

Notes from OS 2nd edition map search:

Notes from early<br/>maps and aerial<br/>photographLabelled 'Wern-pandy' on 1st edition map and 'Wern-y-pandy' and 2nd edition and 3rd eds and 'Wern-y-pandy'<br/>and 'Kennels' on Mastermap. The shape of the mill building differs on Mastermap from its shape on the<br/>early maps. Leat not present on Mastermap.examination:

Seamless AP - trees obscure patches but main build appears to be roofed. Site of short leat obscured by trees. Google Earth 2009 - as Seamless AP. Street View - obscured by trees.

RC description - useful but doesn't define clearly what features remain. Uses past tense for waterwheel.

Visited?	Visit date:		
Notes from field visit:			
Documentary evidence:			
Recommendation	1		
Further work?			
HER Category:	U		
PRN 34536 Project reference	Name: Woollen Factory e number: 0360		
NGR: SH5682525	55		
NPRN			
Listed Building	reference number:		
Associated mill s	ite:		
Relevant placena	me on OS 2nd edition Factory		
Notes from OS 2nd edition map search:	Aqueduct		
Notes from early maps and aerial photograph examination:Labelled 'Woollen Factory' on 1st, 2nd and 3rd edition maps and 'Tan y Llyn' on Master present on Mastermap. Aqueduct labelled on all 3 early edition maps. Aqueduct is not labelled on Mastermap b Feature' (metadata label) which could represent it.			
	Seamless AP - building is roofed. Trees obscure location of aqueduct. Google Earth - as Seamless AP. Street View - not visible.		
Visited?	Visit date:		
Notes from field visit:			
Documentary evidence:			
Recommendation	1		
Further work?			
HER Category:	U		

#### PRN 34537 Name: Bryn-y-felin

Project reference number: 0361

NGR:SH58914719

#### NPRN

Listed Building reference number:

Associated mill site: 363

Relevant placename on OS 2nd edition Felin

Notes from OS Not sure where mill is 2nd edition map search:

Notes from early Referring to mill site 363 270m to SE? maps and aerial photograph examination:

#### Visited? Visit date:

Notes from field visit:

Documentary evidence:

#### Recommendation

Further work?

HER Category: U

#### PRN 34538 Name: Bryn-y-felin Copper Mine (Disused)

Project reference number: 0363

NGR: SH59144703

NPRN 24,680

Listed Building reference number:

Associated mill site: 361

#### Relevant placename on OS 2nd edition

 Notes from OS
 Mine

 2nd edition map search:
 Mine

 Notes from early maps and aerial photograph examination:
 Not labelled as a mill but part of the copper mine on all the maps.

 Seamless AP - obscured by trees.
 Seamless AP - obscured by trees.

 RC description - no trace of the building now remains. 'The leat, some 250 metres long, can still be traced'.

Felin

Visited?

Visit date:

Documentary evidence:
Recommendation
Further work?
HER Category: D
PRN 34539 Name: Coed yr Odyn
Project reference number: 0364
NGR:SH62905018
NPRN
Listed Building reference number:
Associated mill site:
Relevant placename on OS 2nd edition Odyn
Notes from OS 2nd edition map search:
Notes from early Woodland labelled 'Coed yr Odyn' on 1st, 2nd and 3rd edition maps and on Mastermap. maps and aerial photograph examination:
Visited? Visit date:
Notes from field visit:
Documentary evidence:
Recommendation
Further work?
HER Category: U

Notes from field visit:

#### PRN 34540 Name: Saw Mill, Plas Gwynant **Project reference number:** 0365 NGR: SH63185032 NPRN 412,226 Listed Building reference number: Associated mill site: Relevant placename on OS 2nd edition Notes from OS RC site - present but not labelled on 2nd edition map. 2nd edition map search: Notes from early Building present but not labelled on 1st, 2nd and 3rd edition maps. Labelled 'Mill (dis)' on Mastermap. Water maps and aerial still runs past the building on Mastermap. photograph examination: Seamless AP and Google Earth 2009 and Street View - obscured by trees. RC description - states iron wheel in a wheel pit in situ, a saw bench or table and circular saw protected by a timber shed were present in the 1970s but doesn't say what there now. Visited? Visit date: Notes from field visit: Documentary evidence: Recommendation **Further work? HER Category:** U

# PRN 34541Name:HAFOD GAREGOG MILLProject reference number:0366

**Project reference number:** NGR: SH60404439

110K.51100+0++5

**NPRN** 24,672

#### Listed Building reference number:

Associated mill site:

#### Relevant placename on OS 2nd edition

Notes from OS 2nd edition map search:	RC site. NOT LABELLED ON 2ND edition MAP.
Notes from early maps and aerial photograph Examination:	Building present but not labelled as a mill on all 3 early edition maps (I'm assuming it's the building at at SH60414441). No building present here on Mastermap. Possible leat to NE on all 3 early maps, rep as a drain on Mastermap.
	Seamless AP and Google Earth 2009 - building and leat obscured by trees. Street View - not visible from road through trees. RC descrip: '?17th century. No dateable remains.' Nearby LB and PRN descriptions (eg LB 20958 and PRN 4738) mention the mill, and that it's 17th C, but don't describe it.

Visited? Visit date: Notes from field visit: Documentary evidence: Recommendation Further work? HER Category: D

## PRN 34542 Name: SITE OF WATER WHEEL, CEFN-COCH-UCHAF, CW

Project reference	number: 0367
NGR: SH54604309	
NPRN 411,631	
Listed Building re	ference number:
Associated mill site	e:
Relevant placenan	ne on OS 2nd edition
Notes from OS 2nd edition map search:	RC site - NOT LABELLED ON 2ND edition MAP.
Notes from early maps and aerial photograph examination:	Waterwheel not labelled on early maps or Mastermap. Leat is present on early maps and rep as water on Mastermap. Pond on early maps and Mastermap at SH54824298 is possibly associated with the waterwheel. Seamless AP and Google Earth 09 - leat possibly visible. Street View - building at leat visible. RC descrip: waterwheel pit still exists at the rear of the farmhouse; the wheel's sawn-off 1 1/2-inch (38mm) round iron shaft can be seen in the wall; provided power for a dairy; a small rubblestone building at the NW end of the wheelpit, with a block opening may once have accommodated a belt drive powering
Visited? V	isit date:
Notes from field visit:	
Documentary evidence:	
Recommendation Further work? HER Category:	С

	Name: Factory-Glaslyn		
Project reference r	umber: 0368		
NGR: SH58934292			
NPRN 412,216			
Listed Building ref	erence number:		
Associated mill site	:		
Relevant placenam	e on OS 2nd edition Factory		
Notes from OS 2nd edition map search:			
Notes from early maps and aerial photograph examination:	Labelled 'Factory-Glaslyn' on 1st edition, 2nd edition and 3rd edition maps and on Mastermap. Main build is rep on Mastermap but 2 v small buildings on early maps are not. Seamless AP - build is possibly roofed. Surrounded by trees. Google Earth Street View - now appears to be domestic? Waterwheel side partially obscured by vegetation.		
Visited? Vi	sit date:		
Notes from field visit:			
Documentary evidence:			
Recommendation			
Further work?			
HER Category:	C		

## PRN 34544 Name: RHIW FARM WATERWHEEL, ROWEN

Project	reference	number:	0369

NGR: SH74687210

NPRN 24,686

Listed Building reference number:

Associated mill site:

## Relevant placename on OS 2nd edition

Notes from OS 2nd edition map search:	RC site - NOT LABELLED ON 2ND edition MAP	
Notes from early maps and aerial photograph	Waterwheel is not labelled but buildings are present on 1st, 2nd and 3rd edition maps and Mastermap (where the complex is labelled as a youth hostel). Water still runs past the buildings on Mastermap.	
examination:	Google Earth Street View - I couldn't see the waterwheel.	
	RC descrip: 'Remains of small farm waterwheel.' Coflein had an on-line image but I couldn't open it (it appeared on-screen as an X).	

Visited? Visit date: Notes from field visit: Documentary evidence: Recommendation Further work? HER Category: U

## PRN 34545 Name: Llanerch-y-felin

0370

Project reference number:

NGR: SH75907207

#### NPRN

Listed Building reference number: 3175

Associated mill site: 0371? 0372

#### Relevant placename on OS 2nd edition

Notes from OS<br/>and edition map<br/>search:Doesn't appear to be water supply and LB describes it as a house. Possibly related to Factory 170m to SW or<br/>Bulkeley Mill to SE.Notes from early<br/>maps and aerial<br/>photograph<br/>examination:Labelled 'Llanerch-y-felin' on 1st edition, 2nd edition and 3rd edition maps and 'Old Llanerch-y-felin' on Mastermap.Visited?Visit date:Notes from<br/>field visit:Joesn't appear to be water supply and LB describes it as a house. Possibly related to Factory 170m to SW or<br/>Bulkeley Mill to SE.DocumentaryDocumentary

Felin

evidence:

### Recommendation

Further work?

HER Category: U

PRN 34546	Name: Factory (Flannel)		
Project reference	• • •		
NGR:SH75777194			
NPRN			
Listed Building re	ference number:		
Associated mill sit	<b>e:</b> 0370?		
Relevant placenan	ne on OS 2nd edition Factory		
Notes from OS 2nd edition map search:			
Notes from early maps and aerial photograph examination:	Labelled 'Factory (Flannel)' on 1st edition and 2nd edition maps. Building is present but not labelled on 3rd edition map. Labelled 'Ty Pandy' on Mastermap. Building on early maps doesn't exactly match that on Mastermap - some losses and additions? Possible leat and pond to the SW on all the maps.		
examination.	Seamless AP and Google Earth- building is roofed. Trees obscure leat. Google Earth Street View - doesn't cover this area.		
Visited? V	isit date:		
Notes from field visit:			
Documentary evidence:			
Recommendation			
Further work?			
HER Category:	U		
PRN 34547 Project reference P NGR: SH76107164			
NPRN 24,659			
Listed Building re	ference number:		
Associated mill sit			
Relevant placenan	ne on OS 2nd edition Mill		
Notes from OS 2nd edition map search:	Mill race, mill pond, sluice.		
Notes from early maps and aerial photograph examination:			

trees but water/leat to N is easily visible running through field. RC description : '18th century. Outhouse has timber dated 1689. Mill site since 1450.' Doesn't provide info re current condition.

Visited?	isit date: 02/02/2012			
Notes from field visit:	Converted mill building. Substantial structure. No access to it. Faces SW. Now 'high status' house with grounds. 2 storey mill, not converted sensitively. Has many solar panels on roof. Outbuilding to SW, which is probably where the early date is located.			
	Leat - visible as surviving feature. Still in water (running). Sides slightly revetted with rounded stones. V well preserved. Path of the leat is bendy. Evidence of how the leat leaves the river (nr chapel) is v good. Poss hints of location of sluice here. Mill pond shown in NE of fiels on 2nd edition map. Leat is diverted to river (probably recently) to prevent it running past Nant y Glyn, but original channel survives.			
	2 - Mill buildings in use but retain their relict power systems.			
Documentary evidence:	Bangor University Archives: Baron Hill MSS Vol 3, 4378; 4418-4419; 4976; 4961; 7430; 4727; 4752; 4969 Recorded as Molyn Bulkeley in 1696, worth £14 rent. Millstones bought for mill 1720-1721. (4752) (4418-4419) Sold by R.W.B Bulkeley to John Lloyd of Bulkeley Mill for £450 on 13 November 1855			
Recommendation	n Scheduling?			
Further work?	Some documentary work carried			
HER Category:	А			

## PRN 34548 Name: PONTWGAN MILL, NEAR TYN-Y-GROES

Project reference number: 0373

### NGR: SH76647183

NPRN 24,685

#### Listed Building reference number:

**Associated mill site:** =374?

#### Relevant placename on OS 2nd edition

· · · · · · · · · · · · · · · · · · ·		
Notes from OSRC site. NO EVIDENCE FOR MILL ON 2ND edition MAP AT THIS NGR.2nd edition mapNPRN COULD BE REFERRING TO MILL SITE 374.search:State of the search sear		
Notes from early maps and aerial photograph examination:		
Visited?	Visit date:	
Notes from field visit:		
Documentary evidence:		
Recommendatio	n	
Further work?		

HER Category: U

PRN	34549	Name:	Corn Mill,	Pontwgan

Project reference number: 0374

NGR: SH76657082

#### NPRN

Listed Building reference number:

Associated mill site: =373?

Relevant placename on OS 2nd edition Mill

Notes from OS 2nd edition map search:

Notes from early maps and aerial photograph examination:	
Visited?	Visit date: 02/02/2012
Notes from field visit:	<ul> <li>18th to 19th C. Within deep ravine.</li> <li>3 storey mill built of large uncoursed rubble rocks. Hipped roof at wheel end. Sensitively converted to a house. White painted sash windows, probably not original. Skylights in roof.</li> <li>In a steep gourge over the Afon Roe, adjacent to the river. Leat and tail race seem to be small and almost parallel and very close to the river.</li> <li>Mill stone in floor (in steps to mill building). Remnants of mill machinery in the garden.</li> <li>Timber decking covers where the leat would be.</li> <li>No access inside - survey from road.</li> <li>4 - Mill buildings survive but evidence for their power systems lost of buried. B - Regional importance.</li> <li>Poss cairn across the river (not mill related).</li> </ul>

Documentary evidence:

## Recommendation Further work? HER Category:

PRN	34550	Name:	Felin Tal-y-bont (Corn)
Projec	t reference	number:	0375

В

Project reference number: NGR: SH76616882

NPRN Listed Building reference number: Associated mill site:

Relevant placename on OS 2nd edition Felin

Notes from OS 2nd edition map search:	
Notes from early maps and aerial photograph examination:	Labelled 'Felin Tal-y-bont (Corn)' on 1st, 2nd and 3rd edition maps and Yr Hen Felin on Mastermap. Leat present on 1st, 2nd and 3rd edition maps, labelled 'Mill Stream' on 3rd ed. Not rep on Mastermap. Seamless AP - building is roofed. Line of the leat is obscured by trees. Google Earth Street View - building is converted to house. No mill features obvious but water-side is not
Visited?	Visit date:
Notes from field visit:	
Documentary evidence:	
Recommendation	
Further work?	
HER Category:	U
PRN 34551 Project reference	Name: Tyddyn-y-felin number: 0376
NGR: SH7687681	

#### NPRN

Listed Building reference number:

Associated mill site:

Relevant placename on OS 2nd edition Felin

 Notes from OS<br/>2nd edition map<br/>search:
 Not sure where the actual mill is.

 Notes from early<br/>maps and aerial<br/>photograph<br/>examination:
 Labelled Tyddyn-felin on 1st edition map and Tyddyn-y-felin on 2nd, 3rd edition and Mastermap. Most buildings<br/>on early maps still present on Mastermap.

 Visited?
 Visit date:

 Notes from<br/>field visit:
 Visit date:

Documentary evidence:

Recommendation Further work?

HER Category: U

#### PRN 34552 Name: CEFN-Y-COED UCHAF: PELTON WHEEL

Project reference number: 0377

NGR:SH80006800

NPRN 24,660

Listed Building reference number:

Associated mill site:

Relevant placename on OS 2nd edition

Notes from OS 2nd edition map search:	RC site - APPROX NGR!!
Notes from early maps and aerial photograph	No sign of waterwheel on any maps at this NGR. Probably approx NGR.
examination:	Coflein - no description.

Visited? Visit date:

Notes from field visit:

Documentary evidence:

Recommendation

Further work? HER Category: U

# PRN 34553Name:Mill Race, N of Pen'-rallt IncoProject reference number:0380

NGR: SH77016591

NPRN

Listed Building reference number:

Associated mill site:

Relevant placename on OS 2nd edition Mill race

Notes from OS<br/>2nd edition map<br/>search:Mill building missing? Footpath at end of race to E circles something. Needs another look.Notes from early<br/>maps and aerial<br/>photograph<br/>examination:Mill race labelled on 2nd edition map but not present on 1st or 3rd edition map. Drain roughly follows line of mill<br/>race on Mastermap. No building at the end of the mill race on any of the maps but a path circles 'nothing'<br/>here on all 3 early maps.examination:Seamless AP and Google Earth 09 - all obscured by woodland.<br/>Google Earth Street View - doesn't cover this area.

Visited? Visit date: Notes from field visit: Documentary evidence: Recommendation Further work? HER Category: C

# PRN 34554Name:Pond and Sluice, Caer-fabanProject reference number:0381

NGR: SH81706465

#### NPRN

Listed Building reference number:

Associated mill site:

Relevant placename on OS 2nd edition Sluice

Notes from OS Water runs past outbuilding at Caer-Faban 2nd edition map search:

Notes from early Sluice and pond labelled on the OS 2nd edition map. maps and aerial photograph examination:

Visited? Visit date: Notes from field visit:

Documentary evidence:

Recommendation

Further work?

HER Category:

U

PRN 34555 Project reference r	Name: number:	Vale of Conway Mill (Flannel) 0382
NGR: SH77976304	Ļ	
NPRN 40,830		
Listed Building re	ference nur	nber:
Associated mill site	<b>e:</b> 0383;	0384
Relevant placenan	ne on OS 2r	nd edition Mill
Notes from OS 2nd edition map search:		
Notes from early maps and aerial photograph examination:	3rd edition of Also mill si Some of the Seamless A RC descript replaced by Boving Pelt	l on 1st edition map (although build is present), labelled 'Melin-Maenan (Corn)'on 2nd edition map and map and 'Trefriw Woollen Mills' (and'Mills at relevant buildings) on Mastermap. ites 383 and 384 just to E could be part of the complex. easternmost builds (sites 383 and 384) are not rep on Mmap. P and Google Earth 09 - remaining buildings appear roofed. Not covered by Street View. ion for mill site 382: originally an eighteenth century pandy; In 1900 the water wheels were a hydro-electric scheme. The mill is currently powered by electricity generated by two on tangential wheels which drive alternators; it is open to the public. ch Cam CXXX 1981 p 75 as a pre 1547 mill
Visited? V	isit date: 09	
Notes from field visit:	18th Centur visit form): A - 3 storey large quoins 'Vale of Cor complex of modified.Co B - Long ex mill and B - C - extensio D - 19th C v Possibility of to W.	y, in village, in steep slope along river. Has a number of sections/extensions (also see sketch on mill, immediately upstream of 383. Hipped roof. Building of uncoursed local rubble but with and massive stone lintels. Original windows including sash window ground floor on E side. wayMills' painted sign survives on E side. 9 windows (3 on each floor) on N side. Substantial mill buildings (B to E) survive behing (to W) of A. They are later than A and significantly onverted to hydro-electric power. tension to mill, probably 19th C. Cart entrance at 1st floor in E end. Doors in corner between main one door into A the other into B. At 2nd floor level is a corrugated iron connection. n not shown on 2nd edition map. warehouse extension. E - outbuilding. of surviving machinery is quite high. Also possibility of further outbuildings in inaccessible area ill site with evidence for water power system. A - National importance.
Documentary evidence:		
Recommendation Further work? HER Category:	Listable?	

PRN 34556	Name:	Melin (?)Flawd
Project reference	number:	0383
NGR:SH78076308	8	
NPRN		
Listed Building re	eference nu	mber:
Associated mill sit	e: 0382	; 0384

Relevant placenan	ne on OS 2nd edition	Melin
Notes from OS 2nd edition map search:	Name hard to make out on 2nd e	dition map.
Notes from early maps and aerial photograph examination:	SEE 382 notes	
Visited? V	isit date: 09/02/2012	
Notes from field visit:	20th C building along street from	t on site of Melin Flawd.
Documentary evidence:		
Recommendation		
Further work?		
HER Category:	D	

#### PRN 34557 Name: Melin Lifio

Project reference number: 0384

NGR: SH78056304

NPRN

Listed Building reference number:

Associated mill site: 0382; 0383

Relevant placename on OS 2nd edition Melin

Notes from OS 2nd edition map search:	Name hard to make out on 2nd edition map. Not sure which building so put point over name.
Notes from early maps and aerial photograph examination:	
Visited?	Visit date: 09/02/2012
Notes from field visit:	<ul> <li>18th to early 19th C. Current technology 20th C. In village in steep slope aling river. The mill is still in use as a hydropower complex.</li> <li>The building is built parallel to the river rather than parallel to the street plan. The building is gable-ended.</li> <li>NE gable: 1 wooden lintel window, possibly 18th C. The building is of uncoarsed local shale. The roofline sags, perhaps suggesting early timbers. The wheel was almost certainly on the NW side. There is also a large opening in this side. The roof is slated but probably not original. A 20th C passage connects this building to the adjacent 20th C. building. The leat would have been where the hydro power pipes are situated now. On the SE side there is a large number of windows, possibly original. Original machinery is unlikely to remain.</li> <li>Tyddyn Rodyn house is situated to the S of Melin Lifio, implying a kiln present in the vicinity at some point.</li> </ul>

Documentary evidence:

Recommendation Further work? HER Category:

### PRN 34558 Name: Chaff mill and carthouse at Gwmannog

Project reference number: 0385

NGR:SH77196315

NPRN

#### Listed Building reference number: 16934

В

Associated mill site:

#### Relevant placename on OS 2nd edition

Notes from OS 2nd edition map search:	LB site - NOT LABELLED ON 2ND edition MAP. Waterwheel labelled on Mastermap.
Notes from early maps and aerial photograph examination:	Buildings present here on 1st, 2nd and 3rd edition maps but not labelled as a mill (labelled as part of Gwmannog house and outbuildings). Mastermap - water still runs past the waterwheel side of the building.
examination.	Seamless AP - building is roofed. Google Earth Street View - waterwheel is visible. Building's roof in bad condition.
Visited? Notes from field visit:	Visit date:
Documentary evidence:	

### Recommendation Further work?

HER Category: A

PRN 34559Name:Felin Isaf (Corn)Project reference number:0386NGR: SH80166207NPRN 24,864Listed Building reference number:Associated mill site:0419

Relevant placenan	ne on OS 2nd edition Felin
Notes from OS 2nd edition map search:	
Notes from early maps and aerial photograph examination:	Labelled 'Felin Isaf (Corn)' on 1st and 2nd edition maps (1:2500 3rd edition Caern map doesn't cover this area) and 'Felin Isa' on Mmap. Small walled garden associated with the mill is present on the 1st edition map? Building present on Mmap. Early edition maps shows possible leat to N, along similar line to present day footpath. Seamless AP - building is roofed. Google Earth Street View doesn't cover this area.
	Coflein - no description. Refers to a photo (not available online).
Visited? V	7 <b>isit date:</b> 17/02/12
Notes from field visit:	The mill is very overgrown. The river flows along the W boundary. Stone built. Datestone of 1765 was not visible. Eastern side; Overgrown. Roof barely visible. Openings appear to be blocked up with bricks. Southern side; Difficult to see through vegetation. Extension on W of mill appears to have corrugated iron blocking what is probably a large doorway on the S side. S side of main building is not visible through the trees. The yard to the S of the mill is overgrown and full of rubbish and chicken coops. Western side; The W extension is stone built with a modern corrugated iron roof. The W side of the extension has a window blocked up with bricks. Some of the bricks have fallen away and a pile of timbers is just visible inside. The W side of the main building has one visible window in the centre, blocked up with breeze blocks. The roof has tiles missing. Northern side; v overgrown and partly obscured by trees. N side of main building is covered in ivy. The extension appears to have a tree growing out of its N side. One opening is visible in the N side of the extension, blocked up with bricks. There was no access right up to the building itself. Machinery may still be present. Leat and mill pond to NE. It was not possible to access the point where the leat leaves the river. A few metres W of this point the probable leat is visible following the line of the footpath. The leat has silted up and no longer contains water. It extends WSW to the mill pond which is visible from the footpath and now appears to be a boggy area, much overgrown and contains rubbish. Water flows from the yot the pond along a channel, beneath the road and into the river. The leat wasn't traceable from the pond to the mill; the area is overgrown and modern development may also have obscured sections.
Documentary evidence:	
Recommendation	
Further work?	
HER Category:	B/U
PRN 34560 Project reference	

NGR: SH79806177

NPRN Listed Building reference number:

Associated mill site:

Relevant placename on OS 2nd edition Mill

Notes from OS 2nd edition map

#### search:

 Notes from early<br/>maps and aerial<br/>photograph<br/>examination:
 Labelled 'Corn Mill' on 1st edition and 'Corn Mill (Disused)' on 2nd edition maps (no 1:2500 Caern 3rd ed). The<br/>buildings aren't represented on Mastermap.<br/>Seamless AP - modern building here.

 Visited?
 Visit date:

 Notes from<br/>field visit:
 Visit date:

 Documentary<br/>evidence:
 Kecommendation

# Further work? HER Category:

#### PRN 34561 Name: Water Wheel at YSGUBOR GOCH

Project reference number: 0390

D

NGR: SH75826007

**NPRN** 409,414

Listed Building reference number:

Associated mill site:

#### Relevant placename on OS 2nd edition

Notes from OS 2nd edition map search:	Building next to river. WHEEL NOT LABELLED ON 2ND edition MAP but mentioned in RC description.
Notes from early maps and aerial	Buildings present on 1st, 2nd and 3rd edition maps but not labelled as mill related. Buildings are rep on Mmap.
photograph examination:	Seamless AP and Google Earth 09 - some trees in the way but the visible building appears to be roofed. Street View - doesn't cover this area.
	RC description - 'Ysgubor Goch Farmstead comprises a number of stone-built buildings some in disrepair and a disused water wheel.' Coflein also has on-line image of the waterwheel - a bit overgrown with moss.
Visited? V	/isit date:
Notes from field visit:	
Documentary evidence:	
Recommendation	
Further work?	

HER Category: B

cclxxviii

#### PRN 34562 Name: Water Wheel/Leat

0391

Project reference number:

NGR: SH76305930

NPRN 33,611

Listed Building reference number:

Associated mill site:

#### Relevant placename on OS 2nd edition

Notes from OS 2nd edition map search:	RC site. NGR problem? See Coflein description.
Notes from early maps and aerial photograph examination:	RC site - sitetype is 'water wheel' but name is Bod Leat. RC Description: 'Runs for approximately; 2 miles; conducted water from Bodynydd Lake to Fridd Mine to work hydraulic pumping engines; circa 1850.' I'm not sure what course the leat takes.
Visited? V	isit date:
Notes from field visit:	
Documentary evidence:	
Recommendation	
Further work?	

HER Category: U

# PRN 34563Name:Saw Mill (Disused)Project reference number:0392

NGR: SH70095724

NPRN Listed Building reference number: Associated mill site: Relevant placename on OS 2nd edition Mill Notes from OS 2nd edition map search: Notes from early Labelled 'Saw Mill' on 1st edition map, 'Saw Mill (Disused)' on 2nd edition and 'Sheep shelter' on 3rd ed. Present maps and aerial but not labelled on Mmap. photograph Seamless AP and Google Earth 09 - build appears to be roofed examination: Google Earth Street View- only tip of roof visible.

Visited? Visit date:

	Notes from field visit:						
	Documentary evidence:						
	Recommendation						
	Further work?						
	HER Category:	U					
	PRN 34564	Name:	Water Whee	el, Bettws Lead Min	e		
	Project reference	number:	0393				
	NGR: SH77205880						
	NPRN 33,614						
	Listed Building reference number:						
	Associated mill site:						
Relevant placename on OS 2nd edition Water Wheel							
	Notes from OS 2nd edition map search:	Part of lead	d mines.				
	Notes from early	Aqueduct a	and waterwheel labe	elled on 1st and 2nd edition n	na		

lition maps . Just aqueduct labelled on 3rd ed. Neither maps and aerial labelled on Mastermap but buildings/structures are present, although not exactly the same shape, on Mmap. photograph Seamless AP - not v clear. examination: Google Earth Street View - barely visible through trees. RC description - Low leat: 'Constructed to pick up Bod Leat water that had been used at the Cyffty Mine and carry it to the water wheel at the Coed Mawr Pool Mine.' Doesn't mention present condition. Visited? Visit date: Notes from field visit: Documentary evidence: Recommendation **Further work? HER Category:** U

#### PRN 34565 Name: Mill Pond, Cwmlanerch

Project reference number: 0397

NGR: SH79955801

#### NPRN

Listed Building reference number:

Associated mill site: 0399?

Relevant placename on OS 2nd edition Mill Pond

Notes from OS Aqueduct to SE 2nd edition map search:

Notes from early<br/>maps and aerial<br/>photographMill pond present on all 3 early maps and on Mmap. Only labelled as Mill Pond on 2nd and 3rd edition maps.<br/>Leat is shown on all the early maps and rep as water on Mmap. Aqueduct labelled just to SW. The mill<br/>itself may be mill site 0399 410m to SW but leat doesn't obviously run this way.examination:

Seamless AP - pond visible

Visit date:

Visited? Notes from field visit:

Documentary evidence:

#### Recommendation

Further work?

HER Category: U

#### PRN 34566 Name: Oakland Factory (Disused) Project reference number: 0398

Project reference number: NGR: SH81335798

NPRN Listed Building reference number: Associated mill site: Relevant placename on OS 2nd edition Factory Notes from OS 2nd edition map search: Notes from early Labelled 'Oakland Factory (Woollen)' on 1st edition map and 'Oakland Factory (Disused)' on 2nd edition and maps and aerial Mmap (no 3rd edition 1:2500 Caern map). Buildings on early maps are present on Mmap. Leats not rep on photograph Mmap. Seamless AP and Google Earth 09 - obscured by trees. examination:

Visited? Visit date:

Notes from field visit:			
Documentary evidence:			
Recommendation	1		
Further work?			
HER Category:	U		
PRN 34567 Project reference	Name:Albert Roller Mill (Corn)number:0400		
NGR: SH7931567	4		
NPRN			
Listed Building r	eference number:		
Associated mill si	te:		
Relevant placena	me on OS 2nd edition Mill		
Notes from OS 2nd edition map search:	Mill race, sluice and weir to W.		
Notes from early maps and aerial photograph examination:	ialBuilding still present on Mmap, although dimensions don't match those on early maps exactly.Mill race to E present on all 3 early maps and labelled on the 3rd ed. Water still represented in sections of		
Visited?	Visit date:		
Notes from field visit:			

Documentary evidence:

Recommendation

Further work?

HER Category: C

Vater Wheel, Rhos Quarry		
0401		
ber:		
edition Water Wheel		
y Present on all 3 earley edition maps and labelled on 2nd and 3rd eds. Probably associated with quarrying. Visible on Seamless AP.		

#### PRN 34569 Name: Sluice and Pond, Hafod-las Project reference number: 0402

NGR: SH78015582

NPRN Listed Building reference number: Associated mill site: Relevant placename on OS 2nd edition Sluice Notes from OS 2nd edition map search: Notes from early Pond present on all 3 early edition maps and on Mastermap. Sluice labelled on 2nd and 3rd edition maps. Water maps and aerial runs towards buildings at Hafod-las. Saw Pit labelled on 1st and 2nd edition maps at Hafod -las. Aqueduct photograph labelled to N of Hafod-las on 2nd edition map. Most of the Hafod-las buildings shown on early maps are examination: present on Mastermap. Seamless AP and Google Earth 09 - the buildings are roofed.

Visited? Visit date:

Notes from field visit:

Documentary evidence:

Recommendation Further work? HER Category:

# PRN 34570Name:Sluice, Cwm-celynProject reference number:0403

U

Project reference number: NGR: SH76835448

#### NPRN

Listed Building reference number:

Associated mill site:

Relevant placename on OS 2nd edition Sluice

Notes from OS 2nd edition map search:

Notes from early Sluice labelled on the OS 2nd edition map. maps and aerial photograph examination:

U

Visited? Visit date:

Notes from field visit:

Documentary evidence:

Recommendation Further work? HER Category:

cclxxxiv

PRN 34571 Project reference r	Name:Factory Isaf (Woollen)number:0405						
NGR:SH80645284							
NPRN 302005							
Listed Building ref	ference number:						
Associated mill site:							
Relevant placenam	e on OS 2nd edition Factory						
Notes from OS 2nd edition map search:							
Notes from early maps and aerial photograph examination:	naps and aerial hotographMost of the buildings present on the early maps are rep on Mastermap. Mill race present on all maps but only labelled on 3rd edition and Mastermap. Weir and sluices labelled on all the maps.						
	RC descrip: 'a nineteenth-century-water powered mill that was used for the weaving of the "Penmachno Rug". The mill is open to the public and it features early items of wool-processing equipment'						
Visited? V	isit date:						
Notes from field visit:							
Documentary evidence:							
Recommendation							
Further work?							
HER Category:	A/B						
Project reference i							
NGR: SH77355245							
NPRN							
Listed Building reference number:							

Sluice; Aqueduct

Associated mill site:

Relevant placename on OS 2nd edition

Notes from OS 2nd edition map search:

Notes from early	Sluice labelled on the OS 2nd edition map.
maps and aerial	
photograph	
examination:	

Visited? Visit date: Notes from field visit: Documentary evidence: Recommendation Further work? U

# PRN 34573 Name: Woollen Factory, NE of Pont y Coblyn

Project reference number: 0408

NGR: SH72225194

#### NPRN

Listed Building reference number:

Associated mill site:

Relevant placename on OS 2nd edition Factory

Notes from OS	Mill race, aqueduct, sluices
2nd edition map	
search:	

Notes from early Labelled 'Woollen Factory' on 1st, 2nd and 3rd edition maps and 'Minafon' on Mastermap. A couple of the maps and aerial buildings present on the early maps appear to be rep on Mastermap but 2 have gone. photograph Mill race present on all 3 early edition maps and labelled on 2nd and 3rd eds. Present on Mastermap as a examination: 'Drain' - the northern part doesn't follow the mill race exactly. Aqueduct labelled on 1st and 2nd edition maps. Seamless AP - the remaining buildings appear to be roofed. N of drain/mill race visible - the original line of the race though? (see above). Google Earth Street View - remaining buildings are in good condition but not able to see present function (although probably domestic) or if machinery remains. Visited? Visit date: Notes from field visit: **Documentary** evidence:

# Recommendation Further work?

HER Category: U

#### PRN 34574 Name: Upper Mill (Corn)

**Project reference number:** 0409

NGR: SH79555130

# NPRN

Listed Building reference number:

Associated mill site:

Relevant placename on OS 2nd edition Mill		
Notes from OS 2nd edition map search:	Mill race to S.	
Notes from early maps and aerial photograph examination:	<ul> <li>1st edition map labels 2 mills: 'Factory Uchaf (Woollen)' and 'Upper Mill (Corn)' - perhaps both on same site?</li> <li>2nd and 3rd edition maps label 'Upper Mill (Corn)' and Mastermap 'Y Felin'. Buildings are present on Mastermap in the locations of those on early maps but their dimensions differ slightly.</li> <li>Long mill race to S labelled on all 3 early edition maps. The northernmost part of the mill race is rep on Mastermap and labelled as a drain.</li> <li>Seamless AP - not all the buildings are clear but they appear to be roofed.</li> <li>Google Earth Street View - actual mill building not visible from road.</li> </ul>	
Visited?	Visit date:	
Notes from field visit:		
Documentary evidence:		

# Recommendation

**Further work? HER Category:** U

#### PRN 34575 Name: Woollen Factory, Padog

0410 **Project reference number:** NGR: SH83925141 NPRN Listed Building reference number: Associated mill site: Relevant placename on OS 2nd edition Factory Notes from OS 2nd edition map search: Notes from early Labelled 'Woollen Factory' on 1st and 2nd edition maps but not labelled on 3rd edition map. Main building not maps and aerial present on 3rd edition or Mastermap. photograph Seamless AP and Google Earth 09 - trees obscure site of mill. examination: Google Earth Street View - doesn't cover this area.

Visited? Visit date: Notes from field visit: Documentary evidence:

# Recommendation

Further work? HER Category:

# PRN 34576 Name: Pandy-uchaf, Ysbyty Ifan

U

**Project reference number:** 0413 NGR: SH84024827 **NPRN** Listed Building reference number: Associated mill site: 411; 412 Relevant placename on OS 2nd edition Pandy Notes from OS 2nd edition map search: Notes from early Labelled 'Pandy-uchaf'on 1st, 2nd and 3rd edition maps and on Mastermap. Buildings present on the early maps and aerial maps are rep on Mastermap. photograph Sluice labelled to SE on all 3 early edition maps. Pond also present next to sluice on all 3 maps. Neither sluice examination: nor pond is present on Mastermap but the watercourse running to and from the sluice is still represented. Water course to the NW then runs from the Pandy to the River Conwy, where it's labelled 'Pistyll y Pandy' on 2nd edition, 3rd edition and Mastermap. Seamless AP and Google Earth- the buildings are roofed. Watercourses to and from the buildings are visible. Street View - the buildings are only visible from a distance so little help. Visited? Visit date: Notes from field visit: Documentary evidence: Recommendation **Further work? HER Category:** U

#### PRN 34577 Name: Slate Dressing Mill, Maenofferen Slate Q

Project reference number: 0414

NGR:SH71344659

## NPRN

Listed Building reference number: 16888

Associated mill site:

Relevant placename on OS 2nd edition

Notes from OS LB site. Present but not labelled on 2nd edition map. 2nd edition map search:

Notes from early maps and aerial photograph examination:

Visited? Visit date:

Notes from field visit:

Documentary evidence:

#### Recommendation

Further work?

HER Category: A

## PRN 34578 Name: Tan-yr-allt Mill (Corn) Project reference number: 0416

NGR: SH56414037

NPRN 24,691

Listed Building reference number: 4450

Associated mill site:

#### Relevant placename on OS 2nd edition Mill

Notes from OS Nearby PRNs and LBs may be relevant. 2nd edition map search: Notes from early Labelled 'Tan-yr-allt Mill (Corn)'on 1st, 2nd and 3rd edition maps and 'Old Corn Mill' on Mastermap. 'Mill maps and aerial House' labelled just to S on Mastermap. Sluices to N and S labelled on all 3 early edition maps but not on photograph Mastermap. All 3 early maps label reservoir to N. Pond here on Mastermap but different shape. It's difficult to examination: make out what's going on re water system on early maps. Some drains present on Mmap. Needs more time looking at map. Seamless AP - building is roofed. Mill House to S is Listed (no. 4450) and mentions that the mill was built c1806. RC description - 'Former corn mill. Planning permission given for house conversion.' No date provided in Coflein for the planning permission and doesn't mention if it was converted.

cclxxxix

Visited? Visit date: Notes from field visit: Documentary evidence: Recommendation Further work?

HER Category: U

# PRN 34579Name:Factory CalettwrProject reference number:0417

NGR: SH85724945

## NPRN

Listed Building reference number:

Associated mill site:

Relevant placename on OS 2nd edition Factory

Notes from OS From 6inch map. 2nd edition map search:

Notes from early maps and aerial photograph examination:

Visited? Visit date: Notes from field visit:

Documentary evidence:

Recommendation

Further work?

HER Category:

U

PRN 34580 Project reference	Name: number:	Melin-y-glyn 0418
NGR:SH81316313	3	
NPRN		
Listed Building re	ference nu	mber:
Associated mill sit	e:	
Relevant placenan	ne on OS 2	nd edition Melin
Notes from OS 2nd edition map search:	From 6inch	map.
Notes from early maps and aerial photograph examination:	leat to NE? A building early maps Seamless A	felin-y-glyn' on 1st to 4th edition 6inch maps and on Mastermap. 6inch maps aren't v clear but possible (Could be field bound and/or contour). is present here on Mastermap although it's hard to match the shape with the hazy building on the . More builds are present to S and N on Mastermap. .P and Google Earth- the building is roofed.
	Street View	<i>v</i> - hardly visible from road.
Visited? V Notes from	isit date:	
field visit:		
Documentary evidence:		
Recommendation		
Further work?		
HER Category:	U	
PRN 34581 Project reference	Name: number:	Felin Uchaf, Llanrwst 0419
NGR: SH80836247	7	
NPRN 24,866		
Listed Building re	ference nu	mber:
Associated mill sit	<b>e:</b> 0386	
Relevant placenan	ne on OS 2	nd edition Felin
Notes from OS 2nd edition map search:	From 6inch	map.
Notes from early maps and aerial photograph examination:	and 'Felin 6 inch maps Seamless A Street View	Ipper Mill Corn' on 1st edition, 'Felin Uchaf' on 2nd edition an 'Felin Uchaf (Corn)' on 3rd edition 6inch maps Uchaf' on Mmastermap. s aren't v clear so not easy to establish details. Buildings still present here on Mmap. .P - buildings roofed - one building obscured by trees. - buildings being renovated. Section of easternmost building visible from road is domestic. de of each building visible so features may be missed.

RC - no description in Coflein. Mentions b&w photo but not available online.

Visited?	Visit date:
Notes from field visit:	
Documentary evidence:	
Recommendati	on
Further work?	
HER Category	: U

# PRN 34582Name:Bryn-yr-odynProject reference number:0420

NGR: SH80976030

# NPRN

Listed Building reference number:

Associated mill site: 0421

Relevant placename on OS 2nd edition Odyn

*	2
Notes from OS 2nd edition map search:	From 6inch map.
Notes from early maps and aerial photograph examination:	Labelled 'Bryn-yr-odyn' on 6inch early edition maps (1st - 3rd eds) and on Mastermap. Building present and still roofed on Seamless AP
Visited? V	isit date:
Notes from field visit:	
Documentary evidence:	
Recommendation	
Further work?	

HER Category: U

#### PRN 34583 Name: Corn Mill, Melin-y-Coed

Project reference number: 0421

NGR: SH81546043

NPRN 24,887?		
Listed Building re	ference number:	
Associated mill site	<b>e:</b> 0420	
Relevant placenan	ne on OS 2nd edition Mill	
Notes from OS 2nd edition map search:	From 6inch map.	
Notes from early maps and aerial photograph examination:	Labelled 'Corn Mill' on 1st, 2nd and 3rd edition 6inch maps and on 1st, 2nd and 3rd edition 25inch Denbighshire maps. Labelled 'The Mill' on Mastermap. Mill race labelled on 3rd edition 6inch and 2nd edition and 3rd eds of 25ibch Denb maps. RC site 110m to SE at SH81656038. Same mill?? Seamless AP and Google Earth- buildings at SH81656038 and SH81546043 are roofed. Mill race possibly visible but also footpath here so it could be the path that can be seen. Google Earth Street View - Mill at SH81546043 - mill stone in wall. Building appears to be converted to dwelling. 4 storeys. River visible but ?leat present on the Denb maps (and just about visible on 6inch maps) isn't, although it's possibly obscured. Possible plaque in side of building - may provide a date? River side of buildings at SH81656038 (RC's mill location) are domestic. RC description seems to match the building at SH81546043 better than those visible at SH81656038, but trees obscure some buildings here. RC descrip: 'A 3-storey plus attic stone-built corn mill with a pitched slate roof. Small casement windows throughout, with stone lintels. Overshot water wheel to the rear. Source: DE/IND/SH86SW, from photographs J. Archer, RCAHMW, 2.12.2004'	
Visited? V	isit date: 17/02/2012	
Notes from field visit:	<ul> <li>Three storey mill with modern attic window. Gable ended E-W.</li> <li>W gable end: Ground floor W end cart entrance - now sliding glass doors. Pedestrian entrance to S of cart door. 1st floor, 3 windows. 2nd flor, 2 windows. 3rd floor, 1 window. Windows have slate lintels apart from central 1st floor window and attic window, which are therefore perhaps more recent. Plaque in W gable: 'MELIN Y COED MILLS, RE BUILD 1863, OWEN HUGHES, MILLRIGHT, ROBERT JONES, FARMYARD'</li> <li>N side: Ground floor, 1 door, 2 windows. 1st floor, 3 windows. 2nd floor, 3 windows. All windows have slate lintels. E gable end: Modern porch and steps, obscures any original features behind them. 1st floor, door and window with lintel. 2nd floor, 2 windows with lintels. 3rd floor, 1 window, no lintel.</li> <li>S side: wheel was presumably on S side. No access.</li> <li>All window frames are modern. Building is constructed of local rubble. Lintels are massive and of tooled slate.</li> <li>Mill stone has been placed against the modern wall alongside the road. Mill stone retains iron band, presumably original, around it. Little chance of machinery surviving inside the building.</li> <li>Water system is interesting - 2 rivers meet further downstream, mill race takes water from 1 and deposits it in the other before the rivers meet, therefore taking advantage of the natural river layout. Mill race is visible as a slight depression in the ground across a field. There are relict remains of the sluice gate and the channel entering the mill race from the river. The channel has silted up but is visible. The mill race travelled across the field and then probably went under the road (adjacent to the pond) to enter the pond - there is no evidence for the mil race passing through the roadside wall, indicating that it may have passed underneath.</li> <li>Mill pond: surviving retaining walls are present on the NW, squared end. This NW corner of the pond survives well. There's now a mound with trees on the SE side of the pond - the mound is probab</li></ul>	
Documentary evidence:		
Recommendation Further work?	Documentary.	
r ur uler work?		

Documentary. Further work? В

HER Category:

# PRN 34584 Name: GELLI IAGO SAW MILL

**Project reference number:** 0422 NGR: SH63344826 NPRN 411,595 Listed Building reference number: Associated mill site: Relevant placename on OS 2nd edition Notes from OS RC site. NOT LABELLED ON 2ND edition MAP. Aqueduct on 2nd ed. 2nd edition map search: Notes from early No 1:2500 or 1:10560 1st edition maps. Not covered by any of the 1:2500s. maps and aerial Saw mill not labelled on 6inch 2nd or 3rd edition maps. Aqueduct labelled here on both maps. The mill may photograph have been present but the 6inch maps aren't clear. Buildings/structures present here on Mastermap but saw examination: mill isn't labelled. Seamless AP & Google Earth - Closest building/structure to the RC's NGR appears to be roofless. Google Earth Street View - doesn't cover this area. RC description - mill is 19th C. Waterwheel present; timber plates for the axle of the wheel are still in situ; walls are a maximum of 2m high; remains of the old saw in interior; drystone remains of the superstructure which supported the timber lined leat. John Latham (from report for the NT by Sal Garfi Visited? Visit date: Notes from field visit: Documentary evidence: Recommendation **Further work? HER Category:** В

# PRN 34585 Name: RHOSYDD SLATE QUARRY, UNUSED WATER WHEEL

**Project reference number:** 0423

NGR: SH66544633

NPRN 408,870

Listed Building reference number:

Associated mill site:

Relevant placename on OS 2nd edition

Notes from OSRC site. NOT LABELLED ON 6INCH 2ND edition MAP.2nd edition mapsearch:

Notes from early maps and aerial photograph examination: Visited? Visit date: Notes from field visit: Documentary evidence: Recommendation Further work? HER Category: B

# PRN 34586Name:Woollen Factory, FfestiniogProject reference number:0424

NGR:SH69054550

NPRN 40,924

Listed Building reference number:

Associated mill site:

Relevant placename on OS 2nd edition Factory

Notes from OS See PRNs 11810 & 5333 & LB 16904 - different building?? 2nd edition map search:

Notes from early maps and aerial photograph examination:

Visited? Visit date: Notes from field visit:

Documentary evidence:

Recommendation

Further work?

HER Category:

В

### PRN 34587 Name: Newborough Slate Mills

Project reference number: 0425

NGR: SH69924565

### NPRN

Listed Building reference number:

Associated mill site:

Relevant placename on OS 2nd edition Mill

Notes from OS Mills Row to N. Aqueduct. 2nd edition map search:

Notes from early maps and aerial photograph examination:

Visited? Visit date:

Notes from field visit:

Documentary evidence:

## Recommendation

Further work?

HER Category: U

# PRN 34588 Name: PANDY'R PARC (A); PANDY LLANFROTHEN

Project reference number: 0426

NGR: SH40964360

NPRN 40,979

## Listed Building reference number:

Associated mill site:

#### Relevant placename on OS 2nd edition

Notes from OS<br/>2nd edition map<br/>search:RC site. NOT PRESENT AT THIS NGR ON 6INCH 2ND edition MAP.Notes from early<br/>maps and aerial<br/>photograph<br/>examination:Not covered ny 25 inch maps. 1st edition 6 inch map not present. No mill at RC's NGR on 6 inch 2nd, 3rd and 4th<br/>edition maps or on Mastermap and Seamless AP.Visited?Visit date:

Notes from field visit:

Documentary evidence:

Recommendation Further work? HER Category: U

PRN 34589 Project reference	Name: Pandy number: 0427
NGR:SH61964359	
NPRN 96,462	
Listed Building re	ference number:
Associated mill sit	e:
Relevant placenan	ne on OS 2nd edition Pandy
Notes from OS 2nd edition map search:	
Notes from early maps and aerial photograph examination:	Not covered by 25inch maps or 6inch 1st edition map. Labelled 'Pandy' on 6inch 2nd edition map, building present but not labelled on 3rd edition and 4th edition maps. Seamless AP and Google Earth- obscured by woodland. Not covered by street view. RC description - 'Ruined building of split drystone rubble in clay, deep wheelpit of massive blocks. Disused by 1905.' Period: Post-medieval. RC sources include plans and elevations.
Visited? V	isit date:
Notes from field visit:	
Documentary evidence:	
Recommendation	
Further work?	
HER Category:	U

PRN 34590	Name:	Factory 1	Park
Project reference number:		0429	

NGR: SH61614334

NPRN

Listed Building reference number:

Associated mill site:

Relevant placename on OS 2nd edition Factory

Notes from OS 2nd edition map search:

Notes from early maps and aerial photograph examination:

Visited? Visit date:

Notes from field visit:

Documentary evidence:

Recommendation Further work? HER Category:

# PRN 34591 Name: PANDY'R PARC (B)

U

Project reference number: 0430

NGR: SH62064371

NPRN 40,980

Listed Building reference number:

Associated mill site:

#### Relevant placename on OS 2nd edition

Notes from OS 2nd edition map search:	RC site. NOT LABELLED AS PANDY ON 6INCH 2ND edition MAP.
Notes from early maps and aerial photograph examination:	Building present but not labelled on 25inch 1st edition meri map and 6inch 2nd edition map and labelled 'Rhaiadr y Pandy' on 6inch 3rd edition and 4th edition maps and on Mastermap. Possible leat to NE? Seamless AP and Google Earth - building is unroofed - ruinous. No obvious water channels visible. Not covered by Street View. RC description - 'Ruined fulling mill, northern building appears to be "L" shaped, with a smaller rectangular building to the south, the wheelpit (for a wheel approx 3m. diameter) and spillway remain' RC sources: measured drawings, including plan, sketch section and elevation and notes, 1984.
Visited? Vi	isit date:
Notes from field visit:	
Documentary evidence:	
Recommendation	
Further work?	
HER Category:	U

PRN 34592	Name:	LLANFROTHEN MILL;MELIN-Y-WERN, LLANFROTH
Project reference	number:	0431
NGR: SH6200410	0	
NPRN 40,013		
Listed Building r	eference nu	mber:
Associated mill si	te:	
Relevant placena	me on OS 2	nd edition
Notes from OS 2nd edition map search:	RC site. No	O MILL ON 6INCH 2ND edition MAP HERE. PROB APPROX NGR.
Notes from early maps and aerial photograph examination:	RC - no de	re on 25 inch Meri 1st and 2nd edition maps or 6inch Caern 4th edition map. Probably approx NGR. scription in Coflein. RC source: 'Black and white print showing the water-wheel at Llanfrothen Mill, n, Merioneth, taken by E.M. Gardner. Negative not held' Photo not available online.
Visited?	Visit date:	
Notes from field visit:		
Documentary evidence:		
Recommendation Further work?	I	
HER Category:	U	

# PRN 34593 Name: Felin-isaf, Pentre-felin

0433

Project reference number:

NGR: SH80257495

**NPRN** 85,445

Listed Building reference number: 17042

Associated mill site:

Relevant placename on OS 2nd edition Fe

Felin

Notes from OS Mill race to S. Lots of RC & LB mill sites here - refer to MapInfo to see them all. From 6inch 2nd edition map. 2nd edition map search:

Notes from early maps and aerial photograph examination:	<ul> <li>Labelled 'Felin-isaf (Corn)' on 1st edition and 2nd edition maps (no 25inch 3rd ed) and 'Felin Isaf (Water Mill) on Mastermap.</li> <li>Mill Race to S labelled on 1st and 2nd edition maps and on Mastermap. Mill pond present on 1st and 2nd edition maps and Mastermap; not labelled on 1st edition, 'Mill Dam' is labelled at pond on 2nd edition and pond is labelled 'Mill Pond' on Mastermap. Weir labelled to E of pond in 2nd edition and Mmap. Tail Race is visible on 1st and 2nd edit at edition and function of edition and pond is labelled to E of pond in 2nd edition and Mmap. Tail Race is visible on 1st and 2nd edit eds and lanelled 'Tail Race' on Mmap.</li> <li>Seamless AP - buildings roofed, mill race and tail race obscured by trees. Not covered by Google Earth Street View.</li> <li>RC - quite a few RC mill sites here - duplications or more than one mill??? NPRN 24863: 'Much machinery and fittings remain. Wheel at South end. In use till 1940.'</li> <li>NPRN 85444 explains all: 'Felin Isaf has two watermills built to grind wheat and other grains. The first recorded mention of Felin Isaf was in 1699, although it is believed that the oldest building, the Clover Mill (NPRN 24863, dates from 1680. The Main Mill (NPRN 85443) was built in 1740, there is also an Oat Kiln Drying House (NPRN 85445) that was built in 1855.' description also states machinery (some original, some restored, some borrowed) survives. Now museum.</li> <li>NPRN 85,445 is corn-drying kiln.</li> <li>LB descriptions.</li> </ul>
Visited? V	isit date:
Notes from	
field visit:	
Documentary evidence:	
Recommendation	
Further work?	
HER Category:	A
PRN 34594 Project reference	Name: Felin-uchaf, Pentre-felin number: 0434
NGR:SH80567470	)
NPRN	
Listed Building re	ference number:
Associated mill sit	<b>e:</b> 0433
Relevant placenan	ne on OS 2nd edition Felin
Notes from OS 2nd edition man	From 6inch 2nd edition map.

Associated mill site: 0433			
Relevant placenar	ne on OS 2nd edition Felin		
Notes from OS 2nd edition map search:	From 6inch 2nd edition map.		
Notes from early maps and aerial photograph examination:	Just SE of mill 0433. Labelled 'Felin-uchaf (Corn)' on 1st edition and 2nd edition maps (no 25 inch 3rd ed) and Bont Newydd Mill (Depot) and 'Felin Uchaf' on Mastermap. Mill race to S labelled on 1st edition map, present but not labelled on 2nd edition and not rep on Mastermap. Tail race visible on early maps but not on Mmap. Main mill building is rep on Mastermap - shape not identical to that of early maps but similar. Seamles AP - buildings appear to be roofed. Mill race obscured by trees. Street View - not quite visible. I have a feeling I've been here before and that the mill complex is used as an HQ for a JCB or similar business.		
	isit date:		
Notes from field visit:			

Documentary evidence:

Recommendation Further work? HER Category:

# PRN 34595 Name: Felin Lifio

U

Project reference number: 0435

NGR: SH80757449

NPRN

Listed Building reference number:

Associated mill site: 0434

Relevant placename on OS 2nd edition Felin

Notes from OS From 6inch 2nd edition map. 2nd edition map search: Notes from early 1st edition 25inch denb map - buildings present but not labelled. Mill race present not labelled to SE. 2nd edition and 3rd edition 25inch denb map - labelled 'Felin Lifio' (Saw Mill). Mill race and sluices labelled to SE. maps and aerial photograph Mill race possibly has connection with mill race for mill 434 to NW. examination: Mastermap - labelled 'Felin Lifio' and 'Factory House' - two names implies conversion to 2 dwellings?? Mill race isn't represented. Buildings on early maps are rep on Mmap. Seamless AP and Google Earth- mill race obscured by trees. Buildings appear to be roofed but not v clear. Street View - building is barely visible through trees. Visited? Visit date: Notes from field visit: **Documentary** evidence: Recommendation **Further work?** 

HER Category: U

PRN 34596Name:Erw'r-odynProject reference number:0436NGR: SH80787239

NPRN

Listed Building reference number:

Associated mill site:	
Relevant placenar	ne on OS 2nd edition Odyn
Notes from OS 2nd edition map search:	From 6inch map.
Notes from early maps and aerial photograph examination:	Labelled 'Erw'r-odyn' on Denb 1st edition, 2nd edition and 3rd edition maps and 'Erw odyn' on Mastermap. Early maps show a building which is perhaps not the one rep on Mastermap. Translation (from 'What's in a name' website): Erw nf , erwau pl : acre, plot of land, enclosed field; estate. Odyn nf : kiln
Visited? V	/isit date:
Notes from field visit:	
Documentary evidence:	
Recommendation	
Further work?	
HER Category:	U
PRN 34597	Name: Woollen Mill/Pandy
Project reference	
NGR: SH81036852	2
NPRN	
Listed Building reference number:	
Associated mill site:	
Relevant placenar	ne on OS 2nd edition Mill; Pandy

Relevant placen	ame on OS 2nd edition Mill; Pandy
Notes from OS 2nd edition map search:	Mill race to S
Notes from earl maps and aerial photograph examination:	
Visited?	Visit date:
Notes from field visit:	
Documentary evidence:	

Recommendation **Further work? HER Category:** 

#### PRN 34598 Name: Eryri Works Saw Mills, Caernarfon 0439

**Project reference number:** 

NGR: SH48216274

NPRN

Listed Building reference number:

Associated mill site:

Relevant placename on OS 2nd edition Mill

U

Notes from OS From Anglesey 25inch 1st edition map 2nd edition map search:

Notes from early Labelled 'Eryri Works (Scarn[?] Saw Mills)' on Angl 1st edition map, not labelled on 2nd edition (no 3rd ed). Not maps and aerial present on Mastermap - roundabout now here. photograph examination:

Visited? Visit date: Notes from field visit: Documentary evidence: Recommendation

**Further work? HER Category:** D

#### **PRN 34600** Name: Mill Lane, Caernarfon 0441

**Project reference number:** 

NGR: SH47956276

NPRN

Listed Building reference number:

Associated mill site:

Relevant placename on OS 2nd edition Mill

Notes from OS From Anglesey 1st edition 25inch map. 2nd edition map search:

Notes from early	Labelled 'Mill Lane' on Angl 1st and 2nd edition maps and 'Lon Y Felin / Mill Lane' on Mmap. No buildings
maps and aerial	here are labelled as a mill on the 3 early maps or Mastermap.
photograph	PRN 18363; 'The present assessment has identified the Tan y Bont site at Caernarfon as the focus of small-
examination:	scale industrialisation from the fourteenth century to the twentieth century. The assessment has confirmed abundant archival material relating to the site from the medieval period onwards, with good map coverage from the early seventeenth century, but also confirms that the surviving documentation is nevertheless not sufficiently comprehensive to enable the location of demolished features to be located with any accuracy The assessment has also indicated the survival as a below-ground feature of one site, the Cadnant culvert, the possible survival of a Medieval feature, the royal mill,' SEE HER DB FOR FULL DESCRIPTION.
Visited?	Visit date:
Notes from field visit:	
Documentary evidence:	
Recommendation	n
Further work?	
HER Category:	U

# PRN 34601 Name: Victoria Mills, Caernarfon

<b>Project reference</b>	number:	0442
--------------------------	---------	------

NGR: SH47916318

#### NPRN

Listed Building reference number:

Associated mill site:

Relevant placename on OS 2nd edition Mill

 Notes from OS<br/>2nd edition map<br/>search:
 From 6inch map.

 Notes from early<br/>maps and aerial<br/>photograph<br/>examination:
 Mill not present on Angl 1st edition map, labelled 'Victoria Mills (Flour)' on 2nd edition map, no 3rd edition map.<br/>Mastermap - building shown on 2nd edition replaced. Now under modern development.

 Visited?
 Visit date:<br/>Notes from

field visit: Documentary evidence:

# Recommendation Further work?

HER Category: D

# **PRN 34602** Name: Hen-felin, W of Menai Bridge **Project reference number:** 0445 NGR: SH55537124 NPRN Listed Building reference number: Associated mill site: Relevant placename on OS 2nd edition Felin Notes from OS From 25inch 2nd edition Anglesey map. 2nd edition map search: Notes from early Labelled 'Hen-felin' on 1st, 2nd and 3rd edition maps and on Mastermap. Mastermap shows a feature here but maps and aerial it doesn't resemble a building, as shown in the 3 early maps. Building no longer extant? photograph examination: Seamless AP and Google Earth - obscured by trees. Visited? Visit date: Notes from field visit: **Documentary** evidence: Recommendation **Further work? HER Category:** U

# PRN 34603Name:Yr Hen FelindyProject reference number:0446

NGR: SH44414999

#### NPRN

Listed Building reference number:

Associated mill site: 0228

Relevant placename on OS 2nd edition

Felin; Factory

Notes from OS<br/>2nd edition map<br/>search:Labelled on Mastermap NOT 2nd edition map. From 0228 to NW?Notes from early<br/>maps and aerial<br/>photograph<br/>examination:Buildings present but not labelled on 1st and 2nd edition maps and labelled 'Woollen Factory' on 3rd ed.

Visited?	Visit date:
Notes from field visit:	
Documentary evidence:	
Recommendation	n
Further work?	
HER Category:	U
PRN 34604 Project reference	Name: Tyddyn-y-pandy e number: 0448
NGR: SH761774	
NPRN	
	reference number:
Associated mill s	
-	me on OS 2nd edition Pandy
Notes from OS 2nd edition map search:	
Notes from early maps and aerial photograph examination:	Labelled 'Tyddyn-y-pandy' on 1st, 2nd and 3rd edition maps and on Mastermap. Place-name - actual pandy of mill house? Two buildings on early maps are no longer rep on Mmap. Seamless AP - NW building is roofed, the other is hard to make out. Appears roofed on Google Earth. Street View doesn't cover this area.
Visited?	Visit date:
Notes from field visit:	
Documentary evidence:	
Recommendation	n
Further work?	
HER Category:	U

# PRN 34605 Name: Woollen Factory, Glasinfryn

Project reference number: 0449

NGR:SH58726886

#### NPRN

Listed Building reference number:

Associated mill site: 0349

Relevant placename on OS 2nd edition Factory

Notes from OS<br/>2nd edition map<br/>search:On 1st edition map. Not on 2nd edition map.Notes from early<br/>maps and aerial<br/>photographLabelled 'Woollen Factory' on 1st edition map with mill race labelled to S. Building is not present on 2nd or 3rd<br/>eds. A single line is present on the 2nd and 3rd edition maps where the mill race was rep on the 1st ed. The<br/>building and mill race are not rep on Mastermap.

examination: Seamless AP and Google Earth- obscured by trees. Not covered by Street View.

Visited? Visit date:

Notes from field visit:

Documentary evidence:

#### Recommendation

Further work? HER Category:

# PRN 34606 Name: Old Tower Project reference number: 0450

U

NGR: SH80418116

NPRN 301,450

Listed Building reference number: 3436

Associated mill site:

Relevant placename on OS 2nd edition

**Notes from OS** Labelled as Old Tower on 2nd map, RC states it's a windmill **2nd edition map** search:

Notes from early maps and aerial photograph	Labelled 'Old Tower' on 1st, 2nd and 3rd edition maps and 'Hen Dwr' on Mastermap. Mastermap shows that the building has been extended.
examination:	Seamless AP and Google Earth - building is roofed. Not covered by Street View.
	RC description - Former windmill, built on the hill between 1617 and 1642, by 1842 the 'Old Mill' was a dwelling, extensively renovated and otherwise modernised in the late twentieth century. (SEE COFLEIN FOR FULL DESCRIP)
	LB description - history similar to RC, description slightly fuller.
Visited? V	'isit date:
Notes from field visit:	
Documentary evidence:	
Recommendation	
Further work?	
HER Category:	A

# PRN 34607 Name: Woollen Mill

Project reference number: 0452

NGR: SH79697919

NPRN 40,827

Listed Building reference number:

Associated mill site:

Relevant placename on OS 2nd edition

Notes from OS 2nd edition map search:	RC SITE NOT LABLLED ON 2ND MAP
Notes from early maps and aerial photograph examination:	
Visited?	Visit date:
Notes from field visit:	No public access.

Documentary evidence:

#### Recommendation

Further work?

HER Category: A/U

PRN 34608 Project reference	Name:Pibell-yr-odynnumber:0453	
NGR: SH28297972		
NPRN		
Listed Building re	ference number:	
Associated mill sit	e:	
Relevant placenan	ne on OS 2nd edition Odyn	
Notes from OS 2nd edition map search:		
Notes from early maps and aerial photograph examination:	Building present but not labelled on 1st edition map, labelled 'Pibell-yr-odyn' on 2nd and 3rd edition maps. Building is not present on Mastermap. Seamless AP and Google Earth - obscured by trees. Street View - area not visible through trees.	
Visited? V Notes from field visit: Documentary evidence:	isit date:	
Recommendation Further work? HER Category:	U	

# PRN 34609 Name: Pentre-felin

Project reference number: 0454

NGR: SH74027709

NPRN Listed Building reference number: Associated mill site: 0455 Relevant placename on OS 2nd edition Felin Notes from OS 2nd edition map search: Notes from early 110m to NW of 0455. Not sure if this is labelling a specific building or an area. 'Pentre' can be translated to maps and aerial 'hamlet, village; (industrial) settlement'. photograph 'Pentre-felin' is on the 1st, 2nd and 3rd edition maps near a building at SH74037709 but on Mastermap the label 'Pentrefelyn' is near a building about 50m to SE at SH74077705. The north-wetsternmost building at SH74077705 are north-wetsternmost building at SH74077705. examination: SH74037709 appears to be no longer extant; Mastermap shows a building just to NW, labelled 'Llais-yrafon' which perhaps replaced it. Seamles AP and Google Earth- the (perhaps lost) building at SH74037709 is obscured by trees. The building at SH74077705 is probably roofed (not v clear). Not covered by Street View.

Visited? V	isit date:
Notes from field visit:	
Documentary evidence:	
Recommendation	
Further work?	
HER Category:	U
PRN 34610	Name: Felin-newydd
Project reference	
NGR:SH74117701	
NPRN	
Listed Building re	ference number:
Associated mill sit	<b>e:</b> 0454; 0458
Relevant placenar	ne on OS 2nd edition Felin
Notes from OS 2nd edition map search:	
Notes from early maps and aerial photograph examination:	110m to SE of 0454. 'Felin-newydd' labelled on 1st, 2nd and 3rd edition maps. Not clear which building it is labelling - possible building at SH74117699. The building at this location isn't the same in plan as that on the early maps and is probably a replacement. Water system isn't clear. Seamless AP - the (probably modern) building is roofed. Any water system isn't visible through trees. Not visible on Street View.
Visited? V	isit date:
Notes from	

field visit:

Documentary evidence:

Recommendation Further work? HER Category:

U

PRN 34611 Project reference	Name: Rose Mill Farm number: 0456
NGR: SH78087714	
NPRN	
Listed Building re	eference number:
Associated mill sit	te:
Relevant placenar	ne on OS 2nd edition Mill
Notes from OS 2nd edition map search:	Place-name consists of mill
Notes from early maps and aerial photograph examination:	Rose Mill Farm labelled on 1st, 2nd and 3rd edition maps. Labelled 'Rose Mill' on Mastermap. Road just to SW is labelled 'Tan-y-Felin' and road just to the S is labelled 'Y Felin' on Mastermap. All 3 early maps show two buildings - the north-easterly building is at its biggest on the 2nd edition map and is not represented on Mastermap. The other building is rep on Mmap, although its shape has changed a little. A water system isn't obvious on early maps. Seamless AP - remaining building is roofed.
Visited? V	/isit date:
Notes from field visit:	
Documentary evidence:	Caernarfon Archives XD2/14375. Includes a map showing mill location. Possibly Mostyn Estate. Sale of 25 September 1871. Lot 3 'containing 3a. 0r. 24p.' Edward Williams was the tenant at the time. The name 'Rose' is a corruption of the Welsh 'Rhos', which is the name used in these documents.
Recommendation	
Further work?	
HER Category:	В

# PRN 34612 Name: Porth y Felin

Project reference number: 0457

NGR: SH78167743

NPRN 303,131

Listed Building reference number:

Associated mill site:

Relevant placename on OS 2nd edition Felin

Notes from OS Written in antiquities font - Saxon and Medieval 2nd edition map search:

Notes from early maps and aerial photograph examination: Visited? V	Labelled 'Porth y Felin' in antiquities font on 2nd and 3rd edition maps and (in normal font) on Mastermap. RC description mentions mill pond and mill dam: 'This is the Mill or Exchequer Gate at Conway. The town walls (NPRN 95280) were built between 1283 & 1286. The Mill Gate opened onto the narrow area between the walls and the Gyffin millpond, from where a road would have run southwards across the mill dam' (SEE COFLEIN FOR FULL DESCRIP) 'isit date:	
Notes from field visit:		
Documentary evidence:		
Recommendation		
Further work?		
HER Category:	U	
PRN 34613	Name: Old Mill Bridge	
<b>Project reference</b>	number: 0458	
NGR: SH74297691		
NPRN		
Listed Building re	ference number:	
Associated mill site: 006		
Relevant placenan	ne on OS 2nd edition Mill	
Notes from OS 2nd edition map search:	Possible named after mill to the north-west	
Notes from early maps and aerial photograph examination:	Labelled 'Old Mill Bridge' on 1st, 2nd and 3rd edition maps and on Mastermap. Mastermap labels 'Old Mill Road' (crossing bridge) and 'Hen Felin' 80m to SE of road. The building is present but not labelled on all 3 early edition maps. It remains a similar shape on Mastermap to that shown on the early maps. Mastermap shows a pond to the S of the building, which is possibly rep on the early maps, although it could have been a marshy area on 2nd and 3rd eds. If this was a mill, the water system isn't strikingly obvious on the maps.	
	Seamless AP - building is roofed. Street view - building is domestic. No obvious mill features (eg machinery) visible from road.	
Visited? V	isit date:	
Notes from field visit:		
Documentary evidence:		
Recommendation		
Further work?		
HER Category:	U	

PRN 34614 Project reference	Name: Windmill (pumping), N of Inglewood number: 0459
NGR: SH76407685	
NPRN	
Listed Building re	ference number:
Associated mill sit	
Relevant placenan	ne on OS 2nd edition Windmill
Notes from OS 2nd edition map search:	
Notes from early maps and aerial photograph examination:	'Windmill (pumping)' labelled on 2nd edition map. Not present on 1st edition, 3rd edition or Mastermap. Tank labelled just to SE on 3rd edition map and represented but not labelled on Mastermap. Not visible on Seamless AP. Not clear enough on Google Earth. Street View does not cover this area.
Visited? V	isit date:
Notes from field visit:	
Documentary evidence:	
Recommendation	
Further work?	
HER Category:	U

# PRN 34615 Name: GYFFIN MILL (1) and (2)

Project reference number: 0460

NGR: SH77007600

NPRN 24,670; 24,669

Listed Building reference number:

Associated mill site:

## Relevant placename on OS 2nd edition

Notes from OS<br/>2nd edition map<br/>search:RC site approx NGR, no mill at this NGR on 2nd edition mapNotes from early<br/>maps and aerial<br/>photograph<br/>examination:RC labels 2 corn mills here (Gyffin Mill 1 and 2). NGR is in corner of grid square, in middle of field. No<br/>mill here on the 3 early maps or Mastermap.<br/>On Cofelin, description for Mill 1 is 'Derelict'. No description for Mill 2.

Visited? Visit date:

field visit:
Documentary evidence:
Recommendation Further work?
HER Category: U
PRN 34616Name:Pen y FelinProject reference number:0461
NGR: SH77317658
NPRN
Listed Building reference number:
Associated mill site:
Relevant placename on OS 2nd edition Felin
Notes from OS 2nd edition map search:
Notes from early maps and aerial photograph examination:One of the Gyffin Mills? (See Mill site 460). Labelled 'Pen-y-felin' on 1st, 2nd and 3rd edition maps and 'Pen y felin' cottage on Mastermap. The building is wider on Mastermap but its length is similar to that on early maps. Full water power system isn't obvious.
Visited? Visit date: Notes from field visit:
Documentary evidence:
Recommendation
Further work?
HER Category: U

Notes from

PRN 34617	Name: Windmill (pumping), NW of Pen y Felin	
Project reference		
NGR: SH77027672	2	
NPRN		
Listed Building re	ference number:	
Associated mill sit	e:	
Relevant placenar	ne on OS 2nd edition Windmill	
Notes from OS 2nd edition map search:		
Notes from early maps and aerial photograph	Not labelled or present on 1st edition map (although water circles its NGR), labelled 'Windmill (Pumping)' on 2nd edition map and 'Windpump' on 3rd ed. Not present on Mastermap but water circles its location.	
examination:	Seamless AP and Google Earth- obscured by trees. Area not covered by Street View.	
Visited? V	/isit date:	
Notes from field visit:		
Documentary evidence:		
Recommendation		
Further work?		
HER Category:	U	
PRN 34618	Name: Flour Mill	
Project reference	<b>number:</b> 0463	
NGR: SH77737695		
NPRN		
Listed Building reference number:		
Associated mill site:		

# Relevant placename on OS 2nd edition Mill

Notes from OS 2nd edition map search:	Associated with the mill are two mill dams, mill race and sluice
Notes from early maps and aerial photograph examination:	One of the RC Gyffin mills of mill site 460? Labelled 'Flour Mill' on 1st edition, 2nd edition and 3rd edition maps.' The Old Mill' and 'Mill House' are labelled in the complex on Mastermap. One build shown on early maps isn't rep on Mastermap. Mill Race to SW labelled on 1st, 2nd and 3rd editions and rep by 'Edge / Limit' on Mastermap. Mill Dam labelled to N of mill on 2nd and 3rd editions and present but not labelled on 1st ed. It's not labelled on Mastermap but may be present (possibly without water). Tail race appears to meet river just to E of bridge on all 3 early maps. This isn't rep on Mastermap. Seamless AP - Visible buildings are roofed, one is obscured by trees. Street View - building labelled 'The Old Mill' is a Fish and Chip shop - the section of the building visible is unlikely to have any features remaining. The other building visible from the road (Mill House) is still a house. Building behind house isn't visible. Mill race, dam and tail race not visible on street view photos (may still be visible on ground).

Visited? Visit date: Notes from field visit: Documentary evidence:

# Recommendation Further work?

HER Category: U

# PRN 34619 Name: Crushing Mill

Project reference number: 0464

NGR: SH70537695

# NPRN

Listed Building reference number:

Associated mill site:

Relevant placename on OS 2nd edition Mill

Notes from OS Quarry mill 2nd edition map search:

Notes from early 0 maps and aerial photograph examination: 0

Visited? Visit date: Notes from field visit:

Documentary evidence:

Recommendation

Further work?

HER Category:

U

## PRN 34620 Name: Crushing Mill

Project reference number: 0465

NGR:SH71017568

### NPRN

Listed Building reference number:

Associated mill site:

Relevant placename on OS 2nd edition Mill

Notes from OS Quarry mill 2nd edition map search:

Notes from early 0 maps and aerial photograph examination: 0

Visited? Visit date:

Notes from field visit:

Documentary evidence:

#### Recommendation

Further work?

HER Category: U

# PRN 34621 Name: Mill Pond SW of St Bodfan's Church

Project reference number: 0468

NGR: SH65187258

NPRN

Listed Building reference number:

Associated mill site:

Relevant placename on OS 2nd edition Mill Pond

Notes from OS 2nd edition map search:

Notes from early maps and aerial photograph examination:

Present but not labelled on 1st edition map, labelled 'Mill Pond' on 2nd and 3rd edition maps and 'Pond' on Seamless AP. Unclear which is the mill building.

**Visited? Visit date:** 25/03/2012

Notes from field visit:	The pond was not accessible but visible from the road through a fence/hedge. Still in water. Roughly rectangular in shape. Stream runs into the pond from the SW. The 2nd edition map has a sluice in the N corner of the pond, presumably where water exited the pond, but this was not visible/apparent from the road. No obvious mill nearby - the closest buildings are an old school, church, 2 houses not on the 2nd edition map and Pen-bryn-rhodres (now kennels and farm buildings) on far side of A55. Needs further investigation to find any associated features. It would also be useful to get access to the mill pond itself for closer examination.		
Documentary evidence:			
Recommendation Further work? HER Category:	Fieldwork and documentary U		
PRN 34622 Project reference NGR: SH65747253			

**NPRN** 54,193

Listed Building reference number:

Associated mill site:

## Relevant placename on OS 2nd edition

Notes from OS 2nd edition map search:	Mill Race to SE	
Notes from early maps and aerial photograph examination:	Building present but not labelled on the 1st, 2nd and 3rd edition maps and labelled 'Her Felin' on Mastermap. Mill race labelled on 1st, 2nd and 3rd edition maps and represented as water on Mastermap. Sluice labelled on 1st, 2nd and 3rd edition maps where the leat leaves the river. Weir labelled here on 3rd ed. Seamless AP - building is roofed. Trees line the mill race, obscuring view of the feature.	
Visited? V	<b>'isit date:</b> 25/03/2012	
Notes from field visit:	The mill building has been converted to a house, café and garage/workshop. The waterwheel was on the NE side.	
	The leat/mill race is still extant. It leaves the Afon Aber, running NW alongside the road. This area is wooded and overgrown, with boulders and fallen trees. The leat then diverged from the road, travelling NNW then turning NW through open fields. This area is not accessible to the public. The leat then meets the road again and follows the road NNW to the mill. This is the only section of the leat that still contains running water (from a new source presumably). It is the best maintained section and runs through gardens/people's property. The location of the tail race appears to be in an inaccessible area - worth confirming access.	
	2 - Mill buildings in use but retain their relict power systems.	
Documentary evidence:		
Recommendation		

Further work?DocumentaryHER Category:B

## PRN 34623 Name: Felin-hen, Llanfairfechan

Project reference number: 0470 NGR: SH69017436

NPRN

Listed Building reference number: Associated mill site: 0471? Relevant placename on OS 2nd edition Felin Notes from OS 2nd edition map search:

Notes from early<br/>maps and aerial<br/>photographLabelled 'Felin-hen' on 1st, 2nd and 3rd edition maps and on Mastermap. The buildings on the early maps are<br/>present on Mastermap. Water system isn't obvious.scamless AP - buildings are roofed.

**Visited? Visit date:** 26/03/2012

Notes from<br/>field visit:The site appears to be inaccessible to the public. The buildings are partly obscured by a wall but seem to<br/>be roofed and in use.

Documentary evidence:

# Recommendation

Further work?Request to have closer look.HER Category:U

# PRN 34624 Name: Pandy Newydd, Llanfairfechan

Project reference number: 0471

NGR:SH68917422

NPRN Listed Building reference number: Associated mill site: 470? Relevant placename on OS 2nd edition Pandy

Notes from OS 2nd edition map search:	'Nant-y-pandy' area labelled on 2nd edition map. Pandy labelled on Mastermap
Notes from early maps and aerial photograph examination:	
Visited?	Visit date:
Notes from field visit:	
Documentary evidence:	
Recommendatio	n
Further work?	
HER Category:	С
DDN 34625	Name: Nant Upper Mill

# PRN 34625 Name: Nant Upper Mill

0472

**Project reference number:** 

NGR:SH68557435

# NPRN

# Listed Building reference number:

Associated mill site:

Relevant placenar	ne on OS 2nd edition SH68557435	
Notes from OS 2nd edition map search:	Poss pond to S.	
Notes from early maps and aerial photograph examination:	Adjacent bridge is labelled 'Bont y felin' on 1st edition map and 'Pont y felin' on 2nd and 3rd eds and on Mmap. Pond, leat and sluice to S on 1st and 2nd eds. Pond is squared off and labelled as a reservoir on 3rd ed map. Mastermap shows that building has been replaced or greatly modified and the pond and sluice has	
Visited? V	isit date: 26/03/2012	
Notes from field visit:	No traces survive - the mill, mill pond and leats have been built over.	
Documentary evidence:	Caernarfon Archives XD2/14353. Land was proposed to be sol on Saturday 14th October 1865 as part of a larger development scheme. The development never happened.	

# Recommendation **Further work?**

**HER Category:** 

D

# PRN 34626 Name: Nant-y-felin-fach river/valley,Llanfairf

Project reference number: 0473

NGR: SH67047376

# NPRN

Listed Building reference number:

Associated mill site:

Relevant placename on OS 2nd edition Felin

Notes from OS Must relate to a mill? 2nd edition map search:

Notes from early Labelled Nant-y-felin-fach alongside river on 1st, 2nd and 3rd edition maps. maps and aerial photograph examination:

Visited? Visit date:

Notes from field visit:

Documentary evidence:

#### Recommendation

Further work?

HER Category: U

# PRN 34627 Name: Melin Cefn-Llanfair, Rhyd-y-Clafdy

**Project reference number:** 0482

NGR: SH32683639

NPRN 411,682

Listed Building reference number:

Associated mill site:

# Relevant placename on OS 2nd edition

Notes from OS 2nd edition map search:	RC site. Wrong NGR? Is this mill site 0056?
Notes from early maps and aerial photograph examination:	No feature here on 1st, 2nd or 3rd edition maps or on Mastermap. RC description states it is present on the 1st, 2nd and 3rd edition maps, that it had a long leat and kiln and that it has been converted.
	Could be mill site 0056 which has a similar name?

Visited? Visit date:

Notes from field visit:

Documentary evidence:

Recommendation Further work?

HER Category: U

# PRN 34628 Name: Felin Brithdir, Mill Farm House

Project reference number: 0483

NGR:SH53004600

NPRN 24,663; 26,450

Listed Building reference number:

Associated mill site:

Relevant placename on OS 2nd edition

Notes from OS RC site. Approx NGR? 2nd edition map search:

Notes from early<br/>maps and aerial<br/>photograph<br/>examination:No feature here on OS 1st, 2nd and 3rd edition maps or on Mastermap. Probably an approx NGR.No description on Coflein for either NPRN.

Visited? Visit date: Notes from field visit:

Documentary evidence:

Recommendation

Further work? HER Category: U

PRN 34629Name:Mill Nr Ysgoldy BridgeProject reference number:0484NGR: SH63525144

. . . . . . .

**NPRN** 24,682

Listed Building reference number:

## Associated mill site:

# Relevant placename on OS 2nd edition

Notes from OS 2nd edition map search:	RC site. Possibly inacurrate NGR.
Notes from early maps and aerial photograph examination:	No mill labelled here on the OS 1st, 2nd or 3rd edition maps or on Mastermap. No description on Coflein. The NGR is on the bridge, which is a LB. The LB description doesn't mention a mill. HER and Coflein descriptions for the bridge also don't mention a mill.
Visited? V	isit date:
Notes from field visit:	
Documentary evidence:	
Recommendation	
Further work?	
HER Category:	U

PRN -	Name:	Vinegar Mill, Caernarfon
Project reference number:		0440

NGR:SH47956299

# NPRN

Listed Building reference number:

Associated mill site:

Relevant placename on OS 2nd edition Mill

Notes from OS Might be 'Hill'. From Anglesey 2inch 1st edition map. 2nd edition map search:

Notes from early Vinegar Hill maps and aerial photograph examination:

Visited? Visit date:

Notes from field visit:

Documentary evidence:

Recommendation Further work? HER Category:

# **APPENDIX II: SCHEDULING CRITERIA**

# Medieval and Post-Medieval Scheduling Enhancement Project

# Rick Turner, Cadw 14/6/2011

# Introduction:

The purpose of this paper is to put forward scheduling criteria for the recommendation of mill sites from the medieval and post-medieval periods for scheduling. The basic criteria for the enhancement project as a whole will apply first, and will act as a filter on the existing information. These are:

- 1. That the class of site is currently under-represented on the schedule of ancient monuments in Wales.
- 2. That consideration will be given to what are primarily archaeological sites, ie earthworks, ruinous structures or buried remains.
- 3. That there are published lists of sites or the class is comprehensively represented on the HERs.
- 4. That work can be completed within one financial year.
- 5. That scheduling criteria are agreed with Cadw in advance.

Criteria 1 has been shown to apply and a list of currently scheduled sites will be tabled at the meeting. Criteria 2 will act as a main filter on the list of sites to be reviewed. All trusts, with help from RCAHMW and the Welsh Mills Society, now know what data sources are available to them. The projects are to be reported on within financial years and this paper puts forward scheduling criteria.

# Types of Mill Sites:

I think that it is impossible with the data available to us to classify mills by what they produced. The documentary evidence is too patchy, the form of mill is not likely to be diagnostic and mills may have changed their products with time. It is therefore proposed to consider this class of site on the basis of their power sources. Following the classification given in David Crossley, 1990, *Post-Medieval Archaeology in Britain*, Leicester, chapter 6, these are:

- 1. Horse-powered mills
- 2. Windmills
- 3. Watermills
- 4. Tidal Mills

Three of these four types can be dealt with quickly under the Secretary of State's *Rarity* criteria. Any example of a horse-powered mill considered to date from pre-1750 should be recommended for scheduling. The use of horse gins in association with agricultural buildings will almost certainly post-date 1750. Any well-preserved windmill mound or cropmark showing a post-mill setting should be recommended for scheduling. In most cases, tower mills will be listed. Scheduling can be applied to derelict towers especially if they stand on earlier mounds. Tidal mills have very local distributions, and GAT have already undertaken a study on surviving examples on Anglesey. At other sites

such as Carew, the mill building and dam are listed and the pond area is scheduled. Any additional examples should be considered for scheduling.

# Watermills:

This is by far the largest category and can be broken down into different types of location/current usage.

- 1. Relict mill sites with evidence for their water power systems.
- 2. Mill buildings in use but retaining their relict power systems.
- 3. Mill buildings and their power systems both remain in use.
- 4. Mill buildings which survive but evidence for their power systems have been lost or buried.

It is my opinion that only the first two types can be considered for scheduling. We can discuss whether this project might make separate recommendations for listing the best preserved and currently unlisted structures falling into types 3 and 4.

Having broken this class down into the four types, it should be possible to apply the SoS's criteria to those in types 1 and 2.

*Period:* All sites identifiable on the 1<sup>st</sup> edition OS, earlier maps or documents, which use a pre-1750 level of technology.

*Rarity:* This is not a rare category so we are looking for well-preserved examples which portray 'the typical and commonplace'.

- *Documentation:* The meeting with RCAHMW and the welsh Mills Society should have narrowed this down. Also Ken's rapid search method based on 1st edition OS and modern A/Ps should be applied in all areas, so we are looking for documentation beyond this. Special examples might be presence on pre-1750 estate maps or disputes over water rights in specific catchments, where the documents enhance the physical evidence.
- *Group Value*: This applies particular to type 2, where the mill may be listed and we are looking to schedule the power system, eg as at St Davids. Could also apply to the direct association with a manorial complex or within a village where there are other designated assets.
- *Survival/condition:* This will need to be high both in the horizontal extent and in the vertical standing.
- *Fragility/Vulnerability:* Probably not a very important criteria unless some immediate threats can be shown.
- *Diversity:* Not particularly relevant as we are looking at a well-defined class of sites.
- *Potential:* Probably applies best to sites suspected of early abandonment or use of unusual types of or primitive waterwheels.



Gwynedd Archaeological Trust Ymddiriedolaeth Archaeolegol Gwynedd



Craig Beuno, Ffordd y Garth, Bangor, Gwynedd. LL57 2RT Ffon: 01248 352535. Ffacs: 01248 370925. email:gat@heneb.co.uk