TREGARON AERIAL PHOTOGRAPHY 2006





TREGARON AERIAL PHOTOGRAPHY 2009-10





TREGARON AERIAL PHOTOGRAPHY 2013-14





TREGARON AERIAL PHOTOGRAPHY 2016



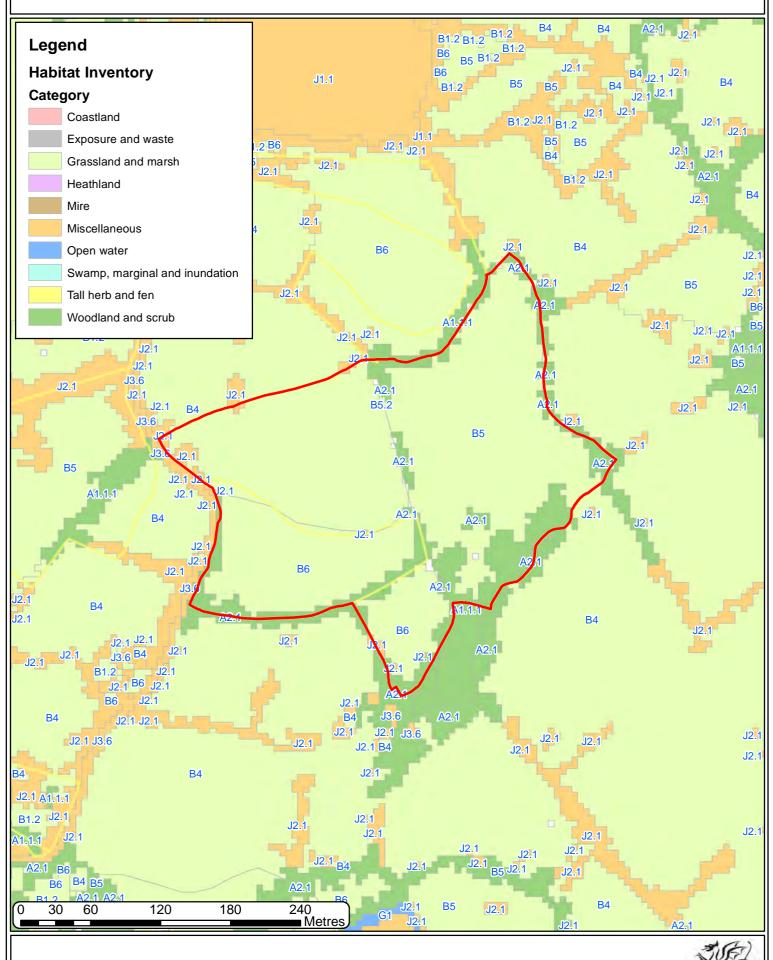


TREGARON AERIAL PHOTOGRAPHY CIR 2014

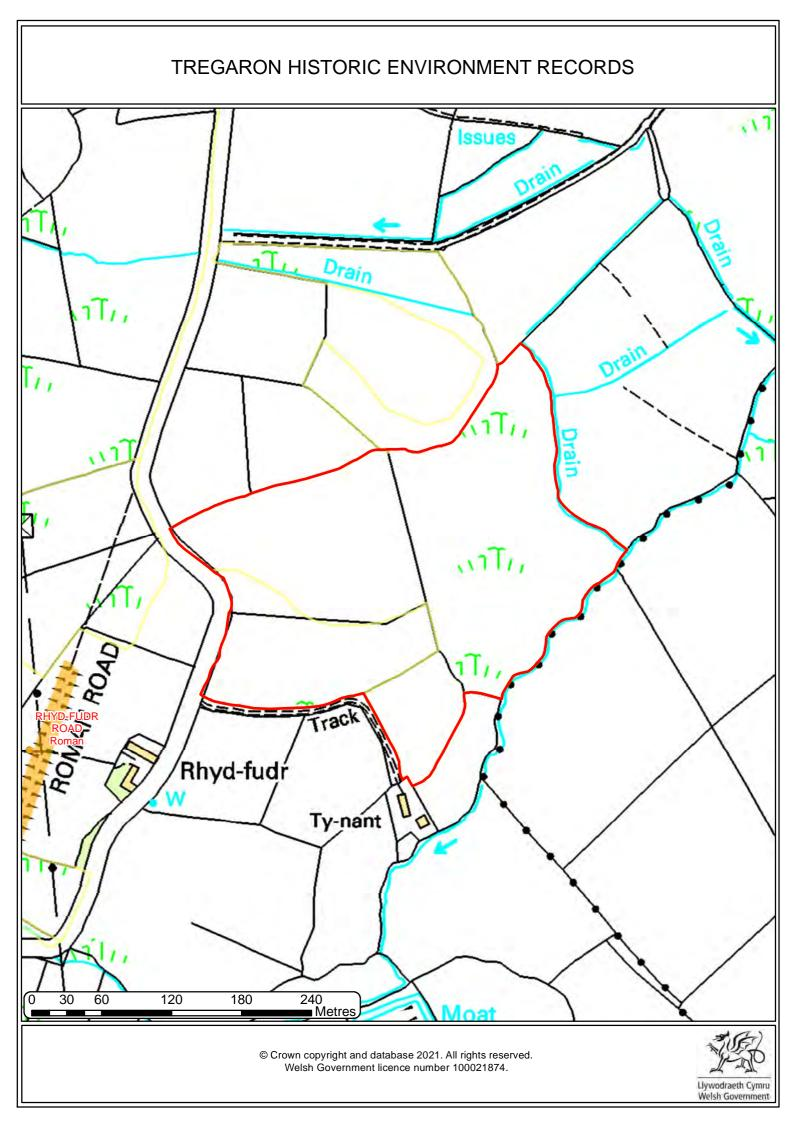


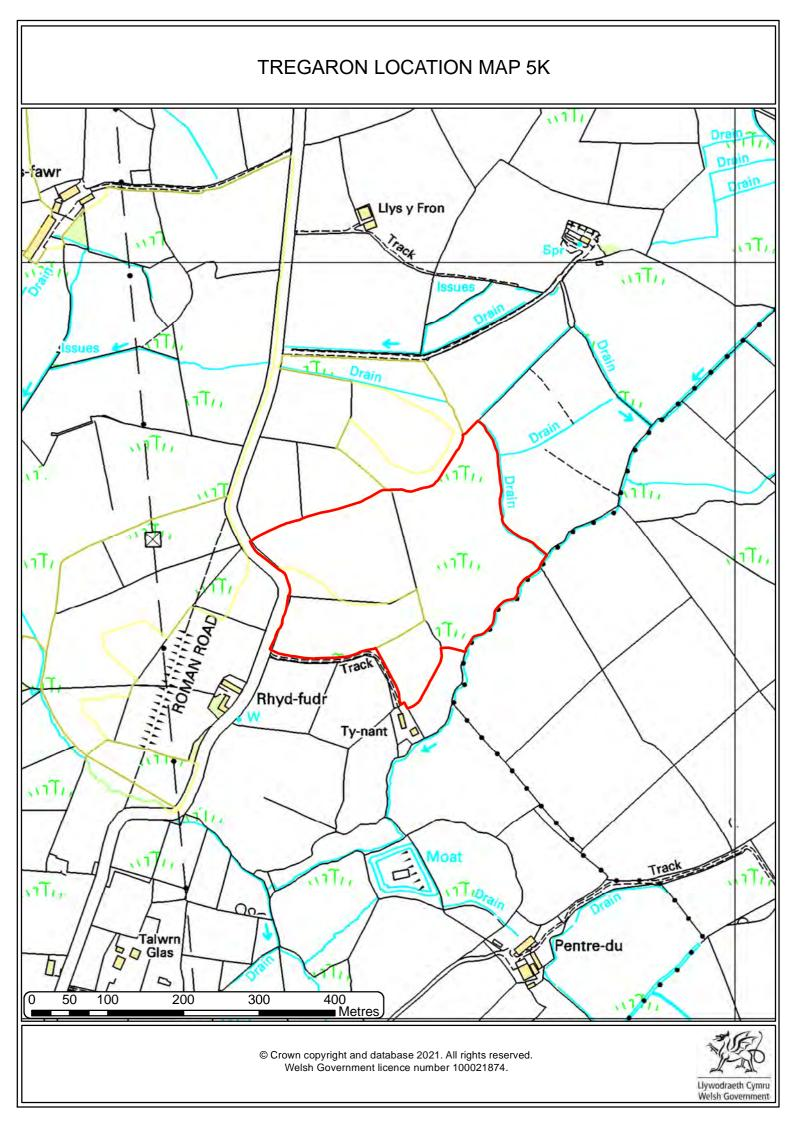


TREGARON HABITAT INVENTORY OF WALES









TREGARON LOCATION MAP 25K Henbant Lledrod Burnt Spr Penlan Brynarth Bryn-garw 244 Cors Ian Nature Reserve Pwllpridd 295 297 Cattle Grid Bwich m-grogn 229 Comins Pen-y-banc Hafod Cattle Grid Ffoshelyg Eithin Esgair-y-gors Dolau Bronnant/ Bronant Gwenhafdre Isaf Caebalcog 229 Cefnllwyr 219 Blaen-yr-esgair-isaf Mynydd-brith Blaen yr-esgair Esgair Esgairgors-fach 175 258 Pontargamdd O 250 500 1000 1500 2000 Metres © Crown copyright and database 2021. All rights reserved. Welsh Government licence number 100021874. Llywodraeth Cymru Welsh Government

TREGARON PHASE 1

