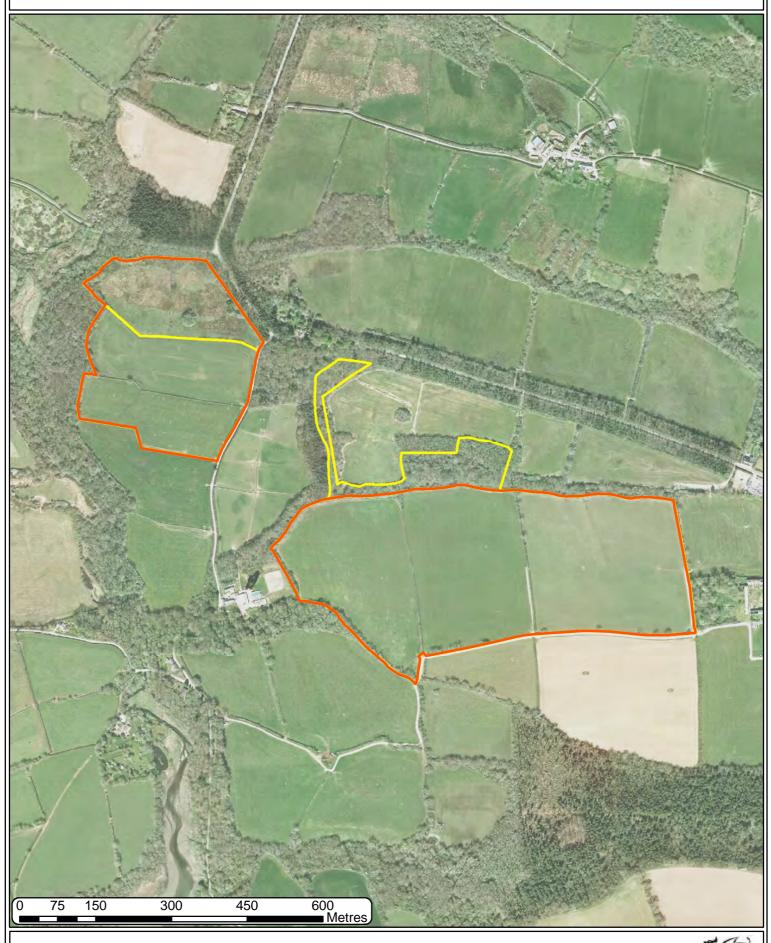
PICTON AERIAL PHOTOGRAPHY 2009-10





PICTON AERIAL PHOTOGRAPHY 2013-14



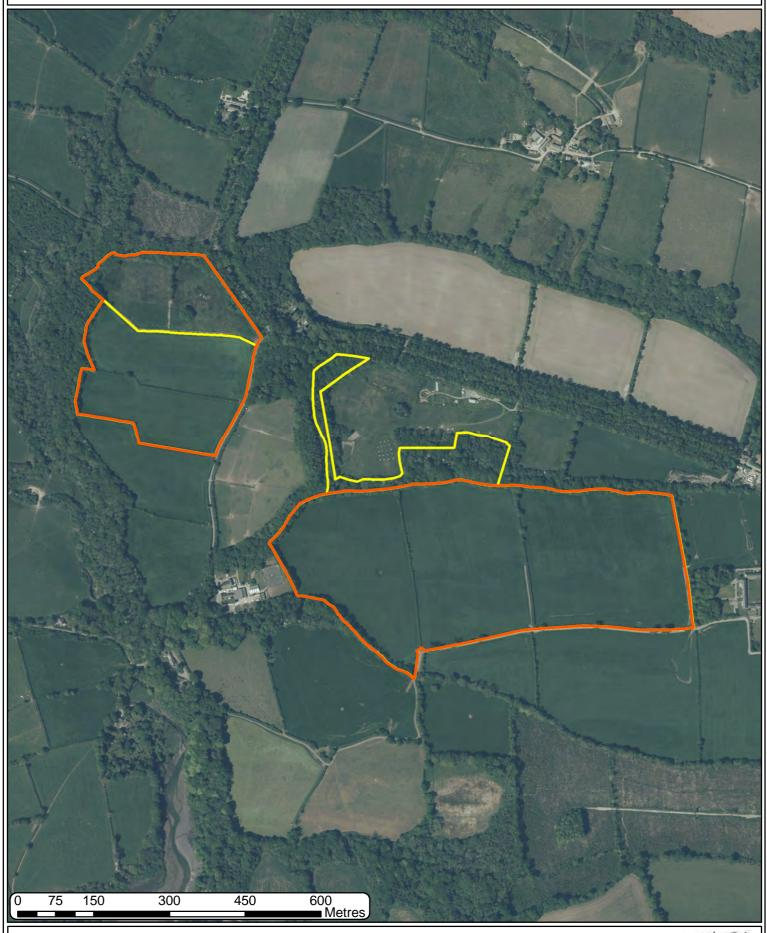


PICTON AERIAL PHOTOGRAPHY 2016





PICTON AERIAL PHOTOGRAPHY 2020



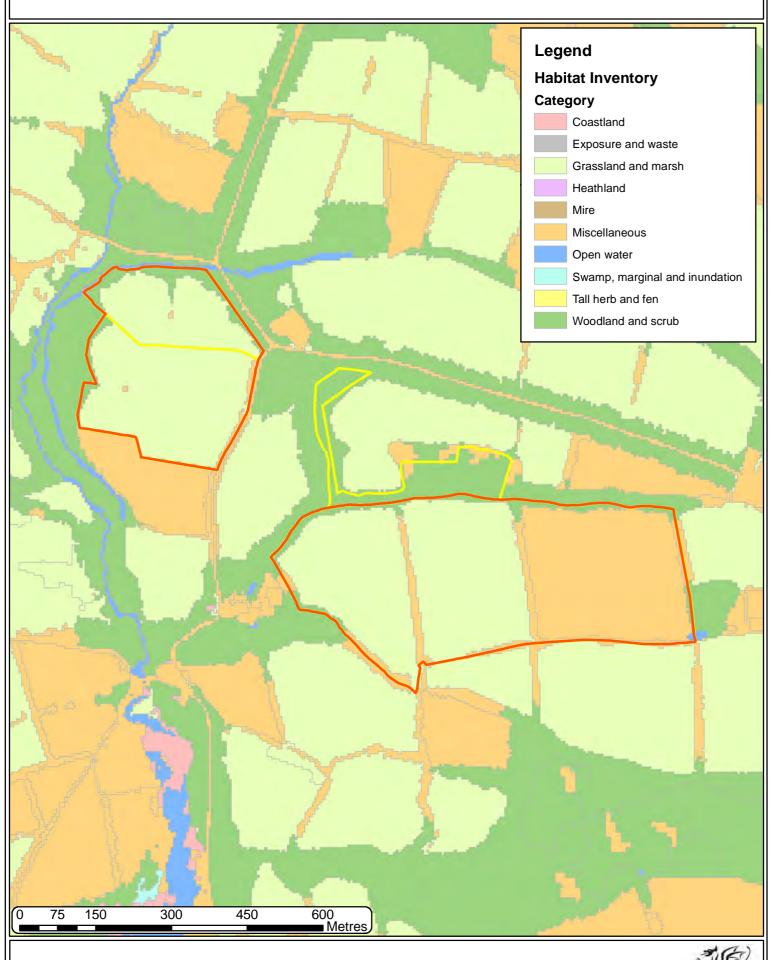


PICTON AERIAL PHOTOGRAPHY CIR 2020

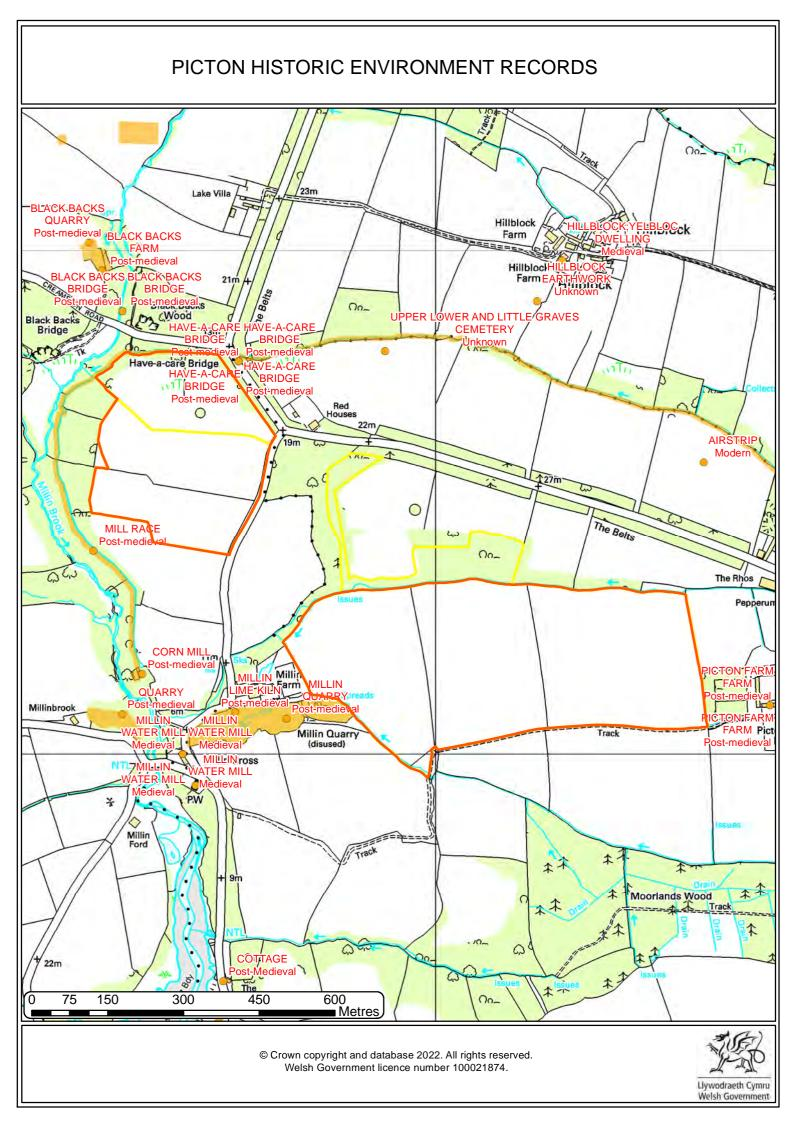


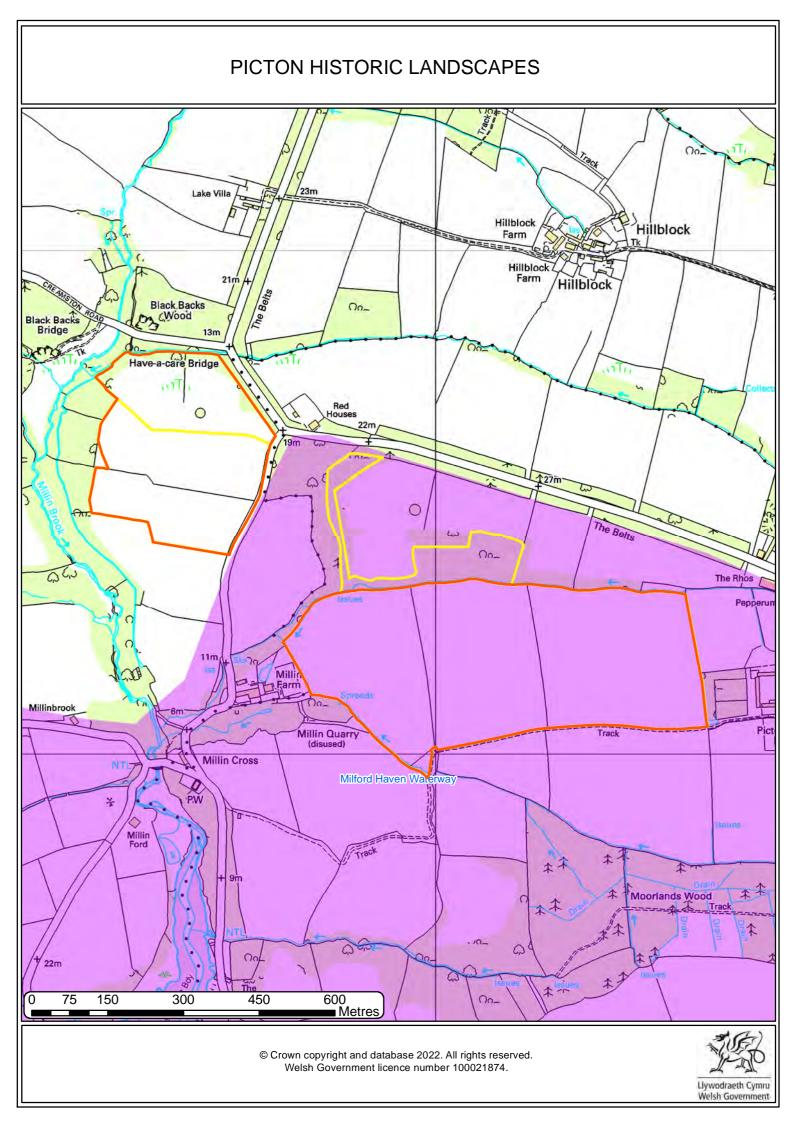


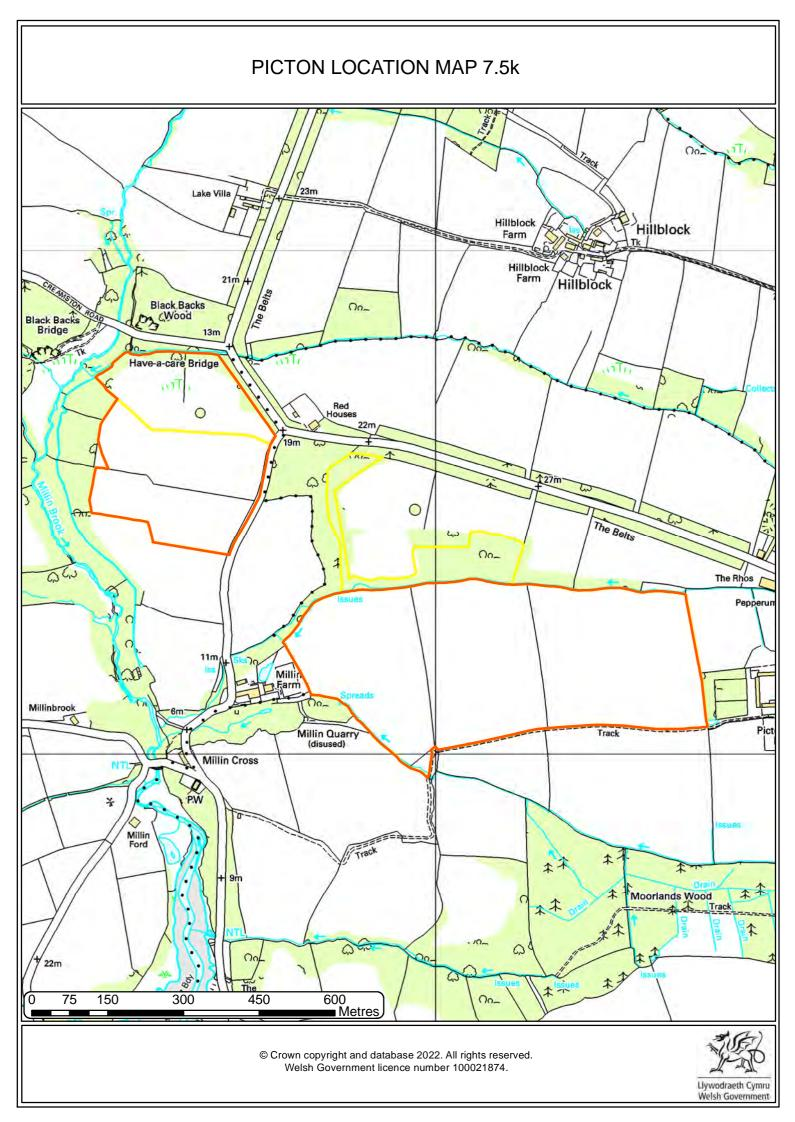
PICTON HABITAT INVENTORY OF WALES





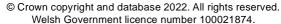






PICTON LOCATION MAP 25K







PICTON NATIONAL FOREST INVENTORY Broadleaved Lake Villa 23m Hillblock Hillblock Farm Hillblock & Broadleaved 21n Hillblock Black Backs VFelled **Broadleaved** 13m Have-a-care Bridge oung trees Broadleaved 0 **Broadleaved** Mixed mainly conifer Conifer The Belts Broadleaved The Rhos Pepperun Millin Millinbrook **Broadleaved** Millin Quarry Track Millin Cross × Millin Ford Moorlands Wood Felled Track Broadleaved 22m O 75 150 300 450 600 Metres © Crown copyright and database 2022. All rights reserved. Welsh Government licence number 100021874. Llywodraeth Cymru Welsh Government

PICTON NATIONAL PARK Lake Villa 23m Hillblock Farm Hillblock Hillblock Farm 21m Hillblock Black Backs (Wood no-Black Backs Bridge 13m Have-a-care Bridge 0 The Belts 00-The Rhos Pepperun Millin Pembrokeshire Coast Millinbrook Millin Quarry (disused) Millin Cross × Millin Ford Moorlands Wood 1 22m 600 Metres 75 150 300 450 © Crown copyright and database 2022. All rights reserved. Welsh Government licence number 100021874. Llywodraeth Cymru Welsh Government

PICTON PHASE 1

