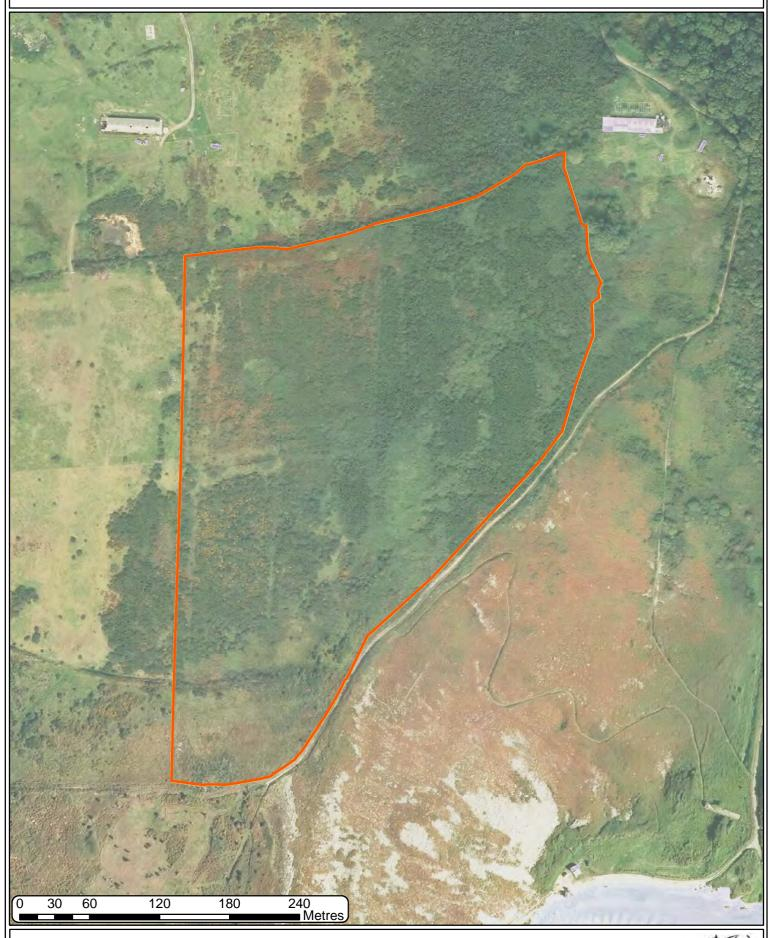
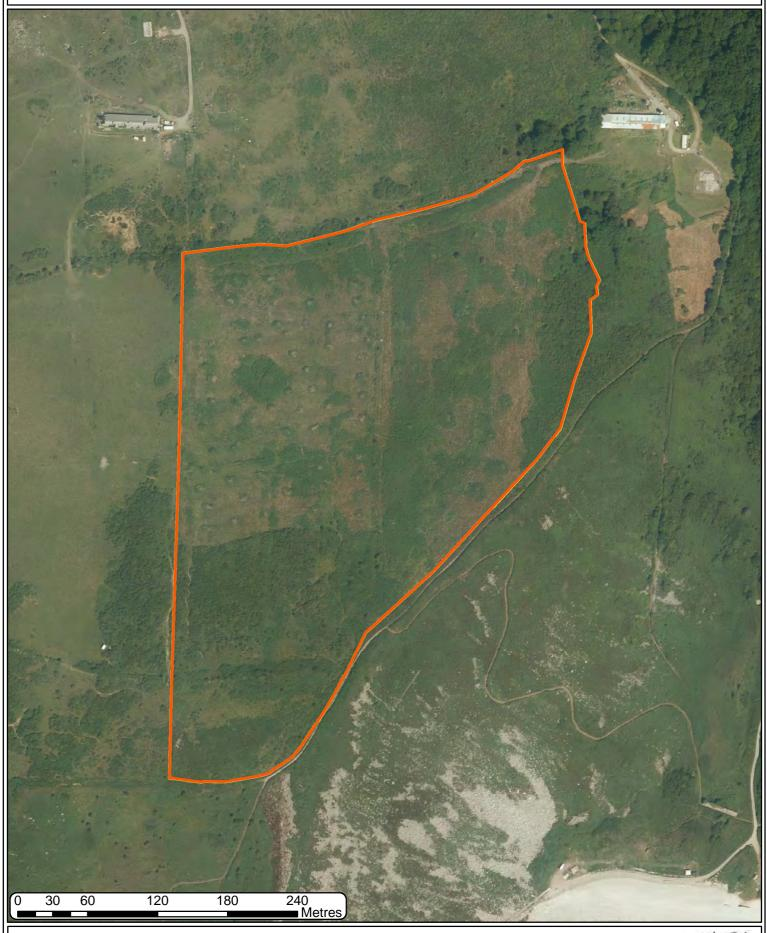
# PENDINE AERIAL PHOTOGRAPHY 2009-10



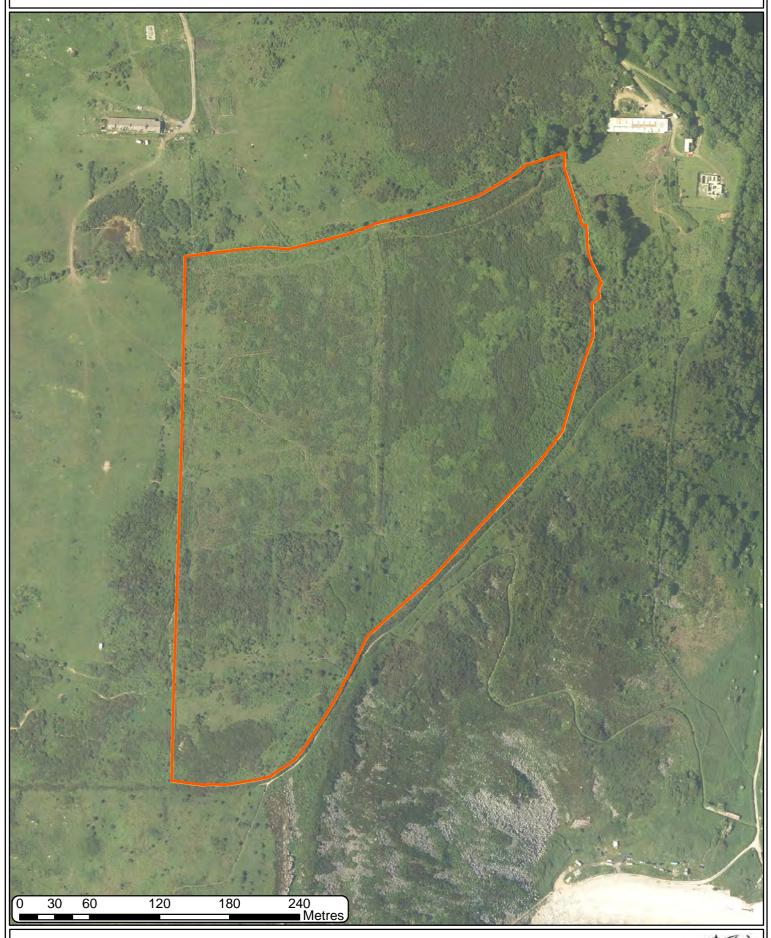


# PENDINE AERIAL PHOTOGRAPHY 2013-14



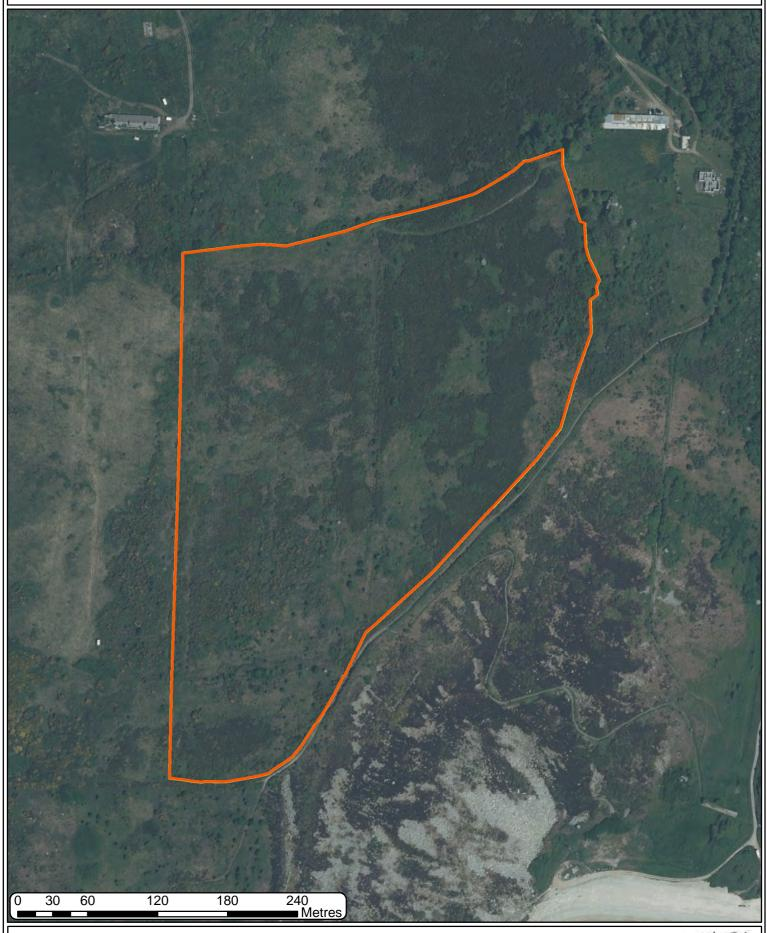


# PENDINE AERIAL PHOTOGRAPHY 2018



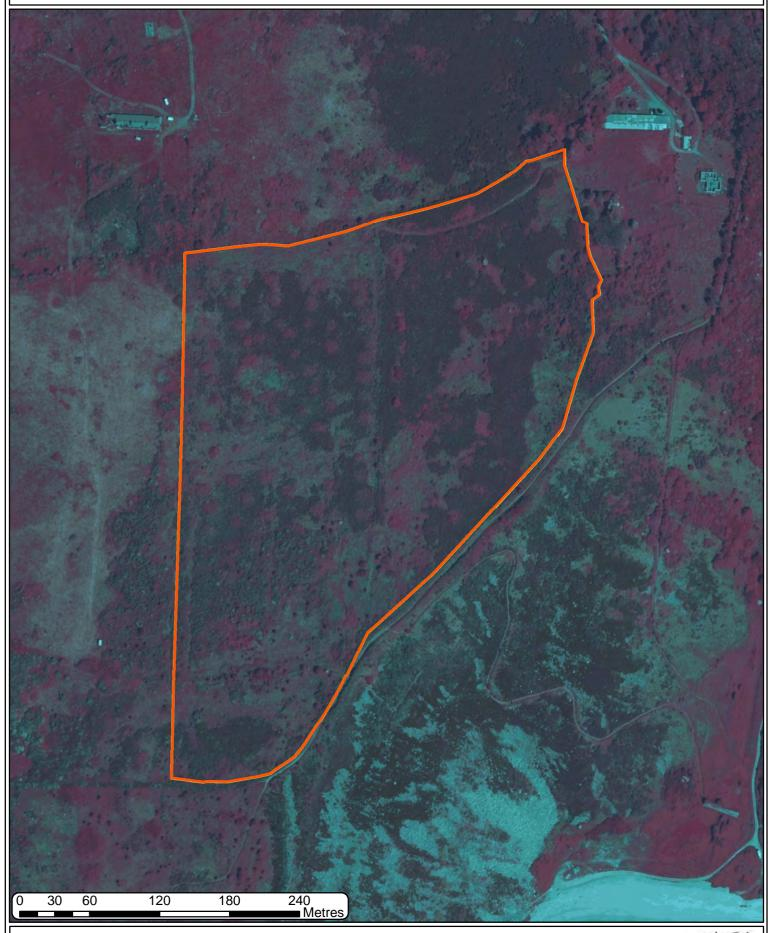


# PENDINE AERIAL PHOTOGRAPHY 2020



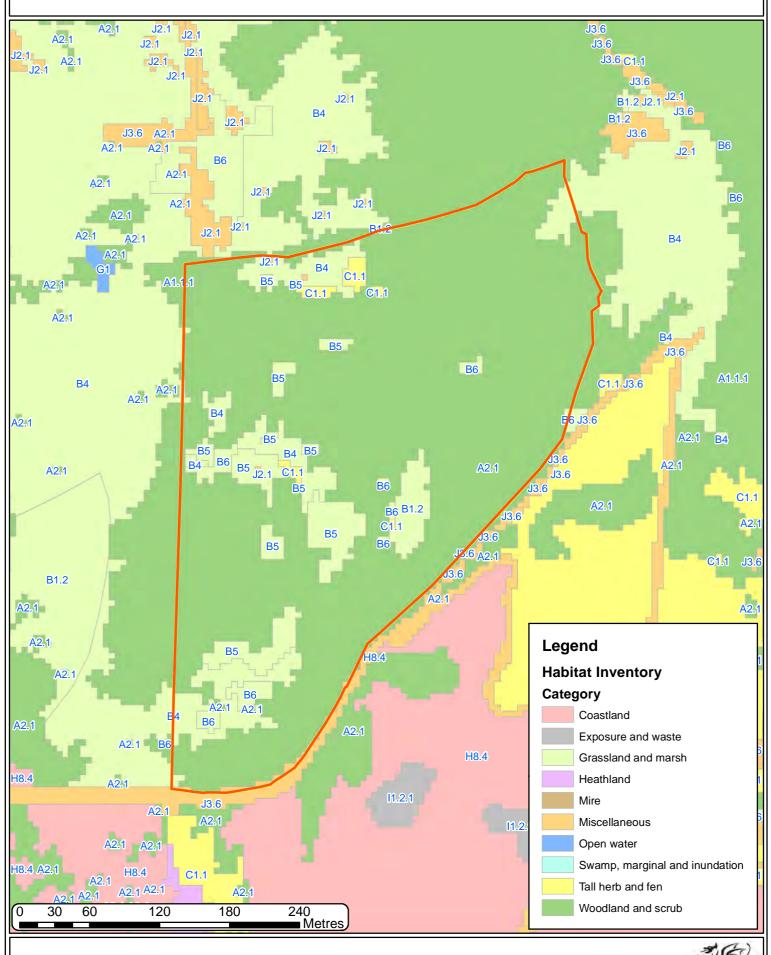


# PENDINE AERIAL PHOTOGRAPHY CIR 2020

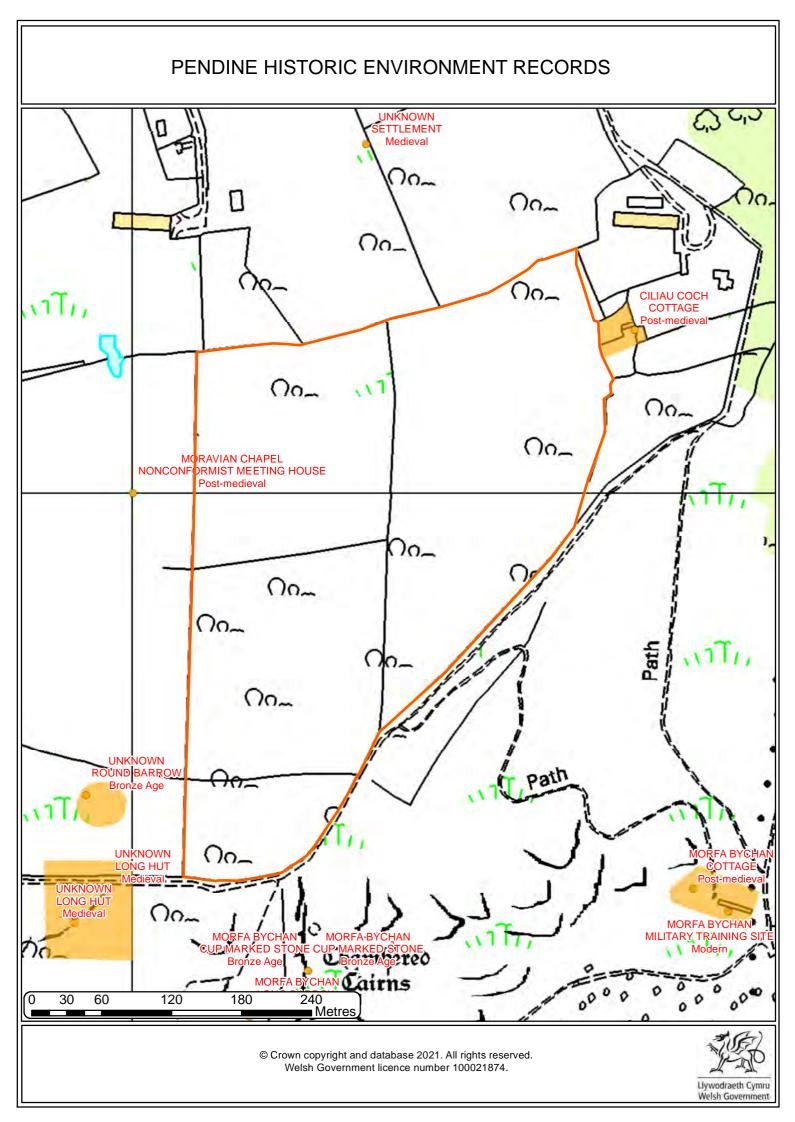


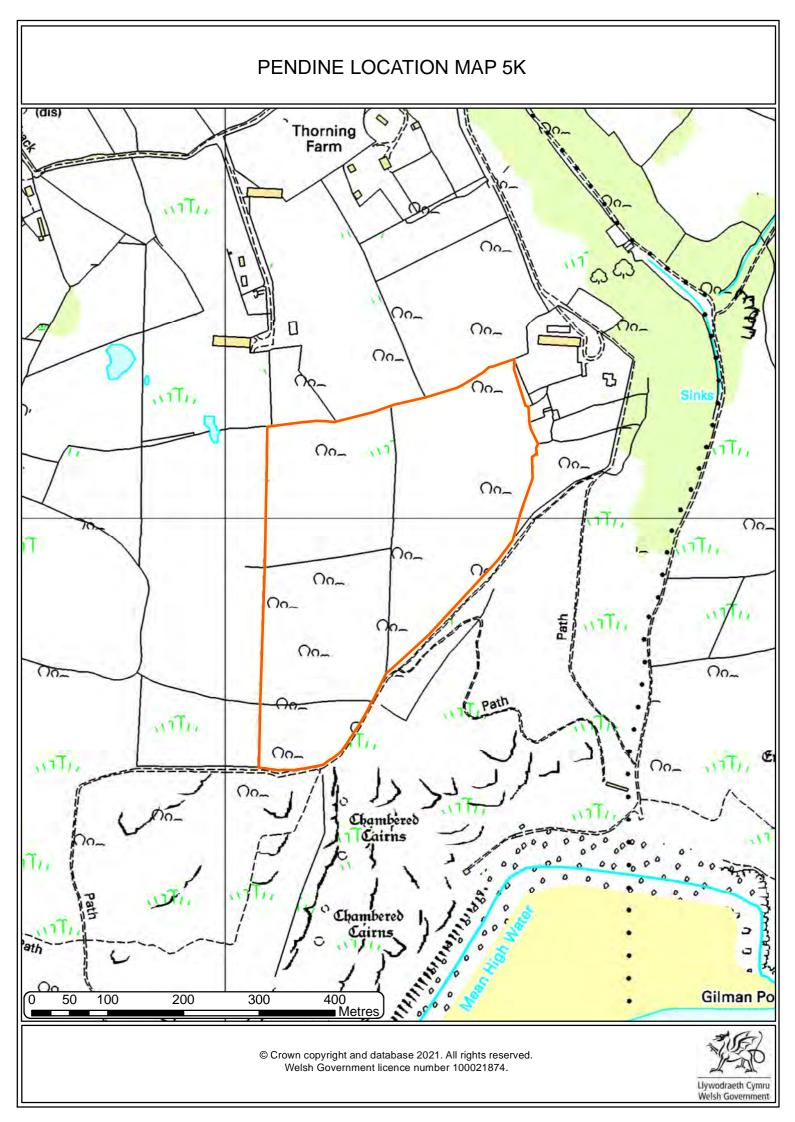


#### PENDINE HABITAT INVENTORY OF WALES

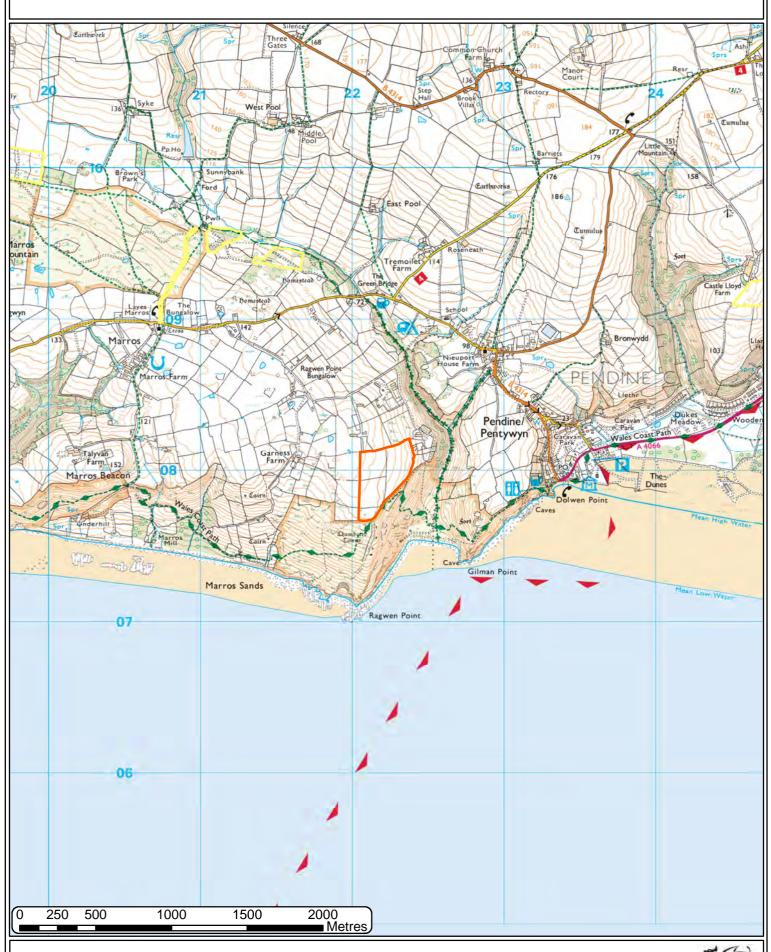








#### PENDINE LOCATION MAP 25K





#### PENDINE PHASE 1

