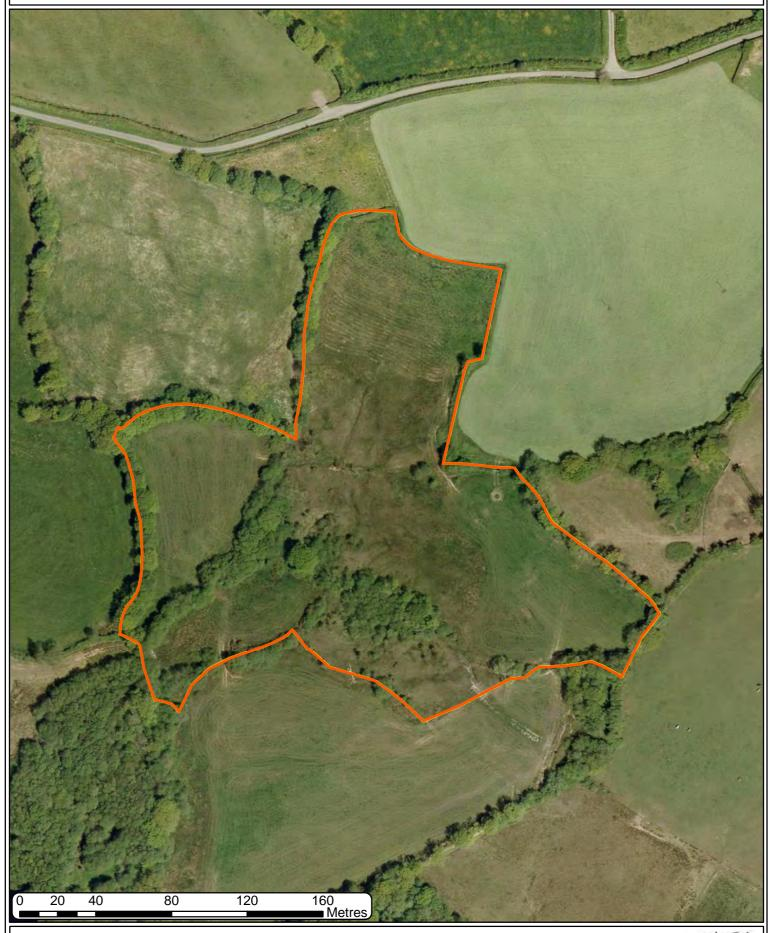
# GORSLAS AERIAL PHOTOGRAPHY 2009-10





# GORSLAS AERIAL PHOTOGRAPHY 2013-14





# **GORSLAS AERIAL PHOTOGRAPHY 2018**





# GORSLAS AERIAL PHOTOGRAPHY 2020



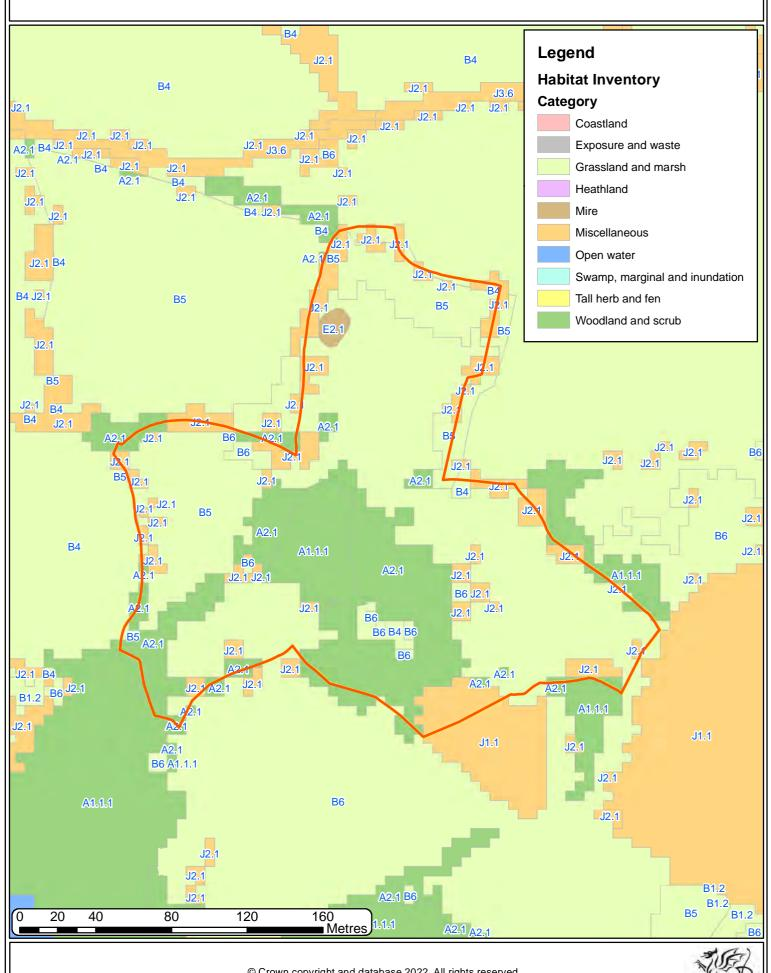


# GORSLAS AERIAL PHOTOGRAPHY CIR 2020

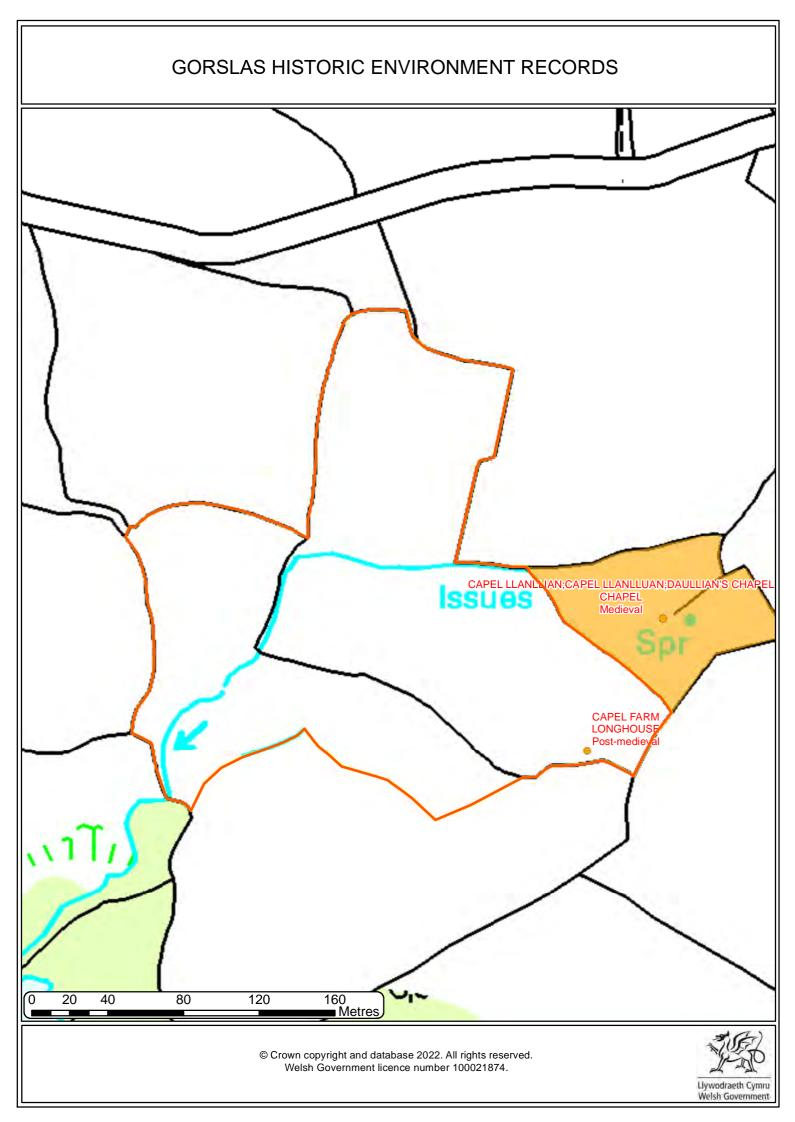


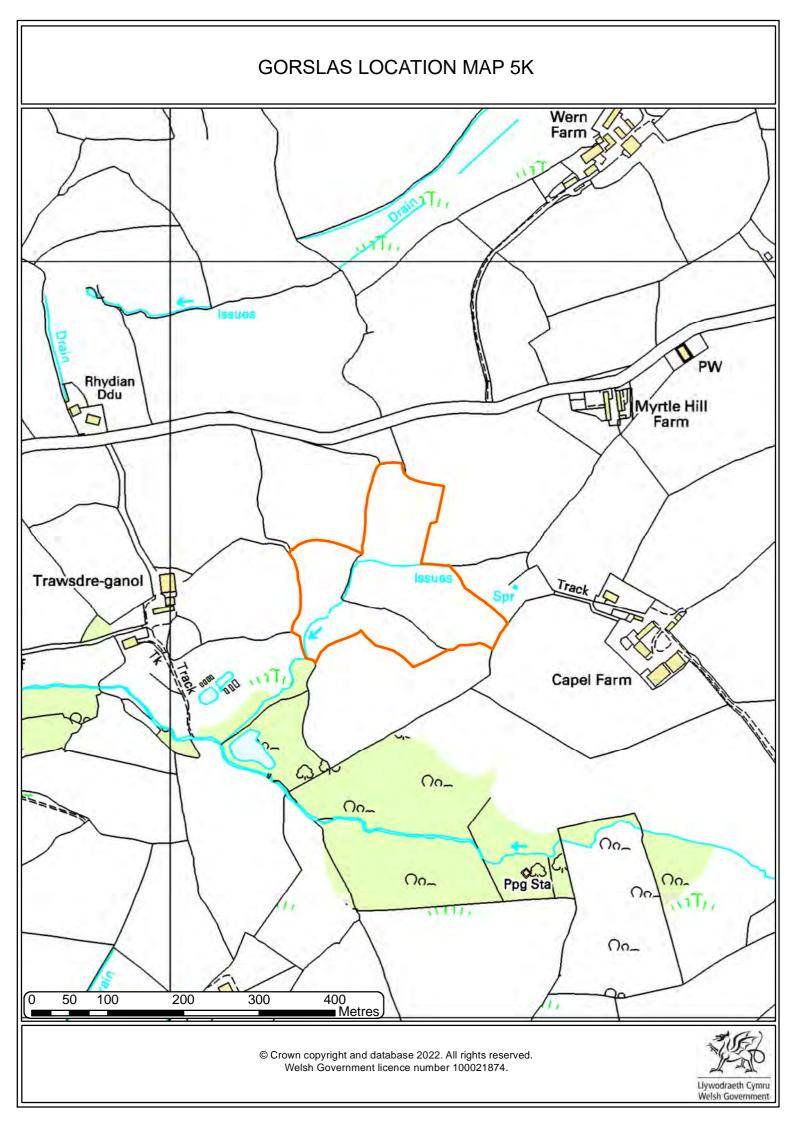


#### **GORSLAS HABITAT INVENTORY OF WALES**

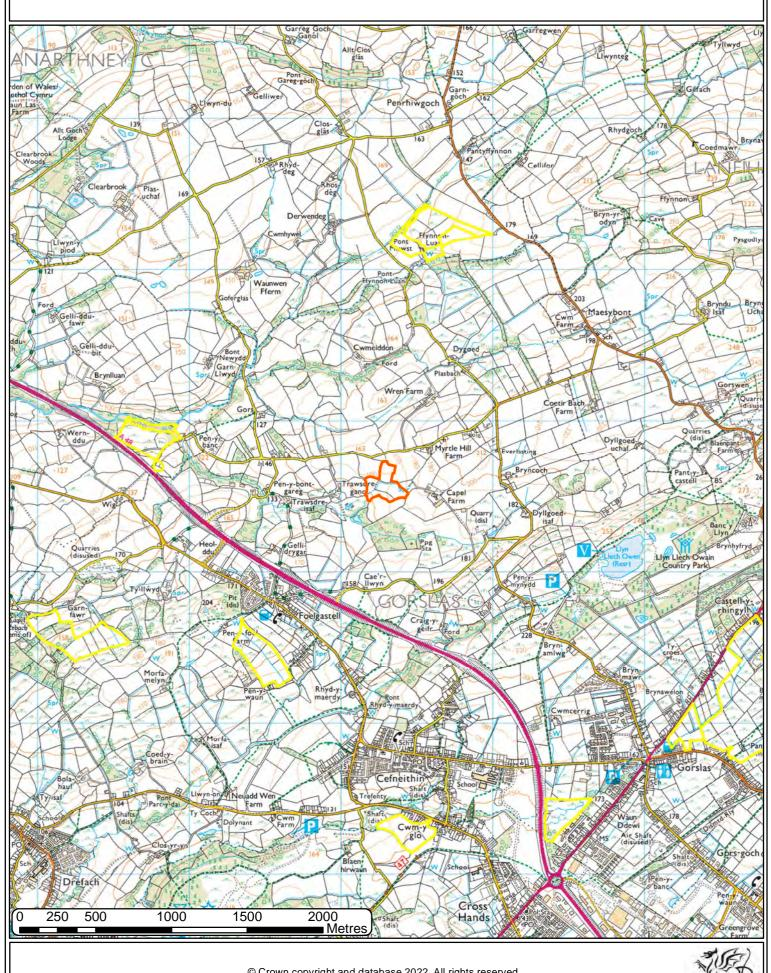








#### **GORSLAS LOCATION MAP 25K**



© Crown copyright and database 2022. All rights reserved. Welsh Government licence number 100021874.



#### **GORSLAS PHASE 1**

