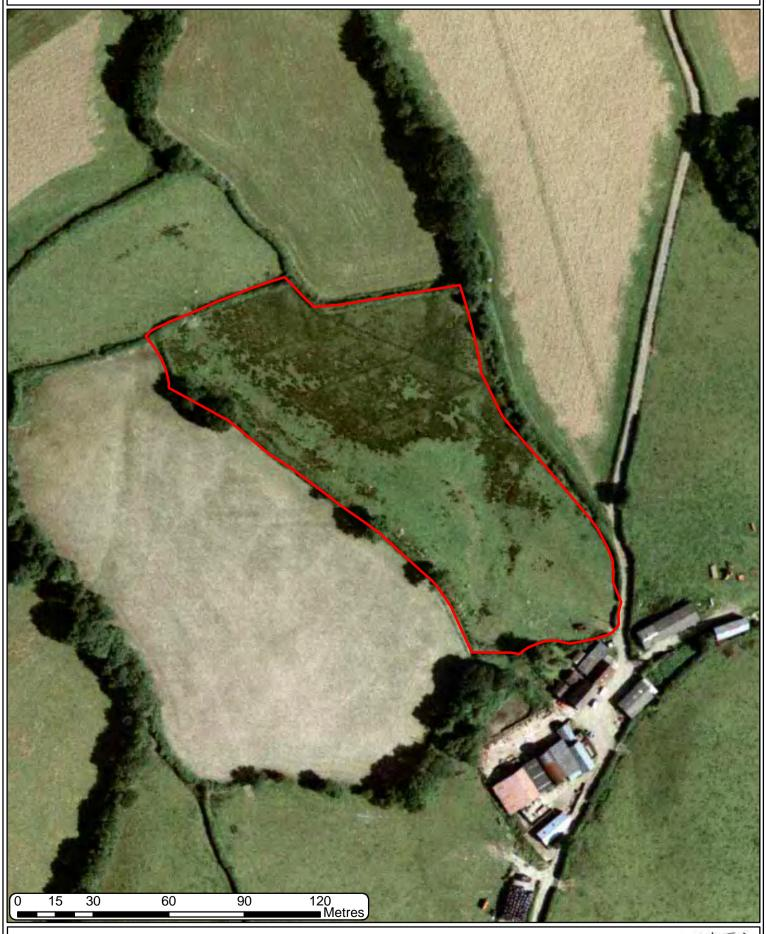
### S048 2017 TIRCELYN CWMDU AERIAL PHOTOGRAPHY 2000-01





## S048 2017 TIRCELYN CWMDU AERIAL PHOTOGRAPHY 2006



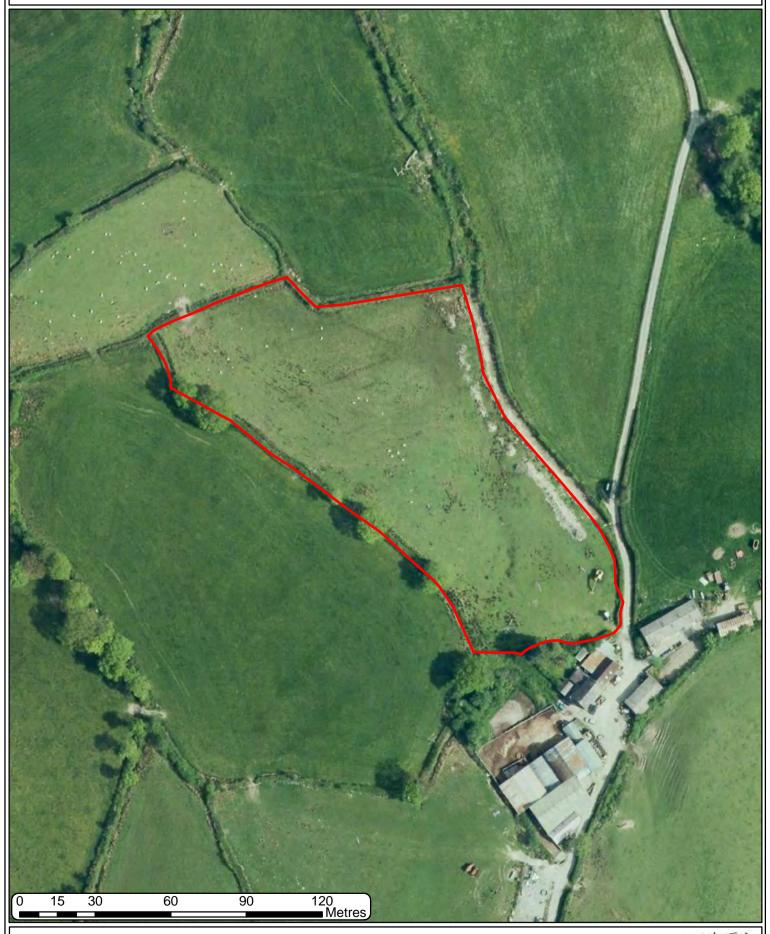


## S048 2017 TIRCELYN CWMDU AERIAL PHOTOGRAPHY 2009-10





## S048 2017 TIRCELYN CWMDU AERIAL PHOTOGRAPHY 2013-14






## S048 2017 TIRCELYN CWMDU AERIAL PHOTOGRAPHY CIR 2014

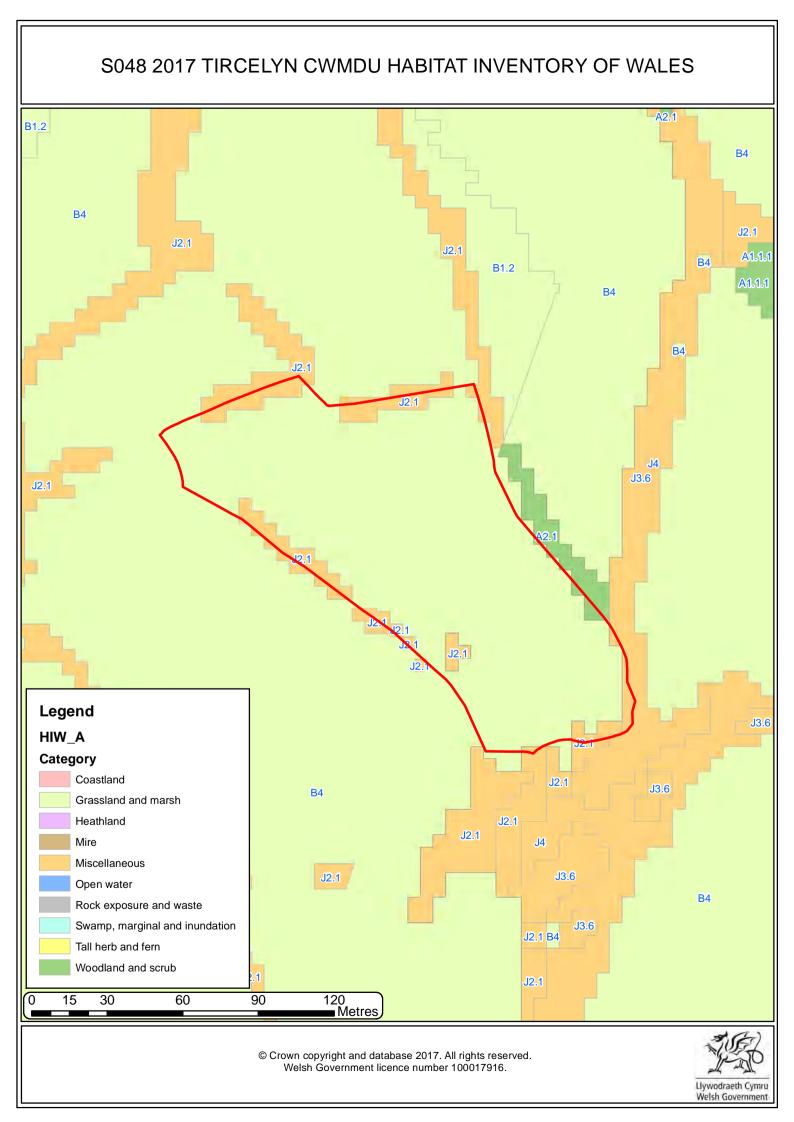


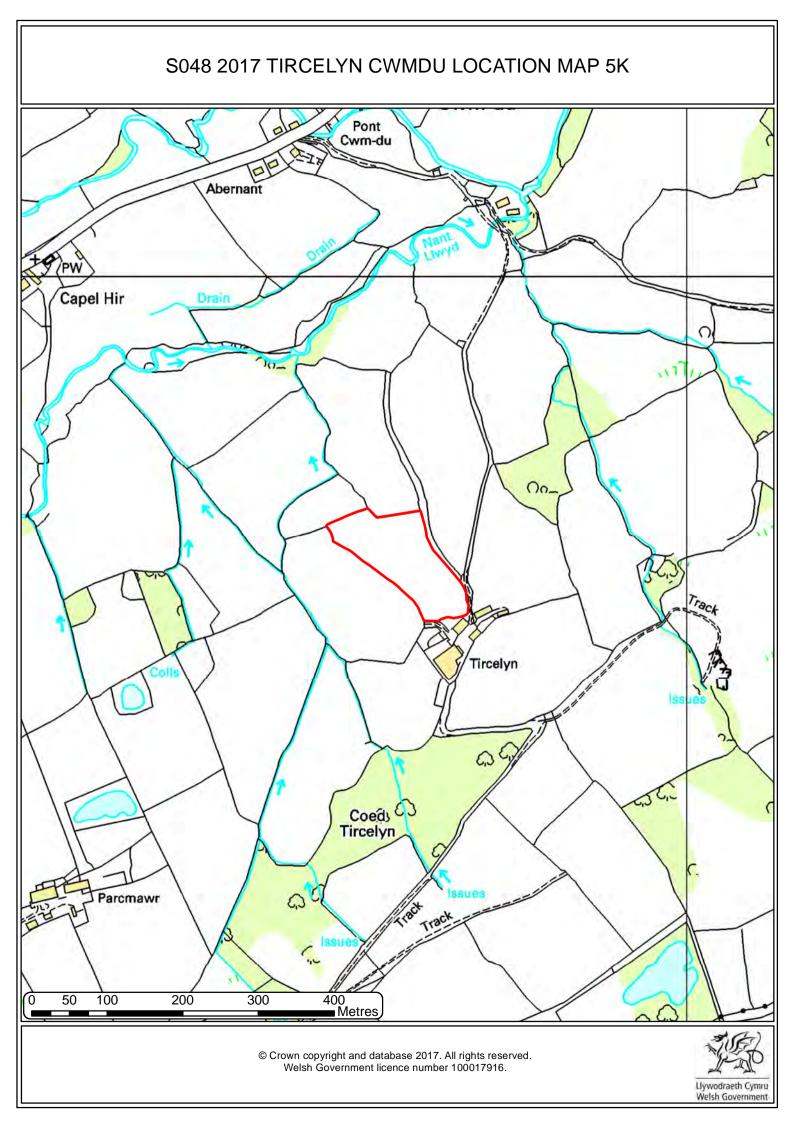


## S048 2017 TIRCELYN CWMDU CwRS 2013 CIR

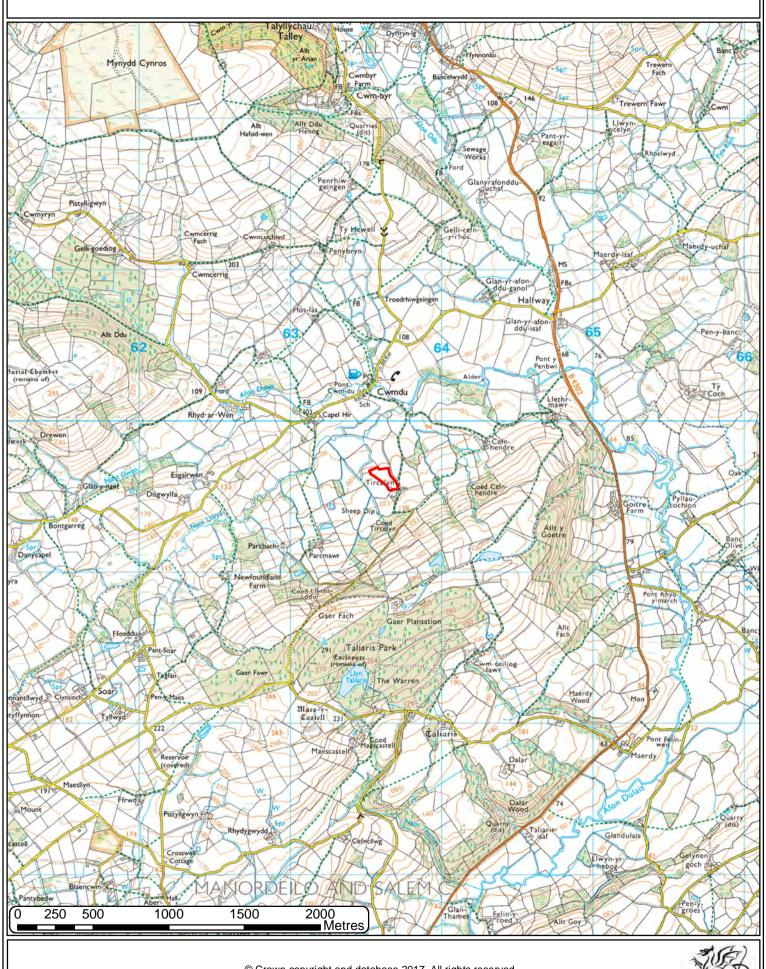


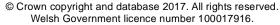






#### S048 2017 TIRCELYN CWMDU LOCATION MAP 25K







# S048 2017 TIRCELYN CWMDU PHASE 1 A.1.1.1 B.4 B.4 Legend **Phase I Habitats Primary level categories** Coastland Grassland and marsh Heathland Mire J.3.6 Miscellaneous Open water Rock exposure and waste Swamp, marginal and inundation Tall herb and fern Woodland and scrub



120 Metres

15

30

60

90