# **CRYMYCH AERIAL PHOTOGRAPHY 2006**





# CRYMYCH AERIAL PHOTOGRAPHY 2009-10





# CRYMYCH AERIAL PHOTOGRAPHY 2013-14





# **CRYMYCH AERIAL PHOTOGRAPHY 2018**



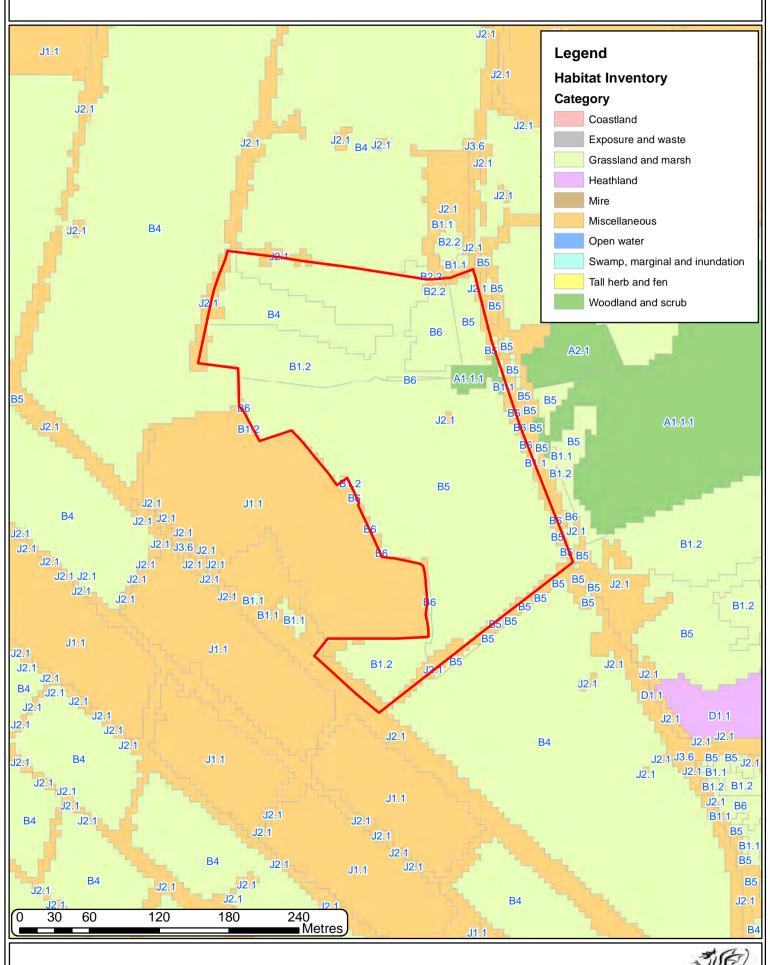


# CRYMYCH AERIAL PHOTOGRAPHY CIR 2014

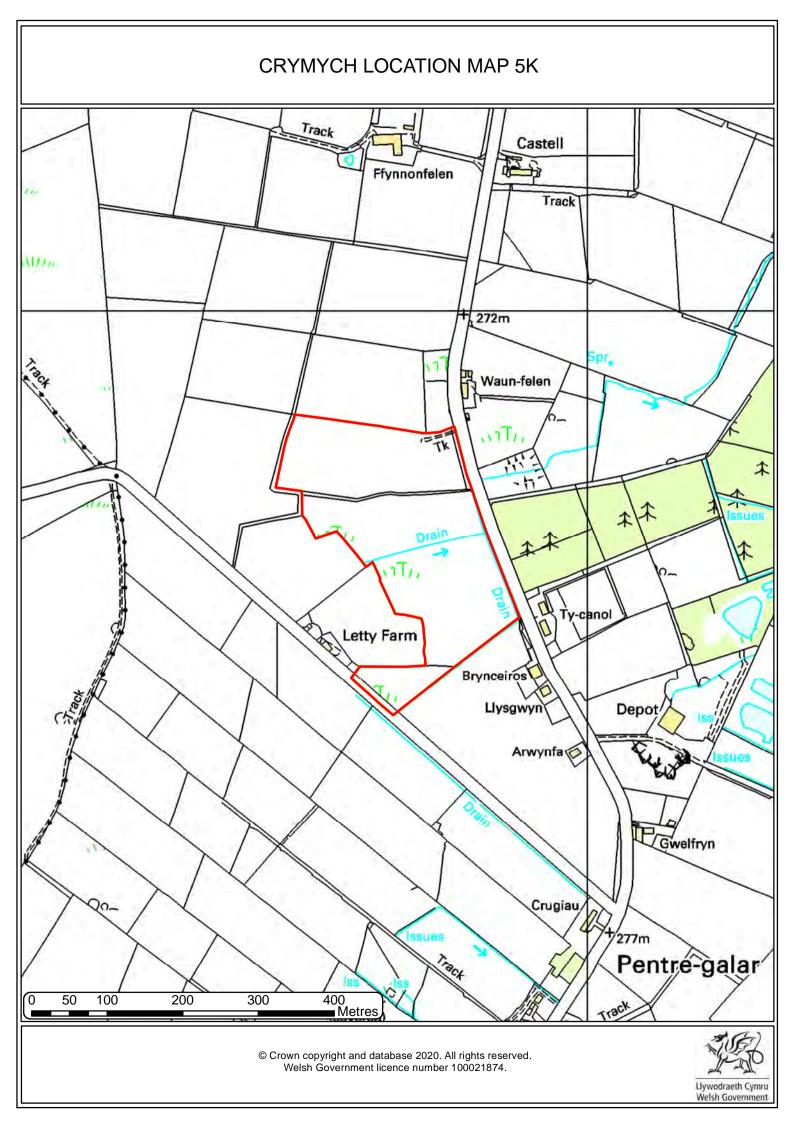




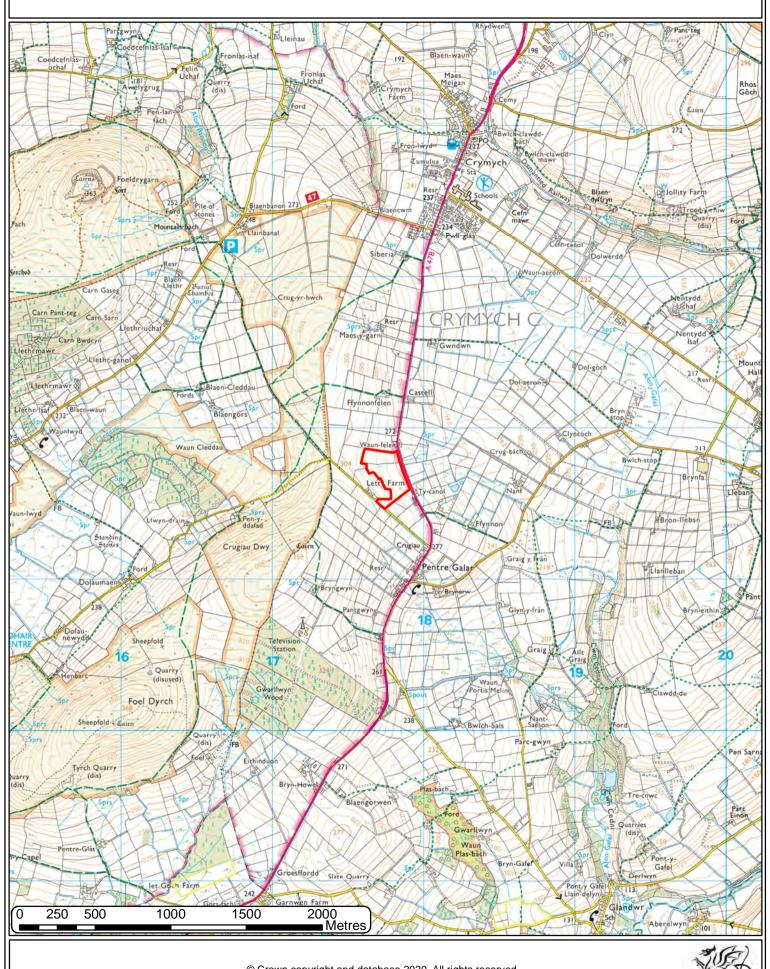
# CRYMYCH HABITAT INVENTORY OF WALES





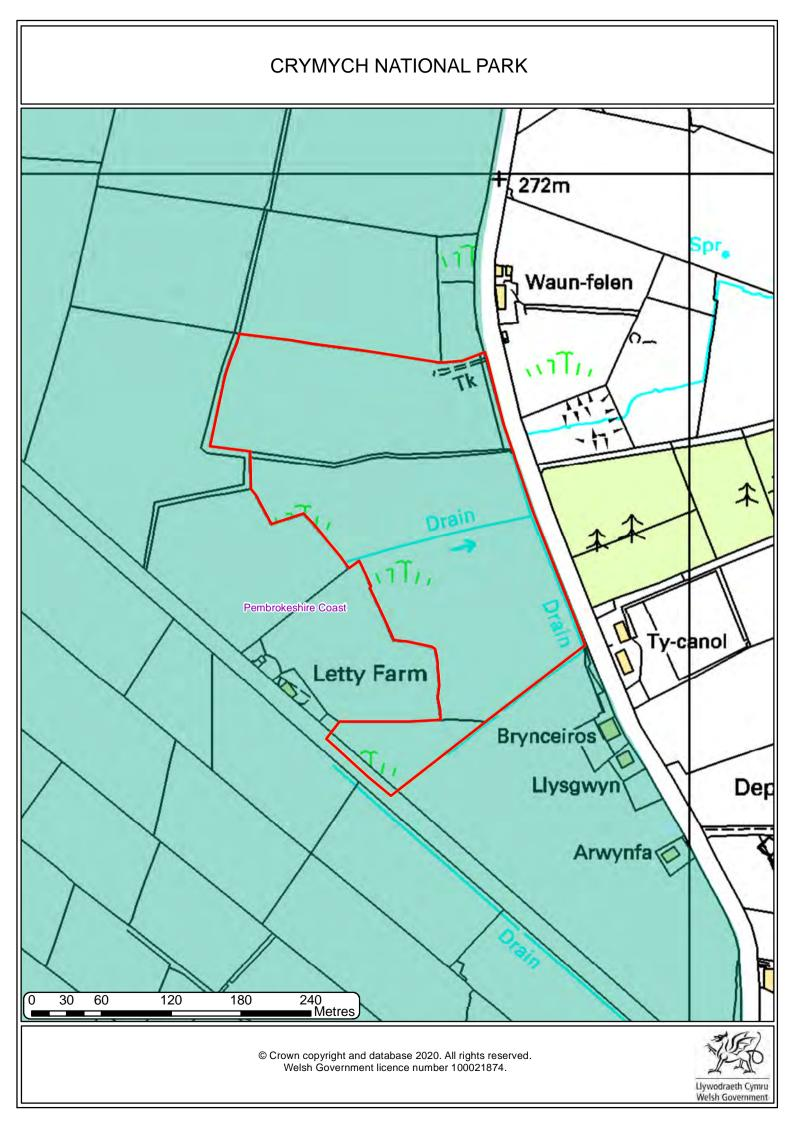


### **CRYMYCH LOCATION MAP 25K**



© Crown copyright and database 2020. All rights reserved. Welsh Government licence number 100021874.





### **CRYMYCH PHASE 1**



