Archaeology Wales

Land adjacent to Western Way, Pembroke Dock

Archaeological Desk-Based Assessment



By

Dr Amelia Pannett

Report No: 1132

Rhos Helyg, Cwm Belan, Llanidloes, Powys SY18 6QF Telephone: 01686 440371 E-mail: admin@ah-wales.co.uk



Land adjacent to Western Way, Pembroke Dock

Archaeological Desk-Based Assessment

Prepared For: Axiom Architects and Carter Lauren Construction

By Dr Amelia Pannett

Report No: 1132

Date: **June 2013**

Archaeology Wales Limited Rhos Helyg, Cwm Belan, Llanidloes, Powys SY18 6QF Telephone: 01686 440371 E-mail: admin@arch-wales.co.uk

Contents

1. Introduction		1			
2. Site Description2.1 Location, Geology and Topography2.2 Historical Background		1 1 1			
3. Desk-Based Assessment Results3.1 HER Data3.2 Map Regression3.3 Aerial Photographs		2 2 3 4			
4. Site V	isit	4			
5. Discussion and Conclusions		4			
6. Bibliography and Sources		5			
List of I	llustrations				
Fig. 1	Location of Site				
Fig. 2	Proposed development on the site				
Fig. 3	HER Data				
Fig. 4	OS 1 st Edition map of 1866 showing location of the proposed development site				
Fig. 5	OS 2 nd Edition map of 1908 showing location of the proposed development site				
Fig. 6	RAF aerial photograph from April 1946 showing proposed development site				
Fig. 7	RAF Aerial photograph from June 1959 showing proposed development site				
Fig. 8	View across proposed development site. Looking SE				
Fig. 9	View towards the NW corner of the proposed development site showing the height of the reclaimed land above the old shore line. Looking South				

Copyright Notice: Archaeology Wales Ltd. retain copyright of this report under the Copyright Designs and Patents Act 1988, and have granted a licence to Axiom Architects and Carter Lauren Construction to use and reproduce the material contained within.

Summary

In April 2013 Archaeology Wales carried out a desk-based assessment to determine the archaeological potential of a plot of land adjacent to Western Way, Pembroke Dock, Pembrokeshire. The site comprises a former hardware depot, the buildings of which were demolished around 5 years ago. The site lies within a landscape of known archaeological and historic significance, within the Milford Haven Waterway Registered Historic Landscape, with several Scheduled Ancient Monuments and Listed buildings located nearby. The local area also contains significant remains of WWII defences and military infrastructure, historic docks and one of the two Martello towers built to protect the docks in the mid-nineteenth century. The site itself lies within an area of reclaimed land.

1. Introduction

In April 2013, Archaeology Wales was commissioned by Axiom Architects and Carter Lauren Construction Ltd to carry out an archaeological desk-based assessment of a site of proposed development on land adjacent to Western Way, Pembroke Dock, Pembrokeshire (NGR: SM 96722 03782; fig 1). The work is being carried out preplanning.

The proposed development comprises the construction of a pub/restaurant and associated infrastructure (fig. 2).

The site lies within the Milford Haven Waterway Registered Historic Landscape (RHL HLW (D) 3), an area renowned for its archaeological remains dating from the prehistoric period to the twentieth century. These remains reflect the maritime history of the area and include several castles, fishing settlements, sea defences and WWII camps and shelters. There are a number of landed estates in the area together with remains of post-medieval industry and farming.

The desk-based assessment involved an appraisal of all the documentary and cartographic sources pertaining to the site, the aerial photographs held by RCAHMW in Aberystwyth, and a site visit. The work was carried out by Amelia Pannett in April 2013.

2. Site Description

2.1 Location, Geology and Topography

The site lies on level ground on the western side of the town of Pembroke Dock, between the high water mark and Western Way, at around 5m AOD. The site lies on reclaimed land and comprises an area of concrete with the foundations of former buildings.

2.2 Historical Background

The site lies within the Milford Haven Waterway Registered Historic Landscape, an area recognised for its extensive history of settlement, occupation, industry, agriculture and defence. The register summarises the landscape:

"The classic ria, drowned river valley and estuary in Wales, with an unsurpassed concentration of remains reflecting maritime conquest, settlement, commerce, fishing, defence and industry spanning the prehistoric to modern periods. The area includes: Iron Age promontory forts; Early Christian and Viking placenames; Norman coastal castle boroughs; medieval castles and later gentry

residences; Milford and Pembroke Dock planned settlements; recent and modern quays, jetties and landing places, coal mines, limestone quarries, military and naval fortifications, oil terminals, jetties, refineries and power station." (CCW 2012)

The site is within the Pembroke Dock HLC character area of the registered historic landscape. The HLC listing describes it:

"Pembroke Dock is an urban historic landscape character area. It is centred on the 19th century and early 20th century naval dockyards, and smaller private shipbuilding yards. The naval dockyards are surrounded by a high defensive wall and flanked by two 19th century gun towers. Large parts of the yard are now given over to modern industry, including the Irish ferry port, but several large stone buildings in the Georgian tradition close to the dock's entrance provide a strong architectural signature. Several of the original docks also survive as do a collection of 20th century military structures, including two large hangars built for flying boats. Pembroke fort, originally constructed on an open hillside overlooking the dockyards is now surrounded by development. The 19th century town is built in a grid pattern, and this, together with the survival of many wide streets of contemporaneous houses and other buildings, provides a strong architectural signature. The combination of a planned street pattern and high survival rate of contemporaneous houses and other buildings provides Pembroke Dock with a coherent historic character that is rarely matched in other Welsh towns. These 19th century dockyard worker houses are generally of two storey terraces, cement rendered, and broadly in the Georgian tradition. The social and economic landscape of the town is manifest in details such as the larger 'foreman' houses that stand at the ends of terraces. Three storey houses on some street corners in the commercial centre emphasise the importance of certain road intersections. At Pennar overlooking the dockyards to the south the grid pattern of wide streets is maintained, but here terraces of single-storey cottages provide a very distinctive, if not unique, aspect to the town. In all there are 125 listed buildings within the town. There is not a great deal of later 19th century and early to mid-20th century housing, but later 20th century housing and other buildings testify to intensifying growth in this period. Several of the 20th century military installations have been redeveloped into offices and light industrial estates; many have been demolished and the land restored. The Cleddau Bridge, which replaced a ferry, has rejuvenated the northern side of the town. It is here that much of the light industry is located. A golf course lies within this area (DAT 2013).

3. Desk-based Assessment Results

3.1 HER Data

A study area was implemented, covering land within 2km of the proposed development site.

A total of 603 features of archaeological significance are listed on the HER within the study area (fig. 3; see appendix I for listing). The majority of the sites are post-medieval or modern in date and relate to wartime defences and industrial activities in and around Pembroke Dock. The war time defences include 18 air raid shelters, two artillery towers, 22 military barracks, eight barrage balloon sites, three bomb stores, two firing ranges, three aircraft hangars, nine magazines, two messes, a

number of assorted military buildings and a flying boat station.

There are five medieval sites within the study area, comprising two religious sites, two settlements and a ferry crossing. St Patrick's Church, Paterchurch, is located 1km to the west of the proposed development site, while the site of a former ferry crossing at Hobbs Point is located 500m to the north.

The majority of the post-medieval sites are related to the development of Pembroke Dock as a centre for shipbuilding and its on-going defence. The recorded sites include docks, slipways, quays, customs houses, the Martello Towers, storehouses, industrial buildings, schools, churches and houses. Six of the sites within 200m of the proposed development site relate to the use of the area in shipbuilding, comprising docks, slipways, a crane and a saw mill.

There are 82 listed buildings on the HER. All of the listed buildings are post-medieval in date and comprise dwellings, shops, railway stations, warehouses, walls, churches, bridges, public houses, jettys, slip ways and quays. Four Grade II listed buildings are located within 200m of the proposed development area, these comprise three houses on Front Street and dry dock.

Six Scheduled Ancient Monuments (SAMs) are located within the study area. These sites include a gun battery and the Burton ferry landing stage located on the northern side of Milford Haven waterway, over 1km from the proposed development site. St Patrick's Church is also a SAM, as are the Martello Tower, the Royal naval dockyard chapel and the mid-nineteenth century defensible barracks all of which are over 800m from the proposed development site.

There are a number of sites within the immediate vicinity of the proposed development area (fig. 3b), including the three Grade II listed houses on Front Street and the Grade II listed dry dock. The remaining sites relate to the post-medieval use of the area for shipbuilding and the defense of the dockyards in WWII, a number of which have been destroyed. There are no features of archaeological or historic significance recorded within the proposed development area.

3.2 Map Regression

Tithe Map 1839

The Tithe map for Pembroke St Mary's Parish dated from 1839 is only available to view as a series of poor quality photocopies in the National Library, Aberystwyth, consequently it has not been reproduced here. The tithe map shows the proposed development site as lying off-shore, within the inter-tidal zone, adjacent to a series of docks.

OS 1st Edition 1:2500 Map 1866

The OS 1st edition map of 1866 (fig. 4) shows the location of the proposed development site lying within the inter-tidal zone between two of the dock structures. There is no depiction of structure or features within the area.

OS 2nd Edition 1:2500 Map 1908

The 2nd Edition map of 1908 (fig. 5) reveals that the proposed development area has been reclaimed and is being used as a timber yard. A track runs into the timber yard

from a saw mill located immediately to the south, crossing the newly extended Front Street and splitting into two lines towards the centre of the proposed development site.

Later 20th Century Maps

Twentieth century mapping shows that the site remains in use as a timber yard until the demolition of the buildings in the early 2000s.

3.3 Aerial Photographs

All the RAF and OS aerial photographs held by the RCAHMW in Aberystwyth depicting the proposed development site were examined. Aerial images from 1946 (fig. 6) and 1959 (fig. 7) show the proposed development site as containing two large buildings and associated infrastructure.

No features of potential archaeological significance are shown on any of the aerial photographs.

4. Site Visit

A site visit was carried out on 15th May in sunny and dry conditions.

The site comprises a former timber depot on reclaimed land adjacent to Western Way and Front Street, on the western side of Pembroke Dock. The site is currently derelict, with the foundations of former structures visible on the surface of the concrete slab covering the site. It is surrounded by security fencing and is bounded to the north by a car park, to the east by Western Way and an industrial site (both on reclaimed land), to the south by Front Street and to the west by an historic dock. On the north-western corner of the site gabion baskets provide protection for the reclaimed land, and demonstrate that the site lies around 6m above the former shoreline.

No features of archaeological significance were noted on the site, with only late twentieth/early twenty-first century remains visible.

5. Discussion and Conclusions

The desk-based assessment has revealed that the proposed development site lies within an historically and archaeologically significant area of Pembrokeshire. Sites dating from the medieval period to the modern day are recorded within 2km, including a several Scheduled Ancient Monuments and a large number of Listed Buildings.

Cartographic sources reveal that the proposed development area lies on land reclaimed from the sea around the turn of the twentieth century. Both the Tithe map and the 1st Edition OS map show the site as lying within the inter-tidal zone surrounded by docks. By 1908, the coast between the docks had been extended out into the inter-tidal zone, creating new land that was used for industrial purposes. The proposed development site contained a timber yard that was associated with a saw mill immediately to the south, the two being connected by a short stretch of rail line. Aerial photographs from the mid-twentieth century show the timber yard complete with large industrial buildings, with docks to the east and west and housing to the south. The maps reveal that the site fronted the sea until the later twentieth century when further land reclamation took place and the Western Way and adjacent industrial estates were built.

The proposed development site is built entirely on land reclaimed from the sea at the beginning of the twentieth century and it is therefore considered that the archaeological potential is negligible.

6. Bibliography and Sources

CCW, 2012. The Milford Haven Waterway. http://www.ccgc.gov.uk/landscape-wildlife/protecting-our-landscape/special-landscapes-sites/protected-landscapes-and-sites/sssis/sssi-sites/milford-haven-waterway.aspx (accessed 24th May 2012)

DAT 2012. Carew, Milton and Nash Character Area, Historic Landscape Characterisation. http://www.cambria.org.uk/ (accessed 24th May 2012)

The following sources were consulted during the desk-based assessment:

<u>Aerial photographs</u> 106G/UK/1629 5136 08/07/1946 58/2985 298 30/06/1959

Cartographic Sources

1839 Tithe Map for Pembroke St Mary's Parish 1866 OS 1st Edition 1:2500 map 1908 OS 2nd Edition 1:2500 map

1953 OS 1:10,000 map 1977 OS 1:10,000 map

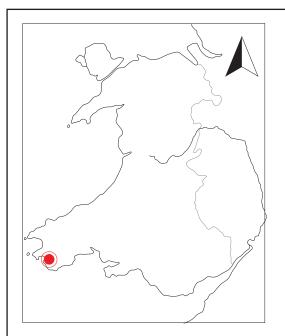




Fig. 1 Location of site





Fig. 2 Proposed development on the site



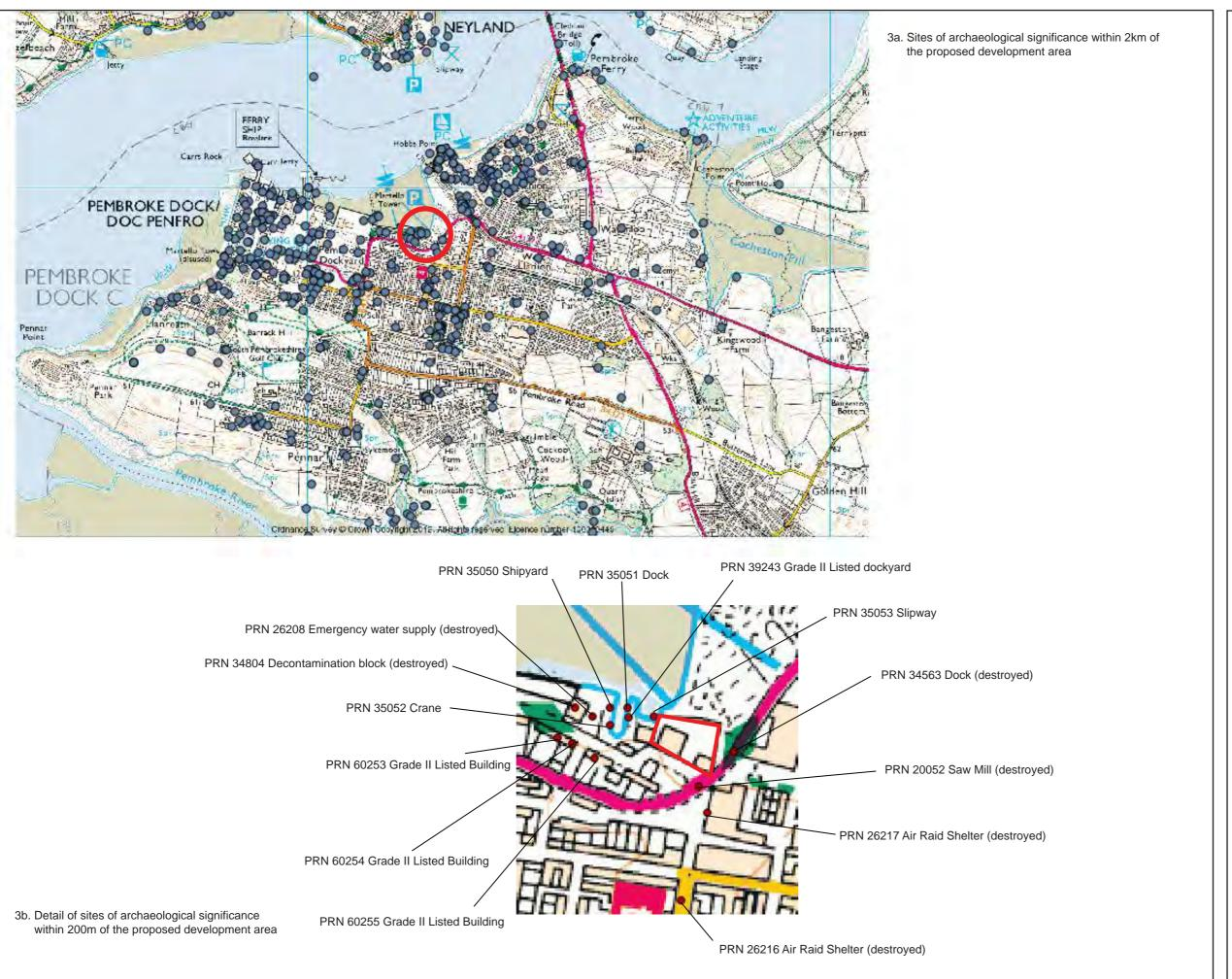






Fig. 4
OS 1st Edition Map
of 1866 showing
location of proposed
development site



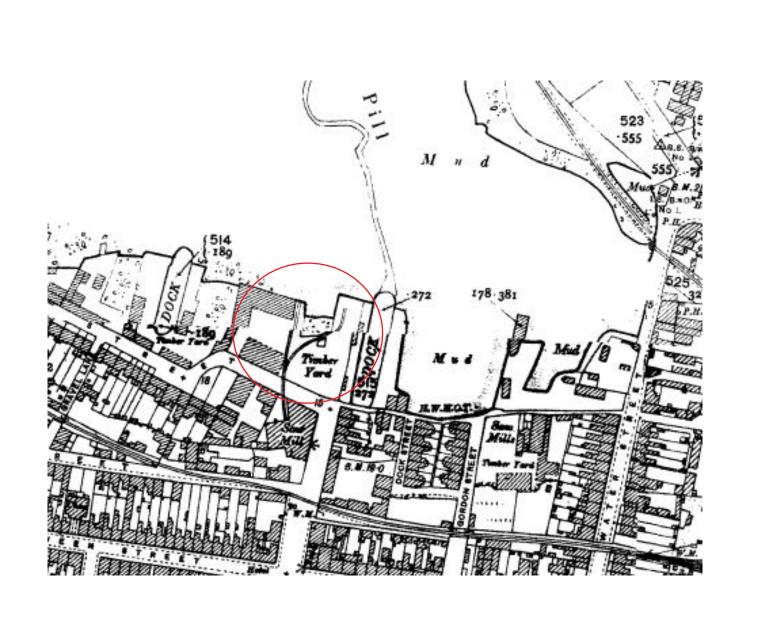


Fig. 5
OS 2nd Edition
map of 1908
showing the
proposed
development site





Fig. 6 RAF Aerial photo from April 1946 showing the proposed development site





Fig. 7
RAF Aerial photo
from June 1959
showing the
proposed
development site





Fig. 8
View across the proposed development site.

Looking SE





Fig. 9
View towards the
NW corner of the
proposed
development site
showing the height
of the reclaimed
land above the old
shore line

Looking South



Archaeology Wales

APPENDIX I

HER DATA



HISTORIC ENVIRONMENT RECORD INFORMATION

Prepared by Felicity Sage, Dyfed Archaeological Trust

Produced for Amelia Pannet from the Regional Historic Environment Record:

Dyfed Archaeological Trust, The Shire Hall, 8 Carmarthen Street,
Llandeilo, Carmarthenshire, SA19 6AF
Tel (01558) 823131, Fax (01558) 823133 Email
info@dyfedarchaeology.org.uk

Use of this information is subject to the terms and conditions of access to Welsh HER data published on DAT's website

www.dyfedarchaeology.org.uk

HISTORIC ENVIRONMENT FEATURES

Search criteria:

All HER data for a 2km radius of SM 96722 03782, Pembroke Dock

A search of the regional Historic Environment Record (HER) held by the Dyfed Archaeological Trust has identified the following historic environment features. These are listed and described below. Each feature is allocated a Primary Record Number (PRN) that should be quoted in any correspondence. Where the identification of a site is not certain then all possible interpretations are given in the type field e.g. 'enclosure, henge'. Possible date ranges are also shown in this way in the period field. If a field contains no information then it is either not recorded, not known or not applicable for that site.

Please contact the HER if you have any further questions regarding this information, if you would like any of the sources followed up or if you have information that could improve these records in any way.

Source prefixes:

Ph = Published, historic (pre-1900)

Mh = Unpublished, historic

Pm/Mm = Published/Unpublished modern (post-1899)

Desc Text = Descriptive text.

GP/AP = Ground photograph/Aerial photograph.

All other source types should be self-explanatory; please contact the HER if you require assistance with them.

PRN 100144 NAME BUSH QUARRY
TYPE Quarry PERIOD Post-medieval
NGR SM97650215 COMMUNITY Pembroke
CONDITION Not Known STATUS None recorded FORM Documents

SUMMARY

Part of a major quarry complex overlooking the Pembroke river, recorded as being in use on the Ordnance Survey 1st edition map (1866). Associated with PRN100143.

DESCRIPTION

SOURCES OTHER SOURCES

Map Ordnance Survey Ordnance Survey 1st edition 1866 Pembrokeshire Sheet 40.09, 25―

PRN 102471 NAME SHORT SUNDERLAND FLYING BOAT MK I

TYPE Aircraft PERIOD Modern

NGR SM9602804639 COMMUNITY Maritime

CONDITION Damaged **STATUS** *None recorded* **FORM** Submerged

Feature

SUMMARY

The wreck of an RAF Short Sunderland Flying boat (Mark 1) that sank in a gale in November 1940 while moored at Pembroke Dock. Divers discovered the wreck site in 2003 and a 2010 geophysical survey report describes good survival (M. Page 2012 based on Serra & Urmston 2010).

DESCRIPTION

SOURCES OTHER SOURCES

Report Serra, C & Urmston, B 2010 Wrecks off the coast of Wales: Marine geophysical surveys and interpretation

PRN 102513 NAME RAF PEMBROKE DOCK

TYPE Breakwater PERIOD Modern

NGR SM95910397 COMMUNITY Pembroke Dock

CONDITION Intact **STATUS** *None recorded* **FORM** Other Structure

SUMMARY

'Mole' or a concrete filled sandbag construction breakwater c1939. RAF launches were moored within. In 2011 it appears intact within the working dockyard and forms part of a marina. A Pyper 2012.

DESCRIPTION

SOURCES OTHER SOURCES

Report Pyper, A 2012 Twentieth century military sites: Airfields

PRN 102514 NAME RAF PEMBROKE DOCK

TYPE Unknown PERIOD Modern

NGR SM95800377 COMMUNITY Pembroke Dock

CONDITION Intact **STATUS** *None recorded* **FORM** Building

SUMMARY

A small square concrete building c 3m square with a mast above. Double doors in the north wall. Unknown function. A Pyper 2012.

DESCRIPTION

SOURCES OTHER SOURCES

Report Pyper, A 2012 Twentieth century military sites: Airfields

PRN 102515 NAME RAF PEMBROKE DOCK

TYPE Defence post PERIOD Modern

NGR SM95740377 COMMUNITY Pembroke Dock

CONDITION Intact **STATUS** *None recorded* **FORM** Other Structure

SUMMARY

Defence post located within Pembroke Dock, rectangular small red brick building with a single doorway and embrasures in the remaining 3 walls. In 2012 it had latterly been used as a toilet, but now is disused. A Pyper 2012.

DESCRIPTION

SOURCES OTHER SOURCES

Report Pyper, A 2012 Twentieth century military sites: Airfields

PRN 103267 **NAME**

TYPE Stone PERIOD Unknown

NGR SM96500245 COMMUNITY Pembroke Dock

CONDITION Not known **STATUS** *None recorded* **FORM** Documents

SUMMARY

Stone recorded on the 1866 1st edition Ordnance Survey map. Not shown on subsequent maps (M.Ings, 2012)

DESCRIPTION

SOURCES OTHER SOURCES

Map Ordnance Survey 1866 1st edition, 1:2500, Pembrokeshire Sheet 39.08

PRN 103268 **NAME**

TYPE Well PERIOD Post-Medieval

NGR SM96550239 COMMUNITY Pembroke Dock

CONDITION Not known STATUS None recorded FORM Other

Structure

SUMMARY

Well recorded on the 1866 1st edition Ordnance Survey map. Not shown on subsequent mapping (M.Ings, 2012)

DESCRIPTION

SOURCES OTHER SOURCES

Map Ordnance Survey 1866 1st edition, 1:2500, Pembrokeshire Sheet 39.08

PRN 103269 NAME THREELAKES WOOD

TYPE Well PERIOD Post-Medieval

NGR SM97660297 COMMUNITY Pembroke Dock

CONDITION Not known STATUS None recorded FORM Other

Structure

SUMMARY

Well shown on the 1908 2nd edition Ordnance Survey map. Recorded as a spring on mastermap (M.Ings, 2012)

DESCRIPTION

SOURCES OTHER SOURCES

Map Ordnance Survey 1908 2nd edition, 1:2500, Pembrokeshire Sheet 40.05

PRN 103271 **NAME**

TYPE Tank PERIOD Post-Medieval

NGR SM95970330 COMMUNITY Pembroke Dock

CONDITION Not known STATUS None recorded FORM Other

Structure

SUMMARY

Covered tank recorded on the 1908 2nd edition Ordnance Survey map. Not shown on mastermap (M.Ings, 2012)

DESCRIPTION

SOURCES OTHER SOURCES

Map Ordnance Survey 1908 2nd edition, 1:2500, Pembrokeshire Sheet 39.08

PRN 103272 **NAME**

TYPE Reservoir PERIOD Post-Medieval

NGR SM95910334 COMMUNITY Pembroke Dock

CONDITION Not known STATUS None recorded FORM Other

Structure

SUMMARY

Reservoir shown on the 1908 2nd edition Ordnance Survey map. Not shown on mastermap (M.Ings, 2012)

DESCRIPTION

SOURCES OTHER SOURCES

Map Ordnance Survey 1908 2nd edition, 1:2500, Pembrokeshire Sheet 39.08

PRN 103273 **NAME**

TYPE Well PERIOD Post-Medieval

NGR SM95440318 COMMUNITY Pembroke Dock

CONDITION Not known STATUS None recorded FORM Other

Structure

SUMMARY

Well recorded on the 1866 1st edition Ordnance Survey map. Not shown on subsequent mapping (M.Ings, 2012)

DESCRIPTION

SOURCES OTHER SOURCES

Map Ordnance Survey 1866 1st edition, 1:2500, Pembrokeshire Sheet 39.08

PRN 103278 **NAME**

TYPE Quarry PERIOD Post-Medieval

NGR SM97680462 COMMUNITY Pembroke Dock

CONDITION Not known **STATUS** *None recorded* **FORM** Earthwork

SUMMARY

Quarry recorded on the 1881 1st edition Ordnance Survey map. Not shown on subsequent mapping (M.Ings, 2012)

DESCRIPTION

SOURCES OTHER SOURCES

Map Ordnance Survey 1881 1st edition, 1:2500, Pembrokeshire Sheet 40.01

PRN 103284 NAME ANCHORAGE COTTAGE

TYPE Well PERIOD Post-Medieval

NGR SM97370530 COMMUNITY Burton

CONDITION Not known STATUS None recorded FORM Other

Structure

SUMMARY

Well associated with Anchorage Cottage, recorded on the 1875 1st edition and 1908 2nd ed. Ordnance Survey maps. Not shown on mastermap, now in woodland (M.Ings, 2012)

DESCRIPTION

SOURCES OTHER SOURCES

Map Ordnance Survey 1875 1st edition, 1:2500, Pembrokeshire Sheet 34.13

Map Ordnance Survey 1908 2nd edition, 1:2500, Pembrokeshire Sheet 34.13

PRN 103285 **NAME**

TYPE Well PERIOD Post-Medieval

NGR SM97420536 COMMUNITY Burton

CONDITION Not known STATUS None recorded FORM Other

Structure

SUMMARY

Well recorded on the 1875 1st edition and 1908 2nd ed. Ordnance Survey maps. Marked as a spring on mastermap (M.Ings, 2012)

DESCRIPTION

SOURCES OTHER SOURCES

Map Ordnance Survey 1875 1st edition, 1:2500, Pembrokeshire Sheet 34.13

Map Ordnance Survey 1908 2nd edition, 1:2500, Pembrokeshire Sheet 34.13

PRN 103286 NAME NEYLAND WOOD

TYPE Quarry PERIOD Post-Medieval

NGR SM96720568 COMMUNITY Neyland

CONDITION Not known **STATUS** *None recorded* **FORM** Earthwork

SUMMARY

Quarries recorded on the 1908 2nd edition Ordnance Survey map and still shown on mastermap (M. Ings, 2012)

DESCRIPTION

SOURCES OTHER SOURCES

Map Ordnance Survey 1908 2nd edition, 1:2500, Pembrokeshire Sheet 33.16

PRN 103287 NAME NEYLAND WOOD

TYPE Quarry PERIOD Post-Medieval

NGR SM96690564 COMMUNITY Neyland

CONDITION Not known **STATUS** *None recorded* **FORM** Earthwork

SUMMARY

Quarries recorded on the 1908 2nd edition Ordnance Survey map and still shown on mastermap (M.Ings, 2012)

DESCRIPTION

SOURCES OTHER SOURCES

Map Ordnance Survey 1908 2nd edition, 1:2500, Pembrokeshire Sheet 33.16

PRN 103288 NAME NEYLAND WOOD

TYPE Quarry PERIOD Post-Medieval

NGR SM96680558 COMMUNITY Neyland

CONDITION Not known **STATUS** *None recorded* **FORM** Earthwork

SUMMARY

Quarry recorded on the 1880 1st edition and 1908 2nd ed. Ordnance Survey maps. Not shown on mastermap (M.Ings, 2012)

DESCRIPTION

SOURCES OTHER SOURCES

Map Ordnance Survey 1880 1st edition, 1:2500, Pembrokeshire Sheet 33.16

Map Ordnance Survey 1908 2nd edition, 1:2500, Pembrokeshire Sheet 33.16

PRN 10358 NAME ST TUDWAL DEDICATION

TYPE Deleted PERIOD Unknown

NGR SM955050 COMMUNITY Llanstadwell

CONDITION STATUS *None recorded* **FORM** Documents

SUMMARY

Record deleted as part of Cadw Early Medieval Ecclesiastical Sites Project. Now merged with PRN 46820. NDL 2003

DESCRIPTION

SOURCES Pm List Baring-Gould & Fisher 1913 Lives of the British Saints Vol.4,p.274

OTHER SOURCES

PRN 105246 NAME HAWKER HENLEY I L3387

TYPE Air crash site **PERIOD** Modern

NGR SM9805 COMMUNITY Burton

CONDITION Not known **STATUS** *Protected*

Place FORM Documents

SUMMARY

This Henley was one of 200 delivered to the RAF by Glosters, Hucclecote, to contract 540805/36 between November 1938 and September 1940. Its service life included assignments to 5 Air Observers School/1 Anti-Aircraft Co-operation Unit/1609 flight/595 Squadron. The aircraft's engine lost power and it bellylanded at Burton, Pembrokeshire, on 6 June 1944.

DESCRIPTION

SOURCES OTHER SOURCES

Book Halley, J 1993 Royal Air Force Aircraft L1000 to N9999

Record Card RAF Museum Hendon X003-9114 Report Pyper, A 2013 Military Aircraft Crash Sites in South West Wales

PRN 10800 NAME LLONION; LLANION; LONION

TYPE Settlement PERIOD Medieval

NGR SM97680346 COMMUNITY Pembroke Dock

CONDITION STATUS *None recorded* **FORM** Documents

SUMMARY

A settlement at Llanion is referred to in an early 12th century source as "Lonion" and a reference in one of the Welsh triads and its etymology as a district and personal name suggest an important pre-Norman focus in this area, later replaced by Norman Pembroke. HJ May 1999

DESCRIPTION

SOURCES Pm Note Charles, BG 1992 The Place-names of Pembrokeshire p.722

Mm List DAT 1999 Milford Haven Historic Audit - Part 1 Pembroke Ferry to

Garron Pill Stage 1 Data gathering
Ph Mention Laws, E 1888 Little England Beyond Wales p.91
Pm Map Rees, W 1932 S. Wales & Border in the 14th Century SW sheet
OTHER SOURCES

PRN 11469 NAME EAST PENNAR

TYPE Settlement PERIOD Medieval

NGR SM9602 COMMUNITY Pembroke

CONDITION STATUS *None recorded* **FORM** Documents

SUMMARY

DESCRIPTION

SOURCES Pm Map Rees,W S.Wales & Borders in the14thC SW sheet Mh Map Saxton,C 1578 Penbrok

OTHER SOURCES

PRN 12541 **NAME** PEMBROKE FERRY

TYPE Ferry crossing PERIOD Medieval

NGR SM9704 COMMUNITY Pembroke Dock

CONDITION STATUS *None recorded* **FORM** Documents

SUMMARY

DESCRIPTION

SOURCES Pm Map Rees,W 1932 S.Wales & Border in 14th c. SW Sheet **OTHER SOURCES**

PRN 13911 **NAME** BURTON FERRY

TYPE Common land **PERIOD** Medieval, Post-medieval

NGR SM979050 COMMUNITY Burton

CONDITION STATUS *None recorded* **FORM** Topography

SUMMARY

An area of common land as outlined by the Rural Surveys Research Unit in 1988. JH July 1999

DESCRIPTION

SOURCES Mm List DAT 1999 Milford Haven Historic Audit - Part 1 Pembroke Ferry to Garron Pill Stage 1 Data gathering Mm Desc Text DAT 2003 Milford Haven Historic Audit report no.2003-93 ACA Reports

Mm Desc Text Rural Surveys Research Unit 1988 The Common Lands of England and Wales Pembs 112

OTHER SOURCES

PRN 14691 **NAME**

TYPE Causeway PERIOD Post-medieval, Modern

NGR SM95500357 COMMUNITY Pembroke Dock

CONDITION Damaged **STATUS** *None recorded* **FORM** Other Structure

SUMMARY

Intertidal feature, visible on AP 93.01.21 as low wide tongue of small stone extending westwards from road on South side of Martello Tower 3262. From corner of Dockyard Naval, across muddy foreshore. - prob to allow access to small boats at low water. HJ. 1992. Dump of rubble, mostly brick, on foreshore is the main component of this causeway. It is c.40m long, 10m wide and stands c. 0.5m above the mud flats. KM 1997

DESCRIPTION

SOURCES Mm List Allen, B & Murphy, K 1998 Coastal survey 1997-98 - Lower Milford Haven SMR Library

Mm AP Oblique DAT 1993 AP 92-1.21-22 Mm AP Oblique DAT 1993 AP 93-1.26 Mm AP Vertical Meridian Airmaps 1955 190-220-25425

OTHER SOURCES

PRN 15235 NAME TRINITY CHAPEL

TYPE Chapel PERIOD Post-medieval

NGR SM97550467 COMMUNITY Pembroke Dock

CONDITION Not Known STATUS None recorded FORM Building

SUMMARY

DESCRIPTION

SOURCES Mm List 1980 card index E512 Pm Map OS 1909 Pemb XL NW Pm Map OS 1975 SM90SE

OTHER SOURCES

PRN 17854 **NAME**

TYPE Church PERIOD Post-medieval

NGR SM96300540 COMMUNITY Neyland

CONDITION Not Known STATUS None recorded FORM Building

SUMMARY

DESCRIPTION

SOURCES Mm File Many 2004 Planning application 04-0630 for conversion of United Reform Church into 4 self contained flats DRF Pm Map OS 1975 SM90NE

OTHER SOURCES

Report Hall, J and Sambrook, P 2011 NEYLAND HUB HERITAGE AND NATURAL ENVIRONMENT AUDIT: PART G NEYLAND COMMUNITY AUDIT

PRN 17855 **NAME**

TYPE Chapel PERIOD Post-medieval

NGR SM96380535 COMMUNITY Neyland

CONDITION Not Known **STATUS** *None recorded* **FORM** Building

SUMMARY

DESCRIPTION

Bethesda Baptist chapel 1903

SOURCES Pm Map OS 1975 SM90NE

OTHER SOURCES

Report Hall, J and Sambrook, P 2011 NEYLAND HUB HERITAGE AND NATURAL ENVIRONMENT AUDIT: PART G NEYLAND COMMUNITY AUDIT

PRN 17856 **NAME**

TYPE Church PERIOD Post-medieval

NGR SM96230535 COMMUNITY Neyland

CONDITION Not Known STATUS None recorded FORM Building

SUMMARY

DESCRIPTION

SOURCES Pm Map OS 1975 SM90NE

OTHER SOURCES

Report Hall, J and Sambrook, P 2011 NEYLAND HUB HERITAGE AND NATURAL ENVIRONMENT AUDIT: PART G NEYLAND COMMUNITY AUDIT

PRN 17857 **NAME**

TYPE Church PERIOD Post-medieval

NGR SM95950529 COMMUNITY Neyland

CONDITION Not Known STATUS None recorded FORM Building

SUMMARY

DESCRIPTION

SOURCES Pm Map OS 1975 SM90NE

OTHER SOURCES

Report Hall, J and Sambrook, P 2011 NEYLAND HUB HERITAGE AND NATURAL ENVIRONMENT AUDIT: PART G NEYLAND COMMUNITY AUDIT

PRN 17858 **NAME**

TYPE Church PERIOD Post-medieval

NGR SM96460523 COMMUNITY Neyland

CONDITION Not Known STATUS None recorded FORM Building

SUMMARY

DESCRIPTION

SOURCES Pm Map OS 1975 SM90NE **OTHER SOURCES**

Report Hall, J and Sambrook, P 2011 NEYLAND HUB HERITAGE AND NATURAL ENVIRONMENT AUDIT: PART G NEYLAND COMMUNITY AUDIT

PRN 17859 **NAME**

TYPE Church PERIOD Post-medieval

NGR SM96460503 COMMUNITY Neyland

CONDITION Not Known STATUS None recorded FORM Building

SUMMARY

DESCRIPTION

SOURCES Pm Map OS 1975 SM90NE **OTHER SOURCES**

Report Hall, J and Sambrook, P 2011 NEYLAND HUB HERITAGE AND NATURAL ENVIRONMENT AUDIT: PART G NEYLAND COMMUNITY AUDIT

PRN 17900 NAME BUSH HOTEL

TYPE Cellar, Icehouse **PERIOD** Post-medieval **NGR** SM96900332 **COMMUNITY** Pembroke

CONDITION Not Known STATUS None recorded FORM Building

SUMMARY

DESCRIPTION

SOURCES Pm Mention 1982 DRF W.Mail 28.5.82 **OTHER SOURCES**

PRN 20049 NAME CONVENT

TYPE Nunnery PERIOD Post-medieval

NGR SM96280335 COMMUNITY Pembroke

CONDITION Not Known STATUS None recorded FORM Building

SUMMARY

DESCRIPTION

SOURCES Pm Map OS 1974 1,2500 SM9603 **OTHER SOURCES**

PRN 20050 NAME ALBION SQUARE COUNTY PRIMARY TYPE School PERIOD Post-medieval

NGR SM96400335 COMMUNITY Pembroke
CONDITION Not Known STATUS None recorded FORM Building

SUMMARY

DESCRIPTION

SOURCES Pm Map OS 1974 1,2500 SM9603 **OTHER SOURCES**

PRN 20051 **NAME**

TYPE Cemetery PERIOD Post-medieval
NGR SM965032 COMMUNITY Pembroke
CONDITION Not Known STATUS None recorded FORM Other
Structure

SUMMARY

DESCRIPTION

SOURCES Pm Map OS 1974 1,2500 SM9603 **OTHER SOURCES**

PRN 20052 **NAME**

TYPE Saw mill PERIOD Post-medieval

NGR SM96730366 COMMUNITY Pembroke

CONDITION Not Known STATUS None recorded FORM Building

SUMMARY

SOURCES Pm Map OS 1974 1,2500 SM9603 **OTHER SOURCES**

PRN 20053 NAME WESLEYAN METHODIST

TYPE Church PERIOD Post-medieval

NGR SM96670343 COMMUNITY Pembroke

CONDITION Not Known STATUS listed building LB
2 FORM Building

SUMMARY

DESCRIPTION

SOURCES Pm Map OS 1974 1,2500 SM9603 Pm List WO 1981 BSAHI-Pembroke Dock p.59 **OTHER SOURCES**

PRN 20054 NAME ST.MARY'S CATHOLIC

TYPE Church PERIOD Post-medieval

NGR SM96730339 COMMUNITY Pembroke

CONDITION Not Known STATUS None recorded FORM Building

SUMMARY

DESCRIPTION

SOURCES Pm Map OS 1974 1,2500 SM9603 **OTHER SOURCES**

PRN 20055 NAME BETHEL BAPTIST

TYPE Church PERIOD Post-medieval

NGR SM96660334 COMMUNITY Pembroke

CONDITION Not Known STATUS None recorded FORM Building

SUMMARY

DESCRIPTION

SOURCES Pm Map OS 1974 1,2500 SM9603 **OTHER SOURCES**

PRN 20056 **NAME**

TYPE Church PERIOD Post-medieval

NGR SM96700318 COMMUNITY Pembroke

CONDITION Not Known STATUS None recorded FORM Building

SUMMARY

DESCRIPTION

SOURCES Pm Map OS 1974 1,2500 SM9603 **OTHER SOURCES**

PRN 20057 NAME PARK INFANTS

TYPE School PERIOD Post-medieval

NGR SM97180334 COMMUNITY Pembroke

CONDITION Not Known STATUS None recorded FORM Building

SUMMARY

SOURCES Pm Map OS 1974 1,2500 SM9703 **OTHER SOURCES**

PRN 20058 NAME NURSERY

TYPE School PERIOD Post-medieval

NGR SM97280318 COMMUNITY Pembroke

CONDITION Not Known STATUS None recorded FORM Building

SUMMARY

DESCRIPTION

SOURCES Pm Map OS 1974 1,2500 SM9703 **OTHER SOURCES**

PRN 20059 **NAME**

TYPE Chapel PERIOD Post-medieval

NGR SM97340390 COMMUNITY Pembroke

CONDITION Not Known STATUS None recorded FORM Building

SUMMARY

DESCRIPTION

SOURCES Pm Map OS 1974 1,2500 SM9703 **OTHER SOURCES**

PRN 20060 NAME LLANION COUNTY PRIMARY

TYPE School PERIOD Post-medieval

NGR SM97410363 COMMUNITY Pembroke
CONDITION Not Known STATUS None recorded FORM Building

SUMMARY

DESCRIPTION

SOURCES Pm Map OS 1974 1: 2500 SM9703 **OTHER SOURCES**

PRN 20061 NAME ST.TEILO'S MISSION

TYPE Church PERIOD Post-medieval

NGR SM97730348 COMMUNITY Pembroke

CONDITION Not Known STATUS None recorded FORM Building

SUMMARY

DESCRIPTION

SOURCES Pm Map OS 1974 1,2500 SM9703 **OTHER SOURCES**

CPAT 2007 Waterloo Public Amenity Site, Nr Pembroke Dock, Pembrokeshire DRF

PRN 20062 **NAME**

TYPE Chapel PERIOD Post-medieval

NGR SM97870351 COMMUNITY Pembroke

CONDITION Not Known STATUS None recorded FORM Building

SUMMARY

SOURCES Pm Map OS 1974 1,2500 SM9703 **OTHER SOURCES**

CPAT 2007 Waterloo Public Amenity Site, Nr Pembroke Dock, Pembrokeshire DRF

PRN 20063 **NAME**

TYPE Chapel PERIOD Post-medieval

NGR SM97910252 COMMUNITY Pembroke

CONDITION Not Known STATUS None recorded FORM Building

SUMMARY

DESCRIPTION

SOURCES Pm Map OS 1974 1,2500 SM9703 **OTHER SOURCES**

PRN 20064 **NAME**

TYPE Kiln PERIOD Post-medieval

NGR SM97830336 COMMUNITY Pembroke

CONDITION Not Known **STATUS** *None recorded* **FORM** Other Structure

SUMMARY

DESCRIPTION

SOURCES Pm Map OS 1974 1,2500 SM9703 **OTHER SOURCES**

CPAT 2007 Waterloo Public Amenity Site, Nr Pembroke Dock, Pembrokeshire DRF

PRN 20065 **NAME**

TYPE Woollen mill PERIOD Post-medieval

NGR SM980033 COMMUNITY Pembroke

CONDITION Not Known STATUS None recorded FORM Building

SUMMARY

DESCRIPTION

SOURCES Pm Map OS 1974 1,2500 SM9703 **OTHER SOURCES**

CPAT 2007 Waterloo Public Amenity Site, Nr Pembroke Dock, Pembrokeshire DRF

PRN 20066 NAME ST ANDREW'S PRESBYTERIAN CHURCH

TYPE Church PERIOD Post-medieval

NGR SM96900328 COMMUNITY Pembroke

CONDITION Not Known STATUS None recorded FORM Building

SUMMARY

DESCRIPTION

SOURCES Pm Map OS 1974 1,2500 SM9603 **OTHER SOURCES**

PRN 20067 NAME BUSH STREET NOS.64 AND 64A

TYPE Dwelling PERIOD Post-medieval

NGR SM96850330 COMMUNITY Pembroke

CONDITION Not Known **STATUS** *listed building LB*

2 FORM Building

SUMMARY

Dwelling in Pembroke. RPS July 2001

DESCRIPTION

SOURCES Mm Desc Text CADW 1994 BSAHI - Pembroke Dock p.6 Pm List WO 1981 BSAHI-Pembroke Dock p.2

OTHER SOURCES

PRN 20068 NAME CHURCH STREET

TYPE Terrace PERIOD Post-medieval

NGR SM967031 COMMUNITY Pembroke

CONDITION Not Known **STATUS** *listed building LB*

2 FORM Building

SUMMARY

DESCRIPTION

No's actually listed are: - 19, 21, 23, 25, 27, 29, 31, 33, 43, 22, 42, 44, as a selected example of mid C19 town planning.

SOURCES Mm Desc Text CADW 1994 BSAHI - Pembroke Dock p.7 Pm List WO 1981 BSAHI-Pembroke Dock p.4-9

OTHER SOURCES

PRN 20069 NAME COMMERCIAL ROW

TYPE Terrace PERIOD Post-medieval

NGR SM963034 COMMUNITY Pembroke

CONDITION Not Known STATUS listed building LB

2 FORM Building

SUMMARY

DESCRIPTION

No's 18, 27, 28 and 28a listed as representative of mid C19 architecture.

SOURCES Mm Desc Text CADW 1994 BSAHI - Pembroke Dock p.15 Pm List WO 1981 BSAHI-Pembroke Dock p.16

OTHER SOURCES

PRN 20070 NAME FRONT STREET

TYPE Terrace PERIOD Post-medieval

NGR SM963037 COMMUNITY Pembroke

CONDITION Not Known STATUS listed building LB
2 FORM Building

SUMMARY

DESCRIPTION

No's 3, 10, 27, 29, 33 Listed as being on of the first houses built in Pembroke Dock. Front St was begun in 1814 and completed by 1816.

SOURCES Pm List WO 1981 BSAHI-Pembroke Dock p.21-23 **OTHER SOURCES**

PRN 20071 NAME LAWS STREET

TYPE Terrace PERIOD Post-medieval

NGR SM968031 COMMUNITY Pembroke Dock

CONDITION Not Known STATUS listed building LB

2 FORM Building

SUMMARY

DESCRIPTION

No's 65, 67, 69, 71, 73, 75, 81, 97, 62, 64 all listed as representative of mid C19th architecture.

SOURCES Mm Note CADW 1990 Notification of de-listing of no.73, Law Street DRF Pm List WO 1981 BSAHI-Pembroke Dock p.31-34

OTHER SOURCES

PRN 20072 NAME LONDON ROAD NO.18

TYPE Dwelling PERIOD Post-medieval

NGR SM97060375 COMMUNITY Pembroke

CONDITION Not Known STATUS listed building LB
2 FORM Building

SUMMARY

Dwelling in Pembroke. RPS July 2001

DESCRIPTION

SOURCES Pm List WO 1981 BSAHI-Pembroke Dock p.36 **OTHER SOURCES**

PRN 20073 NAME MELVILLE STREET

TYPE Market PERIOD Post-medieval

NGR SM962034 COMMUNITY Pembroke

CONDITION Not Known STATUS listed building LB
2 FORM Building

SUMMARY

DESCRIPTION

SOURCES Pm List WO 1981 BSAHI-Pembroke Dock p.58 Pm Mention Western Telegraph 2003 New role ahead for Market Hall DRF **OTHER SOURCES**

PRN 20074 **NAME** MEYRICK STREET NO.16 **TYPE** Dwelling **PERIOD** Post-medieval

NGR SM96670342 COMMUNITY Pembroke
CONDITION Not Known STATUS listed building LB
2 FORM Building

SUMMARY

Dwelling in Pembroke. RPS July 2001

DESCRIPTION

SOURCES Pm List WO 1981 BSAHI-Pembroke Dock p.59 **OTHER SOURCES**

PRN 20075 NAME WATERLOO ROAD NO.12

TYPE Cottage PERIOD Post-medieval

NGR SM97600379 COMMUNITY Pembroke

CONDITION Not Known STATUS listed building LB
2 FORM Building

SUMMARY

Dwelling in Pembroke. RPS July 2001

DESCRIPTION

SOURCES Pm List WO 1981 BSAHI-Pembroke Dock p.85 **OTHER SOURCES**

PRN 20076 NAME PROSPECT PLACE NOS.42-43 47 AND 51
TYPE Terrace PERIOD Post-medieval
NGR SM967030 COMMUNITY Pembroke
CONDITION Not Known STATUS listed building LB
2 FORM Building

SUMMARY

DESCRIPTION

SOURCES Mm File Many 1989 P.A. Bedroom extension, 46 Prospect Place, Pembroke Dock Referred to R. Caple Pm List WO 1981 BSAHI-Pembroke Dock p.78

OTHER SOURCES

PRN 20080 NAME PENNAR INFANTS COUNTY PRIMARY

TYPE School PERIOD Post-medieval

NGR SM960028 COMMUNITY Pembroke

CONDITION Not Known STATUS None recorded FORM Building

SUMMARY

DESCRIPTION

SOURCES Pm Map OS 1966 1,2500 SM9602 **OTHER SOURCES**

PRN 20081 NAME PENNAR JUNIOR MIXED COUNTY PRIMARY

TYPE School PERIOD Post-medieval

NGR SM962026 COMMUNITY Pembroke

CONDITION Not Known STATUS None recorded FORM Building

SUMMARY

DESCRIPTION

SOURCES Pm Map OS 1966 1,2500 SM9602 **OTHER SOURCES**

PRN 20082 NAME ST. MARY'S CATHOLIC PRIMARY

TYPE School PERIOD Post-medieval

NGR SM967028 COMMUNITY Pembroke

CONDITION Not Known STATUS None recorded FORM Building

SUMMARY

DESCRIPTION

SOURCES Pm Map OS 1966 1,2500 SM9602 **OTHER SOURCES**

PRN 20083 NAME BETHANY BAPTIST

TYPE Church PERIOD Post-medieval

NGR SM983029 COMMUNITY Pembroke

CONDITION Not Known STATUS None recorded FORM Building

SUMMARY

DESCRIPTION

SOURCES Pm Map OS 1966 1,2500 SM9602 **OTHER SOURCES**

PRN 20084 NAME BUSH QUARRY

TYPE Quarry PERIOD Post-medieval

NGR SM9763202147 COMMUNITY Pembroke

CONDITION Near Intact **STATUS** *None recorded* **FORM** Earthwork

SUMMARY

Extensive quarry. Most of the quarrying has taken place along the

shoreline producing an open basin, now filled with salt marsh with tidal inlets. The landedge is now heavily wooded. Two of the tidal inlets are stone-lined to form a quays/revetments, PRN 35100 & 35101. KM 1997

DESCRIPTION

SOURCES Mm List Allen, B & Murphy, K 1998 Coastal survey 1997-98 - Lower Milford Haven SMR Library Pm Map OS 1966 1,2500 SM9702

OTHER SOURCES

PRN 20085 NAME PEMBROKE GRAMMAR

TYPE School PERIOD Post-medieval

NGR SM976023 COMMUNITY Pembroke

CONDITION Not Known STATUS None recorded FORM Building

SUMMARY

DESCRIPTION

SOURCES Pm Map OS 1966 1,2500 SM9702 **OTHER SOURCES**

PRN 20086 NAME HILL STREET NO.15

TYPE Dwelling PERIOD Post-medieval

NGR SM964027 COMMUNITY Pembroke

CONDITION Not Known STATUS listed building LB
2 FORM Building

SUMMARY

Dwelling in Pembroke Dock. RPS July 2001

SOURCES Pm List WO 1981 BSAHI-Pembroke Dock p.27 **OTHER SOURCES**

PRN 20087 NAME MILITARY ROAD NO.3

TYPE Dwelling PERIOD Post-medieval

NGR SM96220260 COMMUNITY Pembroke

CONDITION Not Known STATUS listed building LB
2 FORM Building

SUMMARY

Dwelling in Pembroke Dock. RPS July 2001

DESCRIPTION

SOURCES Pm List WO 1981 BSAHI-Pembroke Dock p.60 **OTHER SOURCES**

PRN 20088 NAME NORTH STREET NO.41

TYPE Dwelling PERIOD Post-medieval

NGR SM96680281 COMMUNITY Pembroke

CONDITION Not Known STATUS listed building LB
2 FORM Building

SUMMARY

Dwelling in Pembroke Dock. RPS July 2001

DESCRIPTION

Post-1841 One of a terrace - also listed are No's 37, 39, 48 and 50 as being examples of mid C19th single storey housing.

SOURCES Pm List WO 1981 BSAHI-Pembroke Dock p.61-2 **OTHER SOURCES**

PRN 20089 NAME GILGAL BAPTIST

TYPE Church PERIOD Post-medieval

NGR SM96200248 COMMUNITY Pembroke

CONDITION Not Known STATUS None recorded FORM Building

SUMMARY

DESCRIPTION

SOURCES Pm Map OS 1966 1,250 SM9602 **OTHER SOURCES**

PRN 20090 NAME PEMBROKE FERRY

TYPE Dwelling PERIOD Post-medieval

NGR SM9704 COMMUNITY Pembroke

CONDITION Not Known STATUS listed building LB

2 FORM Building

SUMMARY

Dwelling in Pembroke Dock. RPS July 2001

DESCRIPTION

No's 18, 20, 26, 28, 30 all listed

SOURCES Pm List WO 1981 BSAHI-Pembroke Dock p.75-6 **OTHER SOURCES**

PRN 20091 NAME PEMBROKE HAVEN YACHT CLUB

TYPE Custom house **PERIOD** Post-medieval

NGR SM9704 COMMUNITY Pembroke Dock

CONDITION Not Known STATUS None recorded FORM Building

SUMMARY

DESCRIPTION

SOURCES Pm List WO 1981 BSAHI-Pembroke Dock p.77 **OTHER SOURCES**

PRN 21673 NAME TEMPERANCE HALL

TYPE Temperance hall **PERIOD** Post-medieval **NGR** SM968035 **COMMUNITY** Pembroke Dock

CONDITION Destroyed STATUS None recorded FORM Building

SUMMARY

Former Temperance Hall in Tenby. RPS July 2001

DESCRIPTION

SOURCES Pm Mention 1984 SRF W.Telegraph, 3.10.1984 **OTHER SOURCES**

PRN 2347 NAME CHURCHWAY

TYPE Church land **PERIOD** Medieval, Post-medieval

NGR SM960054 COMMUNITY Neyland

CONDITION STATUS *None recorded* **FORM** Place-name

SUMMARY

DESCRIPTION

SOURCES Mh Map 1838 Tithe Map & Apport, Llansthowell Ph Mm AP Vertical Meridian Airmaps 1955 190-200 16432-3 Mm List OS 1964 SM90 NE(M)

OTHER SOURCES

PRN 23500 NAME TRINITY WHARF

TYPE Wharf PERIOD Post-medieval

NGR SM97870510 COMMUNITY Burton

CONDITION Near Intact **STATUS** *None recorded* **FORM** Other

Structure

SUMMARY

A wooden jetty built circa 1880 to provide a landing stage for vessels deployed by the Trinity House depot for serving and servicing lightships, lighthouses and fleet tankers. The jetty has under-slung rooms for storage and is currently disused. It is in remarkably good condition although the timbers, especially around the windows of the storage rooms, are beginning to fall into disrepair. The Trinity house depot was transferred to Swansea in 1926. RSR December 2002.

DESCRIPTION

Also Trinity house.

SOURCES Mm Desc Text DAT 2003 Milford Haven Historic Audit report no.2003-93 ACA Reports

Pm Map OS 1909 2nd Ed.Pembrokeshire Sheet XL.NW

Pm Map OS 1975 1:10000 SM90NE

OTHER SOURCES

Report Hall, J and Sambrook, P 2011 NEYLAND HUB HERITAGE AND NATURAL ENVIRONMENT AUDIT: PART A BURTON COMMUNITY AUDIT

PRN 24428 NAME NEYLAND BATTERY

TYPE Battery **PERIOD** Post-medieval

NGR SM964047 COMMUNITY Neyland

CONDITION Near Intact **STATUS** scheduled ancient monument

PE452 FORM Building

SUMMARY

This battery - or gun emplacement survives with its bastion clearly delineated on the ordnance map. The building with is said to be contemporary and its cellars to still contain parts of the Magazine. Dated by Roger Thomas to the period of the American War of Independence - it appears on a map of post 1763 which shows the proposed position of a

number of fortifications around the Haven - see PRN 24429. T.A. James. 30:09:1987. The Bath House Redan is an irregular, five sided, artillery fortification built at the outbreak of the American War of Independence to protect an emergency shipyard building frigates for the Royal Navy. CADW 1992. A curving length of sea wall, stone built, enclosing area in front of building PRN 34835. KM & BA 1997

DESCRIPTION

SOURCES Mm Mention Allen, B & Murphy, K 1997 Milford Haven Survey SMR Library

Mm Desc Text CADW 1992 AM107 SAM file

Mm Desc Text CADW 1992 Notification of new scheduling SAM files

Mm Note CADW 1992 SRF

Mm Desc Text CADW 1994 AM107 SAM file, Pe 452

Mm Desc Text CADW 2003 AM107 SAM file, PE452

Mm GP DAT 1987 Colour Slide under 24429

Mm Note James, TA 1987 SRF

Mm File Many 2004 Planning appliction 03-1426 for 4 dwellings close to The Bath House DRF

Mm File Many 2004 Planning application 03-1422 for 3 dwellings on land adjacent to Bath House and Redan PRN 34835

Mm GP Murphy, K 1997 DAT97-20-2, DAT97-20-3, DAT97-20-19, DAT97-22-20, DAT97-22-21, DAT97-22-23

Mm GP Murphy, K 1997 Five colour slides GP slide file

Mm AP Oblique Musson CR 1993 AP93-1.19 Good close up from W Mm AP Oblique Musson CR 1993 AP93-1.20 Good close up from SW. Wide paved slip (14690) of disused Hobbs Point-Neyland ferry to N.

OTHER SOURCES

Report Hall, J and Sambrook, P 2011 NEYLAND HUB HERITAGE AND NATURAL ENVIRONMENT AUDIT: PART G NEYLAND COMMUNITY AUDIT

PRN 24442 NAME ALBION SQUARE MEMORIAL

TYPE Commemorative monument **PERIOD** Post-medieval

NGR SM96440340 COMMUNITY Pembroke Dock

CONDITION STATUS *None recorded* **FORM** None

SUMMARY

DESCRIPTION

SOURCES Mm GP James, TA 1986 Colour Slide **OTHER SOURCES**

PRN 24446 NAME LLANION BARRACKS

TYPE Barracks PERIOD Post-medieval

NGR SM96760416 COMMUNITY Pembroke Dock

CONDITION Damaged STATUS None recorded FORM Building

SUMMARY

1903-72 Barracks now in use as light industry premises and domestic residence. Large complex of red brick buildings built at the turn of the 20th century to complement an existing hutted camp a further phase of construction occurred during the Second World War. Became surplus to the needs of the MOD in 1967. Sold in 1973. RJC Thomas 1993. Construction of these red brick built barracks began in 1899 and was completed in 1906. They were intended and seen as modern barracks for the late Victorian imperial army with better quality accomodation for soldiers and their families. They were built on a new site east of Pembroke Dock and replaced the old Defensible Barracks (PRN 4517). Llanion Barracks were declared surplus to military requirements by 1966. The former HQ buildings and officers' mess were taken over by the newly formed South Pembrokeshire District Council and remain in local authority use by Pembrokeshire County Council to this day. HJ & RSR April 1999.

DESCRIPTION

SOURCES Mm Plan 1877 Plan 429-1-0105 Brompton Barracks Pm Desc Text Carradice,P 1991 The Book of Pembroke Dock Barracuda Books, ISBN 0 86023 4843

Mm List DAT 1987 CR 24429, Milford Haven Defences

Pm Note NPP 1985 The Fortification of Milford Haven and Pembroke Dock DRF under 24429

Mm AP Vertical RAF 1946 Sortie No 106G-UK-1629 Frames 3138-3139 Mm GP Thomas, R 1993

Pm Desc Text Thomas, R 1994 Survey of 19th and 20th Century Military Buildings of Pembrokeshire

Mm Record Form Thomas, R 1994 Disused Military Buildings Study Site No 063-000, DRF

Mm File many 1989 Planning Application to convert army building to two dwellings. Llanion Barracks DRF

OTHER SOURCES

PRN 24448 NAME PATER BATTERY

TYPE Battery PERIOD Post-medieval

NGR SM9503 COMMUNITY Pembroke Dock

CONDITION Destroyed STATUS None recorded FORM Building

SUMMARY

DESCRIPTION

SOURCES Pm Mention Country Life 1976 Milford Haven's Harbour Defences Copy DRF under 24429 Mm List DAT 1987 CR 24429 Pm Note NPP 1985 The Fortification of Milford Haven and Pembroke Dock DRF under 24429

OTHER SOURCES

PRN 24449 NAME PATERCHURCH FORT

TYPE Fort PERIOD Post-medieval

NGR SM9503 COMMUNITY Pembroke Dock

CONDITION Near Destroyed STATUS listed building LB

2 FORM Building

SUMMARY

SOURCES Mm Desc Text CADW 1994 BSAHI - Pembroke Dock p.62 Pm Mention Country Life 1976 Milford Haven's Harbour Defences DRF under 24429

Mm List DAT CR 24429

Pm Mention NPP 1985 The Fortification of Milford Haven and Pembroke Dock Copy DRF under 24429

OTHER SOURCES

PRN 24462 NAME NEYLAND

TYPE Town PERIOD Post-medieval

NGR SM9604 COMMUNITY Llanstadwell

CONDITION Not Known **STATUS** *None*

recorded FORM Topog; building

SUMMARY

DESCRIPTION

SOURCES Pm Desc Text John, B 1981 Milford Haven Waterway p.20 **OTHER SOURCES**

PRN 24463 NAME PEMBROKE DOCK

TYPE Town PERIOD Post-medieval

NGR SM9503 COMMUNITY Pembroke Dock

CONDITION Not Known **STATUS** *Pembrokeshire Coast National*

Park FORM Topog; building

SUMMARY

DESCRIPTION

SOURCES Pm Desc Text John, B 1981 Milford Haven Waterway p.21-23

OTHER SOURCES

AP Oblique (digital) James, T 1988 SM70NW010 (jpg)

PRN 24477 NAME WEST QUAYSIDE HOBBS POINT PEMBROKE DOCK

TYPE Telephone box **PERIOD** Post-medieval

NGR SM967042 COMMUNITY Pembroke Dock

CONDITION Intact STATUS listed building LB 2 FORM Building

SUMMARY

DESCRIPTION

SOURCES Mm Desc Text CADW 1988 Notification of Listing DRF(18:18-319)

Pm Desc Text Cadw 1994 BSAHI-Pembroke Dock p.34

OTHER SOURCES

PRN 25227 NAME NEYLAND

TYPE Town PERIOD Post-medieval

NGR SM9604 COMMUNITY Neyland

CONDITION STATUS *None recorded* **FORM** Topography

SUMMARY

DESCRIPTION

SOURCES Mm Note Preseli Pembrokeshire District Council 1989
Application to extend and develop The Coburg Inn DRF
Mm Note Preseli Pembrokeshire District Council 1990 Application for COU from restaurant to residential at 57, High Street Referred to R.Caple, DRF

OTHER SOURCES

Report Hall, J and Sambrook, P 2011 NEYLAND HUB HERITAGE AND NATURAL ENVIRONMENT AUDIT: PART G NEYLAND COMMUNITY AUDIT

PRN 25230 NAME PEMBROKE DOCK

TYPE Town PERIOD Post-medieval

NGR SM9503 COMMUNITY Pembroke

CONDITION STATUS *None recorded* **FORM** Topography

SUMMARY

DESCRIPTION

SOURCES Pm Desc Text Western Telegraph 1989 Battle Begins to extend key route DRF

Mm Plan Williams, U.D.B. 1989 A4139 Tenby to Pembroke Dock, Route 9: Pembroke Dock DRF

OTHER SOURCES

PRN 26193 NAME POINT LANE

TYPE Searchlight battery PERIOD Modern

NGR SM98700402 COMMUNITY Cosheston

CONDITION Destroyed **STATUS** *None recorded* **FORM** Other Structure

SUMMARY

1940-45, Air Defence Searchlight Battery, now demolished, consisting of two hut bases. RJC.Thomas,18.01.93.

DESCRIPTION

SOURCES Mm List DAT 1999 Milford Haven Historic Audit - Part 1 Pembroke Ferry to Garron Pill Stage 1 Data gathering Mm AP Vertical RAF 07.07.46 Sortie No. 106G-UK-1625 Frames 6345-6346

Mm Record Form Thomas, R 1994 Disused Military Buildings Study Site No. ^011-000

Pm Desc Text Thomas, R 1994 Survey of 19th and 20th Century Military

Buildings of Pembrokeshire

OTHER SOURCES

CPAT 2007 Waterloo Public Amenity Site, Nr Pembroke Dock, Pembrokeshire DRF

PRN 26206 NAME DIMOCKS CORNER

TYPE Barrage balloon site **PERIOD** Modern

NGR SM97560359 COMMUNITY Pembroke Dock

CONDITION Destroyed **STATUS** *None recorded* **FORM** Other Structure

SUMMARY

1940-44, Air Defence, Barrage Balloon, now demolished. A central cabel loop set in a concrete block, encircled at 45 degree intervals by eight concrete tethering blocks. RJC.Thomas, 22.01.93.

DESCRIPTION

SOURCES Mm AP Vertical RAF 07.07.46. Sortie No. 106G-UK-1625 Frame 6346

Mm Record Form Thomas, R 1994 Disused Military Buildings Study Site No. ^021-000

Pm Desc Text Thomas, R 1994 Survey of 19th and 20th Century Military Buildings of Pembrokeshire

OTHER SOURCES

PRN 26207 NAME PEMBROKE DOCK

TYPE Emergency water supply **PERIOD** Modern

NGR SM97630375 COMMUNITY Pembroke Dock

CONDITION Destroyed **STATUS** *None recorded* **FORM** Other Structure

SUMMARY

1940-45, Civil Defence, Static Water Tank, Emergency Water Supply, now demolished. An octagonal static water tank. RJC.Thomas, 22.01.93.

SOURCES Mm AP Vertical RAF 07.07.46. Sortie No. 106G-UK-1625 Frame 6346

Mm Record Form Thomas, R 1994 Disused Military Buildings Study Site No. ^022-000

Pm Desc Text Thomas, R 1994 Survey of 19th and 20th Century Military Buildings of Pembrokeshire

OTHER SOURCES

PRN 26208 NAME FRONT STREET

TYPE Emergency water supply **PERIOD** Modern

NGR SM96610374 COMMUNITY Pembroke Dock

CONDITION Destroyed **STATUS** *None recorded* **FORM** Other Structure

SUMMARY

1940-45, Civil Defence, Static Water Tank, Emergency Water Supply, now demolished. An octagonal static water tank. RJC.Thomas, 22.01.93.

DESCRIPTION

SOURCES Pm Desc Text Thomas,R 1994 Survey of 19th and 20th Century Military Buildings of Pembrokeshire Mm Record Form Thomas,R 1994 Disused Military Buildings Study Site No. ^023-000

OTHER SOURCES

PRN 26209 NAME RAF PEMBROKE DOCK

TYPE Barrage balloon site **PERIOD** Modern

NGR SM95850379 COMMUNITY Pembroke Dock

CONDITION Destroyed **STATUS** *None recorded* **FORM** Other Structure

SUMMARY

1940-44, Air Defence, Barrage Balloon, now demolished. Central cable

loop set in a concrete block, encircled at 45 degree intervals by eight concrete tethering blocks. RJC.Thomas, 22.01.93.

DESCRIPTION

SOURCES Mm AP Vertical RAF 08.07.46. Sortie No. 106G-UK-1629 Frames 3136-3137

Mm Record Form Thomas, R 1994 Disused Military Buildings Study Site No. ^024-000

Pm Desc Text Thomas, R 1994 Survey of 19th and 20th Century Military Buildings of Pembrokeshire

OTHER SOURCES

PRN 26210 NAME BARRACK HILL

TYPE Barrage balloon site PERIOD Modern

NGR SM95680326 COMMUNITY Pembroke Dock

CONDITION Destroyed **STATUS** *None recorded* **FORM** Other Structure

SUMMARY

1940-44, Air Defence, Barrage Balloon, now demolished. Central cable loop set in a concrete block, encircled at 45 degree intervals by eight concrete tethering blocks. RJC.Thomas, 22.01.93.

DESCRIPTION

SOURCES Mm AP Vertical RAF 07.07.46. Sortie No. 106G-UK-1625 Frames 4359-4360

Mm Record Form Thomas, R 1994 Disused Military Buildings Study Site No. ^025-000

Pm Desc Text Thomas, R 1994 Survey of 19th and 20th Century Military Buildings of Pembrokeshire

OTHER SOURCES

PRN 26212 NAME MILITARY ROAD

TYPE Barrage balloon site PERIOD Modern

NGR SM95700265 COMMUNITY Pembroke Dock

CONDITION Destroyed **STATUS** *None recorded* **FORM** Other Structure

SUMMARY

1940-44, Air Defence, Barrage Balloon, now demolished. Central cable loop set in a concrete block, encircled at 45 degree intervals by eight concrete tethering blocks. RJC.Thomas, 22.01.93.

DESCRIPTION

SOURCES Mm AP Vertical RAF 07.07.46. Sortie No. 106G-UK-1625 Frames 4359-4360

Mm Record Form Thomas, R 1994 Disused Military Buildings Study Site No. ^027-000

Pm Desc Text Thomas, R 1994 Survey of 19th and 20th Century Military Buildings of Pembrokeshire

OTHER SOURCES

PRN 26213 NAME ST. PATRICKS PLAYING FIELD

TYPE Barrage balloon site PERIOD Modern

NGR SM96280258 COMMUNITY Pembroke Dock

CONDITION Destroyed **STATUS** *None recorded* **FORM** Other Structure

SUMMARY

1940-44, Air Defence, Barrage Balloon, now demolished. Central cable loop set in a concrete block, encircled at 45 degree intervals by eight concrete tethering blocks. RJC.Thomas, 22.01.93.

DESCRIPTION

SOURCES Mm AP Vertical RAF 07.07.46. Sortie No. 106G-UK-1625 Frames 4359-4360

Mm Record Form Thomas, R 1994 Disused Military Buildings Study Site

No. ^028-000

Pm Desc Text Thomas, R 1994 Survey of 19th and 20th Century Military Buildings of Pembrokeshire

OTHER SOURCES

PRN 26214 NAME WAR MEMORIAL PARK

TYPE Barrage balloon site PERIOD Modern

NGR SM97020320 COMMUNITY Pembroke Dock

CONDITION Destroyed **STATUS** *None recorded* **FORM** Other Structure

SUMMARY

1940-44, Air Defence, Barrage Balloon, now demolished. RJC.Thomas, 22.01.93.

DESCRIPTION

SOURCES Pm Desc Text Thomas,R 1994 Survey of 19th and 20th Century Military Buildings of Pembrokeshire Mm Record Form Thomas,R 1994 Disused Military Buildings Study Site No. ^029-000

OTHER SOURCES

PRN 26215 NAME WAR MEMORIAL PARK

TYPE Air raid shelter PERIOD Modern

NGR SM97040327 COMMUNITY Pembroke Dock

CONDITION Destroyed **STATUS** *None recorded* **FORM** Other Structure

SUMMARY

1940-45, Civil Defence, Surface Air Raid Shelter, now demolished. A single storey, brick built, flat concrete roof, rectangular plan, 50 person capacity. RJC.Thomas, 22.01.93.

SOURCES Mm AP Vertical RAF 08.07.46. Sortie No. 106G-UK-1629 Frame 3138

Mm Record Form Thomas, R 1994 Disused Military Buildings Study Site No. ^030-000

Pm Desc Text Thomas, R 1994 Survey of 19th and 20th Century Military Buildings of Pembrokeshire

OTHER SOURCES

PRN 26216 NAME MEYRICK STREET

TYPE Air raid shelter PERIOD Modern

NGR SM96710353 COMMUNITY Pembroke Dock

CONDITION Destroyed **STATUS** *None recorded* **FORM** Other Structure

SUMMARY

1940-45, Civil Defence, Surface Air Raid Shelter, now demolished. A single storey, brick built, flat concrete roof, rectangular plan, 50 person capacity. RJC.Thomas, 22.01.93.

DESCRIPTION

SOURCES Pm Desc Text Thomas,R 1994 Survey of 19th and 20th Century Military Buildings of Pembrokeshire Mm Record Form Thomas,R 1994 Disused Military Buildings Study Site No. ^031-000

OTHER SOURCES

PRN 26217 NAME LOWER MEYRICK STREET

TYPE Air raid shelter PERIOD Modern

NGR SM96740363 COMMUNITY Pembroke Dock

CONDITION Destroyed **STATUS** *None recorded* **FORM** Other Structure

SUMMARY

1940-45, Civil Defence, Surface Air Raid Shelter, now demolished. A

single storey, brick built, flat concrete roof, rectangular plan, 50 person capacity. RJC.Thomas, 22.01.93.

DESCRIPTION

SOURCES Mm AP Vertical RAF 08.07.46. Sortie No. 106G-UK-1629 Frame 3138

Mm Record Form Thomas, R 1994 Disused Military Buildings Study Site No. ^032-000

Pm Desc Text Thomas, R 1994 Survey of 19th and 20th Century Military Buildings of Pembrokeshire

OTHER SOURCES

PRN 26218 NAME BARRACK HILL

TYPE Pill box PERIOD Modern

NGR SM95960303 COMMUNITY Pembroke Dock

CONDITION Damaged **STATUS** *None recorded* **FORM** Other Structure

SUMMARY

1940-41, Anti Invasion, Defence Post/Pillbox, buried. Earth mound surmounted by a golf tee covers a buried pillbox of a semi-sunken type. RJC.Thomas, 22.01.93.

DESCRIPTION

SOURCES Pm Desc Text Thomas,R 1994 Survey of 19th and 20th Century Military Buildings of Pembrokeshire Mm Record Form Thomas,R 1994 Disused Military Buildings Study Site No. ^033-000

OTHER SOURCES

PRN 26219 NAME COUNTY SCHOOL ARGYLE STREET

TYPE Emergency water supply PERIOD Modern

NGR SM97200334 COMMUNITY Pembroke Dock

CONDITION STATUS None recorded FORM Other Structure

SUMMARY

1940-45, Civil Defence, Static Water Tank, Emergency Water Supply, now demolished. Square static water tank. RJC.Thomas, 22.01.93.

DESCRIPTION

SOURCES Mm AP Vertical RAF 08.07.46. Sortie No. 106G-UK-1629 Frame 3138

Mm Record Form Thomas, R 1994 Disused Military Buildings Study Site No. ^034-000

Pm Desc Text Thomas, R 1994 Survey of 19th and 20th Century Military Buildings of Pembrokeshire

OTHER SOURCES

PRN 26220 NAME TREOWEN ROAD

TYPE Air raid precaution centre PERIOD Modern

NGR SM96300292 COMMUNITY Pembroke Dock

CONDITION Intact **STATUS** *None recorded* **FORM** Building

SUMMARY

1941-45, Civil Defence, Air Raid Precaution Centre, now used by 1st Pembroke Haven Scouts. A single storey, brick built, flat concrete, 'L' plan. Entrance in east wall of north range. Four light standard steel windows used throughout. Timber air raid siren pole located a little to the east of the south range. RJC.Thomas, 22.01.93.

DESCRIPTION

SOURCES Mm AP Vertical RAF 07.07.46. Sortie No. 106G-UK-1625 Frame 4359-4360

Mm GP Thomas, R 1993

Mm Record Form Thomas, R 1994 Disused Military Buildings Study Site No. ^035-000

Pm Desc Text Thomas, R 1994 Survey of 19th and 20th Century Military Buildings of Pembrokeshire

OTHER SOURCES

PRN 26221 NAME FERRY ROAD

TYPE Emergency water supply PERIOD Modern

NGR SM96220246 COMMUNITY Pembroke Dock

CONDITION Destroyed **STATUS** *None recorded* **FORM** Other Structure

SUMMARY

1940-45, Civil Defence, Static Water Tank, Emergency Water Supply, now demolished. Octagonal static water tank. RJC.Thomas, 22.01.93.

DESCRIPTION

SOURCES Mm AP Vertical RAF 07.07.46. Sortie No. 106G-UK-1625 Frame 4359-4360

Mm Record Form Thomas, R 1994 Disused Military Buildings Study Site No. ^036-000

Pm Desc Text Thomas, R 1994 Survey of 19th and 20th Century Military Buildings of Pembrokeshire

OTHER SOURCES

PRN 26222 NAME FERRY ROAD

TYPE Air raid shelter PERIOD Modern

NGR SM96020230 COMMUNITY Pembroke Dock

CONDITION Destroyed **STATUS** *None recorded* **FORM** Other Structure

SUMMARY

1940-45, Civil Defence, Communal, Air Raid Shelter, now demolished. Four single and six double 50 person capacity surface air raid shelters dispersed in two fields. Single storey, brick built, flat concrete roof, rectangular plan. RJC.Thomas, 22.01.93.

SOURCES Mm AP Vertical RAF 07.07.46. Sortie No. 106G-UK-1625 Frame 4358-4360

Mm Record Form Thomas, R 1994 Disused Military Buildings Study Site No. ^037-000

Pm Desc Text Thomas, R 1994 Survey of 19th and 20th Century Military Buildings of Pembrokeshire

OTHER SOURCES

PRN 26223 NAME THREE LAKES FERRY LANE

TYPE Air raid shelter **PERIOD** Modern

NGR SM97680310 COMMUNITY Pembroke Dock

CONDITION Destroyed **STATUS** *None recorded* **FORM** Other Structure

SUMMARY

1940-45, Civil Defence, Communal, Air Raid Shelter, now demolished. Four single and seven double 50 person capacity surface air raid shelters. Single storey, brick built, flat concrete roof, surface air raid shelters. RJC.Thomas, 22.01.93.

DESCRIPTION

SOURCES Mm AP Vertical RAF 07.07.46. Sortie No. 106G-UK-1625 Frame 6346

Mm Record Form Thomas, R 1994 Disused Military Buildings Study Site No. ^038-000

Pm Desc Text Thomas, R 1994 Survey of 19th and 20th Century Military Buildings of Pembrokeshire

OTHER SOURCES

PRN 26225 NAME BRITANNIA ROAD

TYPE Barrage balloon site PERIOD Modern

NGR SM96760282 COMMUNITY Pembroke Dock

CONDITION Destroyed **STATUS** *None recorded* **FORM** Other Structure

SUMMARY

1940-44, Air Defence, Barrage Balloon, now demolished. Central cable loop set in concrete block, encircled at 45 degree intervals by eight tethering blocks. RJC.Thomas, 22.01.93.

DESCRIPTION

SOURCES Pm Desc Text Thomas,R 1994 Survey of 19th and 20th Century Military Buildings of Pembrokeshire Mm Record Form Thomas,R 1994 Disused Military Buildings Study Site No. ^040-000

OTHER SOURCES

PRN 26226 NAME BRITANNIA ROAD

TYPE Emergency water supply **PERIOD** Modern

NGR SM96740284 COMMUNITY Pembroke Dock

CONDITION Destroyed **STATUS** *None recorded* **FORM** Other Structure

SUMMARY

1940-44, Civil Defence, Static Water Tank, Emergency Water Supply, now demolished. Square, static water tank. RJC.Thomas, 22.01.93.

DESCRIPTION

SOURCES Mm Record Form Thomas, R 1994 Disused Military Buildings Study Site No. ^041-000

Pm Desc Text Thomas, R 1994 Survey of 19th and 20th Century Military Buildings of Pembrokeshire

OTHER SOURCES

PRN 26227 NAME PEMBROKE DOCK RAILWAY STATION

TYPE Air raid shelter PERIOD Modern

NGR SM97040352 COMMUNITY Pembroke Dock

CONDITION Destroyed **STATUS** *None recorded* **FORM** Other Structure

SUMMARY

1940-45, Civil Defence, Air Raid Shelter, now demolished. Single storey, brick built, flat concrete roof, double 50 person capacity, surface air raid shelter RJC. Thomas, 22.01.93.

DESCRIPTION

SOURCES Mm AP Vertical RAF 08.07.46. Sortie No. 106G-UK-1629 Frame 3138

Mm Record Form Thomas, R 1994 Disused Military Buildings Study Site No. ^042-000

Pm Desc Text Thomas, R 1994 Survey of 19th and 20th Century Military Buildings of Pembrokeshire

OTHER SOURCES

PRN 26228 NAME I ANION COUNTY PRIMARY SCHOOL

TYPE Air raid shelter PERIOD Modern

NGR SM97430364 COMMUNITY Pembroke Dock

CONDITION Destroyed **STATUS** *None recorded* **FORM** Other Structure

SUMMARY

1940-45, Civil Defence, Air Raid Shelter, now demolished. Three surface air raid shelters, one rectangular and two 'L' shaped. RJC.Thomas, 22.01.93.

DESCRIPTION

SOURCES Mm AP Vertical RAF 08.07.46. Sortie No. 106G-UK-1629 Frame 3138-3139

Mm Record Form Thomas, R 1994 Disused Military Buildings Study Site No. ^043-000

Pm Desc Text Thomas, R 1994 Survey of 19th and 20th Century Military Buildings of Pembrokeshire

OTHER SOURCES

PRN 26229 NAME LLANION COUNTY PRIMARY SCHOOL

TYPE Air raid shelter PERIOD Modern

NGR SM97430364 COMMUNITY Pembroke Dock

CONDITION Destroyed **STATUS** *None recorded* **FORM** Other Structure

SUMMARY

1940-45, Civil Defence, Surface Air Raid Shelter, now demolished. Single storey, brick construction, flat concrete roof, rectangular plan built against playground wall. RJC.Thomas, 22.01.93.

DESCRIPTION

SOURCES Mm AP Vertical RAF 08.07.46. Sortie No. 106G-UK-1629 Frame 3138-3139

Mm Record Form Thomas, R 1994 Disused Military Buildings Study Site No. ^043-001

Pm Desc Text Thomas, R 1994 Survey of 19th and 20th Century Military Buildings of Pembrokeshire

OTHER SOURCES

PRN 26230 NAME LLANION COUNTY PRIMARY SCHOOL

TYPE Air raid shelter PERIOD Modern

NGR SM97400367 COMMUNITY Pembroke Dock

CONDITION Destroyed **STATUS** *None recorded* **FORM** Other Structure

SUMMARY

1940-45, Civil Defence, Surface Air Raid Shelter, now demolished. Single storey, brick construction, flat concrete roof, 'L' plan built into the north west corner of the playground wall. RJC.Thomas, 22.01.93.

DESCRIPTION

SOURCES Mm AP Vertical RAF 08.07.46. Sortie No. 106G-UK-1629 Frame 3138-3139

Mm Record Form Thomas, R 1994 Disused Military Buildings Study Site No. ^043-002

Pm Desc Text Thomas, R 1994 Survey of 19th and 20th Century Military Buildings of Pembrokeshire

OTHER SOURCES

PRN 26231 NAME LLANION COUNTY PRIMARY SCHOOL

TYPE Air raid shelter PERIOD Modern

NGR SM97440366 COMMUNITY Pembroke Dock

CONDITION Destroyed **STATUS** *None recorded* **FORM** Other Structure

SUMMARY

1940-45, Civil Defence, Surface Air Raid Shelter, now demolished. Single storey, brick construction, flat concrete roof, 'L' plan built into the north east corner of the playground wall. RJC.Thomas, 22.01.93.

DESCRIPTION

SOURCES Mm AP Vertical RAF 08.07.46. Sortie No. 106G-UK-1629 Frame 3138-3139

Mm Record Form Thomas, R 1994 Disused Military Buildings Study Site No. ^043-003

Pm Desc Text Thomas, R 1994 Survey of 19th and 20th Century Military Buildings of Pembrokeshire

OTHER SOURCES

PRN 26233 NAME LLANREATH OIL DEPOT

TYPE Ditch PERIOD Modern

NGR SM95000300 COMMUNITY Pembroke Dock

CONDITION Intact **STATUS** *None recorded* **FORM** Other Structure

SUMMARY

Naval Depot rock cut moat/ditch, now derelict. RJC. Thomas, 24.01.93.

DESCRIPTION

SOURCES Mm AP Vertical RAF 07.07.46. Sortie No. 106G-UK-1625 Frames 4359-4361

Pm Desc Text Richards, W 1983 Pembrokeshire Under Fire West Wales Guardian

Pm Desc Text Scott, V 1980 Inferno 1940 Western Telegraph

Mm Record Form Thomas, R 1994 Disused Military Buildings Study Site No. ^046-001, DRF

Pm Desc Text Thomas, R 1994 Survey of 19th and 20th Century Military Buildings of Pembrokeshire

OTHER SOURCES

PRN 26234 NAME LLANREATH OIL DEPOT

TYPE Ditch PERIOD Modern

NGR SM95150308 COMMUNITY Pembroke Dock

CONDITION Damaged **STATUS** *None recorded* **FORM** Other Structure

SUMMARY

Naval Depot, rock cut moat/ditch, now derelict. RJC. Thomas, 24.01.93.

DESCRIPTION

SOURCES Mm AP Vertical RAF 07.07.46. Sortie No. 106G-UK-1625 Frames 4359-4361

Pm Desc Text Richards, W 1983 Pembrokeshire Under Fire West Wales Guardian

Pm Desc Text Scott, V 1980 Inferno 1940 Western Telegraph

Mm Record Form Thomas, R 1994 Disused Military Buildings Study Site No. ^046-002, DRF

Pm Desc Text Thomas, R 1994 Survey of 19th and 20th Century Military Buildings of Pembrokeshire

OTHER SOURCES

PRN 26235 NAME LLANREATH OIL DEPOT

TYPE Ditch PERIOD Modern

NGR SM95330306 COMMUNITY Pembroke Dock

CONDITION Damaged **STATUS** *None recorded* **FORM** Other Structure

SUMMARY

Naval Depot, rock cut moat/ditch, infilled, area now derelict. RJC.Thomas, 24.01.93.

DESCRIPTION

SOURCES Mm AP Vertical RAF 07.07.46. Sortie No. 106G-UK-1625 Frames 4359-4361

Pm Desc Text Richards, W 1983 Pembrokeshire Under Fire West Wales Guardian

Pm Desc Text Scott, V 1980 Inferno 1940 Western Telegraph

Mm Record Form Thomas, R 1994 Disused Military Buildings Study Site No. $^{046-003}$, DRF

Pm Desc Text Thomas, R 1994 Survey of 19th and 20th Century Military Buildings of Pembrokeshire

OTHER SOURCES

PRN 26236 NAME LLANREATH OIL DEPOT

TYPE Ditch PERIOD Modern

NGR SM95480300 COMMUNITY Pembroke Dock

CONDITION Damaged **STATUS** *None recorded* **FORM** Other

Structure

SUMMARY

Naval Depot, rock cut moat/ditch, infilled, area now derelict. RJC.Thomas, 24.01.93.

DESCRIPTION

SOURCES Mm AP Vertical RAF 07.07.46. Sortie No. 106G-UK-1625 Frames 4359-4361

Pm Desc Text Richards, W 1983 Pembrokeshire Under Fire West Wales Guardian

Pm Desc Text Scott, V 1980 Inferno 1940 Western Telegraph

Mm Record Form Thomas, R 1994 Disused Military Buildings Study Site No. ^046-004, DRF

Pm Desc Text Thomas, R 1994 Survey of 19th and 20th Century Military Buildings of Pembrokeshire

OTHER SOURCES

PRN 26237 NAME LLANREATH OIL DEPOT

TYPE Pump house PERIOD Modern

NGR SM95530307 COMMUNITY Pembroke Dock

CONDITION Intact **STATUS** *None recorded* **FORM** Other Structure

SUMMARY

Naval Depot pumphouse, now derelict. RJC. Thomas, 24.01.93.

DESCRIPTION

SOURCES Mm AP Vertical RAF 07.07.46. Sortie No. 106G-UK-1625 Frames 4359-4361

Pm Desc Text Richards, W 1983 Pembrokeshire Under Fire West Wales Guardian

Pm Desc Text Scott, V 1980 Inferno 1940 Western Telegraph Mm Record Form Thomas, R 1994 Disused Military Buildings Study Site No. ^046-005. DRF

Pm Desc Text Thomas, R 1994 Survey of 19th and 20th Century Military Buildings of Pembrokeshire

OTHER SOURCES

PRN 26238 NAME QUEENS SQUARE QUEENS STREET

TYPE Air raid shelter PERIOD Modern

NGR SM96500354 COMMUNITY Pembroke Dock

CONDITION Destroyed STATUS None recorded FORM Other

Structure

SUMMARY

1940-45, Civil Defence, Air Raid Shelter, now demolished. A single storey, brick built, flat concrete roof, double 50 person capacity surface air raid shelter. RJC.Thomas, 23.01.93.

DESCRIPTION

SOURCES Mm AP Vertical RAF 08.07.46. Sortie No. 106G-UK-1629 Frames 3137-3138

Mm Record Form Thomas, R 1994 Disused Military Buildings Study Site No. ^047-000, DRF

Pm Desc Text Thomas, R 1994 Survey of 19th and 20th Century Military Buildings of Pembrokeshire

OTHER SOURCES

PRN 26239 NAME QUEENS SQUARE QUEENS STREET

TYPE Air raid shelter PERIOD Modern

NGR SM96480354 COMMUNITY Pembroke Dock

CONDITION Destroyed **STATUS** *None recorded* **FORM** Other Structure

SUMMARY

1940-45, Civil Defence, Air Raid Shelter, now demolished. A single storey, brick built, flat concrete roof, double 50 person capacity surface air raid shelter. RJC.Thomas, 23.01.93.

DESCRIPTION

SOURCES Mm AP Vertical RAF 08.07.46. Sortie No. 106G-UK-1629 Frames 3137-3138

Mm Record Form Thomas, R 1994 Disused Military Buildings Study Site No. ^048-000, DRF

Pm Desc Text Thomas, R 1994 Survey of 19th and 20th Century Military Buildings of Pembrokeshire

OTHER SOURCES

PRN 26240 NAME QUEENS SQUARE QUEENS STREET

TYPE Emergency water supply **PERIOD** Modern

NGR SM96480356 COMMUNITY Pembroke Dock

CONDITION Destroyed **STATUS** *None recorded* **FORM** Other Structure

SUMMARY

1940-45, Civil Defence, Square Static Water Tank, Emergency Water Supply, now demolished. RJC.Thomas, 23.01.93.

DESCRIPTION

SOURCES Mm AP Vertical RAF 08.07.46. Sortie No. 106G-UK-1629 Frames 3137-3138

Mm Record Form Thomas, R 1994 Disused Military Buildings Study Site No. ^049-000, DRF

Pm Desc Text Thomas, R 1994 Survey of 19th and 20th Century Military Buildings of Pembrokeshire

OTHER SOURCES

PRN 26241 NAME MAYPOLE CORNER

TYPE Signpost PERIOD Modern

NGR SM96310344 COMMUNITY Pembroke Dock

CONDITION Near Intact **STATUS** *None recorded* **FORM** Other Structure

SUMMARY

1940-45, Civil Defence, Shelter Sign. White 'S'->' on a black background pointing eastwards towards Albion Square. the sign is nailed to a tree, which is now growing around and destroying the sign. RJC.Thomas, 23.01.93.

DESCRIPTION

SOURCES Mm GP Thomas, R 1993

Mm Record Form Thomas, R 1994 Disused Military Buildings Study Site No. ^050-000, DRF

Pm Desc Text Thomas, R 1994 Survey of 19th and 20th Century Military Buildings of Pembrokeshire

OTHER SOURCES

PRN 26248 NAME RAF PEMBROKE DOCK SITE NO 2

TYPE Radio station **PERIOD** Modern

NGR SM97060280 COMMUNITY Pembroke Dock

CONDITION Damaged, various **STATUS** *None recorded* **FORM** Other Structure

SUMMARY

Site No 2 is the Women's Auxiliary Air Force (WAAF) site identified on the 1944 Air Ministry Plan for Pembroke Dock (2710.44). It lists a Nissen guard hut, 4 air raid shelters, 1 static water tank, 2 trench blast shelters, 1 wireless transmission block, 8 wireless masts, timber cycle shed, laundry, WAAF ablutions and latrines, reception hut, WAAF latrine and drying hut (temporary brick construction), 10'x10' timber fuel store, 6 WAAF quarters, all timber hutting. When visited in 2013 the site is now a cricket ground and the only extant building is the Telegraphy Block. A Pyper 2013.

DESCRIPTION

1934-57, Communications/Wireless Transmission Station, now cricket ground and clubhouse. Nissen guard hut, 4 air raid shelters, 1 static water tank, 2 trench blast shelters, 1 wireless transmission block, 8 wireless masts, timber cycle shed, laundry, WAAF ablutions and latrines, reception hut, WAAF latrine and drying hut (temporary brick construction), 10'x10' timber fuel store, 6 WAAF quarters, all timber hutting. RJC.Thomas, 23.01.93.

SOURCES Mm Desc Text PCC-AR-3-393 Air Min Or 6958-36 Mm AP Vertical Meridian Airmaps 1955 25430, 25431 Mm AP Vertical RAF 07.07.46. Sortie No.106G-UK-1625 Frames 4356-4357

Mm GP Thomas, R 1993

Mm Record Form Thomas, R 1994 Disused Military Buildings Study Site No. 059-000, DRF

Pm Desc Text Thomas, R 1994 Survey of 19th and 20th Century Military Buildings of Pembrokeshire

OTHER SOURCES

Plan Air Ministry 1944 Pembroke Dock Record Site Plan DWG No 2710.44

PRN 26249 NAME RAF PEMBROKE DOCK

TYPE Radio station PERIOD Modern

NGR SM97060280 COMMUNITY Pembroke Dock

CONDITION Intact, Near Intact **STATUS** *None*

recorded FORM Building

SUMMARY

A brick built Wireless Telegraphy Transmitting Block, located in RAF Pembroke Dock Site No 2. A single storey permanent brick building with slate roof. See RJC Thomas description. When visited in 2013 the building is in use as a cricket club house. A Pyper 2013

DESCRIPTION

1934-57, Communications/Wireless Transmission Station, now cricket clubhouse. Single storey, brick built, cruciform plan, slate gables roofs. The west range formerly functions as the accommodation area, north range, offices, fuel store, boiler room, store and workshop, east range W/T and R/T transmission room, and the south range as the engine room, transformer room and switch gear. RJC, Thomas, 23.01.93.

SOURCES Mm Desc Text PCC-AR-3-393 Air Min Or 6958-36 Mm AP Vertical RAF 07.07.46. Sortie No.106G-UK-1625 Frames 4356-4357

Mm GP Thomas, R 1993

Mm Record Form Thomas, R 1994 Disused Military Buildings Study Site No. 059-001, DRF

Pm Desc Text Thomas, R 1994 Survey of 19th and 20th Century Military Buildings of Pembrokeshire

OTHER SOURCES

Plan Air Ministry 1944 Pembroke Dock Record Site Plan DWG No 2710.44

PRN 26250 NAME RAF PEMBROKE DOCK

TYPE Air raid shelter PERIOD Modern

NGR SM97060274 COMMUNITY Pembroke Dock

CONDITION Near Intact, Not known **STATUS** *None*

recorded FORM Other Structure

SUMMARY

Stanton Air Raid Shelter, part of the complex of RAF Pembroke Dock Site No 2. Not seen when visited in 2013 and maybe demolished. A Pyper2013.

DESCRIPTION

1940-45, Communications Air Raid Shelter, now uses as a store. Semisunken parabolic bolted pre-cast concrete panels. Entrance in west wall protected by a brick blast wall. Rectangular concrete escape hatch in roof at eastern end. RJC.Thomas, 23.01.93.

SOURCES Mm Desc Text PCC-AR-3-393 Air Min Or 6958-36 Mm AP Vertical RAF 07.07.46. Sortie No.106G-UK-1625 Frames 4356-4357

Mm GP Thomas, R 1993

Mm Record Form Thomas, R 1994 Disused Military Buildings Study Site No. 059-002, DRF

Pm Desc Text Thomas, R 1994 Survey of 19th and 20th Century Military Buildings of Pembrokeshire

OTHER SOURCES

Plan Air Ministry 1944 Pembroke Dock Record Site Plan DWG No 2710.44

PRN 26251 NAME RAF PEMBROKE DOCK SITE NO 3

TYPE Military camp PERIOD Modern

NGR SM96800255 COMMUNITY Pembroke Dock

CONDITION Destroyed, Near Destroyed **STATUS** *None*

recorded FORM Other Structure

SUMMARY

Site No 3 was a barrack hutted camp for RAF Pembroke Dock. See R JC Thomas's description. Concrete access road survives, otherwise no

structures survive on what is a mobile home park when visited in 2013. A Pyper 2013

DESCRIPTION

1940-45, Camp, now a caravan site. Consisting of Nissen guard hut 36' X 16' (10.9m X 4.88m), timber cycle shed, temporary brick, showers and ablutions, latrines, and thirteen Nissen barrack huts 36' X 16' (10.98m X 4.88m) and three parabolic concrete air raid shelters. All demolished, floors used as hardstandings for caravans. RJC.Thomas, 24.01.93.

SOURCES Mm AP Vertical Meridian Airmaps 1955 25430, 25431 Mm AP Vertical RAF 07.07.46. Sortie No.106G-UK-1625 Frames 4357-4359

Mm Record Form Thomas, R 1994 Disused Military Buildings Study Site No. 060-000

Pm Desc Text Thomas, R 1994 Survey of 19th and 20th Century Military Buildings of Pembrokeshire

OTHER SOURCES

Plan Air Ministry 1944 Pembroke Dock Record Site Plan DWG No 2710.44

PRN 26282 NAME LLANION BARRACKS

TYPE Officers mess PERIOD Modern

NGR SM97140412 COMMUNITY Pembroke Dock

CONDITION Intact **STATUS** *None recorded* **FORM** Building

SUMMARY

Council offices, formerly Headquarters and Officer's Mess of Llanion Barracks. During Pembroke Docks RAF days (c1930-59) the buildings were designated as Administrative Offices. Red brick pedimented building dated 1904. A Pyper based on RJC Thomas description March 2013

DESCRIPTION

1903-72, Headquarters Building/Officers Mess, now council offices. A large, two storey, brick built, 'L' plan, hipped slate roof, with brick pedimonted projections. 7 bay main elevations, 1st floor windows arranged 1-2-2-2-2-1. Ground floor brick porch with stone balustrade, two brick canted bay windows. Return range fenestration arranged 1-2-2-2-1. Central pediment dated 1904, Mosaic in hall dated 1905. RJC.Thomas, 12.03.93.

SOURCES Mm Plan 20.12.1877. Plan 429-1-0105 RE Institute,

Brompton Barracks, Chatham Kent

Pm Desc Text Carradice, P 1991 The Book of Pembroke Dock Barracuda Books, ISBN 0-86023-484-3

Mm AP Vertical RAF 08.07.46. Sortie No.106G-UK-1629 Frames 3138-3139

Mm GP Thomas, R 1993

Mm Record Form Thomas, R 1994 Disused Military Buildings Study Site No. 063-001, DRF

Pm Desc Text Thomas, R 1994 Survey of 19th and 20th Century Military Buildings of Pembrokeshire

OTHER SOURCES

Plan Air Ministry 1944 Pembroke Dock Record Site Plan DWG No 2710.44

PRN 26283 NAME LLANION BARRACKS

TYPE Quarters PERIOD Modern

NGR SM97140416 COMMUNITY Pembroke Dock

CONDITION Intact STATUS None recorded FORM Building

SUMMARY

Red brick building formerly Officers Quarters for Llanion Barracks, in use by the RAF c1930-1959, though difficult to establish description from Air Ministry plan. In use as government offices. A Pyper March 2013.

DESCRIPTION

1903-72, Barrack, Officers Quarters, now council offices. Two storey, six bay main elevation, brick built, slate gabled roof. RJC.Thomas, 12.03.93.

SOURCES Mm Plan 20.12.1877. Plan 429-1-0105 RE Institute,

Brompton Barracks, Chatham Kent

Pm Desc Text Carradice, P 1991 The Book of Pembroke Dock Barracuda Books, ISBN 0-86023-484-3

Mm AP Vertical RAF 08.07.46. Sortie No.106G-UK-1629 Frames 3138-3139

Mm GP Thomas, R 1993

Mm Record Form Thomas, R 1994 Disused Military Buildings Study Site No. 063-002, DRF

Pm Desc Text Thomas, R 1994 Survey of 19th and 20th Century Military Buildings of Pembrokeshire

OTHER SOURCES

Plan Air Ministry 1944 Pembroke Dock Record Site Plan DWG No 2710.44

PRN 26284 NAME LLANION BARRACKS

TYPE Storehouse PERIOD Modern

NGR SM97130402 COMMUNITY Pembroke Dock

CONDITION Intact **STATUS** *None recorded* **FORM** Building

SUMMARY

Former barrack store, single storey brick building. In use by the RAF c1930-1959, and shown on Air Ministry plan. When visited in 2013 windows have been shuttered up and it appears disused though in fair condition. A Pyper March 2013.

DESCRIPTION

1903-72, Barrack, Store. Single storey, brick built, four bay, gabled slate roof with domed ventilator set centrally in roof. Brick porches with gabled slate roofs provides entrances in south east and north west walls. Twelve light, sliding sash windows provide lighting in south west and north east walls (four in each wall). RJC.Thomas, 12.03.93.

SOURCES Mm Plan 20.12.1877. Plan 429-1-0105 RE Institute,

Brompton Barracks, Chatham Kent

Pm Desc Text Carradice, P 1991 The Book of Pembroke Dock Barracuda Books, ISBN 0-86023-484-3

Mm AP Vertical RAF 08.07.46. Sortie No.106G-UK-1629 Frames 3138-3139

Mm GP Thomas, R 1993

Mm Record Form Thomas, R 1994 Disused Military Buildings Study Site No. 063-003, DRF

Pm Desc Text Thomas, R 1994 Survey of 19th and 20th Century Military Buildings of Pembrokeshire

OTHER SOURCES

Plan Air Ministry 1944 Pembroke Dock Record Site Plan DWG No 2710.44

PRN 26285 NAME LLANION BARRACKS

TYPE Magazine PERIOD Post-medieval

NGR SM97150425 COMMUNITY Pembroke Dock

CONDITION Near Intact **STATUS** *None recorded* **FORM** Other Structure

SUMMARY

1875-76, Magazine/Cartridge, now derelict. One and a half storey, rendered concrete construction, rectangular plan, low pitch gable slots and level roof stripped. four buttresses support SW and NE walls pierced by round heaed arches. Porched entrance to NW gable. Whole structure enclosed by 14'.6" (4.42m) walls and earth traverses. Internal barrel vault construction, solid roof.

DESCRIPTION

SOURCES Mm Plan 20.12.1877. Plan 429-1-0105 RE Institute,

Brompton Barracks, Chatham Kent

Pm Desc Text Carradice, P 1991 The Book of Pembroke Dock Barracuda Books, ISBN 0-86023-484-3

Mm AP Vertical RAF 08.07.46. Sortie No.106G-UK-1629 Frames 3138-3139

Mm GP Thomas, R 1993

Mm Record Form Thomas, R 1994 Disused Military Buildings Study Site No. 063-004, DRF

Pm Desc Text Thomas, R 1994 Survey of 19th and 20th Century Military Buildings of Pembrokeshire

OTHER SOURCES

PRN 26286 NAME LLANION BARRACKS

TYPE Magazine **PERIOD** Post-medieval

NGR SM97180426 COMMUNITY Pembroke Dock

CONDITION Damaged **STATUS** *None recorded* **FORM** Other Structure

SUMMARY

1860, Powder/Magazine, now derelict. One and a half storey, double pile, cement rendered brick built magazine. Slate gabled roof over each pile.

Porched entrance to each pile in NW walls. Whole enclosed by 15'0" (4.58m) limestone walls with laboratory rooms at the NW and NE corners. Datestone over gateway in enclosing wall inscribed 'VR 1860'. RJC.Thomas, 12.03.93.

DESCRIPTION

SOURCES Mm Plan 20.12.1877. Plan 429-1-0105 RE Institute, Brompton Barracks, Chatham Kent

Pm Desc Text Carradice, P 1991 The Book of Pembroke Dock Barracuda Books, ISBN 0-86023-484-3

Mm AP Vertical RAF 08.07.46. Sortie No.106G-UK-1629 Frames 3138-3139

Mm GP Thomas, R 1993

Mm Record Form Thomas, R 1994 Disused Military Buildings Study Site No. 063-005, DRF

Pm Desc Text Thomas, R 1994 Survey of 19th and 20th Century Military Buildings of Pembrokeshire

OTHER SOURCES

PRN 26287 NAME I LANION BARRACKS

TYPE Garage PERIOD Modern

NGR SM97030404 COMMUNITY Pembroke Dock

CONDITION Intact **STATUS** *None recorded* **FORM** Building

SUMMARY

1939-45, Motor Transport Shed. A single storey, square plan (23.5 X 23.5m), brick built, steel framed. Heavy steel truss, corrugated asbestos clad, three ridge, hipped roof. Large doorway running full width of North wall. Standard steel windows in SW wall. RJC.Thomas, 12.03.93.

DESCRIPTION

SOURCES Mm Plan 20.12.1877. Plan 429-1-0105 RE Institute, Brompton Barracks, Chatham Kent Pm Desc Text Carradice,P 1991 The Book of Pembroke Dock Barracuda Books, ISBN 0-86023-484-3

Mm AP Vertical RAF 08.07.46. Sortie No.106G-UK-1629 Frames 3138-3139

Mm GP Thomas, R 1993

Mm Record Form Thomas, R 1994 Disused Military Buildings Study Site No. 063-006, DRF

Pm Desc Text Thomas, R 1994 Survey of 19th and 20th Century Military Buildings of Pembrokeshire

OTHER SOURCES

PRN 26288 NAME LLANION BARRACKS

TYPE Quarters PERIOD Modern

NGR SM97180400 COMMUNITY Pembroke Dock

CONDITION Intact **STATUS** *None recorded* **FORM** Building

SUMMARY

1903-72, NCO'S Quarter/Sergeants, now a private residence. Two storey, brick built, 'L' plan, slate gable roof. RJC.Thomas, 12.03.93.

DESCRIPTION

SOURCES Mm Plan 20.12.1877. Plan 429-1-0105 RE Institute,

Brompton Barracks, Chatham Kent

Pm Desc Text Carradice, P 1991 The Book of Pembroke Dock Barracuda Books, ISBN 0-86023-484-3

Mm AP Vertical RAF 08.07.46. Sortie No.106G-UK-1629 Frames 3138-3139

Mm GP Thomas, R 1993

Mm Record Form Thomas, R 1994 Disused Military Buildings Study Site No. 063-007, DRF

Pm Desc Text Thomas, R 1994 Survey of 19th and 20th Century Military Buildings of Pembrokeshire

OTHER SOURCES

PRN 26289 NAME LLANION BARRACKS

TYPE Magazine PERIOD Modern

NGR SM97220405 COMMUNITY Pembroke Dock

CONDITION Intact **STATUS** *None recorded* **FORM** Building

SUMMARY

1903-72, Small Arms Ammunition Store, now derelict. Single storey, brick built, three bay (8 X 5m), hipped slate roof. Window either side of doorway. RJC.Thomas, 12.03.93.

DESCRIPTION

SOURCES Mm Plan 20.12.1877. Plan 429-1-0105 RE Institute, Brompton Barracks, Chatham Kent

Pm Desc Text Carradice, P 1991 The Book of Pembroke Dock Barracuda Books, ISBN 0-86023-484-3

Mm AP Vertical RAF 08.07.46. Sortie No.106G-UK-1629 Frames 3138-3139

Mm GP Thomas, R 1993

Mm Record Form Thomas, R 1994 Disused Military Buildings Study Site No. 063-008, DRF

Pm Desc Text Thomas, R 1994 Survey of 19th and 20th Century Military Buildings of Pembrokeshire

OTHER SOURCES

PRN 26290 NAME LLANION BARRACKS

TYPE Guardhouse PERIOD Modern

NGR SM97220407 COMMUNITY Pembroke Dock

CONDITION Intact **STATUS** *None recorded* **FORM** Building

SUMMARY

Former recreation rooms, former Guardhouse at Llanion, now residential. See RJC Thomas description. In use by the RAF c1930-1959, and shown on Air Ministry plan. A Pyper March 2013.

DESCRIPTION

1903-72, Guardhouse/Guardroom, now a restaurant. RJC.Thomas, 12.03.93.

SOURCES Mm Plan 20.12.1877. Plan 429-1-0105 RE Institute, Brompton Barracks, Chatham Kent

Pm Desc Text Carradice, P 1991 The Book of Pembroke Dock Barracuda Books, ISBN 0-86023-484-3

Mm AP Vertical RAF 08.07.46 Sortie No.106G-UK-1629 Frames 3138-3139

Mm GP Thomas, R 1993

Mm Record Form Thomas, R 1994 Disused Military Buildings Study Site No. 063-009, DRF

Pm Desc Text Thomas, R 1994 Survey of 19th and 20th Century Military Buildings of Pembrokeshire

OTHER SOURCES

Plan Air Ministry 1944 Pembroke Dock Record Site Plan DWG No 2710.44

PRN 26291 NAME LLANION BARRACKS

TYPE Storehouse PERIOD Modern

NGR SM97280405 COMMUNITY Pembroke Dock

CONDITION Intact **STATUS** *None recorded* **FORM** Building

SUMMARY

1903-72, Barrack Store/Grocery, now domestic residence. Single storey, brick built, 'L' plan, hipped slate roof. RJC.Thomas, 12.03.93.

DESCRIPTION

SOURCES Mm Plan 20.12.1877. Plan 429-1-0105 RE Institute,

Brompton Barracks, Chatham, Kent

Pm Desc Text Carradice, P 1991 The Book of Pembroke Dock Barracuda Books, ISBN 0-86023-484-3

Mm AP Vertical RAF 08.07.1946 Sortie No.106G-UK-1629 Frames 3138-3139

Mm GP Thomas R 1993

Mm Record Form Thomas, R 1994 Disused Military Buildings Study Site No. ^063-010, DRF

Pm Desc Text Thomas, R 1994 Survey of 19th and 20th Century Military Buildings of Pembrokeshire

OTHER SOURCES

PRN 26292 NAME LLANION BARRACKS

TYPE Recreation building PERIOD Modern

NGR SM97280409 COMMUNITY Pembroke Dock

CONDITION Intact **STATUS** *None recorded* **FORM** Building

SUMMARY

Former recreation rooms, now Kingdom Hall. See RJC Thomas description. In use by the RAF c1930-1959, and shown on Air Ministry plan. A Pyper March 2013.

DESCRIPTION

1903-72, Barrack Recreation Rooms, now occupied by the Jehovahs Witnesses Church. RJC.Thomas, 12.03.94.

SOURCES Mm Plan 20.12.1877. Plan 429-1-0105 RE Institute,

Brompton Barracks, Chatham, Kent

Pm Desc Text Carradice, P 1991 The Book of Pembroke Dock Barracuda Books, ISBN 0-86023-484-3

Mm AP Vertical RAF 08.07.1946 Sortie No.106G-UK-1629 Frames 3138-3139

Mm GP Thomas, R 1993

Mm Record Form Thomas, R 1994 Disused Military Buildings Study Site No. ^063-011, DRF

Pm Desc Text Thomas, R 1994 Survey of 19th and 20th Century Military Buildings of Pembrokeshire

OTHER SOURCES

Plan Air Ministry 1944 Pembroke Dock Record Site Plan DWG No 2710.44

PRN 26293 NAME LLANION BARRACKS

TYPE Institute PERIOD Modern

NGR SM97240411 COMMUNITY Pembroke Dock

CONDITION Intact **STATUS** *None recorded* **FORM** Building

SUMMARY

1903-72, NAAFI Institute, now used by the Department of Social Security. Single storey, brick built, 'U' plan, hipped slate roofs. Substantially altered from original appearance by the addition of extensions and refenestration. RJC.Thomas, 12.03.93.

DESCRIPTION

SOURCES Mm Plan 20.12.1877. Plan 429-1-0105 RE Institute,

Brompton Barracks, Chatham, Kent

Pm Desc Text Carradice, P 1991 The Book of Pembroke Dock Barracuda Books, ISBN 0-86023-484-3

Mm AP Vertical RAF 08.07.1946 Sortie No.106G-UK-1629 Frames 3138-3139

Mm GP Thomas, R 1993

Mm Record Form Thomas, R 1994 Disused Military Buildings Study Site No. ^063-012, DRF

Pm Desc Text Thomas, R 1994 Survey of 19th and 20th Century Military Buildings of Pembrokeshire

OTHER SOURCES

PRN 26294 NAME LLANION BARRACKS

TYPE Barracks PERIOD Modern

NGR SM97260415 COMMUNITY Pembroke Dock

CONDITION Intact **STATUS** *None recorded* **FORM** Building

SUMMARY

Sussex Row, former soldiers barracks at Llanion, now flats. See RJC Thomas description. In use by the RAF c1930-1959, and shown on Air Ministry plan. A Pyper March 2013.

DESCRIPTION

1903-72, Soldiers Barracks, now flats. Two storey, brick built, 28 bay, arranged in four groups of seven, doorway to ground floor set centrally in each seven bay range. Gabled slate roof. Substantially altered from original appearance, large single window occupying position of three combined sash and casement windows. Verandah formerly on east wall. RJC.Thomas, 12.03.93.

SOURCES Mm Plan 20.12.1877 Plan 429-1-0105 RE Institute, Brompton Barracks, Chatham, Kent

Pm Desc Text Carradice, P 1991 The Book of Pembroke Dock Barracuda Books, ISBN 0-86023-484-3

Mm AP Vertical RAF 08.07.1946 Sortie No.106G-UK-1629 Frames 3138-

3139

Mm GP Thomas, R 1993

Mm Record Form Thomas, R 1994 Disused Military Buildings Study Site No. ^063-013, DRF

Pm Desc Text Thomas, R 1994 Survey of 19th and 20th Century Military Buildings of Pembrokeshire

OTHER SOURCES

Plan Air Ministry 1944 Pembroke Dock Record Site Plan DWG No 2710.44

PRN 26295 NAME LLANION BARRACKS

TYPE Barracks PERIOD Modern

NGR SM97320417 COMMUNITY Pembroke Dock

CONDITION Intact **STATUS** *None recorded* **FORM** Building

SUMMARY

Dorset Row, former soldiers barracks at Llanion, now flats. See RJC Thomas description. In use by the RAF c1930-1959, and shown on Air Ministry plan. A Pyper March 2013.

DESCRIPTION

1903-72, Soldiers Barracks, present use flats. Two storey, brick built, 28 bay, arranged in four groups of seven, doorway to ground floor set centrally in each seven bay range, front and back. Gabled slate roof. Substantially altered in appearance from original. Two storey verandah set against west wall. RJC.Thomas, 12.03.93.

SOURCES Mm Plan 20.12.1877 Plan 429-1-0105 RE Institute, Brompton Barracks, Chatham, Kent

Pm Desc Text Carradice, P 1991 The Book of Pembroke Dock Barracuda Books, ISBN 0-86023-484-3

Mm AP Vertical RAF 08.07.1946 Sortie No.106G-UK-1629 Frames 3138-3139

Mm GP Thomas, R 1993

Mm Record Form Thomas, R 1994 Disused Military Buildings Study Site No. $^{\circ}$ 063-014, DRF

Pm Desc Text Thomas, R 1994 Survey of 19th and 20th Century Military Buildings of Pembrokeshire

OTHER SOURCES

Plan Air Ministry 1944 Pembroke Dock Record Site Plan DWG No 2710.44

PRN 26296 NAME LLANION BARRACKS

TYPE Barracks PERIOD Modern

NGR SM97340418 COMMUNITY Pembroke Dock

CONDITION Intact, Near Intact **STATUS** *None*

recorded FORM Building

SUMMARY

Kent Row, former soldiers barracks at Llanion, now flats. See RJC Thomas description. In use by the RAF c1930-1959, and shown on Air Ministry plan. A Pyper March 2013.

DESCRIPTION

1903-72, Soldiers Barracks, present use flats. Two storey, brick built, 28 bay, arranged in four groups of seven, doorway to ground floor set centrally in each seven bay range, front and back. Gabled slate roof. Substantially altered in appearance from original. Two storey verandah set against east wall. RJC.Thomas, 12.03.93.

SOURCES Mm Plan 20.12.1877 Plan 429-1-0105 RE Institute, Brompton Barracks, Chatham, Kent

Pm Desc Text Carradice, P 1991 The Book of Pembroke Dock Barracuda Books, ISBN 0-86023-484-3

Mm AP Vertical RAF 08.07.1946 Sortie No.106G-UK-1629 Frames 3138-3139

Mm GP Thomas, R 1993

Mm Record Form Thomas, R 1994 Disused Military Buildings Study Site No. ^063-015. DRF

Pm Desc Text Thomas, R 1994 Survey of 19th and 20th Century Military Buildings of Pembrokeshire

OTHER SOURCES

Plan Air Ministry 1944 Pembroke Dock Record Site Plan DWG No 2710.44

PRN 26297 NAME LLANION BARRACKS

TYPE Parade ground PERIOD Modern

NGR SM97350410 COMMUNITY Pembroke Dock

CONDITION Intact **STATUS** *None recorded* **FORM** Other Structure

SUMMARY

1903-72, Barrack, Parade Ground/Square, now used as car park. Trapezoid earthen/ash parade ground, raised up on embankment to south due to falling ground. RJC.Thomas, 12.03.93.

DESCRIPTION

SOURCES Mm Plan 20.12.1877 Plan 429-1-0105 RE Institute, Brompton Barracks, Chatham, Kent

Pm Desc Text Carradice, P 1991 The Book of Pembroke Dock Barracuda Books, ISBN 0-86023-484-3

Mm AP Vertical RAF 08.07.1946 Sortie No. 106G-UK-1629 Frames 3138-3139

Mm Record Form Thomas, R 1994 Disused Military Buildings Study Site No. ^063-016, DRF

Pm Desc Text Thomas, R 1994 Survey of 19th and 20th Century Military Buildings of Pembrokeshire

OTHER SOURCES

PRN 26298 NAME LLANION BARRACKS

TYPE Hockey pitch **PERIOD** Modern

NGR SM96970405 COMMUNITY Pembroke Dock

CONDITION Damaged **STATUS** *None recorded* **FORM** Other Structure

SUMMARY

1903-72, Barrack, Hockey Pitch, present use Council Depot. Cinder hockey pitch, embanked to south west due to fall of ground. Largely built over by Council Technical Services Depot. RJC. Thomas, 12.03.93.

DESCRIPTION

SOURCES Mm Plan 20.12.1877 Plan 429-1-0105 RE Institute, Brompton Barracks, Chatham, Kent

Pm Desc Text Carradice, P 1991 The Book of Pembroke Dock Barracuda

Books, ISBN 0-86023-484-3

Mm AP Vertical RAF 08.07.1946 Sortie No. 106G-UK-1629 Frames 3138-3139

Mm Record Form Thomas, R 1994 Disused Military Buildings Study Site No. ^063-017, DRF

Pm Desc Text Thomas, R 1994 Survey of 19th and 20th Century Military Buildings of Pembrokeshire

OTHER SOURCES

PRN 26299 NAME LLANION BARRACKS

TYPE Barracks PERIOD Modern

NGR SM97200416 COMMUNITY Pembroke Dock

CONDITION Destroyed STATUS None recorded FORM Building

SUMMARY

1903-72, Barrack, Squash Racquet Court, now demolished. A one and a half storey, brick built, blind, rectangular plan, gabled slate roof with glazed panels and ventilator. RJC.Thomas, 12.03.93.

DESCRIPTION

SOURCES Mm Plan 20.12.1877 Plan 429-1-0105 RE Institute, Brompton Barracks, Chatham, Kent

Pm Desc Text Carradice, P 1991 The Book of Pembroke Dock Barracuda Books, ISBN 0-86023-484-3

Mm AP Vertical RAF 08.07.1946 Sortie No. 106G-UK-1629 Frames 3138-3139

Mm Record Form Thomas, R 1994 Disused Military Buildings Study Site No. ^063-018, DRF

Pm Desc Text Thomas, R 1994 Survey of 19th and 20th Century Military Buildings of Pembrokeshire

OTHER SOURCES

PRN 26720 NAME LLANION BARRACKS 5 SHROPSHIRE ROAD.

TYPE Quarters PERIOD Modern

NGR SM97520411 COMMUNITY Pembroke Dock

CONDITION Intact **STATUS** *None recorded* **FORM** Building

SUMMARY

Officers Married Quarters part of RAF Pembroke Dock, c1930. Two storey, brick built, semi detached houses with service range at the rear. Hipped tiled roof with two storey canted bay under deep eaves. A Pyper based on RJC Thomas description, 2013.

DESCRIPTION

c1930, Officers Married Quarters, now private residence. Two storey, brick built, semi-detached, 'L' plan with rear service range. Hipped tile roof, two storey canted bay under deep eaves. Second floor frontage of canted bay tile clad. RJC.Thomas, 26.11.93.

SOURCES Mm Plan 20.12.1877 Plan 429-1-0105 RE Institute, Brompton Barracks, Chatham, Kent

Pm Desc Text Carradice, P 1991 The Book of Pembroke Dock Barracuda Books, ISBN 0-86023-484-3

Mm AP Vertical RAF 08.07.1946 Sortie No.106G-UK-1629 Frames 3138-3139

Mm GP Thomas, R 1993

Pm Desc Text Thomas, R 1994 Survey of 19th and 20th Century Military Buildings of Pembrokeshire

Mm Record Form Thomas, R 1994 Disused Military Buildings Study Site No. ^063-016, DRF

OTHER SOURCES

PRN 26721 NAME LLANION BARRACKS 4 SHROPSHIRE ROAD.

TYPE Ouarters PERIOD Modern

NGR SM97530411 COMMUNITY Pembroke Dock

CONDITION Intact **STATUS** *None recorded* **FORM** Building

SUMMARY

Officers Married Quarters part of RAF Pembroke Dock, c1930. Two storey, brick built, semi detached houses with service range at the rear. Hipped tiled roof with two storey canted bay under deep eaves. A Pyper based on RJC Thomas description, 2013.

DESCRIPTION

c1930, Officers Married Quarters, now private residence. Two storey, brick built, semi-detached, 'L' plan with rear service range. Hipped tile roof, two storey canted bay under deep eaves. Second floor frontage of canted bay tile clad. RJC.Thomas, 26.11.93.

SOURCES Mm Plan 20.12.1877 Plan 429-1-0105 RE Institute, Brompton Barracks, Chatham, Kent

Pm Desc Text Carradice, P 1991 The Book of Pembroke Dock Barracuda Books, ISBN 0-86023-484-3

Mm AP Vertical RAF 08.07.1946 Sortie No.106G-UK-1629 Frames 3138-3139

Mm GP Thomas, R 1993

Pm Desc Text Thomas, R 1994 Survey of 19th and 20th Century Military Buildings of Pembrokeshire

Mm Record Form Thomas, R 1994 Disused Military Buildings Study Site No. ^063-017, DRF

OTHER SOURCES

Plan Air Ministry 1944 Pembroke Dock Record Site Plan DWG No 2710.44

PRN 26722 NAME LLANION BARRACKS 3 SHROPSHIRE ROAD.

TYPE Quarters, Married quarters **PERIOD** Modern

NGR SM97550412 COMMUNITY Pembroke Dock

CONDITION Intact **STATUS** *None recorded* **FORM** Building

SUMMARY

Officers Married Quarters part of RAF Pembroke Dock, c1930. Two storey, brick built, semi detached houses with service range at the rear. Hipped tiled roof with two storey canted bay under deep eaves. A Pyper based on RJC Thomas description, 2013.

DESCRIPTION

c1930, Officers Married Quarters, now private residence. Two storey, brick built, semi-detached, 'L' plan with rear service range. Hipped tile roof, two storey canted bay under deep eaves. Second floor frontage of canted bay tile clad. RJC.Thomas, 26.11.93.

SOURCES Mm Plan 20.12.1877 Plan 429-1-0105 RE Institute, Brompton Barracks, Chatham, Kent

Pm Desc Text Carradice, P 1991 The Book of Pembroke Dock Barracuda

Books, ISBN 0-86023-484-3

Mm AP Vertical RAF 08.07.1946 Sortie No.106G-UK-1629 Frames 3138-3139

Mm GP Thomas, R 1993

Pm Desc Text Thomas, R 1994 Survey of 19th and 20th Century Military Buildings of Pembrokeshire

Mm Record Form Thomas, R 1994 Disused Military Buildings Study Site No. ^063-018, DRF

OTHER SOURCES

Plan Air Ministry 1944 Pembroke Dock Record Site Plan DWG No 2710.44

PRN 26723 NAME LLANION BARRACKS 2 SHROPSHIRE ROAD.

TYPE Quarters, Married quarters **PERIOD** Modern

NGR SM97570413 COMMUNITY Pembroke Dock

CONDITION Intact **STATUS** *None recorded* **FORM** Building

SUMMARY

Officers Married Quarters part of RAF Pembroke Dock, c1930. Two storey, brick built, semi detached houses with service range at the rear. Hipped tiled roof with two storey canted bay under deep eaves. A Pyper based on RJC Thomas description, 2013.

DESCRIPTION

c1930, Officers Married Quarters, now private residence. Two storey, brick built, semi-detached, 'L' plan with rear service range. Hipped tile roof, two storey canted bay under deep eaves. Second floor frontage of canted bay tile clad. RJC.Thomas, 26.11.93.

SOURCES Mm Plan 20.12.1877 Plan 429-1-0105 RE Institute, Brompton Barracks, Chatham, Kent

Pm Desc Text Carradice, P 1991 The Book of Pembroke Dock Barracuda Books, ISBN 0-86023-484-3

Mm AP Vertical RAF 08.07.1946 Sortie No.106G-UK-1629 Frames 3138-3139

Mm GP Thomas, R 1993

Pm Desc Text Thomas, R 1994 Survey of 19th and 20th Century Military Buildings of Pembrokeshire

Mm Record Form Thomas, R 1994 Disused Military Buildings Study Site No. ^063-019, DRF

OTHER SOURCES

Plan Air Ministry 1944 Pembroke Dock Record Site Plan DWG No 2710.44

PRN 26724 NAME LLANION BARRACKS 1 SHROPSHIRE ROAD.

TYPE Quarters, Married quarters PERIOD Modern

NGR SM97580414 COMMUNITY Pembroke Dock

CONDITION Intact **STATUS** *None recorded* **FORM** Building

SUMMARY

Officers Married Quarters part of RAF Pembroke Dock, c1930. Two storey, brick built, semi detached houses with service range at the rear. Hipped tiled roof with two storey canted bay under deep eaves. A Pyper based on RJC Thomas description, 2013.

DESCRIPTION

c1930, Officers Married Quarters, now private residence. Two storey, brick built, semi-detached, 'L' plan with rear service range. Hipped tile roof, two storey canted bay under deep eaves. Second floor frontage of canted bay tile clad. RJC.Thomas, 26.11.93.

SOURCES Mm Plan 20.12.1877 Plan 429-1-0105 RE Institute, Brompton Barracks, Chatham, Kent

Pm Desc Text Carradice, P 1991 The Book of Pembroke Dock Barracuda Books, ISBN 0-86023-484-3

Mm AP Vertical RAF 08.07.1946 Sortie No.106G-UK-1629 Frames 3138-3139

Mm GP Thomas, R 1993

Pm Desc Text Thomas, R 1994 Survey of 19th and 20th Century Military Buildings of Pembrokeshire

Mm Record Form Thomas, R 1994 Disused Military Buildings Study Site No. ^063-020, DRF

OTHER SOURCES

Plan Air Ministry 1944 Pembroke Dock Record Site Plan DWG No 2710.44

PRN 26725 NAME LLANION BARRACKS

TYPE Workshop PERIOD Modern

NGR SM96990409 COMMUNITY Pembroke Dock

CONDITION Intact **STATUS** *None recorded* **FORM** Building

SUMMARY

Painted brick building formerly Motor Transport Workshop. In use by the RAF c1930-1959, though difficult to establish description from Air Ministry plan. A Pyper March 2013.

DESCRIPTION

1939-45, Motor Transport Workshop. RJC. Thomas, 26.11.93.

SOURCES Mm Plan 20.12.1877 Plan 429-1-0105 RE Institute, Brompton Barracks, Chatham, Kent

Pm Desc Text Carradice, P 1991 The Book of Pembroke Dock Barracuda Books, ISBN 0-86023-484-3

Mm AP Vertical RAF 08.07.1946 Sortie No.106G-UK-1629 Frames 3138-3139

Mm GP Thomas, R 1993

Pm Desc Text Thomas, R 1994 Survey of 19th and 20th Century Military Buildings of Pembrokeshire

Mm Record Form Thomas, R 1994 Disused Military Buildings Study Site No. ^063-021, DRF

OTHER SOURCES

Plan Air Ministry 1944 Pembroke Dock Record Site Plan DWG No 2710.44

PRN 26726 NAME LLANION BARRACKS

TYPE Workshop PERIOD Modern

NGR SM96900408 COMMUNITY Pembroke Dock

CONDITION Intact **STATUS** *None recorded* **FORM** Building

SUMMARY

1903, Workshop, single storey, brick built, rectangular plan, gabled slate roof, 5 bays. RJC.Thomas, 26.11.93.

DESCRIPTION

SOURCES Mm Plan 20.12.1877 Plan 429-1-0105 RE Institute, Brompton Barracks, Chatham, Kent

Pm Desc Text Carradice, P 1991 The Book of Pembroke Dock Barracuda

Books, ISBN 0-86023-484-3

Mm AP Vertical RAF 08.07.1946 Sortie No.106G-UK-1629 Frames 3138-3139

Mm GP Thomas, R 1993

Pm Desc Text Thomas, R 1994 Survey of 19th and 20th Century Military Buildings of Pembrokeshire

Mm Record Form Thomas, R 1994 Disused Military Buildings Study Site No. ^063-022, DRF

OTHER SOURCES

PRN 26727 NAME LLANION BARRACKS

TYPE Workshop PERIOD Modern

NGR SM96930404 COMMUNITY Pembroke Dock

CONDITION Intact **STATUS** *None recorded* **FORM** Building

SUMMARY

1903, Workshop, present use workshop. Single storey, brick built, rectangular plan, gabled slate roof, 5 bays. RJC. Thomas, 26.11.93.

DESCRIPTION

SOURCES Mm Plan 20.12.1877 Plan 429-1-0105 RE Institute, Brompton Barracks, Chatham, Kent

Pm Desc Text Carradice, P 1991 The Book of Pembroke Dock Barracuda Books, ISBN 0-86023-484-3

Mm AP Vertical RAF 08.07.1946 Sortie No.106G-UK-1629 Frames 3138-3139

Mm GP Thomas.R 1993

Pm Desc Text Thomas, R 1994 Survey of 19th and 20th Century Military Buildings of Pembrokeshire

Mm Record Form Thomas, R 1994 Disused Military Buildings Study Site No. ^063-023, DRF

OTHER SOURCES

PRN 26728 **NAME** LLANION BARRACKS **TYPE** Married quarters **PERIOD** Modern

NGR SM96850405 COMMUNITY Pembroke Dock
CONDITION Intact STATUS *None recorded* FORM Building

SUMMARY

1903, Married Quarters, present use private residence. A Two storey, brick built, 'L' plan, gabled slate roof. RJC.Thomas, 26.11.93.

DESCRIPTION

SOURCES Mm Plan 20.12.1877 Plan 429-1-0105 RE Institute, Brompton Barracks, Chatham, Kent

Pm Desc Text Carradice, P 1991 The Book of Pembroke Dock Barracuda Books, ISBN 0-86023-484-3

Mm AP Vertical RAF 08.07.1946 Sortie No.106G-UK-1629 Frames 3138-3139

Mm GP Thomas, R 1993

Pm Desc Text Thomas, R 1994 Survey of 19th and 20th Century Military Buildings of Pembrokeshire

Mm Record Form Thomas, R 1994 Disused Military Buildings Study Site No. ^063-024, DRF

OTHER SOURCES

PRN 26729 NAME LLANION BARRACKS

TYPE Workshop PERIOD Modern

NGR SM96850411 COMMUNITY Pembroke Dock

CONDITION Intact **STATUS** *None recorded* **FORM** Building

SUMMARY

1939-45, Barracks Workshop, now used for steel stock and fabrication. Single storey, steel framed, brick walls, three bay, hipped corrugated asbestos roof, carried on heavy girder trusses. Rectangular in plan 43 X 24m approx. RJC.Thomas, 26.11.93.

DESCRIPTION

SOURCES Mm Plan 20.12.1877 Plan 429-1-0105 RE Institute, Brompton Barracks, Chatham, Kent

Pm Desc Text Carradice, P 1991 The Book of Pembroke Dock Barracuda Books, ISBN 0-86023-484-3

Mm AP Vertical RAF 08.07.1946 Sortie No.106G-UK-1629 Frames 3138-3139

Mm GP Thomas, R 1993

Pm Desc Text Thomas, R 1994 Survey of 19th and 20th Century Military Buildings of Pembrokeshire

Mm Record Form Thomas, R 1994 Disused Military Buildings Study Site No. ^063-025, DRF

OTHER SOURCES

PRN 26730 NAME LLANION BARRACKS

TYPE Workshop PERIOD Modern

NGR SM96870411 COMMUNITY Pembroke Dock

CONDITION Intact **STATUS** *None recorded* **FORM** Building

SUMMARY

1939-45, Barracks Workshop, now used for steel stock and fabrication. Single storey, brick built, rectangular plan 19 X 9m approx. Hipped corrugated asbestos roof. Steel framed with brick nogging. RJC.Thomas, 26.11.93.

DESCRIPTION

SOURCES Mm Plan 20.12.1877 Plan 429-1-0105 RE Institute, Brompton Barracks, Chatham, Kent

Pm Desc Text Carradice, P 1991 The Book of Pembroke Dock Barracuda Books, ISBN 0-86023-484-3

Mm AP Vertical RAF 08.07.1946 Sortie No.106G-UK-1629 Frames 3138-3139

Mm GP Thomas, R 1993

Pm Desc Text Thomas, R 1994 Survey of 19th and 20th Century Military Buildings of Pembrokeshire

Mm Record Form Thomas, R 1994 Disused Military Buildings Study Site No. ^063-026, drf

OTHER SOURCES

PRN 26731 NAME LLANION BARRACKS

TYPE Military building PERIOD Modern

NGR SM96830414 COMMUNITY Pembroke Dock

CONDITION Intact **STATUS** *None recorded* **FORM** Building

SUMMARY

1939-45, Romney Hut. A single storey, semi-circular section, 7' to 8' (2.44m) bays. 2.5" (6.3cm) tubular steel ribs, carrying twelve purlins, with bolted corrugated sheeting. Large sliding door and small steel doorway in south east wall. Two 'dead light' windows, either side per bay. RJC.Thomas, 26.11.93.

DESCRIPTION

SOURCES Mm Plan 20.12.1877 Plan 429-1-0105 RE Institute, Brompton Barracks, Chatham, Kent

Pm Desc Text Carradice, P 1991 The Book of Pembroke Dock Barracuda Books, ISBN 0-86023-484-3

Mm AP Vertical RAF 08.07.1946 Sortie No.106G-UK-1629 Frames 3138-3139

Pm Desc Text Thomas, R 1994 Survey of 19th and 20th Century Military Buildings of Pembrokeshire

Mm Record Form Thomas, R 1994 Disused Military Buildings Study Site No. ^063-027, DRF

OTHER SOURCES

PRN 26732 NAME LLANION BARRACKS

TYPE Stable PERIOD Post-medieval, Modern

NGR SM96820405 COMMUNITY Pembroke Dock

CONDITION Intact STATUS None recorded FORM Building

SUMMARY

1939-45, Barrack, Stables, present use workshops. Single storey, (truncated two storey), 10 bay, rendered masonary, gabled slate roof. Built in three phases, oldest c1855. Ten round arched doorways flanked by small vertical windows per bay, 95 X 8m approx. RJC.Thomas,

DESCRIPTION

SOURCES Mm Plan 20.12.1877 Plan 429-1-0105 RE Institute, Brompton Barracks, Chatham, Kent

Pm Desc Text Carradice, P 1991 The Book of Pembroke Dock Barracuda Books, ISBN 0-86023-484-3

Mm AP Vertical RAF 08.07.1946 Sortie No.106G-UK-1629 Frames 3138-3139

Mm GP Thomas, R 1993

Pm Desc Text Thomas, R 1994 Survey of 19th and 20th Century Military Buildings of Pembrokeshire

Mm Record Form Thomas, R 1994 Disused Military Buildings Study Site No. ^063-028, DRF

OTHER SOURCES

PRN 26733 NAME LLANION BARRACKS

TYPE Storehouse PERIOD Modern

NGR SM96780405 COMMUNITY Pembroke Dock

CONDITION Intact **STATUS** *None recorded* **FORM** Building

SUMMARY

c1943, Store. Single storey, corrugated asbestos, rectangular plan, gabled roof. Flat headed arched double doorway in north east wall. Three asbestos ventilators in ridge of roof. RJC.Thomas, 26.11.93.

DESCRIPTION

SOURCES Mm Plan 20.12.1877 Plan 429-1-0105 RE Institute, Brompton Barracks, Chatham, Kent

Pm Desc Text Carradice, P 1991 The Book of Pembroke Dock Barracuda Books, ISBN 0-86023-484-3

Mm AP Vertical RAF 08.07.1946 Sortie No.106G-UK-1629 Frames 3138-3139

Mm GP Thomas, R 1993

Pm Desc Text Thomas, R 1994 Survey of 19th and 20th Century Military

Buildings of Pembrokeshire

Mm Record Form Thomas, R 1994 Disused Military Buildings Study Site No. ^063-029, DRF

OTHER SOURCES

PRN 26734 NAME LLANION BARRACKS

TYPE Storehouse PERIOD Modern

NGR SM96780406 COMMUNITY Pembroke Dock

CONDITION Intact **STATUS** *None recorded* **FORM** Building

SUMMARY

c1943, Store, Single storey, corrugated asbestos, rectangular plan, gabled roof. Flat headed arched double doorway in north east wall. Three asbestos ventilators in ridge roof. RJC.Thomas 26.11.93.

DESCRIPTION

SOURCES Mm Plan 20.12.1877 Plan 429-1-0105 RE Institute, Brompton Barracks, Chatham Kent

Pm Desc Text Carradice, P 1991 The Book of Pembroke Dock Barracuda Books, ISBN 0-86023-484-3

Mm AP Vertical RAF 08.07.1946 Sortie No.106G-UK-1629 Frames 3138-3139

Mm GP Thomas, R 1993

Pm Desc Text Thomas, R 1994 Survey of 19th and 20th Century Military Buildings of Pembrokeshire

Mm Record Form Thomas, R 1994 Disused Military Buildings Study Site No. 063-030, DRF

OTHER SOURCES

PRN 26735 NAME LLANION BARRACKS

TYPE Carriage house **PERIOD** Modern

NGR SM96780407 COMMUNITY Pembroke Dock

CONDITION Intact **STATUS** *None recorded* **FORM** Building

SUMMARY

c1915, Carriage Shed. Single storey, gabled roof, double wooden doorway beneath a depressed arch. RJC.Thomas 26.11.93.

DESCRIPTION

SOURCES Mm AP Vertical 08.07.1946 Sortie No.106G-UK-1629 Frames 3138-3139

Mm Plan 20.12.1877 Plan 429-1-0105 RE Institute, Brompton Barracks, Chatham Kent

Pm Desc Text Carradice, P 1991 The Book of Pembroke Dock Barracuda Books, ISBN 0-86023-484-3

Mm GP Thomas, R 1993

Pm Desc Text Thomas, R 1994 Survey of 19th and 20th Century Military Buildings of Pembrokeshire

Mm Record Form Thomas, R 1994 Disused Military Buildings Study Site No. 063-031, DRF

OTHER SOURCES

PRN 26736 NAME I I ANION BARRACKS

TYPE Stable PERIOD Post-medieval

NGR SM96780407 COMMUNITY Pembroke Dock

CONDITION Intact **STATUS** *None recorded* **FORM** Building

SUMMARY

c1850, Stables, now a workshop. Two storey, rendered masonary, hipped slate roof. Hay loft to first floor. RJC.Thomas 26.11.93.

DESCRIPTION

SOURCES Mm Plan 20.12.1877 Plan 429-1-0105 RE Institute, Brompton Barracks, Chatham Kent

Pm Desc Text Carradice, P 1991 The Book of Pembroke Dock Barracuda Books, ISBN 0-86023-484-3

Mm AP Vertical RAF 08.07.1946 Sortie No.106G-UK-1629 Frames 3138-3139

Mm GP Thomas, R 1993

Pm Desc Text Thomas, R 1994 Survey of 19th and 20th Century Military

Buildings of Pembrokeshire

Mm Record Form Thomas, R 1994 Disused Military Buildings Study Site No. 063-032, DRF

OTHER SOURCES

PRN 26737 NAME LLANION BARRACKS

TYPE Fuel store PERIOD Post-medieval

NGR SM96830418 COMMUNITY Pembroke Dock

CONDITION Near Intact **STATUS** *None recorded* **FORM** Other Structure

SUMMARY

c1850, Coal Store, now used as a boat store. Approx 14' (4.27m) high masonry walled compound cut back into cliff face, originally open to the north onto quay. Presently roofed over with plastic corrugated sheeting, and anchored by timber walling. RJC.Thomas 26.11.93.

DESCRIPTION

SOURCES Mm Plan 20.12.1877 Plan 429-1-0105 RE Institute, Brompton Barracks, Chatham Kent

Pm Desc Text Carradice, P 1991 The Book of Pembroke Dock Barracuda Books, ISBN 0-86023-484-3

Mm AP Vertical RAF 08.07.1946 Sortie No.106G-UK-1629 Frames 3138-3139

Mm GP Thomas, R 1993

Pm Desc Text Thomas, R 1994 Survey of 19th and 20th Century Military Buildings of Pembrokeshire

Mm Record Form Thomas, R 1994 Disused Military Buildings Study Site No. 063-033, DRF

OTHER SOURCES

PRN 26738 NAME LLANION BARRACKS

TYPE Firing range **PERIOD** Modern

NGR SM97270434 COMMUNITY Pembroke Dock

CONDITION Damaged **STATUS** *None recorded* **FORM** Other

Structure

SUMMARY

1903, Rifle Range, now derelict. 200' (60m) level range with fragmentary remains of demolished brick butt walls. RJC.Thomas 26.11.93.

DESCRIPTION

SOURCES Mm Plan 20.12.1877 Plan 429-1-0105 RE Institute, Brompton Barracks, Chatham Kent

Pm Desc Text Carradice, P 1991 The Book of Pembroke Dock Barracuda Books, ISBN 0-86023-484-3

Mm AP Vertical RAF 08.07.1946 Sortie No. 106G-UK-1629 Frames 3138-3139

Pm Desc Text Thomas, R 1994 Survey of 19th and 20th Century Military Buildings of Pembrokeshire

Mm Record Form Thomas, R 1994 Disused Military Buildings Study Site No. 063-034, DRF

OTHER SOURCES

PRN 26739 NAME I ANION BARRACKS

TYPE Gymnasium, Chapel PERIOD Modern

NGR SM97080397 COMMUNITY Pembroke Dock

CONDITION Intact **STATUS** *None recorded* **FORM** Building

SUMMARY

Former Theatre, Gymnasium and chapel. See RJC Thomas description. In use by the RAF c1930-1959, though difficult to establish description from Air Ministry plan. A Pyper March 2013.

DESCRIPTION

1903, Theatre, Gymnasium/Chapel, now a printing works. A one and a half storey, 11 bay, rendered brick, gabled slate roof. Formerly fitted with two long louvred ventilators and an octagonal lourved ventilator crowned by a conical slate roof. The bays are formed by recessed panels. RJC.Thomas, 26.11.93.

SOURCES Mm Plan 20.12.1877 Plan 429-1-0105 RE Institute, Brompton

Barracks, Chatham Kent

Pm Desc Text Carradice, P 1991 The Book of Pembroke Dock Barracuda Books, ISBN 0-86023-484-3

Mm AP Vertical RAF 08.07.1946 Sortie No.106G-UK-1629 Frames 3138-3139

Mm GP Thomas, R 1993

Pm Desc Text Thomas, R 1994 Survey of 19th and 20th Century Military Buildings of Pembrokeshire

Mm Record Form Thomas, R 1994 Disused Military Buildings Study Site No. 063-035, DRF

OTHER SOURCES

Plan Air Ministry 1944 Pembroke Dock Record Site Plan DWG No 2710.44

PRN 26740 NAME LLANION BARRACKS

TYPE Barracks PERIOD Modern

NGR SM96900405 COMMUNITY Pembroke Dock

CONDITION Intact **STATUS** *None recorded* **FORM** Building

SUMMARY

1903, Barracks. Single storey, brick built, rectangular plan, slate gabled roof, 5 bay. RJC.Thomas, 26.11.93.

DESCRIPTION

SOURCES Mm Plan 20.12.1877 Plan 429-1-0105 RE Institute, Brompton Barracks, Chatham Kent

Pm Desc Text Carradice, P 1991 The Book of Pembroke Dock Barracuda Books, ISBN 0-86023-484-3

Mm AP Vertical RAF 08.07.1946 Sortie No.106G-UK-1629 Frames 3138-3139

Mm GP Thomas, R 1993

Pm Desc Text Thomas, R 1994 Survey of 19th and 20th Century Military Buildings of Pembrokeshire

Mm Record Form Thomas, R 1994 Disused Military Buildings Study Site No. 063-036, DRF

OTHER SOURCES

PRN 26741 NAME LLANION BARRACKS

TYPE Storehouse PERIOD Modern

NGR SM96870395 COMMUNITY Pembroke Dock

CONDITION Intact STATUS None recorded FORM Building

SUMMARY

1914, Barrack store, now used by Dyfed Army Cadet Force. Single storey, double pile, gabled slate roofs. Cat slide roof over extension to south east. Two bay north west elevation with two windows. Rendered brick construction. RJC.Thomas, 26.11.93.

DESCRIPTION

SOURCES Mm Plan 20.12.1877 Plan 429-1-0105 RE Institute, Brompton Barracks, Chatham Kent

Pm Desc Text Carradice, P 1991 The Book of Pembroke Dock Barracuda Books, ISBN 0-86023-484-3

Mm AP Vertical RAF 08.07.1946 Sortie No.106G-UK-1629 Frames 3138-3139

Mm GP Thomas, R 1993

Pm Desc Text Thomas, R 1994 Survey of 19th and 20th Century Military Buildings of Pembrokeshire

Mm Record Form Thomas, R 1994 Disused Military Buildings Study Site No. 063-037, DRF

OTHER SOURCES

PRN 26742 NAME LLANION BARRACKS

TYPE Storehouse PERIOD Modern

NGR SM96880393 COMMUNITY Pembroke Dock

CONDITION Intact STATUS None recorded FORM Building

SUMMARY

1914, Barrack store. Single storey, timber framed, zinc corrugated sheeting clad lean to, with pitch roof. RJC.Thomas, 26.11.93.

DESCRIPTION

SOURCES Mm Plan 20.12.1877 Plan 429-1-0105 RE Institute, Brompton Barracks, Chatham Kent

Pm Desc Text Carradice, P 1991 The Book of Pembroke Dock Barracuda Books, ISBN 0-86023-484-3

Mm AP Vertical RAF 08.07.1946 Sortie No.106G-UK-1629 Frames 3138-3139

Mm GP Thomas, R 1993

Pm Desc Text Thomas, R 1994 Survey of 19th and 20th Century Military Buildings of Pembrokeshire

Mm Record Form Thomas, R 1994 Disused Military Buildings Study Site No. 063-038, DRF

OTHER SOURCES

PRN 26743 NAME LLANION BARRACKS

TYPE Storehouse PERIOD Modern

NGR SM96880391 COMMUNITY Pembroke Dock

CONDITION Intact **STATUS** *None recorded* **FORM** Building

SUMMARY

1903, Barrack store. One and a half storey, brick built with brick piers to gable walls. RJC.Thomas, 26.11.93.

DESCRIPTION

SOURCES Mm Plan 20.12.1877 Plan 429-1-0105 RE Institute, Brompton Barracks, Chatham Kent

Pm Desc Text Carradice, P 1991 The Book of Pembroke Dock Barracuda Books, ISBN 0-86023-484-3

Mm AP Vertical RAF 08.07.1946 Sortie No.106G-UK-1629 Frames 3138-3139

Mm GP Thomas, R 1993

Pm Desc Text Thomas, R 1994 Survey of 19th and 20th Century Military Buildings of Pembrokeshire

Mm Record Form Thomas, R 1994 Disused Military Buildings Study Site No. 063-039, DRF

OTHER SOURCES

PRN 26744 NAME LLANION BARRACKS

TYPE Military building PERIOD Modern

NGR SM96900390 COMMUNITY Pembroke Dock

CONDITION Intact **STATUS** *None recorded* **FORM** Building

SUMMARY

Barrack store. RJC. Thomas, 26.11.93.

DESCRIPTION

SOURCES Mm Plan 20.12.1877 Plan 429-1-0105 RE Institute, Brompton Barracks, Chatham Kent

Pm Desc Text Carradice, P 1991 The Book of Pembroke Dock Barracuda Books, ISBN 0-86023-484-3

Mm AP Vertical RAF 08.07.1946 Sortie No.106G-UK-1629 Frames 3138-3139

Mm GP Thomas, R 1993

Pm Desc Text Thomas, R 1994 Survey of 19th and 20th Century Military Buildings of Pembrokeshire

Mm Record Form Thomas, R 1994 Disused Military Buildings Study Site No. 063-040, DRF

OTHER SOURCES

PRN 26745 NAME LLANION BARRACKS

TYPE Storehouse PERIOD Modern

NGR SM96910389 COMMUNITY Pembroke Dock

CONDITION Intact **STATUS** *None recorded* **FORM** Building

SUMMARY

c1914, Barrack store. Single storey, timber framed, corrugated sheeting clad, lit by four skylights in the gable roof. RJC.Thomas, 26.11.93.

DESCRIPTION

SOURCES Mm Plan 20.12.1877 Plan 429-1-0105 RE Institute, Brompton Barracks, Chatham Kent

Pm Desc Text Carradice, P 1991 The Book of Pembroke Dock Barracuda Books, ISBN 0-86023-484-3

Mm AP Vertical RAF 08.07.1946 Sortie No.106G-UK-1629 Frames 3138-3139

Mm GP Thomas, R 1993

Pm Desc Text Thomas, R 1994 Survey of 19th and 20th Century Military Buildings of Pembrokeshire

Mm Record Form Thomas, R 1994 Disused Military Buildings Study Site No. 063-041, DRF

OTHER SOURCES

PRN 26746 NAME LLANION BARRACKS

TYPE Storehouse PERIOD Modern

NGR SM96930387 COMMUNITY Pembroke Dock

CONDITION Intact **STATUS** *None recorded* **FORM** Building

SUMMARY

c1914, Barrack store. Single storey, timber framed, corrugated sheeting clad, rectangualr plan, gabled roof. RJC.Thomas, 26.02.93.

DESCRIPTION

SOURCES Mm Plan 20.12.1877 Plan 429-1-0105 RE Institute, Brompton Barracks, Chatham Kent

Pm Desc Text Carradice, P 1991 The Book of Pembroke Dock Barracuda Books, ISBN 0-86023-484-3

Mm AP Vertical RAF 08.07.1946 Sortie No.106G-UK-1629 Frames 3138-3139

Mm GP Thomas, R 1993

Pm Desc Text Thomas, R 1994 Survey of 19th and 20th Century Military Buildings of Pembrokeshire

Mm Record Form Thomas, R 1994 Disused Military Buildings Study Site No. 063-042, DRF

OTHER SOURCES

PRN 26747 NAME LLANION BARRACKS

TYPE Storehouse PERIOD Modern

NGR SM96890389 COMMUNITY Pembroke Dock

CONDITION Intact STATUS None recorded FORM Building

SUMMARY

c1914, Barrack store. Single storey, timber framed, corrugated sheeting clad, rectangular plan, gabled roof. RJC.Thomas, 26.11.93.

DESCRIPTION

SOURCES Mm Plan 20.12.1877 Plan 429-1-0105 RE Institute, Brompton Barracks, Chatham Kent

Pm Desc Text Carradice, P 1991 The Book of Pembroke Dock Barracuda Books, ISBN 0-86023-484-3

Mm AP Vertical RAF 08.07.1946 Sortie No.106G-UK-1629 Frames 3138-3139

Mm GP Thomas, R 1993

Pm Desc Text Thomas, R 1994 Survey of 19th and 20th Century Military Buildings of Pembrokeshire

Mm Record Form Thomas, R 1994 Disused Military Buildings Study Site No. 063-043, DRF

OTHER SOURCES

PRN 26748 NAME LLANION BARRACKS

TYPE Storehouse PERIOD Modern

NGR SM96910386 COMMUNITY Pembroke Dock

CONDITION Intact **STATUS** *None recorded* **FORM** Building

SUMMARY

c1914, Barrack store. Single storey, timber framed, corrugated sheeting clad, rectangular plan, gabled roof. RJC.Thomas, 26.11.93.

DESCRIPTION

SOURCES Mm Plan 20.12.1877 Plan 429-1-0105 RE Institute, Brompton Barracks, Chatham Kent

Pm Desc Text Carradice, P 1991 The Book of Pembroke Dock Barracuda Books, ISBN 0-86023-484-3

Mm AP Vertical RAF 08.07.1946 Sortie No.106G-UK-1629 Frames 3138-3139

Mm GP Thomas, R 1993

Pm Desc Text Thomas, R 1994 Survey of 19th and 20th Century Military Buildings of Pembrokeshire

Mm Record Form Thomas, R 1994 Disused Military Buildings Study Site No. 063-044, DRF

OTHER SOURCES

PRN 26749 NAME LLANION BARRACKS

TYPE Railway platform **PERIOD** Modern

NGR SM96880388 COMMUNITY Pembroke Dock

CONDITION Near Intact **STATUS** *None recorded* **FORM** Other Structure

SUMMARY

c1914, Railway Platform, now derelict. 270'(82m) approx long, brick built railway platform, stone edging and asphalt surface. RJC.Thomas, 26.11.93.

DESCRIPTION

SOURCES Mm Plan 20.12.1877 Plan 429-1-0105 RE Institute, Brompton Barracks, Chatham Kent

Pm Desc Text Carradice, P 1991 The Book of Pembroke Dock Barracuda Books, ISBN 0-86023-484-3

Mm AP Vertical RAF 08.07.1946 Sortie No.106G-UK-1629 Frames 3138-3139

Mm GP Thomas, R 1993

Pm Desc Text Thomas, R 1994 Survey of 19th and 20th Century Military Buildings of Pembrokeshire

Mm Record Form Thomas, R 1994 Disused Military Buildings Study Site No. 063-045, DRF

OTHER SOURCES

PRN 26750 NAME LLANION BARRACKS

TYPE Storehouse PERIOD Post-medieval

NGR SM97040392 COMMUNITY Pembroke Dock

CONDITION Intact **STATUS** *None recorded* **FORM** Building

SUMMARY

c1855, Barrack Store. Single storey, rendered brick, rectangular plan 40'X 15'(12 X 4.57m), gabled slate roof. RJC.Thomas, 26.11.93.

DESCRIPTION

SOURCES Mm Plan 20.12.1877 Plan 429-1-0105 RE Institute, Brompton Barracks, Chatham Kent

Pm Desc Text Carradice, P 1991 The Book of Pembroke Dock Barracuda Books, ISBN 0-86023-484-3

Mm AP Vertical RAF 08.07.1946 Sortie No.106G-UK-1629 Frames 3138-3139

Mm GP Thomas, R 1993

Pm Desc Text Thomas, R 1994 Survey of 19th and 20th Century Military Buildings of Pembrokeshire

Mm Record Form Thomas, R 1994 Disused Military Buildings Study Site No. 063-046, DRF

OTHER SOURCES

PRN 26751 NAME LLANION BARRACKS

TYPE Naval store PERIOD Post-medieval

NGR SM96940391 COMMUNITY Pembroke Dock

CONDITION Near Intact **STATUS** *None recorded* **FORM** Building

SUMMARY

c1855-1880, Gun Carriage Shed, now a furniture store. Single storey, NW,SW and SE walls masonary and brick construction. Formerly twenty two double wooden doorways, rectangular plan 190' X 30' (56 X 9m) approx. Gabled slate roof carried on wooden trusses supported by cast

iron columns. Built in two phases. RJC. Thomas, 26.11.93.

DESCRIPTION

SOURCES Mm Plan 20.12.1877 Plan 429-1-0105 RE Institute, Brompton Barracks, Chatham Kent

Pm Desc Text Carradice, P 1991 The Book of Pembroke Dock Barracuda Books, ISBN 0-86023-484-3

Mm AP Vertical RAF 08.07.1946 Sortie No.106G-UK-1629 Frames 3138-3139

Mm GP Thomas, R 1993

Pm Desc Text Thomas, R 1994 Survey of 19th and 20th Century Military Buildings of Pembrokeshire

Mm Record Form Thomas, R 1994 Disused Military Buildings Study Site No. 063-047, DRF

OTHER SOURCES

PRN 26752 NAME LLANION BARRACKS 34 CANTERBURY ROAD

TYPE Married quarters, Quarters **PERIOD** Modern

NGR SM97230391 COMMUNITY Pembroke Dock

CONDITION Intact **STATUS** *None recorded* **FORM** Building

SUMMARY

c1930, NCO's Married Quarters, present use private residence. Two storey, brick built, terrace house, hipped tile roof. RJC.Thomas, 26.11.93.

DESCRIPTION

SOURCES Mm Plan 20.12.1877 Plan 429-1-0105 RE Institute, Brompton Barracks, Chatham Kent

Pm Desc Text Carradice, P 1991 The Book of Pembroke Dock Barracuda Books, ISBN 0-86023-484-3

Mm AP Vertical RAF 08.07.1946 Sortie No.106G-UK-1629 Frames 3138-3139

Mm GP Thomas, R 1993

Pm Desc Text Thomas, R 1994 Survey of 19th and 20th Century Military

Buildings of Pembrokeshire

Mm Record Form Thomas, R 1994 Disused Military Buildings Study Site No. 063-048, DRF

OTHER SOURCES

PRN 26753 NAME LLANION BARRACKS 35 CANTERBURY ROAD

TYPE Married quarters, Quarters **PERIOD** Modern

NGR SM97240391 COMMUNITY Pembroke Dock

CONDITION Intact **STATUS** *None recorded* **FORM** Building

SUMMARY

c1930, NCO's Married Quarters, present use private residence. Two storey, brick built, terrace house, hipped tile roof. RJC.Thomas, 26.11.93.

DESCRIPTION

SOURCES Mm Plan 20.12.1877 Plan 429-1-0105 RE Institute, Brompton Barracks, Chatham Kent

Pm Desc Text Carradice, P 1991 The Book of Pembroke Dock Barracuda Books, ISBN 0-86023-484-3

Mm AP Vertical RAF 08.07.1946 Sortie No.106G-UK-1629 Frames 3138-3139

Mm GP Thomas, R 1993

Pm Desc Text Thomas, R 1994 Survey of 19th and 20th Century Military Buildings of Pembrokeshire

Mm Record Form Thomas, R 1994 Disused Military Buildings Study Site No. 063-049, DRF

OTHER SOURCES

PRN 26754 NAME LLANION BARRACKS 36 CANTERBURY ROAD

TYPE Married quarters, Quarters PERIOD Modern

NGR SM97240392 COMMUNITY Pembroke Dock

CONDITION Intact **STATUS** *None recorded* **FORM** Building

SUMMARY

c1930, NCO's Married Quarters, present use private residence. Two storey, brick built, terrace house, hipped tile roof. RJC.Thomas, 26.11.93.

DESCRIPTION

SOURCES Mm Plan 20.12.1877 Plan 429-1-0105 RE Institute, Brompton Barracks, Chatham Kent

Pm Desc Text Carradice, P 1991 The Book of Pembroke Dock Barracuda Books, ISBN 0-86023-484-3

Mm AP Vertical RAF 08.07.1946 Sortie No.106G-UK-1629 Frames 3138-3139

Mm GP Thomas, R 1993

Pm Desc Text Thomas, R 1994 Survey of 19th and 20th Century Military Buildings of Pembrokeshire

Mm Record Form Thomas, R 1994 Disused Military Buildings Study Site No. 063-050, DRF

OTHER SOURCES

PRN 26755 NAME LLANION BARRACKS 37 CANTERBURY ROAD

TYPE Married quarters, Quarters **PERIOD** Modern

NGR SM97250392 COMMUNITY Pembroke Dock

CONDITION Intact **STATUS** *None recorded* **FORM** Building

SUMMARY

c1930, NCO's Married Quarters, present use private residence. Two storey, brick built, terrace house, hipped tile roof. RJC.Thomas, 26.11.93.

DESCRIPTION

SOURCES Mm Plan 20.12.1877 Plan 429-1-0105 RE Institute, Brompton Barracks, Chatham Kent

Pm Desc Text Carradice, P 1991 The Book of Pembroke Dock Barracuda Books, ISBN 0-86023-484-3

Mm AP Vertical RAF 08.07.1946 Sortie No.106G-UK-1629 Frames 3138-3139

Mm GP Thomas, R 1993

Pm Desc Text Thomas, R 1994 Survey of 19th and 20th Century Military Buildings of Pembrokeshire

Mm Record Form Thomas, R 1994 Disused Military Buildings Study Site No. 063-051, DRF

OTHER SOURCES

PRN 26756 NAME LLANION BARRACKS

TYPE Military building **PERIOD** Modern

NGR SM96830414 COMMUNITY Pembroke Dock

CONDITION Intact **STATUS** *None recorded* **FORM** Building

SUMMARY

1940-45, Barrack Store. Nissen hut, corrugated zinc on curved steel frame. RJC.Thomas, 16.12.93.

DESCRIPTION

SOURCES Mm Plan 20.12.1877 Plan 429-1-0105 RE Institute, Brompton Barracks, Chatham Kent

Pm Desc Text Carradice, P 1991 The Book of Pembroke Dock Barracuda Books, ISBN 0-86023-484-3

Mm AP Vertical RAF 08.07.1946 Sortie No.106G-UK-1629 Frames 3138-3139

Pm Desc Text Thomas, R 1994 Survey of 19th and 20th Century Military Buildings of Pembrokeshire

Mm Record Form Thomas, R 1994 Disused Military Buildings Study Site No. 063-052, DRF

OTHER SOURCES

PRN 26757 NAME LLANION BARRACKS

TYPE Office **PERIOD** Post-medieval

NGR SM96740412 COMMUNITY Pembroke Dock

CONDITION Intact **STATUS** *None recorded* **FORM** Building

SUMMARY

c1830, Royal Engineers Offices, now Army recruiting office. 3 Storey, rectangular plan, rendered rubble construction, 3 bay main elevation. Hipped double pile slate roof. Originally built as a hotel to serve the Irish Packet, requisitioned by the military shortly after its construction. RJC.Thomas, 15.12.93.

DESCRIPTION

SOURCES Mm Plan 20.12.1877 Plan 429-1-0105 RE Institute, Brompton Barracks, Chatham Kent

Pm Desc Text Carradice, P 1991 The Book of Pembroke Dock Barracuda Books, ISBN 0-86023-484-3

Mm AP Vertical RAF 08.07.1946 Sortie No.106G-UK-1629 Frames 3138-3139

Mm GP Thomas, R 1993

Pm Desc Text Thomas, R 1994 Survey of 19th and 20th Century Military Buildings of Pembrokeshire

Mm Record Form Thomas, R 1994 Disused Military Buildings Study Site No. 063-053, DRF

OTHER SOURCES

PRN 26758 NAME LLANION BARRACKS

TYPE Storehouse PERIOD Post-medieval

NGR SM96910395 COMMUNITY Pembroke Dock

CONDITION Intact **STATUS** *None recorded* **FORM** Building

SUMMARY

c1860, Barrack Store. Single storey, coursed rubble, rectangular plan, gabled slate roof. Depressed arch double doorway in south east elevation, all other walls are blind. RJC.Thomas, 15.12.93.

DESCRIPTION

SOURCES Mm Plan 20.12.1877 Plan 429-1-0105 RE Institute, Brompton Barracks, Chatham Kent

Pm Desc Text Carradice, P 1991 The Book of Pembroke Dock Barracuda Books, ISBN 0-86023-484-3

Mm AP Vertical RAF 08.07.1946 Sortie No.106G-UK-1629 Frames 3138-3139

Mm GP Thomas, R 1993

Pm Desc Text Thomas, R 1994 Survey of 19th and 20th Century Military Buildings of Pembrokeshire

Mm Record Form Thomas, R 1994 Disused Military Buildings Study Site No. 063-054, DRF

OTHER SOURCES

PRN 26759 NAME LLANION BARRACKS

TYPE Storehouse PERIOD Post-medieval

NGR SM97040392 COMMUNITY Pembroke Dock

CONDITION Intact **STATUS** *None recorded* **FORM** Building

SUMMARY

c1860, Barrack Store. Single storey, rendered brick, 3 bay, gabled slate roof. 3 wooden sash windows protected by iron grills in the northern and southern elevations, double wooden doors in west gable. RJC.Thomas, 15.12.93.

DESCRIPTION

SOURCES Mm Plan 20.12.1877 Plan 429-1-0105 RE Institute, Brompton Barracks, Chatham Kent

Pm Desc Text Carradice, P 1991 The Book of Pembroke Dock Barracuda Books, ISBN 0-86023-484-3

Mm AP Vertical RAF 08.07.1946 Sortie No.106G-UK-1629 Frames 3138-3139

Mm GP Thomas, R 1993

Pm Desc Text Thomas, R 1994 Survey of 19th and 20th Century Military Buildings of Pembrokeshire

Mm Record Form Thomas, R 1994 Disused Military Buildings Study Site No. 063-055, DRF

OTHER SOURCES

PRN 26763 **NAME** ROYAL DOCKYARD 3 THE TERRACE PEMBROKE **TYPE** Ouarters **PERIOD** Post-medieval

NGR SM96080350 COMMUNITY Pembroke Dock

CONDITION Near Intact **STATUS** *listed building LB*

2* FORM Building

SUMMARY

c1817, Officers Married Quarter, now flats. Three storey, Semi-detached, limestone ashlar facing, six bay, main elevation, end bays recessed with a round headed doorway in each at ground floor. Rear elevation, inner four bays recessed. Ground floor windows are round headed in arcading, band at first floor, sash windows, smaller windows to second floor. Four hipped slate roofs with central well behind a cornice RJC. Thomas, 27.11.93.

DESCRIPTION

SOURCES Pm Desc Text 1993 Various Deserted Stations ISBN 0-905978-315

Pm Desc Text Carradice, P 1991 The Book of Pembroke Dock Barracuda Books, ISBN 0-86023-484-3

Mm Desc Text Davies, Goddard, Scott, Evans 1987 P.D. Days Pembroke Town Council

Pm Desc Text Peters, S, Mrs 1905 The History of Pembroke Dock Mm GP Thomas, R 1993

Pm Desc Text Thomas, R 1994 Survey of 19th and 20th Century Military Buildings of Pembrokeshire

Mm Record Form Thomas, R 1994 Disused Military Buildings Study Site No. 064-003, DRF

OTHER SOURCES

PRN 26764 NAME ROYAL DOCKYARD 5 THE TERRACE

TYPE Quarters, Married quarters **PERIOD** Post-medieval

NGR SM96120348 COMMUNITY Pembroke Dock

CONDITION Near Intact STATUS None recorded FORM Building

SUMMARY

c1817, Officers Married Quarter, now flats. Three storey, Semi-detached pair of houses, limestone ashlar. Eight bay, elevation, end bays recessed,

entrances in returns. Ground floor windows are round headed with rusticated archivolts. First floor windows with rectangular architraves, second floor windows with segmental architraves, band at first floor. Slate hipped roof behind cornice and parapet. RJC.Thomas, 27.11.93.

DESCRIPTION

SOURCES Pm Desc Text 1993 Various Deserted Stations ISBN 0-905978-315

Pm Desc Text Carradice, P 1991 The Book of Pembroke Dock Barracuda Books, ISBN 0-86023-484-3

Mm Desc Text Davies, Goddard, Scott, Evans 1987 P.D. Days Pembroke Town Council

Pm Desc Text Peters, S, Mrs 1905 The History of Pembroke Dock Mm GP Thomas, R 1993

Pm Desc Text Thomas, R 1994 Survey of 19th and 20th Century Military Buildings of Pembrokeshire

Mm Record Form Thomas, R 1994 Disused Military Buildings Study Site No. 064-004, DRF

OTHER SOURCES

PRN 26765 NAME ROYAL DOCKYARD THE TERRACE

TYPE Chapel **PERIOD** Post-medieval

NGR SM96280349 COMMUNITY Pembroke Dock

CONDITION Near Intact, Restored **STATUS** descheduled ancient monument PE381, listed building 6458 II* FORM Building

SUMMARY

1831-34, Garrison Church/Chapel. Tall single storey chapel, five tall round-headed windows between pilasters in each side wall (north/south). West elevation, wide flight of steps lead to a pedimented tetrastyle portico in antis. Three tall narrow doors, flanking bays are recessed. Square pilastered bellcotte surmounted by lead clad timber dome. The chapel was derelict by the 1990s, but it has now been restored. K Murphy March 2011, compiled from several sources.

DESCRIPTION

1831-34, Garrison Church/Chapel, now derelict. Tall single storey chapel,

five tall round-headed windows between pilasters in each side wall (north/south). West elevation, wide flight of steps lead to a pedimented tetrastyle portico in antis. Three tall narrow doors, flanking bays are recessed. Square pilastered bellcotte surmounted by lead clad timber dome. RJC.Thomas, 27.11.93.

SOURCES Pm Desc Text 1993 Various Deserted Stations ISBN 0-905978-315

Mm Desc Text Cadw 1999 AM107 SAM file, PE381 (PEM)

Pm Desc Text Carradice, P 1991 The Book of Pembroke Dock Barracuda Books, ISBN 0-86023-484-3

Mm Desc Text Davies, Goddard, Scott, Evans 1987 P.D. Days Pembroke Town Council

Pm Desc Text Peters, S, Mrs 1905 The History of Pembroke Dock Mm GP Thomas, R 1993

Pm Desc Text Thomas, R 1994 Survey of 19th and 20th Century Military Buildings of Pembrokeshire

Mm Record Form Thomas, R 1994 Disused Military Buildings Study Site No. 064-005, DRF

OTHER SOURCES

PRN 26766 NAME ROYAL DOCKYARD THE TERRACE

TYPE Stable PERIOD Post-medieval

NGR SM96070346 COMMUNITY Pembroke Dock

CONDITION Intact STATUS listed building LB 2 FORM Building

SUMMARY

Early 19th century, Gig House and Stable, now flats. Two storey, rubble limestone, slate hipped roof, arched doorway in east wall. New south range giving structure an 'L' plan. RJC.Thomas, 27.11.93.

DESCRIPTION

SOURCES Pm Desc Text 1993 Various Deserted Stations ISBN 0-905978-315

Pm Desc Text Carradice, P 1991 The Book of Pembroke Dock Barracuda Books, ISBN 0-86023-484-3

Mm Desc Text Davies, Goddard, Scott, Evans 1987 P.D. Days Pembroke

Town Council

Pm Desc Text Peters, S, Mrs 1905 The History of Pembroke Dock Mm GP Thomas, R 1993

Pm Desc Text Thomas, R 1994 Survey of 19th and 20th Century Military Buildings of Pembrokeshire

Mm Record Form Thomas, R 1994 Disused Military Buildings Study Site No. 064-006, DRF

OTHER SOURCES

PRN 26767 NAME ROYAL DOCKYARD THE TERRACE PEMBROKE

TYPE Stable PERIOD Post-medieval

NGR SM96030347 COMMUNITY Pembroke Dock

CONDITION Near Intact **STATUS** *listed building LB*

2 FORM Building

SUMMARY

c1830, Stable, now a garage. Two storey, dressed limestone rubble, four bay, hipped corrugated asbestos roof. Upper storey loft with taking in doors, ground floor two outer bays functional as carriage sheds. Two inner bays functional as tack rooms. RJC.Thomas, 27.11.93.

DESCRIPTION

SOURCES Pm Desc Text 1993 Various Deserted Stations ISBN 0-905978-315

Pm Desc Text Carradice, P 1991 The Book of Pembroke Dock Barracuda Books, ISBN 0-86023-484-3

Mm Desc Text Davies, Goddard, Scott, Evans 1987 P.D. Days Pembroke Town Council

Pm Desc Text Peters, S, Mrs 1905 The History of Pembroke Dock Mm GP Thomas, R 1993

Pm Desc Text Thomas, R 1994 Survey of 19th and 20th Century Military Buildings of Pembrokeshire

Mm Record Form Thomas, R 1994 Disused Military Buildings Study Site No. 064-007, DRF

OTHER SOURCES

PRN 26768 NAME ROYAL DOCKYARD THE TERRACE PEMBROKE

TYPE Military building **PERIOD** Post-medieval

NGR SM96000353 COMMUNITY Pembroke Dock

CONDITION Intact **STATUS** *listed building LB 2** **FORM** Building

SUMMARY

1817, Building, now a hotel. Three storey, limestone ashlar, 4 X 3 bays, hipped slate roof on iron roof trusses. Round headed keyed arch windows to ground floor, string course at first floor cill level. Twelve light plain sash windows to first and second floors. Gateway pavillion with flat roof and engaged columns attached to east wall. long return range extends southwards to rear. RJC.Thomas. 27.11.93.

DESCRIPTION

SOURCES Pm Desc Text 1993 Various Deserted Stations ISBN 0-905978-315

Pm Desc Text Carradice, P 1991 The Book of Pembroke Dock Barracuda Books, ISBN 0-86023-484-3

Mm Desc Text Davies, Goddard, Scott, Evans 1987 P.D. Days Pembroke Town Council

Pm Desc Text Peters, S, Mrs 1905 The History of Pembroke Dock Mm GP Thomas, R 1993

Pm Desc Text Thomas, R 1994 Survey of 19th and 20th Century Military Buildings of Pembrokeshire

Mm Record Form Thomas, R 1994 Disused Military Buildings Study Site No. 064-008, DRF

OTHER SOURCES

PRN 26769 NAME ROYAL DOCKYARD PEMBROKE

TYPE Sentry post **PERIOD** Post-medieval

NGR SM96380383 COMMUNITY Pembroke Dock

CONDITION Near Intact **STATUS** *None recorded* **FORM** Other Structure

SUMMARY

Early - mid 19th century, Sentry Post/Echangette/Guerite, now derelict. Small circular limestone sentry post with door in rear wall and window in north wall. Built onto a granite base, possibly removed from Pater Fort. Steel ring overhead probable dates from the Second World War. RJC.Thomas, 27.11.93.

DESCRIPTION

SOURCES Mm GP SM9603, AP93-1.31

Pm Desc Text 1993 Various Deserted Stations ISBN 0-905978-315 Pm Desc Text Carradice,P 1991 The Book of Pembroke Dock Barracuda Books, ISBN 0-86023-484-3

Mm Desc Text Davies, Goddard, Scott, Evans 1987 P.D. Days Pembroke Town Council

Mm GP Murphy, K 1997 DAT97-22-19

Pm Desc Text Peters, S, Mrs 1905 The History of Pembroke Dock Mm GP Thomas, R 1993

Pm Desc Text Thomas, R 1994 Survey of 19th and 20th Century Military Buildings of Pembrokeshire

Mm Record Form Thomas, R 1994 Disused Military Buildings Study Site No. 064-009, DRF

OTHER SOURCES

PRN 26774 NAME ROYAL DOCKYARD PEMBROKE

TYPE Landing stage **PERIOD** Post-medieval

NGR SM96120389 COMMUNITY Pembroke Dock

CONDITION Near Intact **STATUS** *None recorded* **FORM** Other Structure

SUMMARY

c1830, Admirals Steps, Landing Stage, now derelict. Three flights of nine steps carried on brick arches with paved landing extending some 180' (54.9m) approx to the mean low tide mark. RJC.Thomas, 27.11.93.

DESCRIPTION

SOURCES Pm Desc Text 1993 Various Deserted Stations ISBN 0-

905978-315

Pm Desc Text Carradice, P 1991 The Book of Pembroke Dock Barracuda Books, ISBN 0-86023-484-3

Mm Desc Text Davies, Goddard, Scott, Evans 1987 P.D. Days Pembroke Town Council

Pm Desc Text Peters, S, Mrs 1905 The History of Pembroke Dock Mm GP Thomas, R 1993

Pm Desc Text Thomas, R 1994 Survey of 19th and 20th Century ^Military Buildings of Pembrokeshire

Mm Record Form Thomas, R 1994 Disused Military Buildings Study Site No. ^064-014

OTHER SOURCES

PRN 26775 NAME ROYAL DOCKYARD PEMBROKE

TYPE Dock PERIOD Post-medieval

NGR SM96320381 COMMUNITY Pembroke Dock

CONDITION Near Destroyed **STATUS** *None recorded* **FORM** Other Structure

SUMMARY

c1820-30, Eastern Camber, now used as a dock. Limestone walled open dock. RJC.Thomas, 27.11.93. Structure now infilled. Murphy, K 1997

DESCRIPTION

SOURCES Pm Desc Text 1993 Various Deserted Stations ISBN 0-905978-315

Pm Desc Text Carradice, P 1991 The Book of Pembroke Dock Barracuda Books, ISBN 0-86023-484-3

Mm Desc Text Davies, Goddard, Scott, Evans 1987 P.D. Days Pembroke Town Council

Pm Desc Text Peters, S, Mrs 1905 The History of Pembroke Dock

Pm Desc Text Thomas, R 1994 Survey of 19th and 20th Century ^Military Buildings of Pembrokeshire

Mm Record Form Thomas, R 1994 Disused Military Buildings Study Site No. ^064-015

OTHER SOURCES

Article 2012 Minister drops in to view 'exciting heritage plans'

PRN 26776 NAME ROYAL DOCKYARD PEMBROKE

TYPE Slipway **PERIOD** Post-medieval, Modern

NGR SM96370382 COMMUNITY Pembroke Dock

CONDITION Near Destroyed **STATUS** *None recorded* **FORM** Other Structure

SUMMARY

c1820-30, Dockyard Boatslip/Slipway, now derelict. Gentle sloped, limestone paved slipway with limestone retaining walls entrance narrow by cement filled sandbag wall circa World War Two in date. RJC Thomas, 27.11.93. Structure now infilled. Murphy, K 1997

DESCRIPTION

SOURCES Pm Desc Text 1993 Various Deserted Stations ISBN 0-905978-315

Pm Desc Text Carradice, P 1991 The Book of Pembroke Dock Barracuda Books, ISBN 0-86023-484-3

Mm Desc Text Davies, Goddard, Scott, Evans 1987 P.D. Days Pembroke Town Council

Pm Desc Text Peters, S, Mrs 1905 The History of Pembroke Dock Pm Desc Text Thomas, R 1994 Survey of 19th and 20th Century ^Military Buildings of Pembrokeshire

Mm Record Form Thomas, R 1994 Disused Military Buildings Study Site No. ^064-016

OTHER SOURCES

PRN 26777 NAME ROYAL DOCKYARD PEMBROKE

TYPE Slipway PERIOD Post-medieval

NGR SM95950390 COMMUNITY Pembroke Dock

CONDITION Intact STATUS listed building LB 2 FORM Other

Structure

SUMMARY

c1820-30, Dockyard Building Slip, No.4, present use slipway. 340' (102m) approx long, limestone paved ship building slipway with limestone and

granite retaining walls. Southern portion covered by RAF marine craft repair shed. RJC.Thomas, 27.11.93.

DESCRIPTION

SOURCES Pm Desc Text 1993 Various Deserted Stations ISBN 0-905978-315

Pm Desc Text Cadw 1994 BSAHI-Pembroke Dock p.68

Pm Desc Text Carradice, P 1991 The Book of Pembroke Dock Barracuda Books, ISBN 0-86023-484-3

Mm Desc Text Davies, Goddard, Scott, Evans 1987 P.D. Days Pembroke Town Council

Pm Desc Text Peters, S, Mrs 1905 The History of Pembroke Dock Mm GP Thomas, R 1993

Pm Desc Text Thomas, R 1994 Survey of 19th and 20th Century ^Military Buildings of Pembrokeshire

Mm Record Form Thomas, R 1994 Disused Military Buildings Study Site No. ^064-017

OTHER SOURCES

PRN 26778 NAME ROYAL DOCKYARD PEMBROKE

TYPE Military building **PERIOD** Modern

NGR SM95730381 COMMUNITY Pembroke Dock

CONDITION Intact **STATUS** *None recorded* **FORM** Building

SUMMARY

1903, Single storey, brick built, five bay, gabled roof, re-clad with corrugated sheeting. Glass ridge skylight replaced by plastic skylight. Two doorways and a round ventilator in each gable. RJC.Thomas, 27.11.93.

DESCRIPTION

SOURCES Pm Desc Text 1993 Various Deserted Stations ISBN 0-905978-315

Pm Desc Text Carradice, P 1991 The Book of Pembroke Dock Barracuda Books, ISBN 0-86023-484-3

Mm Desc Text Davies, Goddard, Scott, Evans 1987 P.D. Days Pembroke

Town Council

Pm Desc Text Peters, S, Mrs 1905 The History of Pembroke Dock

Pm Desc Text Thomas, R 1994 Survey of 19th and 20th Century ^Military Buildings of Pembrokeshire

Mm Record Form Thomas, R 1994 Disused Military Buildings Study Site No. ^064-018

OTHER SOURCES

PRN 26779 NAME ROYAL DOCKYARD PEMBROKE

TYPE Dry dock PERIOD Post-medieval

NGR SM95840393 COMMUNITY Pembroke Dock

CONDITION Near Intact **STATUS** *listed building LB 2** **FORM** Other Structure

SUMMARY

1836, Dry Dock/Graving Dock, now derelict. 450'(137m) approx long dry dock, limestone terraced and stepped dock sides. Caisson removed. Walls capped in granite. Iron bollards engraved "J.Sturges and Co., Bowling Iron Works Bradford, Yorkshire". RJC.Thomas, 27.11.93.

DESCRIPTION

SOURCES Pm Desc Text 1993 Various Deserted Stations ISBN 0-905978-315

Pm Desc Text Cadw 1994 BSAHI-Pembroke Dock p.66

Pm Desc Text Carradice, P 1991 The Book of Pembroke Dock Barracuda Books, ISBN 0-86023-484-3

Mm Desc Text Davies, Goddard, Scott, Evans 1987 P.D. Days Pembroke Town Council

Mm GP Murphy, K One colour slide GP slide file

Mm GP Murphy, K 1997 DAT97-22-16, DAT97-22-18

Pm Desc Text Peters, S, Mrs 1905 The History of Pembroke Dock Mm GP Thomas, R 1993

Pm Desc Text Thomas, R 1994 Survey of 19th and 20th Century ^Military Buildings of Pembrokeshire

Mm Record Form Thomas, R 1994 Disused Military Buildings Study Site No. ^064-019

OTHER SOURCES

PRN 26780 NAME ROYAL DOCKYARD PEMBROKE

TYPE Workshop PERIOD Post-medieval

NGR SM95800395 COMMUNITY Pembroke Dock

CONDITION Near Destroyed **STATUS** *None*

recorded FORM Building

SUMMARY

1836, Workshop/Shed, now derelict. 308' X 30'(93x10m), iron framed, timber and corrugated sheeting clad workshop alongside of dry dock. Iron truss roof with curved iron braces. RJC.Thomas, 27.11.93. Building now demolished. Murphy, K 1997

DESCRIPTION

SOURCES Pm Desc Text 1993 Various Deserted Stations ISBN 0-905978-315

Pm Desc Text Carradice, P 1991 The Book of Pembroke Dock Barracuda Books, ISBN 0-86023-484-3

Mm Desc Text Davies, Goddard, Scott, Evans 1987 P.D. Days Pembroke Town Council

Pm Desc Text Peters, S, Mrs 1905 The History of Pembroke Dock Mm GP Thomas, R 1993

Pm Desc Text Thomas, R 1994 Survey of 19th and 20th Century ^Military Buildings of Pembrokeshire

Mm Record Form Thomas, R 1994 Disused Military Buildings Study Site No. ^064-020

OTHER SOURCES

PRN 26781 NAME ROYAL DOCKYARD PEMBROKE

TYPE Slipway **PERIOD** Post-medieval

NGR SM95790398 COMMUNITY Pembroke Dock

CONDITION Intact **STATUS** *listed building LB 2* **FORM** Other

Structure

SUMMARY

1820-30, Building Slip No.2, present use slipway. 300' (95m) approx long gently inclined limestone walled and paved slipway. Side walls stepped and the floor has been relaid. RJC.Thomas, 29.11.93.

DESCRIPTION

SOURCES Pm Desc Text 1993 Various Deserted Stations ISBN 0-905978-315

Pm Desc Text Cadw 1994 BSAHI-Pembroke Dock p.65

Pm Desc Text Carradice, P 1991 The Book of Pembroke Dock Barracuda Books, ISBN 0-86023-484-3

Mm Desc Text Davies, Goddard, Scott, Evans 1987 P.D. Days Pembroke Town Council

Pm Desc Text Peters, S, Mrs 1905 The History of Pembroke Dock

Pm Desc Text Thomas, R 1994 Survey of 19th and 20th Century ^Military Buildings of Pembrokeshire

Mm Record Form Thomas, R 1994 Disused Military Buildings Study Site No. ^064-021

OTHER SOURCES

PRN 26782 NAME ROYAL DOCKYARD PEMBROKE

TYPE Slipway PERIOD Post-medieval, Modern

NGR SM95740398 COMMUNITY Pembroke Dock

CONDITION Intact STATUS listed building LB 2 FORM Other

Structure

SUMMARY

1820-1830, building slip No.1, now in use as a slipway. 250' (60m) approx gently inclined limestone walled and paved slipway. Side walls stepped, the base of which appears to be faced in concrete. RJC.Thomas, 29.11.93.

DESCRIPTION

SOURCES Pm Desc Text 1993 Various Deserted Stations ISBN 0-905978-315

Pm Desc Text Cadw 1994 BSAHI-Pembroke Dock p.64

Pm Desc Text Carradice, P 1991 The Book of Pembroke Dock Barracuda Books, ISBN 0-86023-484-3

Mm Desc Text Davies, Goddard, Scott, Evans 1987 P.D. Days Pembroke Town Council

Pm Desc Text Peters, S, Mrs 1905 The History of Pembroke Dock

Pm Desc Text Thomas, R 1994 Survey of 19th and 20th Century ^Military Buildings of Pembrokeshire

Mm Record Form Thomas, R 1994 Disused Military Buildings Study Site No. ^064-022

OTHER SOURCES

PRN 26783 NAME ROYAL DOCKYARD PEMBROKE

TYPE Fitting-out guay **PERIOD** Post-medieval, Modern

NGR SM95700414 COMMUNITY Pembroke Dock

CONDITION Intact **STATUS** *listed building LB 2* **FORM** Other

Structure

SUMMARY

1898-1903, Fitting Out Quay/Fitting Out Berth, present use jetty. 500' (115m) approx long jetty equipped with railway and roadway. Formerly equiped with a 'sheer legs'crane. Approached by a decorative bridge, consisting of six 'four centred' keyed arches. RJC.Thomas, 29.11.93.

DESCRIPTION

SOURCES Pm Desc Text 1993 Various Deserted Stations ISBN 0-905978-315

Mm Desc Text CADW 1994 BSAHI - Pembroke Dock p.63

Pm Desc Text Carradice, P 1991 The Book of Pembroke Dock Barracuda Books, ISBN 0-86023-484-3

Mm Desc Text Davies, Goddard, Scott, Evans 1987 P.D. Days Pembroke Town Council

Mm GP Murphy, K 1997 One colour slide GP slide file

Mm GP Murphy, K 1997 DAT97-22-17

Pm Desc Text Peters, S, Mrs 1905 The History of Pembroke Dock Mm GP Thomas, R 1993

Pm Desc Text Thomas, R 1994 Survey of 19th and 20th Century ^Military

Buildings of Pembrokeshire

Mm Record Form Thomas, R 1994 Disused Military Buildings Study Site No. ^064-023

OTHER SOURCES

PRN 26785 NAME ROYAL DOCKYARD PEMBROKE

TYPE Military building PERIOD Modern

NGR SM95660392 COMMUNITY Pembroke Dock

CONDITION Intact **STATUS** *None recorded* **FORM** Building

SUMMARY

Two storey, five bay rendered, hipped slate roof, modern felt roofed, two storey, six bay extension at rear. Basically rectangular in plan the northern two bays deflect slightly to the north. RJC.Thomas, 29.11.93.

DESCRIPTION

SOURCES Pm Desc Text 1993 Various Deserted Stations ISBN 0-905978-315

Pm Desc Text Carradice, P 1991 The Book of Pembroke Dock Barracuda Books, ISBN 0-86023-484-3

Mm Desc Text Davies, Goddard, Scott, Evans 1987 P.D. Days Pembroke Town Council

Pm Desc Text Peters, S, Mrs 1905 The History of Pembroke Dock

Pm Desc Text Thomas, R 1994 Survey of 19th and 20th Century ^Military Buildings of Pembrokeshire

Mm Record Form Thomas, R 1994 Disused Military Buildings Study Site No. ^064-025

OTHER SOURCES

PRN 26786 NAME ROYAL DOCKYARD PEMBROKE

TYPE Military building PERIOD Post-medieval

NGR SM95800384 COMMUNITY Pembroke Dock

CONDITION STATUS *None recorded* **FORM** Building

SUMMARY

Single storey, rectangular plan, hipped slate roof with lourved ridge ventilator, three doorways in north wall located at southern end of dry dock, to west of the site of the former pitch house. RJC.Thomas, 29.11.93.

DESCRIPTION

SOURCES Pm Desc Text 1993 Various Deserted Stations ISBN 0-905978-315

Pm Desc Text Carradice, P 1991 The Book of Pembroke Dock Barracuda Books, ISBN 0-86023-484-3

Mm Desc Text Davies, Goddard, Scott, Evans 1987 P.D. Days Pembroke Town Council

Pm Desc Text Peters, S, Mrs 1905 The History of Pembroke Dock

Pm Desc Text Thomas, R 1994 Survey of 19th and 20th Century ^Military Buildings of Pembrokeshire

Mm Record Form Thomas, R 1994 Disused Military Buildings Study Site No. ^064-026

OTHER SOURCES

PRN 26787 NAME ROYAL DOCKYARD PEMBROKE

TYPE Military building **PERIOD** Modern

NGR SM95780384 COMMUNITY Pembroke Dock

CONDITION STATUS *None recorded* **FORM** Building

SUMMARY

c1903, Single storey, brick built, rectangular plan, gabled slate roof with three louvred ridge ventilators. RJC.Thomas, 29.11.93.

DESCRIPTION

SOURCES Pm Desc Text 1993 Various Deserted Stations ISBN 0-905978-315

Pm Desc Text Carradice, P 1991 The Book of Pembroke Dock Barracuda Books, ISBN 0-86023-484-3

Mm Desc Text Davies, Goddard, Scott, Evans 1987 P.D. Days Pembroke Town Council

Pm Desc Text Peters, S, Mrs 1905 The History of Pembroke Dock Pm Desc Text Thomas, R 1994 Survey of 19th and 20th Century ^Military Buildings of Pembrokeshire

Mm Record Form Thomas, R 1994 Disused Military Buildings Study Site No. ^064-027

OTHER SOURCES

PRN 26788 NAME ROYAL DOCKYARD PEMBROKE

TYPE Guardhouse PERIOD Post-medieval

NGR SM95770382 COMMUNITY Pembroke Dock

CONDITION STATUS *listed building LB 2* **FORM** Building

SUMMARY

c1820-30, Dockyard, Guardhouse. Single storey, rectangular plan with rear range and courtyard, built, hipped slate roof. RJC.Thomas, 29.11.93. Used as a foreman's office from the 1870's. JH 1998 based on Cadw 1994

DESCRIPTION

SOURCES Pm Desc Text 1993 Various Deserted Stations ISBN 0-905978-315

Pm Desc Text Cadw 1994 BSAHI-Pembroke Dock p.59

Pm Desc Text Carradice, P 1991 The Book of Pembroke Dock Barracuda Books, ISBN 0-86023-484-3

Mm Desc Text Davies, Goddard, Scott, Evans 1987 P.D. Days Pembroke Town Council

Pm Desc Text Peters, S, Mrs 1905 The History of Pembroke Dock

Pm Desc Text Thomas, R 1994 Survey of 19th and 20th Century ^Military Buildings of Pembrokeshire

Mm Record Form Thomas, R 1994 Disused Military Buildings Study Site No. ^064-028

OTHER SOURCES

PRN 26789 NAME ROYAL DOCKYARD PEMBROKE

TYPE Generator house PERIOD Modern

NGR SM95710363 COMMUNITY Pembroke Dock CONDITION Near Destroyed STATUS None recorded FORM Building

SUMMARY

c1903, Dockyard, Power House. One and a half storey, double piled, brick built, gabled slate roof, with lourved ventilators running full length of ridge, six bay east and west elevations. RJC.Thomas, 29.11.93. Building now demolished. Murphy, K 1997

DESCRIPTION

SOURCES Pm Desc Text 1993 Various Deserted Stations ISBN 0-905978-315

Pm Desc Text Carradice, P 1991 The Book of Pembroke Dock Barracuda Books, ISBN 0-86023-484-3

Mm Desc Text Davies, Goddard, Scott, Evans 1987 P.D. Days Pembroke Town Council

Pm Desc Text Peters, S, Mrs 1905 The History of Pembroke Dock Pm Desc Text Thomas, R 1994 Survey of 19th and 20th Century ^Military Buildings of Pembrokeshire

Mm Record Form Thomas, R 1994 Disused Military Buildings Study Site No. ^064-029

OTHER SOURCES

PRN 26790 NAME ROYAL DOCKYARD PEMBROKE

TYPE Military building PERIOD Modern

NGR SM95730382 COMMUNITY Pembroke Dock

CONDITION Intact **STATUS** *None recorded* **FORM** Building

SUMMARY

c1903, Single storey, double pile, brick built, 5 bay, gabled slate roofs, with louvred ventilators extending across two thirds of the ridge. Central bay in east and west walls occupied by round arched double doorway RJC.Thomas, 29.11.93.

DESCRIPTION

SOURCES Pm Desc Text 1993 Various Deserted Stations ISBN 0-905978-315

Pm Desc Text Carradice, P 1991 The Book of Pembroke Dock Barracuda Books, ISBN 0-86023-484-3

Mm Desc Text Davies, Goddard, Scott, Evans 1987 P.D. Days Pembroke Town Council

Pm Desc Text Peters, S, Mrs 1905 The History of Pembroke Dock

Pm Desc Text Thomas, R 1994 Survey of 19th and 20th Century ^Military Buildings of Pembrokeshire

Mm Record Form Thomas, R 1994 Disused Military Buildings Study Site No. ^064-030

OTHER SOURCES

PRN 26791 NAME ROYAL DOCKYARD PEMBROKE

TYPE Timber pond **PERIOD** Post-medieval

NGR SM95660369 COMMUNITY Pembroke Dock

CONDITION Intact **STATUS** *listed building LB 2* **FORM** Other Structure

SUMMARY

c1820, Dockyard, Timber Pond/Pickling Pond. 300'(91.5m) square, limestone dressed rubble walling on three sides, stone ramped access on E.S.East side. RJC.Thomas, 29.11.93.

DESCRIPTION

SOURCES Pm Desc Text 1993 Various Deserted Stations ISBN 0-905978-315

Pm Desc Text Cadw 1994 BSAHI-Pembroke Dock p.61

Pm Desc Text Carradice, P 1991 The Book of Pembroke Dock Barracuda Books, ISBN 0-86023-484-3

Mm Desc Text Davies, Goddard, Scott, Evans 1987 P.D. Days Pembroke Town Council

Pm Desc Text Peters, S, Mrs 1905 The History of Pembroke Dock

Pm Desc Text Thomas, R 1994 Survey of 19th and 20th Century ^Military Buildings of Pembrokeshire

Mm Record Form Thomas, R 1994 Disused Military Buildings Study Site

OTHER SOURCES

PRN 26792 NAME ROYAL DOCKYARD PEMBROKE

TYPE Military building PERIOD Modern

NGR SM95670376 COMMUNITY Pembroke Dock

CONDITION Intact **STATUS** *None recorded* **FORM** Building

SUMMARY

c1930, Harbour Facility. Tall single storey, six bay, steel framed, corrugated steel sheeting clad, saw tooth roof. Single 'dead light' corrugated PVC sheeting window per bay in east and west walls. Large sliding door in north wall permits rail access, and vehicular access. Southern bay is wider than the other five bays. RJC.Thomas, 29.11.93.

DESCRIPTION

SOURCES Pm Desc Text 1993 Various Deserted Stations ISBN 0-905978-315

Pm Desc Text Carradice, P 1991 The Book of Pembroke Dock Barracuda Books, ISBN 0-86023-484-3

Mm Desc Text Davies, Goddard, Scott, Evans 1987 P.D. Days Pembroke Town Council

Pm Desc Text Peters, S, Mrs 1905 The History of Pembroke Dock Pm Desc Text Thomas, R 1994 Survey of 19th and 20th Century ^Military Buildings of Pembrokeshire

Mm Record Form Thomas, R 1994 Disused Military Buildings Study Site No. ^064-032

OTHER SOURCES

PRN 26793 NAME ROYAL DOCKYARD PEMBROKE

TYPE Military building PERIOD Modern

NGR SM95640402 COMMUNITY Pembroke Dock

CONDITION Intact **STATUS** *None recorded* **FORM** Building

SUMMARY

Single storey, six bay, gabled slate roof. RJC. Thomas, 29.11.93.

DESCRIPTION

SOURCES Pm Desc Text 1993 Various Deserted Stations ISBN 0-905978-315

Pm Desc Text Carradice, P 1991 The Book of Pembroke Dock Barracuda Books, ISBN 0-86023-484-3

Mm Desc Text Davies, Goddard, Scott, Evans 1987 P.D. Days Pembroke Town Council

Pm Desc Text Peters, S, Mrs 1905 The History of Pembroke Dock

Pm Desc Text Thomas, R 1994 Survey of 19th and 20th Century ^Military Buildings of Pembrokeshire

Mm Record Form Thomas, R 1994 Disused Military Buildings Study Site No. ^064-033

OTHER SOURCES

PRN 26794 NAME ROYAL DOCKYARD PEMBROKE

TYPE Shed PERIOD Modern

NGR SM95740390 COMMUNITY Pembroke Dock

CONDITION Near Destroyed **STATUS** *None*

recorded FORM Building

SUMMARY

1939-45, Shed. Two bay section of a 'T2' hanger, steel framed corrugated sheeting clad, shallow gabled roof. Two doorwas in west wall, rather than a single large opening with six large sliding doors expected with the type. Structure totally re-clad in plastic coated sheeting. RJC.Thomas,

29.11.93. Building now demolished. Murphy, K 1997

DESCRIPTION

SOURCES Pm Desc Text 1993 Various Deserted Stations ISBN 0-905978-315

Pm Desc Text Carradice, P 1991 The Book of Pembroke Dock Barracuda Books, ISBN 0-86023-484-3

Mm Desc Text Davies, Goddard, Scott, Evans 1987 P.D. Days Pembroke

Town Council

Pm Desc Text Peters, S, Mrs 1905 The History of Pembroke Dock

Pm Desc Text Thomas, R 1994 Survey of 19th and 20th Century ^Military Buildings of Pembrokeshire

Mm Record Form Thomas, R 1994 Disused Military Buildings Study Site No. ^064-034

OTHER SOURCES

PRN 26795 NAME ROYAL DOCKYARD PEMBROKE

TYPE Military building PERIOD Modern

NGR SM95750386 COMMUNITY Pembroke Dock

CONDITION Intact STATUS None recorded FORM Building

SUMMARY

c1939, Harbour Facility, single storey, square plan. RJC.Thomas, 29.11.93.

DESCRIPTION

SOURCES Pm Desc Text 1993 Various Deserted Stations ISBN 0-905978-5

Pm Desc Text Carradice, P 1991 The Book of Pembroke Dock Barracuda Books, ISBN 0-86023-484-3

Mm Desc Text Davies, Goddard, Scott, Evans 1987 P.D. Days Pembroke Town Council

Pm Desc Text Peters, S, Mrs 1905 The History of Pembroke Dock

Pm Desc Text Thomas, R 1994 Survey of 19th and 20th Century ^Military Buildings of Pembrokeshire

Mm Record Form Thomas, R 1994 Disused Military Buildings Study Site No. ^064-035

OTHER SOURCES

PRN 26796 NAME ROYAL DOCKYARD PEMBROKE

TYPE Military building PERIOD Modern

NGR SM95640359 COMMUNITY Pembroke Dock

CONDITION Intact **STATUS** *None recorded* **FORM** Other Structure

SUMMARY

c1939-45, Harbour Facility. RJC. Thomas, 04.12.93.

DESCRIPTION

SOURCES Pm Desc Text 1993 Various Deserted Stations ISBN 0-905978-5

Pm Desc Text Carradice, P 1991 The Book of Pembroke Dock Barracuda Books, ISBN 0-86023-484-3

Mm Desc Text Davies, Goddard, Scott, Evans 1987 P.D. Days Pembroke Town Council

Pm Desc Text Peters, S, Mrs 1905 The History of Pembroke Dock

Pm Desc Text Thomas, R 1994 Survey of 19th and 20th Century ^Military Buildings of Pembrokeshire

Mm Record Form Thomas, R 1994 Disused Military Buildings Study Site No. ^064-036

OTHER SOURCES

PRN 26797 NAME ROYAL DOCKYARD PEMBROKE

TYPE Military building PERIOD Modern

NGR SM95600359 COMMUNITY Pembroke Dock

CONDITION Intact STATUS None recorded FORM Building

SUMMARY

c1930, Harbour Facility, present use Police Office/Main Gate. RJC.Thomas, 04.12.93.

DESCRIPTION

SOURCES Pm Desc Text 1993 Various Deserted Stations ISBN 0-905978-5

Pm Desc Text Carradice, P 1991 The Book of Pembroke Dock Barracuda Books, ISBN 0-86023-484-3

Mm Desc Text Davies, Goddard, Scott, Evans 1987 P.D. Days Pembroke Town Council

Pm Desc Text Peters, S, Mrs 1905 The History of Pembroke Dock

Pm Desc Text Thomas, R 1994 Survey of 19th and 20th Century ^Military Buildings of Pembrokeshire

Mm Record Form Thomas, R 1994 Disused Military Buildings Study Site No. ^064-037

OTHER SOURCES

PRN 26798 NAME ROYAL DOCKYARD PEMBROKE

TYPE Military building **PERIOD** Modern

NGR SM95610364 COMMUNITY Pembroke Dock

CONDITION STATUS *None recorded* **FORM** Building

SUMMARY

c1939-45, Harbour Facility. RJC. Thomas, 04.12.93.

DESCRIPTION

SOURCES Pm Desc Text 1993 Various Deserted Stations ISBN 0-905978-5

Pm Desc Text Carradice, P 1991 The Book of Pembroke Dock Barracuda Books, ISBN 0-86023-484-3

Mm Desc Text Davies, Goddard, Scott, Evans 1987 P.D. Days Pembroke Town Council

Pm Desc Text Peters, S, Mrs 1905 The History of Pembroke Dock

Pm Desc Text Thomas, R 1994 Survey of 19th and 20th Century ^Military Buildings of Pembrokeshire

Mm Record Form Thomas, R 1994 Disused Military Buildings Study Site No. ^064-038

OTHER SOURCES

PRN 26799 NAME ROYAL DOCKYARD PEMBROKE

TYPE Military building PERIOD Modern

NGR SM95700356 COMMUNITY Pembroke Dock

CONDITION Intact **STATUS** *None recorded* **FORM** Other Structure

SUMMARY

Dockyard. RJC. Thomas, 04.12.93.

DESCRIPTION

SOURCES Pm Desc Text 1993 Various Deserted Stations ISBN 0-905978-5

Pm Desc Text Carradice, P 1991 The Book of Pembroke Dock Barracuda Books, ISBN 0-86023-484-3

Mm Desc Text Davies, Goddard, Scott, Evans 1987 P.D. Days Pembroke Town Council

Pm Desc Text Peters, S, Mrs 1905 The History of Pembroke Dock

Pm Desc Text Thomas, R 1994 Survey of 19th and 20th Century ^Military Buildings of Pembrokeshire

Mm Record Form Thomas, R 1994 Disused Military Buildings Study Site No. ^064-039

OTHER SOURCES

PRN 27000 NAME ROYAL DOCKYARD PEMBROKE

TYPE Military building **PERIOD** Modern

NGR SM95720357 COMMUNITY Pembroke Dock

CONDITION Intact **STATUS** *None recorded* **FORM** Other Structure

SUMMARY

Dockyard. RJC. Thomas, 04.12.93.

DESCRIPTION

SOURCES Pm Desc Text 1993 Various Deserted Stations ISBN 0-905978-5

Pm Desc Text Carradice, P 1991 The Book of Pembroke Dock Barracuda Books, ISBN 0-86023-484-3

Mm Desc Text Davies, Goddard, Scott, Evans 1987 P.D. Days Pembroke Town Council

Pm Desc Text Peters, S, Mrs 1905 The History of Pembroke Dock

Pm Desc Text Thomas, R 1994 Survey of 19th and 20th Century ^Military Buildings of Pembrokeshire

Mm Record Form Thomas, R 1994 Disused Military Buildings Study Site No. ^064-040

OTHER SOURCES

PRN 28410 NAME ROYAL DOCKYARD PEMBROKE

TYPE Military building **PERIOD** Unknown

NGR SM95730356 COMMUNITY Pembroke Dock

CONDITION Intact **STATUS** *None recorded* **FORM** Other Structure

SUMMARY

Dockyard. RJC. Thomas, 04.12.93.

DESCRIPTION

SOURCES Pm Desc Text 1993 Various Deserted Stations ISBN 0-905978-315

Pm Desc Text Carradice, P 1991 The Book of Pembroke Dock Barracuda Books, ISBN 0-86023-484-3

Mm Desc Text Davies, Goddard, Scott, Evans 1987 P.D. Days Pembroke Town Council

Pm Desc Text Peters, S, Mrs 1905 The History of Pembroke Dock Pm Desc Text Thomas, R 1994 Survey of 19th and 20th Century Military Buildings of Pembrokeshire

Mm Record Form Thomas, R 1994 Disused Military Buildings Study Site No. ^064-041

OTHER SOURCES

PRN 28411 NAME ROYAL DOCKYARD PEMBROKE

TYPE Military building **PERIOD** Unknown

NGR SM95750355 COMMUNITY Pembroke Dock

CONDITION Intact **STATUS** *None recorded* **FORM** Other Structure

SUMMARY

Dockyard. RJC. Thomas, 04.12.93.

DESCRIPTION

SOURCES Pm Desc Text 1993 Various Deserted Stations ISBN 0-905978-315

Pm Desc Text Carradice, P 1991 The Book of Pembroke Dock Barracuda Books, ISBN 0-86023-484-3

Mm Desc Text Davies, Goddard, Scott, Evans 1987 P.D. Days Pembroke Town Council

Pm Desc Text Peters, S, Mrs 1905 The History of Pembroke Dock Pm Desc Text Thomas, R 1994 Survey of 19th and 20th Century Military Buildings of Pembrokeshire

Mm Record Form Thomas, R 1994 Disused Military Buildings Study Site No. ^064-042

OTHER SOURCES

PRN 28412 NAME ROYAL DOCKYARD PEMBROKE

TYPE Revetment PERIOD Modern

NGR SM95650387 COMMUNITY Pembroke Dock

CONDITION Intact **STATUS** *None recorded* **FORM** Other Structure

SUMMARY

c1914, Revettment, Retaining wall, now derelict. Concrete wall 50' (15.25m) in length, with sloping loft straight section of walling at each end angled at 45 degrees, set into earth bund. Formerly protected four round section 30' (9.15m) long fuel tanks. RJC.Thomas, 04.12.93.

DESCRIPTION

SOURCES Pm Desc Text 1993 Various Deserted Stations ISBN 0-905978-315

Pm Desc Text Carradice, P 1991 The Book of Pembroke Dock Barracuda Books, ISBN 0-86023-484-3

Mm Desc Text Davies, Goddard, Scott, Evans 1987 P.D. Days Pembroke Town Council

Pm Desc Text Peters, S, Mrs 1905 The History of Pembroke Dock Pm Desc Text Thomas, R 1994 Survey of 19th and 20th Century Military Buildings of Pembrokeshire

Mm Record Form Thomas, R 1994 Disused Military Buildings Study Site No. ^064-043

OTHER SOURCES

PRN 28413 NAME ROYAL DOCKYARD PEMBROKE

TYPE Revetment PERIOD Modern

NGR SM95640383 COMMUNITY Pembroke Dock

CONDITION Intact **STATUS** *None recorded* **FORM** Other Structure

SUMMARY

c1914, Revettment, Retaining wall, now derelict. Crescent shaped wall set into earth bund. Formerly protecting a 110' (33.5m) diameter fuel oil tank. RJC.Thomas, 05.12.93.

DESCRIPTION

SOURCES Pm Desc Text 1993 Various Deserted Stations ISBN 0-905978-315

Pm Desc Text Carradice, P 1991 The Book of Pembroke Dock Barracuda Books, ISBN 0-86023-484-3

Mm Desc Text Davies, Goddard, Scott, Evans 1987 P.D. Days Pembroke Town Council

Pm Desc Text Peters, S, Mrs 1905 The History of Pembroke Dock

Pm Desc Text Thomas, R 1994 Survey of 19th and 20th Century Military Buildings of Pembrokeshire

Mm Record Form Thomas, R 1994 Disused Military Buildings Study Site No. ^064-044

OTHER SOURCES

PRN 28414 NAME ROYAL DOCKYARD PEMBROKE

TYPE Revetment PERIOD Modern

NGR SM95630378 COMMUNITY Pembroke Dock

CONDITION Intact **STATUS** *None recorded* **FORM** Other Structure

SUMMARY

c1914, Revettment, Retaining wall, now derelict. Crescent shaped wall set into earth bund. Formerly protecting a 110' (33.5m) diameter fuel oil tank, which has since been demolished. RJC.Thomas, 05.12.93.

DESCRIPTION

SOURCES Pm Desc Text 1993 Various Deserted Stations ISBN 0-905978-315

Pm Desc Text Carradice, P 1991 The Book of Pembroke Dock Barracuda Books, ISBN 0-86023-484-3

Mm Desc Text Davies, Goddard, Scott, Evans 1987 P.D. Days Pembroke Town Council

Pm Desc Text Peters, S, Mrs 1905 The History of Pembroke Dock Pm Desc Text Thomas, R 1994 Survey of 19th and 20th Century Military Buildings of Pembrokeshire

Mm Record Form Thomas, R 1994 Disused Military Buildings Study Site No. ^064-045

OTHER SOURCES

PRN 28415 NAME ROYAL DOCKYARD PEMBROKE

TYPE Revetment PERIOD Modern

NGR SM95610373 COMMUNITY Pembroke Dock

CONDITION Intact **STATUS** *None recorded* **FORM** Other Structure

SUMMARY

c1914, Revettment, Retaining wall, now derelict. Crescent shaped wall set into earth bund. Formerly protecting a 110' (33.5m) diameter fuel oil tank, which has since been demolished. RJC.Thomas, 05.12.93.

DESCRIPTION

SOURCES Pm Desc Text 1993 Various Deserted Stations ISBN 0-905978-315

Pm Desc Text Carradice, P 1991 The Book of Pembroke Dock Barracuda Books, ISBN 0-86023-484-3

Mm Desc Text Davies, Goddard, Scott, Evans 1987 P.D. Days Pembroke Town Council

Pm Desc Text Peters, S, Mrs 1905 The History of Pembroke Dock Pm Desc Text Thomas, R 1994 Survey of 19th and 20th Century Military Buildings of Pembrokeshire Mm Record Form Thomas, R 1994 Disused Military Buildings Study Site No. ^064-046

OTHER SOURCES

PRN 28416 NAME ROYAL DOCKYARD PEMBROKE

TYPE Bund PERIOD Modern

NGR SM95590383 COMMUNITY Pembroke Dock

CONDITION Intact **STATUS** *None recorded* **FORM** Other Structure

SUMMARY

c1914, Bund/Oil Tank Farm, present use storage compound. Elongated 'U' shaped 15' (4.75m) high earth bank enclosing the site of three large oil fuel tanks and four small fuel tanks. North east flank is closed by a section of rampart of the "Seven Years War" period Pater Fort. Approximate area enclosed being some seven and a half acres. RJC.Thomas, 05.12.93.

DESCRIPTION

SOURCES Pm Desc Text 1993 Various Deserted Stations ISBN 0-905978-315

Pm Desc Text Carradice, P 1991 The Book of Pembroke Dock Barracuda Books, ISBN 0-86023-484-3

Mm Desc Text Davies, Goddard, Scott, Evans 1987 P.D. Days Pembroke Town Council

Pm Desc Text Peters, S, Mrs 1905 The History of Pembroke Dock Pm Desc Text Thomas, R 1994 Survey of 19th and 20th Century Military Buildings of Pembrokeshire

Mm Record Form Thomas, R 1994 Disused Military Buildings Study Site No. ^064-047

OTHER SOURCES

PRN 28417 NAME ROYAL DOCKYARD PEMBROKE

TYPE Military building PERIOD Modern

NGR SM95700381 COMMUNITY Pembroke Dock

CONDITION Intact STATUS None recorded FORM Building

SUMMARY

c1903, Dockyard. Single storey, brick built, gabled slate roof. RJC.Thomas, 05.12.93.

DESCRIPTION

SOURCES Pm Desc Text 1993 Various Deserted Stations ISBN 0-905978-315

Pm Desc Text Carradice, P 1991 The Book of Pembroke Dock Barracuda Books, ISBN 0-86023-484-3

Mm Desc Text Davies, Goddard, Scott, Evans 1987 P.D. Days Pembroke Town Council

Pm Desc Text Peters, S, Mrs 1905 The History of Pembroke Dock Pm Desc Text Thomas, R 1994 Survey of 19th and 20th Century Military Buildings of Pembrokeshire

Mm Record Form Thomas, R 1994 Disused Military Buildings Study Site No. ^064-048

OTHER SOURCES

PRN 28418 NAME ROYAL DOCKYARD PEMBROKE

TYPE Military building PERIOD Modern

NGR SM95700380 COMMUNITY Pembroke Dock

CONDITION Near Destroyed **STATUS** *None*

recorded FORM Building

SUMMARY

c1928, Port Facility. One and a half storey, brick built, four bay, rectangular plan, gabled corrugated sheeting roof. Doorway in each bay of west elevation, with three windows over apart from the northern bay. Roof continued over west elevation to form a canopy. RJC. Thomas, 05.12.93. Building now demolished. Murphy, K 1997

DESCRIPTION

SOURCES Pm Desc Text 1993 Various Deserted Stations ISBN 0-905978-315

Pm Desc Text Carradice, P 1991 The Book of Pembroke Dock Barracuda Books, ISBN 0-86023-484-3

Mm Desc Text Davies, Goddard, Scott, Evans 1987 P.D. Days Pembroke Town Council

Pm Desc Text Peters, S, Mrs 1905 The History of Pembroke Dock

Pm Desc Text Thomas, R 1994 Survey of 19th and 20th Century Military Buildings of Pembrokeshire

Mm Record Form Thomas, R 1994 Disused Military Buildings Study Site No. ^064-049

OTHER SOURCES

PRN 28419 NAME ROYAL DOCKYARD PEMBROKE

TYPE Military building PERIOD Modern

NGR SM95710386 COMMUNITY Pembroke Dock

CONDITION Near Destroyed **STATUS** *None*

recorded FORM Building

SUMMARY

c1903, Dockyard. Single storey, brick built, gabled slate roof, re-clad with corrugated sheeting. RJC.Thomas, 05.12.93. Building now demolished. Murphy, K 1997

DESCRIPTION

SOURCES Pm Desc Text 1993 Various Deserted Stations ISBN 0-905978-315

Pm Desc Text Carradice, P 1991 The Book of Pembroke Dock Barracuda Books, ISBN 0-86023-484-3

Mm Desc Text Davies, Goddard, Scott, Evans 1987 P.D. Days Pembroke Town Council

Pm Desc Text Peters, S, Mrs 1905 The History of Pembroke Dock

Pm Desc Text Thomas, R 1994 Survey of 19th and 20th Century Military Buildings of Pembrokeshire

Mm Record Form Thomas, R 1994 Disused Military Buildings Study Site No. ^064-050

OTHER SOURCES

PRN 28420 NAME ROYAL DOCKYARD PEMBROKE

TYPE Military building PERIOD Modern

NGR SM95720386 COMMUNITY Pembroke Dock

CONDITION Near Destroyed **STATUS** *None recorded* **FORM** Other Structure

SUMMARY

c1939, Port Facility. RJC.Thomas, 05.12.93. Building now demolished. Murphy, K 1997

DESCRIPTION

SOURCES Pm Desc Text 1993 Various Deserted Stations ISBN 0-905978-315

Pm Desc Text Carradice, P 1991 The Book of Pembroke Dock Barracuda Books, ISBN 0-86023-484-3

Mm Desc Text Davies, Goddard, Scott, Evans 1987 P.D. Days Pembroke Town Council

Pm Desc Text Peters, S, Mrs 1905 The History of Pembroke Dock Pm Desc Text Thomas, R 1994 Survey of 19th and 20th Century Military Buildings of Pembrokeshire

Mm Record Form Thomas, R 1994 Disused Military Buildings Study Site No. ^064-051

OTHER SOURCES

PRN 28421 NAME ROYAL DOCKYARD PEMBROKE

TYPE Military building **PERIOD** Modern

NGR SM95740386 COMMUNITY Pembroke Dock

CONDITION Intact **STATUS** *None recorded* **FORM** Other Structure

SUMMARY

c1939, Port Facility, Single storey. RJC. Thomas, 05.12.93.

DESCRIPTION

SOURCES Pm Desc Text 1993 Various Deserted Stations ISBN 0-905978-315

Pm Desc Text Carradice, P 1991 The Book of Pembroke Dock Barracuda Books, ISBN 0-86023-484-3

Mm Desc Text Davies, Goddard, Scott, Evans 1987 P.D. Days Pembroke Town Council

Pm Desc Text Peters, S, Mrs 1905 The History of Pembroke Dock Pm Desc Text Thomas, R 1994 Survey of 19th and 20th Century Military Buildings of Pembrokeshire

Mm Record Form Thomas, R 1994 Disused Military Buildings Study Site No. ^064-052

OTHER SOURCES

PRN 28422 NAME ROYAL DOCKYARD PEMBROKE

TYPE Military building PERIOD Modern

NGR SM95770384 COMMUNITY Pembroke Dock

CONDITION Near Intact STATUS None recorded FORM Building

SUMMARY

c1939, Port Facility, Single storey, timber framed, 'L' plan, corrugated zinc sheeting clad, gabled roof hut. RJC.Thomas, 05.12.93.

DESCRIPTION

SOURCES Pm Desc Text 1993 Various Deserted Stations ISBN 0-905978-315

Pm Desc Text Carradice, P 1991 The Book of Pembroke Dock Barracuda Books, ISBN 0-86023-484-3

Mm Desc Text Davies, Goddard, Scott, Evans 1987 P.D. Days Pembroke Town Council

Pm Desc Text Peters, S, Mrs 1905 The History of Pembroke Dock Pm Desc Text Thomas, R 1994 Survey of 19th and 20th Century Military

Buildings of Pembrokeshire Mm Record Form Thomas, R 1994 Disused Military Buildings Study Site No. ^064-053

OTHER SOURCES

PRN 28423 NAME ROYAL DOCKYARD PEMBROKE

TYPE Military building PERIOD Modern

NGR SM95700401 COMMUNITY Pembroke Dock

CONDITION Intact **STATUS** *None recorded* **FORM** Building

SUMMARY

c1928, Port Facility. Two storey, concrete built, square plan, with flat concrete roof. Small single storey annex built against east wall. RJC.Thomas, 05.12.93.

DESCRIPTION

SOURCES Pm Desc Text 1993 Various Deserted Stations ISBN 0-905978-315

Pm Desc Text Carradice, P 1991 The Book of Pembroke Dock Barracuda Books, ISBN 0-86023-484-3

Mm Desc Text Davies, Goddard, Scott, Evans 1987 P.D. Days Pembroke Town Council

Pm Desc Text Peters, S, Mrs 1905 The History of Pembroke Dock Pm Desc Text Thomas, R 1994 Survey of 19th and 20th Century Military Buildings of Pembrokeshire

Mm Record Form Thomas, R 1994 Disused Military Buildings Study Site No. ^064-054

OTHER SOURCES

PRN 28425 NAME ROYAL DOCKYARD PEMBROKE

TYPE Wall **PERIOD** Post-medieval

NGR SM95630354 COMMUNITY Pembroke Dock

CONDITION Damaged **STATUS** *None recorded* **FORM** Other Structure

SUMMARY

c1870, Dockyard. Fragmentary limestone wall enclosing the site of the former dockyard gas works. RJC.Thomas, 05.12.93.

DESCRIPTION

SOURCES Pm Desc Text 1993 Various Deserted Stations ISBN 0-905978-315

Pm Desc Text Carradice, P 1991 The Book of Pembroke Dock Barracuda Books, ISBN 0-86023-484-3

Mm Desc Text Davies, Goddard, Scott, Evans 1987 P.D. Days Pembroke Town Council

Pm Desc Text Peters, S, Mrs 1905 The History of Pembroke Dock

Pm Desc Text Thomas, R 1994 Survey of 19th and 20th Century Military Buildings of Pembrokeshire

Mm Record Form Thomas, R 1994 Disused Military Buildings Study Site No. ^064-056

OTHER SOURCES

PRN 28426 NAME ROYAL DOCKYARD PEMBROKE

TYPE Slipway PERIOD Post-medieval

NGR SM96120384 COMMUNITY Pembroke Dock

CONDITION Near Intact **STATUS** *None recorded* **FORM** Other Structure

SUMMARY

c1820-30, Dockyard Building Slip. Western retaining wall. Massive limestone block construction with granite capping. Centrally placed flight of limestone and granite steps descend to level of slip floor (since removed to build a dock). RJC.Thomas, 05.12.93.

DESCRIPTION

SOURCES Pm Desc Text 1993 Various Deserted Stations ISBN 0-905978-315

Pm Desc Text Carradice, P 1991 The Book of Pembroke Dock Barracuda Books, ISBN 0-86023-484-3

Mm Desc Text Davies, Goddard, Scott, Evans 1987 P.D. Days Pembroke Town Council

Pm Desc Text Peters, S, Mrs 1905 The History of Pembroke Dock Mm GP Thomas, R 1993

Pm Desc Text Thomas, R 1994 Survey of 19th and 20th Century Military

Buildings of Pembrokeshire Mm Record Form Thomas, R 1994 Disused Military Buildings Study Site No. ^064-057

OTHER SOURCES

PRN 28427 NAME RAF PEMBROKE DOCK

TYPE Flying boat station **PERIOD** Modern

NGR SM96200365 COMMUNITY Pembroke Dock

CONDITION Damaged, various **STATUS** *None recorded* **FORM** Other Structure

SUMMARY

Pembroke Dock was transferred to the Air MInistry from the Admiralty in 1930 and to begin with there were no hangars, sheds or slipways to accommodate the first flying boats based there. By 1934 hangars and slipways had been constructed and adapted for use by flying boats. From the start of the war Pembroke Dock was part of Coastal Command and the new short 'Sunderland' flying boats were introduced here. Their main role was submarine hunting at which they were by all accounts very successful. In addition they played an important part in D-day, keeping the English channel free of enemy U-boats and protecting the invasion fleet. Whilst the Air Ministry made use of many of the existing naval dockyard buildings those structures that were constructed specifically to accommodate the airforce include a pair of 'B' type hangars, which have recently been restored, a T2 hangar, a jetty and breakwater to shelter the launches used to ferry aircrew to and from the flying boats moored in the haven. These structures relate to the RAF's use of the site and are still intact in 2011, other elements such as the slipways for the flying boats have been lost in the construction for the ferry terminal. A Pyper 2011. On the 1944 Air Ministry map (No. 2710.44) the flying boat base consists of Site No 1 which includes the former dockyard itself, with slipways and technical buildings. Site No 1 lies to the west of Commercial road, to the south divided by Fort road and including the area occupied by the Hospital. In addition there are dispersed sites; Nos. 2, 3, 4, and 5 and additional requisitioned properties. A. Pyper 2013.

DESCRIPTION

c1930-59, RAF, Coastal Command Station, present use storage and residential. RAF Flying Boat Base opened in 1930 reusing many of the

former Royal Dockyard buildings. Barracks and officers mess built in neogeorgian style, two 'B' type hangers. RJC.Thomas, 24.01.92.

SOURCES Pm Desc Text Evans, J 1985 Flying Boat Haven Aviation and Maritime Research, ISBN 0-9510411-0-X

Pm Desc Text Smith, DJ 1981 Action Stations 3 Patrick Stephens Limited, ISBN 0-85059-485-5

Pm Desc Text Smith, DJ 1989 Britains Military Airfields 1939-45 Patrick Stephens Limited, ISBN 1-85260-038-1

Mm GP Thomas, R 1993

Pm Desc Text Thomas, R 1994 Survey of 19th and 20th Century Military Buildings of Pembrokeshire

Mm Record Form Thomas, R 1994 Disused Military Buildings Study Site No. ^065-000

OTHER SOURCES

Book Jones, Ivor 2007 Airfields and Landing Grounds of Wales: West Book David J Smith 1981 Action Stations 3. Military airfields of Wales and the North-West

Report Pyper, A 2012 Twentieth century military sites: Airfields Report RJC Thomas 1994 Survey of 19th and 20th C Military Buildings of Pembrokeshire

Plan Air Ministry 1944 Pembroke Dock Record Site Plan DWG No 2710.44 Plan Air Ministry 1944 Pembroke Dock Record Site Plan DWG No. 2709.44

PRN 28428 NAME RAF PEMBROKE DOCK

TYPE Hangar PERIOD Modern

NGR SM96110368 COMMUNITY Pembroke Dock

CONDITION Intact, Restored **STATUS** *listed building 14387*

II FORM Other Structure

SUMMARY

Aircraft Hangar built c1934 for the seaplane station at Pembroke Dock. 'B' Type hangar with flat roofed annexes, located on the north, west and south wall. Roof has a saw tooth design. Six, full height, roller doors along the east elevation. In 2011 the hangar has recently been restored. It is now in use by an agricultural feed company. A Pyper 2012.

DESCRIPTION

c1934, Aircraft Shed/Hanger, now used as cold storage warehouse. 'B'

type hanger, steel framed, re-inforced concrete, seven bay 'saw tooth' roof arranged 1/2-1-1-1-1-1-1-1/2, six large steel rolling doors in east wall. Flat roofed annexes against north, west and south walls. RJC.Thomas, 05.12.93.

SOURCES Pm Desc Text Cadw 1994 BSAHI-Pembroke Dock p.54 Pm Desc Text Evans,J 1985 Flying Boat Haven Aviation and Maritime Record, ISBN 0-9510411-0-X

Mm GP Murphy, K 1997 DAT97-22-15

Mm GP Murphy, K 1997 One colour slide GP slide file

Pm Desc Text Smith, DJ 1981 Action Stations 3 Patrick Stephens Limited, ISBN 0-85059-485-5

Pm Desc Text Smith, DJ 1989 Britains Military Airfields 1939-45 Patrick Stephens Limited, ISBN 1-85260-038-1

Mm GP Thomas, R 1993

Pm Desc Text Thomas, R 1994 Survey of 19th and 20th Century Military Buildings of Pembrokeshire

Mm Record Form Thomas, R 1994 Disused Military Buildings Study Site No. ^065-001

OTHER SOURCES

Documents Many 2004 Western Hangar, The Royal Dockyard, Pembroke Dock, refurbishment

Book Jones, Ivor 2007 Airfields and Landing Grounds of Wales: West Report Pyper, A 2012 Twentieth century military sites: Airfields

PRN 28429 NAME RAF PEMBROKE DOCK

TYPE Hangar PERIOD Modern

NGR SM96290363 COMMUNITY Pembroke Dock

CONDITION Near Intact, Restored **STATUS** *listed building* 14388 *II* **FORM** Building

SUMMARY

Aircraft Hangar built in 1934 for the seaplane station at Pembroke Dock. 'B' Type hangar with annexes, one concrete 2 storey with flate roof and one brick two storey with pitched slate roof, located on the north wall. Roof has a saw tooth design. Six, full height, roller doors along the west elevation. A small doorway on the east elevation has the date 1934 above it. In 2011 the hangar (except the brick annexe on the north side) has recently been restored. It is now in use by a steel fabricating company. A Pyper 2012.

DESCRIPTION

1934, Aircraft Shed/Hanger, present use warehouse. 'B' type hanger, steel framed, re-inforced concrete, seven bay 'saw tooth' roof arranged 1/2-1-1-1-1-1-1-1/2. Originally only three bays in length, arranged 1/2-1-1-1/2. Annexes against north elevation, the western most being a large brick built two storey, gabled slate roof structure. Six large roller doors close west wall. Date over doorway in south wall at south east corner. RJC.Thomas, 05.12.93.

SOURCES Pm Desc Text Cadw 1994 BSAHI-Pembroke Dock p.55 Pm Desc Text Evans,J 1985 Flying Boat Haven Aviation and Maritime Record, ISBN 0-85059-485-5

Pm Desc Text Smith, DJ 1981 Action Stations 3 Patrick Stephens Limited, ISBN 0-85059-485-5

Pm Desc Text Smith, DJ 1989 Britains Military Airfields 1939-45 Patrick Stephens Limited, ISBN 1-85260-038-1

Mm GP Thomas, R 1993

Pm Desc Text Thomas, R 1994 Survey of 19th and 20th Century Military Buildings of Pembrokeshire

Mm Record Form Thomas, R 1994 Disused Military Buildings Study Site No. 065-002

OTHER SOURCES

Book Jones, Ivor 2007 Airfields and Landing Grounds of Wales: West Report Pyper, A 2012 Twentieth century military sites: Airfields

PRN 28430 NAME RAF PEMBROKE DOCK

TYPE Workshop PERIOD Modern

NGR SM96130373 COMMUNITY Pembroke Dock

CONDITION Near Intact **STATUS** *None recorded* **FORM** Building

SUMMARY

Pre-second World War Workshop located to the north of the seaplane hangars at Pembroke Dock. Single storey 5 bay red brick building with a gablet above the hipped slate roof, built against an earlier brick building. Each bay has brick piers and within each bay are large metal framed windows. Centre bay at the front is open and extensions have been added on the northwest and eastern gable. In 2011 the building was in workshop use. A Pyper 2012.

DESCRIPTION

1935, Main Workshop, now a fabrication workshop. Single storey, brick built, five bay, with recesed panels with windows between brick piers. Hipped slate roof. Built against a two storey, brick built six bay Royal Dockyard building which functioned as part of the workshop. RJC.Thomas, 05.12.93.

SOURCES Pm Desc Text Evans, J 1985 Flying Boat Haven Aviation and Maritime Record, ISBN 0-85059-485-5

Pm Desc Text Smith, DJ 1981 Action Stations 3 Patrick Stephens Limited, ISBN 0-85059-485-5

Pm Desc Text Smith, DJ 1989 Britains Military Airfields 1939-45 Patrick Stephens Limited, ISBN 1-85260-038-1

Mm GP Thomas, R 1993

Pm Desc Text Thomas, R 1994 Survey of 19th and 20th Century Military Buildings of Pembrokeshire

Mm Record Form Thomas, R 1994 Disused Military Buildings Study Site No. 065-003

OTHER SOURCES

Report Pyper, A 2012 Twentieth century military sites: Airfields

PRN 28431 NAME RAF PEMBROKE DOCK

TYPE Military building PERIOD Modern

NGR SM96070375 COMMUNITY Pembroke Dock

CONDITION Near Intact **STATUS** *None recorded* **FORM** Building

SUMMARY

Post 1944, Hut, single storey, 12 bay, timber framed, timber clad, corrugated zinc sheeting gabled roof. Standard steel windows, one per bay in north wall. This structure is not part of the original layout and does not appear on the site map dated 27 October 1944. RJC.Thomas, 05.12.93.

DESCRIPTION

SOURCES Pm Desc Text Evans, J 1985 Flying Boat Haven Aviation and Maritime Record, ISBN 0-85059-485-5

Pm Desc Text Smith, DJ 1981 Action Stations 3 Patrick Stephens Limited, ISBN 0-85059-485-5

Pm Desc Text Smith, DJ 1989 Britains Military Airfields 1939-45 Patrick Stephens Limited, ISBN 1-85260-038-1

Mm GP Thomas, R 1993

Pm Desc Text Thomas, R 1994 Survey of 19th and 20th Century Military Buildings of Pembrokeshire

Mm Record Form Thomas, R 1994 Disused Military Buildings Study Site No. 065-004

OTHER SOURCES

PRN 28432 NAME RAF PEMBROKE DOCK

TYPE Shop PERIOD Modern

NGR SM96040354 COMMUNITY Pembroke Dock

CONDITION Near Intact **STATUS** *None recorded* **FORM** Building

SUMMARY

c1930, Taylors Shop, Single storey, rendered brick rectangular plan, hipped slate roof. RJC.Thomas, 05.12.93.

DESCRIPTION

SOURCES Pm Desc Text Evans, J 1985 Flying Boat Haven Aviation and Maritime Record, ISBN 0-85059-485-5

Pm Desc Text Smith, DJ 1981 Action Stations 3 Patrick Stephens Limited, ISBN 0-85059-485-5

Pm Desc Text Smith, DJ 1989 Britains Military Airfields 1939-45 Patrick Stephens Limited, ISBN 1-85260-038-1

Mm GP Thomas, R 1993

Pm Desc Text Thomas, R 1994 Survey of 19th and 20th Century Military Buildings of Pembrokeshire

Mm Record Form Thomas, R 1994 Disused Military Buildings Study Site No. 065-005

OTHER SOURCES

PRN 28433 NAME RAF PEMBROKE DOCK

TYPE Jetty PERIOD Modern

NGR SM96040397 COMMUNITY Pembroke Dock

CONDITION Near Intact, Damaged **STATUS** *None* recorded **FORM** Other Structure

SUMMARY

A reinforced concrete jetty of four spans projecting out into the Haven. At the end is the remains of a brick building and a searchlight. Concrete steps descend to the water. In 2012 the brick building has lost its roof and the metal window frames are displaced and dangling. A Pyper 2012.

DESCRIPTION

c1935, Jetty/Pier, re-inforced concrete jetty. RJC.Thomas, 05.12.93.

SOURCES Pm Desc Text Evans, J 1985 Flying Boat Haven Aviation and Maritime Record, ISBN 0-85059-485-5

Pm Desc Text Smith, DJ 1981 Action Stations 3 Patrick Stephens Limited, ISBN 0-85059-485-5

Pm Desc Text Smith, DJ 1989 Britains Military Airfields 1939-45 Patrick Stephens Limited, ISBN 1-85260-038-1

Mm GP Thomas, R 1993

Pm Desc Text Thomas, R 1994 Survey of 19th and 20th Century Military Buildings of Pembrokeshire

Mm Record Form Thomas, R 1994 Disused Military Buildings Study Site No. 065-006

OTHER SOURCES

Report Pyper, A 2012 Twentieth century military sites: Airfields

PRN 28434 NAME RAF PEMBROKE DOCK

TYPE Squash court PERIOD Modern

NGR SM96250346 COMMUNITY Pembroke Dock

CONDITION Near Intact **STATUS** *None recorded* **FORM** Building

SUMMARY

c1935, Squash Court, now derelict. One and a half storey, brick built, rectangular plan. Flat concrete roof with brick parapet, gabled glass skylight located in roof over court. Internally, timber viewing gallery against east wall. RJC.Thomas, 05.12.93.

DESCRIPTION

SOURCES Pm Desc Text Evans, J 1985 Flying Boat Haven Aviation and Maritime Record, ISBN 0-85059-485-5

Pm Desc Text Smith, DJ 1981 Action Stations 3 Patrick Stephens Limited, ISBN 0-85059-485-5

Pm Desc Text Smith, DJ 1989 Britains Military Airfields 1939-45 Patrick Stephens Limited, ISBN 1-85260-038-1

Mm GP Thomas, R 1993

Pm Desc Text Thomas, R 1994 Survey of 19th and 20th Century Military Buildings of Pembrokeshire

Mm Record Form Thomas, R 1994 Disused Military Buildings Study Site No. 065-007

OTHER SOURCES

PRN 28435 NAME RAF PEMBROKE DOCK

TYPE Mess PERIOD Modern

NGR SM95920359 COMMUNITY Pembroke Dock

CONDITION Destroyed **STATUS** *None recorded* **FORM** Building

SUMMARY

c1933, Other Ranks Dining Room, now demolished. Single storey, 'H' plan, brick built, gabled roofs. Rear ranges have been demolished. RJC. Thomas, 05.12.93. Building now demolished. Murphy, K 1997

DESCRIPTION

SOURCES Pm Desc Text Evans, J 1985 Flying Boat Haven Aviation and Maritime Record, ISBN 0-85059-485-5

Pm Desc Text Smith, DJ 1981 Action Stations 3 Patrick Stephens Limited, ISBN 0-85059-485-5

Pm Desc Text Smith, DJ 1989 Britains Military Airfields 1939-45 Patrick Stephens Limited, ISBN 1-85260-038-1

Mm GP Thomas, R 1993

Pm Desc Text Thomas, R 1994 Survey of 19th and 20th Century Military Buildings of Pembrokeshire

Mm Record Form Thomas, R 1994 Disused Military Buildings Study Site No. 065-008

OTHER SOURCES

PRN 28436 NAME RAF PEMBROKE DOCK

TYPE Storehouse PERIOD Modern

NGR SM95670358 COMMUNITY Pembroke Dock

CONDITION Destroyed STATUS None recorded FORM Building

SUMMARY

c1943, Air Ministry Works Department, Store. Single storey, two bay, curved asbestos hut. RJC.Thomas, 04.12.93.

DESCRIPTION

SOURCES Pm Desc Text 1993 Various Deserted Stations, ISBN 0-905978-315

Pm Desc Text Carradice, P 1991 The Book of Pembroke Dock Barracuda Books, ISBN 0-86023-484-3

Mm Desc Text Davies, Goddard, Scott, Evans 1987 P.D. Days Pembroke Town Council

Pm desc Text Peters, S, Mrs 1905 The History of Pembroke Dock Pm Desc Text Thomas, R 1994 Survey of 19th and 20th Century Military Buildings of Pembrokeshire

Mm Record Form Thomas, R 1994 Disused Military Buildings Study Site No. 065-009

OTHER SOURCES

PRN 28437 NAME RAF PEMBROKE DOCK

TYPE Engine shed **PERIOD** Modern

NGR SM95670360 COMMUNITY Pembroke Dock

CONDITION Intact STATUS None recorded FORM Building

SUMMARY

c1939-45, Engine/Locomotive Shed. One and a half storey, permanent brick construction, three bay, corrugated asbestos gabled roof. Small flat roofed annex and chimney flue against south west gable are secondary features, originally the gable had a pair of large double doors. Large double doors in the north east gable. RJC.Thomas, 04.12.93.

DESCRIPTION

SOURCES Pm Desc Text 1993 Various Deserted Stations ISBN, 0-905978-315

Pm Desc Text Carradice, P 1991 The Book of Pembroke Dock Barracuda Books, ISBN 0-86023-484-3

Mm Desc Text Davies, Goddard, Scott, Evans 1987 P.D. Days Pembroke Town Council

Pm Desc Text Peters, S, Mrs 1905 The History of Pembroke Dock Pm Desc Text Thomas, R 1994 Survey of 19th and 20th Century Military Buildings of Pembrokeshire

Mm Record Form Thomas, R 1994 Disused Military Buildings Study Site No. 065-010

OTHER SOURCES

PRN 28438 NAME RAF PEMBROKE DOCK

TYPE Dock PERIOD Modern

NGR SM95910395 COMMUNITY Pembroke Dock

CONDITION Intact STATUS listed building LB 2 FORM Other

Structure

SUMMARY

c1935, Western Camber, present use boat camber. Limestone walled dock with secondary concrete pile landing stages and a concrete filled sandbag construction brakwater c1939. Built within the former No.3 slip of the Royal Dockyard, approximately a third of which was infilled during construction. RJC.Thomas, 05.12.93.

DESCRIPTION

SOURCES Pm Desc Text Evans, J 1985 Flying Boat Haven Aviation and Maritime Record, ISBN 0-85059-485-5

Pm Desc Text Smith, DJ 1981 Action Stations 3 Patrick Stephens Limited, ISBN 0-85059-485-5

Pm Desc Text Smith, DJ 1989 Britains Military Airfields 1939-45 Patrick Stephens Limited, ISBN 1-85260-038-1 Mm GP Thomas, R 1993

Pm Desc Text Thomas, R 1994 Survey of 19th and 20th Century Military Buildings of Pembrokeshire

Mm Record Form Thomas, R 1994 Disused Military Buildings Study Site No. 065-011

OTHER SOURCES

PRN 28439 NAME RAF PEMBROKE DOCK

TYPE Shed PERIOD Modern

NGR SM95940388 COMMUNITY Pembroke Dock

CONDITION Intact **STATUS** *None recorded* **FORM** Building

SUMMARY

c1935, Marine craft repair shed, boat shed. Large single storey, steel framed, corrugated zinc sheeting, gabled mansard roof with large glazed panel in ridge. Doorway in south wall, large doorway in north wall. Whole structure stradles No.4 slipway. RJC.Thomas, 05.12.93.

DESCRIPTION

SOURCES Pm Desc Text Evans, J 1985 Flying Boat Haven Aviation and Maritime Record, ISBN 0-85059-485-5

Pm Desc Text Smith, DJ 1981 Action Stations 3 Patrick Stephens Limited, ISBN 0-85059-485-5

Pm Desc Text Smith, DJ 1989 Britains Military Airfields 1939-45 Patrick Stephens Limited, ISBN 1-85260-038-1

Mm Record Form Thomas, R 1994 Disused Military Buildings Study Site No. 065-012

Pm Desc Text Thomas, R 1994 Survey of 19th and 20th Century Military Buildings of Pembrokeshire

OTHER SOURCES

PRN 28440 NAME RAF PEMBROKE DOCK

TYPE Institute PERIOD Modern

NGR SM95950369 COMMUNITY Pembroke Dock

CONDITION Near Intact **STATUS** *None recorded* **FORM** Other

Structure

SUMMARY

c1934, Institute, present use workshop. Two storey, brick built, neoclassical style, gabled slate roof. Central six bay two storey range, flanked north and south by three bay single storey pavilions, southern pavilion retains original hipped slate roof, northern pavilion has a secondary gabled roof. Three rear single storey service ranges form a courtyard behind the central range. RJC.Thomas, 05.12.93.

DESCRIPTION

SOURCES Pm Desc Text Evans, J 1985 Flying Boat Haven Aviation and Maritime Record, ISBN 0-85059-485-5

Pm Desc Text Smith, DJ 1981 Action Stations 3 Patrick Stephens Limited, ISBN 0-85059-485-5

Pm Desc Text Smith, DJ 1989 Britains Military Airfields 1939-45 Patrick Stephens Limited, ISBN 1-85260-038-1

Mm GP Thomas, R 1993

Pm Desc Text Thomas, R 1994 Survey of 19th and 20th Century Military Buildings of Pembrokeshire

Mm Record Form Thomas, R 1994 Disused Military Buildings Study Site No. 065-013

OTHER SOURCES

PRN 28441 NAME RAF PEMBROKE DOCK

TYPE Hangar PERIOD Modern

NGR SM95750370 COMMUNITY Pembroke Dock

CONDITION Intact. Near Intact. **STATUS** *None*

recorded FORM Building

SUMMARY

A single T2 Hangar at Pembroke Dock. As described by RJC Thomas. Reclad in its entirety, A Pyper 2012.

DESCRIPTION

c1944, Aircraft Shed/Hanger. 'T2' single storey, steel framed, 120' 10" X 239' 7" (36.85 X 73.0 7m). 23 bay, corrugated steel sheeting, gabled roof, approx 39' (11.89m). Fromer aircraft doorway in north wall re-clad

and reduced in size. External appearance totally altered. RJC.Thomas, 04.12.93.; 2000.07.24/DAT/RJ

SOURCES Pm Desc Text Evans, J 1985 Flying Boat Haven Aviation and Maritime Record, ISBN 0-9510411-0-X

Pm Desc Text Smith, DJ 1981 Action Stations 3 Patrick Stephens Limited, ISBN 0-85059-485-5

Pm Desc Text Smith, DJ 1989 Britains Military Airfields 1939-45 Patrick Stephes Limited, ISBN 1-85260-038-1

Mm Record Form Thomas, R 1994 Disused Military Buildings Study Site No. ^065-014

Pm Desc Text Thomas, R 1994 Survey of 19th and 20th Century Military Buildings of Pembrokeshire

OTHER SOURCES

Report Pyper, A 2012 Twentieth century military sites: Airfields

PRN 28442 NAME RAF PEMBROKE DOCK; AFTON COURT NOS 1-6

TYPE Barracks PERIOD Modern

NGR SM95970361 COMMUNITY Pembroke Dock

CONDITION Intact **STATUS** *None recorded* **FORM** Building

SUMMARY

1933, Other Ranks Barrack Block, present use flats. Two storey, seven bay, brick built, gabled roof with central pendiment. Three bays under pediment project forward. Two storey, service range with hipped slate roof to rear of central bays. Brick courses project at corners to form quoins. Main elevation faces east. RJC.Thomas, 05.12.93.

DESCRIPTION

SOURCES Pm Desc Text Evans, J 1985 Flying Boat Haven Aviation and Maritime Record, ISBN 0-9510411-0-X

Pm Desc Text Smith, DJ 1981 Action Stations 3 Patrick Stephens Limited, ISBN 0-85059-485-5

Pm Desc Text Smith, DJ 1989 Britains Military Airfields 1939-45 Patrick Stephes Limited, ISBN 1-85260-038-1

Mm GP Thomas, R 1992

Pm Desc Text Thomas, R 1994 Survey of 19th and 20th Century Military Buildings of Pembrokeshire

Mm Record Form Thomas, R 1994 Disused Military Buildings Study Site No. ^065-015

OTHER SOURCES

PRN 28443 NAME RAF PEMBROKE DOCK; BENTON COURT NOS 1-6

TYPE Barracks PERIOD Modern

NGR SM95930362 COMMUNITY Pembroke Dock

CONDITION Near Destroyed **STATUS** *None*

recorded FORM Building

SUMMARY

1933, Other Ranks Barrack Block, present use flats. Two storey, seven bay, brick built, gabled roof with central pendiment. Three bays under pediment project forward. Two storey, service range with hipped slate roof to rear of central bays. Brick courses project at corners to form quoins. Main elevation faces west. RJC.Thomas, 05.12.93. Building now demolished. Murphy, K 1997

DESCRIPTION

SOURCES Pm Desc Text Evans, J 1985 Flying Boat Haven Aviation and Maritime Record, ISBN 0-9510411-0-X

Pm Desc Text Smith, DJ 1981 Action Stations 3 Patrick Stephens Limited, ISBN 0-85059-485-5

Pm Desc Text Smith, DJ 1989 Britains Military Airfields 1939-45 Patrick Stephens Limited, ISBN 1-85260-038-1

Mm Record Form Thomas, R 1994 Disused Military Buildings Study Site No. ^065-016

Pm Desc Text Thomas, R 1994 Survey of 19th and 20th Century Military Buildings of Pembrokeshire

OTHER SOURCES

PRN 28444 NAME RAF PEMBROKE DOCK; CANTON COURT NOS 1-6

TYPE Barracks PERIOD Modern

NGR SM95890363 COMMUNITY Pembroke Dock

CONDITION Near Destroyed **STATUS** *None*

recorded FORM Building

SUMMARY

1933, Other Ranks Barrack Block, present use flats. Two storey, seven bay, brick built, gabled roof with central pendiment. Three bays under pediment project forward. Two storey, service range with hipped slate roof to rear of central bays. Brick courses project at corners to form quoins. Main elevation faces east. RJC.Thomas, 05.12.93. Building now demolished. Murphy, K 1997

DESCRIPTION

SOURCES Pm Desc Text Evans, J 1985 Flying Boat Haven Aviation and Maritime Record, ISBN 0-9510411-0-X

Pm Desc Text Smith, DJ 1981 Action Stations 3 Patrick Stephens Limited, ISBN 0-85059-485-5

Pm Desc Text Smith, DJ 1989 Britains Military Airfields 1939-45 Patrick Stephens Limited, ISBN 1-85260-038-1

Mm Record Form Thomas, R 1994 Disused Military Buildings Study Site No. ^065-017

Pm Desc Text Thomas, R 1994 Survey of 19th and 20th Century Military Buildings of Pembrokeshire

OTHER SOURCES

PRN 28445 NAME RAF PEMBROKE DOCK; DAYTON COURT NOS 1-6

TYPE Barracks PERIOD Modern

NGR SM95850364 COMMUNITY Pembroke Dock

CONDITION Near Destroyed **STATUS** *None*

recorded FORM Building

SUMMARY

1933, Other Ranks Barrack Block, present use flats. Two storey, seven bay, brick built, gabled roof with central pediment. Three bays under pediment project forward. Two storey, service range with hipped slate roof to rear of central bays. Brick courses project at corners to form quoins. Main elevation faces west. RJC.Thomas, 05.12.93. Building now demolished. Murphy, K 1997

DESCRIPTION

SOURCES Pm Desc Text Evans, J 1985 Flying Boat Haven Aviation and Maritime Record, ISBN 0-9510411-0-X

Pm Desc Text Smith, DJ 1981 Action Stations 3 Patrick Stephens Limited, ISBN 0-85059-485-5

Pm Desc Text Smith, DJ 1989 Britains Military Airfields 1939-45 Patrick Stephens Limited, ISBN 1-85260-038-1

Mm Record Form Thomas, R 1994 Disused Military Buildings Study Site No. ^065-018

Pm Desc Text Thomas, R 1994 Survey of 19th and 20th Century Military Buildings of Pembrokeshire

OTHER SOURCES

PRN 28446 NAME RAF PEMBROKE DOCK; EATON COURT NOS 1-6

TYPE Barracks PERIOD Modern

NGR SM95820365 COMMUNITY Pembroke Dock

CONDITION Near Destroyed **STATUS** *None*

recorded FORM Building

SUMMARY

1933, Other Ranks Barrack Block, present use flats. Two storey, seven bay, brick built, gabled roof with central pediment. Three bays under pediment project forward. Two storey, service range with hipped slate roof to rear of central bays. Brick courses project at corners to form quoins. Main elevation faces east RJC.Thomas, 05.12.93. Building now demolished. Murphy, K 1997

DESCRIPTION

SOURCES Pm Desc Text Evans, J 1985 Flying Boat Haven Aviation and Maritime Record, ISBN 0-9510411-0-X

Pm Desc Text Smith, DJ 1981 Action Stations 3 Patrick Stephens Limited, ISBN 0-85059-485-5

Pm Desc Text Smith, DJ 1989 Britains Military Airfields 1939-45 Patrick Stephens Limited, ISBN 1-85260-038-1

Mm Record Form Thomas, R 1994 Disused Military Buildings Study Site

No. ^065-019

Pm Desc Text Thomas, R 1994 Survey of 19th and 20th Century Military Buildings of Pembrokeshire

OTHER SOURCES

PRN 28447 NAME RAF PEMBROKE DOCK; FILTON COURT NOS 1-10

TYPE Barracks PERIOD Modern

NGR SM95810361 COMMUNITY Pembroke Dock

CONDITION Intact **STATUS** *None recorded* **FORM** Building

SUMMARY

1933, Other Ranks Barrack Block, present use flats. Two storey, nine bay, brick built, gabled slate roof pediment to main elevation. Neo-clasical style. Pediment located over projecting central three bays. Two storey, two bay service range under hipped slate roof set centrally at the rear. Main elevation faces east. RJC.Thomas, 05.12.93.

DESCRIPTION

SOURCES Pm Desc Text Evans, J 1985 Flying Boat Haven Aviation and Maritime Record, ISBN 0-9510411-0-X

Pm Desc Text Smith, DJ 1981 Action Stations 3 Patrick Stephens Limited, ISBN 0-85059-485-5

Pm Desc Text Smith, DJ 1989 Britains Military Airfields 1939-45 Patrick Stephens Limited, ISBN 1-85260-038-1

Mm GP Thomas, R 1993

Pm Desc Text Thomas, R 1994 Survey of 19th and 20th Century Military Buildings of Pembrokeshire

Mm Record Form Thomas, R 1994 Disused Military Buildings Study Site No. ^065-020

OTHER SOURCES

PRN 28448 NAME RAF PEMBROKE DOCK; GORTON COURT NOS 1-10

TYPE Barracks PERIOD Modern

NGR SM95780362 COMMUNITY Pembroke Dock

CONDITION Intact **STATUS** *None recorded* **FORM** Building

SUMMARY

1933, Other Ranks Barrack Block, present use flats. Two storey, nine bay, brick built, gabled slate roof pediment to main elevation. Neo-clasical style. Pediment located over projecting central three bays. Two storey, two bay service range under hipped slate roof set centrally at the rear. Main elevation faces west. RJC.Thomas, 05.12.93.

DESCRIPTION

SOURCES Pm Desc Text Evans, J 1985 Flying Boat Haven Aviation and Maritime Record, ISBN 0-9510411-0-X

Pm Desc Text Smith, DJ 1981 Action Stations 3 Patrick Stephens Limited, ISBN 0-85059-485-5

Pm Desc Text Smith, DJ 1989 Britains Military Airfields 1939-45 Patrick Stephens Limited, ISBN 1-85260-038-1

Mm Record Form Thomas, R 1994 Disused Military Buildings Study Site No. ^065-021

Pm Desc Text Thomas, R 1994 Survey of 19th and 20th Century Military Buildings of Pembrokeshire

OTHER SOURCES

PRN 28449 NAME RAF PEMBROKE DOCK; SOUTHAMPTON ROW NO 1

TYPE Quarters PERIOD Modern

NGR SM95940337 COMMUNITY Pembroke Dock

CONDITION Intact **STATUS** *None recorded* **FORM** Building

SUMMARY

c1935, Flying Boat Base, Officers House, present use domestic residence. RJC.Thomas, 14.12.93.

DESCRIPTION

SOURCES Pm Desc Text Evans, J 1985 Flying Boat Haven Aviation and Maritime Record, ISBN 0-9510411-0-X

Pm Desc Text Smith, DJ 1981 Action Stations 3 Patrick Stephens Limited, ISBN 0-85059-485-5

Pm Desc Text Smith, DJ 1989 Britains Military Airfields 1939-45 Patrick Stephens Limited, ISBN 1-85260-038-1

Mm GP Thomas, R 1993

Pm Desc Text Thomas, R 1994 Survey of 19th and 20th Century Military Buildings of Pembrokeshire

Mm Record Form Thomas, R 1994 Disused Military Buildings Study Site No. ^065-022

OTHER SOURCES

PRN 28450 NAME RAF PEMBROKE DOCK; SOUTHAMPTON ROW NO 3

TYPE Quarters PERIOD Modern

NGR SM95920337 COMMUNITY Pembroke Dock

CONDITION Intact **STATUS** *None recorded* **FORM** Building

SUMMARY

c1935, Flying Boat Base, Officers House, present use domestic residence. RJC.Thomas, 14.12.93.

DESCRIPTION

SOURCES Pm Desc Text Evans, J 1985 Flying Boat Haven Aviation and Maritime Record, ISBN 0-9510411-0-X

Pm Desc Text Smith, DJ 1981 Action Stations 3 Patrick Stephens Limited, ISBN 0-85059-485-5

Pm Desc Text Smith, DJ 1989 Britains Military Airfields 1939-45 Patrick Stephens Limited, ISBN 1-85260-038-1

Mm Record Form Thomas, R 1994 Disused Military Buildings Study Site No. ^065-023

Pm Desc Text Thomas, R 1994 Survey of 19th and 20th Century Military Buildings of Pembrokeshire

OTHER SOURCES

PRN 28451 NAME RAF PEMBROKE DOCK; SOUTHAMPTON ROW NO 5

TYPE Quarters PERIOD Modern

NGR SM95880338 COMMUNITY Pembroke Dock

CONDITION Intact **STATUS** *None recorded* **FORM** Building

SUMMARY

c1935, Flying Boat Base, Officers Quarters/House, present use domestic residence. RJC.Thomas, 14.12.93.

DESCRIPTION

SOURCES Pm Desc Text Evans, J 1985 Flying Boat Haven Aviation and Maritime Record, ISBN 0-9510411-0-X

Pm Desc Text Smith, DJ 1981 Action Stations 3 Patrick Stephens Limited, ISBN 0-85059-485-5

Pm Desc Text Smith, DJ 1989 Britains Military Airfields 1939-45 Patrick Stephens Limited, ISBN 1-85260-038-1

Mm Record Form Thomas, R 1994 Disused Military Buildings Study Site No. ^065-024

Pm Desc Text Thomas, R 1994 Survey of 19th and 20th Century Military Buildings of Pembrokeshire

OTHER SOURCES

PRN 28452 NAME RAF PEMBROKE DOCK; SOUTHAMPTON ROW NO 7

TYPE Quarters PERIOD Modern

NGR SM95860338 COMMUNITY Pembroke Dock

CONDITION Intact **STATUS** *None recorded* **FORM** Building

SUMMARY

c1935, Flying Boat Base, Officers House, present use domestic residence. RJC.Thomas, 14.12.93.

DESCRIPTION

SOURCES Pm Desc Text Evans, J 1985 Flying Boat Haven Aviation and Maritime Record, ISBN 0-9510411-0-X

Pm Desc Text Smith, DJ 1981 Action Stations 3 Patrick Stephens Limited, ISBN 0-85059-485-5

Pm Desc Text Smith, DJ 1989 Britains Military Airfields 1939-45 Patrick Stephens Limited, ISBN 1-85260-038-1

Mm Record Form Thomas, R 1994 Disused Military Buildings Study Site

No. ^065-025

Pm Desc Text Thomas, R 1994 Survey of 19th and 20th Century Military Buildings of Pembrokeshire

OTHER SOURCES

PRN 28453 NAME RAF PEMBROKE DOCK; MELVILLE TERRACE NO 4

TYPE Ouarters PERIOD Modern

NGR SM95970343 COMMUNITY Pembroke Dock

CONDITION STATUS *None recorded* **FORM** Building

SUMMARY

c1935, Flying Boat Base, NCO's Quarters/House, present use domestic residence. RJC.Thomas, 14.12.93.

DESCRIPTION

SOURCES Pm Desc Text Evans, J 1985 Flying Boat Haven Aviation and Maritime Record, ISBN 0-9510411-0-X

Pm Desc Text Smith, DJ 1981 Action Stations 3 Patrick Stephens Limited, ISBN 0-85059-485-5

Pm Desc Text Smith, DJ 1989 Britains Military Airfields 1939-45 Patrick Stephens Limited, ISBN 1-85260-038-1

Mm GP Thomas, R 1993

Pm Desc Text Thomas, R 1994 Survey of 19th and 20th Century Military Buildings of Pembrokeshire

Mm Record Form Thomas, R 1994 Disused Military Buildings Study Site No. ^065-026

OTHER SOURCES

PRN 28454 NAME RAF PEMBROKE DOCK

TYPE Air raid shelter PERIOD Modern

NGR SM95950371 COMMUNITY Pembroke Dock

CONDITION Near Intact **STATUS** *None recorded* **FORM** Other Structure

SUMMARY

c1935, Flying Boat Base, Air Raid Shelter, now derelict. Parabolic, prefabricated bolted concrete sctions, earth covered semi-sunken. Concrete enclosed stairway entrance at northern end, entered by concrete door. RJC.Thomas, 14.12.93.

DESCRIPTION

SOURCES Pm Desc Text Evans, J 1985 Flying Boat Haven Aviation and Maritime Record, ISBN 0-9510411-0-X

Pm Desc Text Smith, DJ 1981 Action Stations 3 Patrick Stephens Limited, ISBN 0-85059-485-5

Pm Desc Text Smith, DJ 1989 Britains Military Airfields 1939-45 Patrick Stephens Limited, ISBN 1-85260-038-1

Mm GP Thomas, R 1993

Pm Desc Text Thomas, R 1994 Survey of 19th and 20th Century Military Buildings of Pembrokeshire

Mm Record Form Thomas, R 1994 Disused Military Buildings Study Site No. ^065-027

OTHER SOURCES

PRN 28455 NAME RAF PEMBROKE DOCK

TYPE Storehouse PERIOD Modern

NGR SM95890359 COMMUNITY Pembroke Dock

CONDITION Near Intact **STATUS** *None recorded* **FORM** Building

SUMMARY

c1935, Flying Boat Base, Ration Store, now derelict. Single storey, brick built. RJC.Thomas, 14.12.93.

DESCRIPTION

SOURCES Pm Desc Text Evans, J 1985 Flying Boat Haven Aviation and Maritime Record, ISBN 0-9510411-0-X

Pm Desc Text Smith, DJ 1981 Action Stations 3 Patrick Stephens Limited, ISBN 0-85059-485-5

Pm Desc Text Smith, DJ 1989 Britains Military Airfields 1939-45 Patrick Stephens Limited, ISBN 1-85260-038-1

Mm GP Thomas, R 1993

Pm Desc Text Thomas, R 1994 Survey of 19th and 20th Century Military Buildings of Pembrokeshire

Mm Record Form Thomas, R 1994 Disused Military Buildings Study Site No. ^065-028

OTHER SOURCES

PRN 28456 NAME RAF PEMBROKE DOCK

TYPE Bomb store PERIOD Modern

NGR SM95560356 COMMUNITY Pembroke Dock

CONDITION Near Intact **STATUS** *None recorded* **FORM** Building

SUMMARY

c1934, Flying Boat Base, Bomb Store/Dump, now derelict. Single storey, permanent brick, square plan, flat concrete roof. Three bay main elevation with three pairs of double steel doors. Narrow standard steel windows in side and rear elevations. Set back into on earth revetment. Cut off remains of a steel bomb handling gantry. RJC.Thomas, 14.12.93. One of two stores protected by blast wall PRN 28458. Brick built, flat roof. Originally 3 steel doors to each building at front, now removed. KM 1997

DESCRIPTION

SOURCES Mm List Allen, B & Murphy, K 1998 Coastal survey 1997-98 - Lower Milford Haven SMR Library

Pm Desc Text Evans, J 1985 Flying Boat Haven Aviation and Maritime Record, ISBN 0-9510411-0-X

Mm Gp Murphy, K 1997 One colour slide GP slide file

Mm GP Murphy, K 1997 DAT97-21-33

Pm Desc Text Smith, DJ 1981 Action Stations 3 Patrick Stephens Limited, ISBN 0-85059-485-5

Pm Desc Text Smith, DJ 1989 Britains Military Airfields 1939-45 Patrick Stephens Limited, ISBN 1-85260-038-1

Mm GP Thomas, R 1993

Pm Desc Text Thomas, R 1994 Survey of 19th and 20th Century Military Buildings of Pembrokeshire

Mm Record Form Thomas, R 1994 Disused Military Buildings Study Site No. ^065-029

OTHER SOURCES

PRN 28457 NAME RAF PEMBROKE DOCK

TYPE Bomb store PERIOD Modern

NGR SM95550354 COMMUNITY Pembroke Dock

CONDITION Near Intact **STATUS** *None recorded* **FORM** Building

SUMMARY

c1934, Flying Boat Base, Bomb Store/Dump, now derelict. Single storey, permanent brick, square plan, flat concrete roof. Three bay main elevation with three pairs of double steel doors. Narrow standard steel windows in side and rear elevations. Set back into on earth revettment. Fragments of steel bomb handling gantry remains. RJC.Thomas, 14.12.93. One of two stores protected by blast wall PRN 28458. Brick built, flat roof. Originally 3 steel doors to each building at front, now removed. KM 1997

DESCRIPTION

SOURCES Mm List Allen, B & Murphy, K 1998 Coastal survey 1997-98 - Lower Milford Haven SMR Library

Pm Desc Text Evans, J 1985 Flying Boat Haven Aviation and Maritime Record, ISBN 0-9510411-0-X

Pm Desc Text Smith, DJ 1981 Action Stations 3 Patrick Stephens Limited, ISBN 0-85059-485-5

Pm Desc Text Smith, DJ 1989 Britains Military Airfields 1939-45 Patrick Stephens Limited, ISBN 1-85260-038-1

Mm GP Thomas.R 1993

Pm Desc Text Thomas, R 1994 Survey of 19th and 20th Century Military Buildings of Pembrokeshire

Mm Record Form Thomas, R 1994 Disused Military Buildings Study Site No. ^065-030

OTHER SOURCES

PRN 28458 NAME RAF PEMBROKE DOCK
TYPE Blast wall PERIOD Modern

NGR SM95540356 COMMUNITY Pembroke Dock
CONDITION Intact STATUS None recorded FORM Other Structure

SUMMARY

Concrete blast wall, runs along the top of the shingle beach between the high water mark and the two bomb stores behind it - PRNs 28456, 28457. Approximately 7m high and 3m wide at its battered base. Part of RAF Pembroke Dock Flying Boat Base. See RJC Thomas description. When visited in 2011 it stood intact though somewhat overgrown. A Pyper 2013.

DESCRIPTION

c1934, Flying Boat Base, Blast Wall, Bomb Dump, now derelict. Hollow reinforced concrete wall, the space of which is infilled with course limestone rubble. RJC.Thomas, 14.12.93. Concrete blast wall for 28456. JH May 1998

SOURCES Mm List Allen, B & Murphy, K 1998 Coastal survey 1997-98 - Lower Milford Haven SMR Library

Pm Desc Text Evans, J 1985 Flying Boat Haven Aviation and Maritime Record, ISBN 0-9510411-0-X

Pm Desc Text Smith, DJ 1981 Action Stations 3 Patrick Stephens Limited, ISBN 0-85059-485-5

Pm Desc Text Smith, DJ 1989 Britains Military Airfields 1939-45 Patrick Stephens Limited, ISBN 1-85260-038-1

Mm GP Thomas, R 1993

Pm Desc Text Thomas, R 1994 Survey of 19th and 20th Century Military Buildings of Pembrokeshire

Mm Record Form Thomas, R 1994 Disused Military Buildings Study Site No. ^065-031

OTHER SOURCES

Plan Air Ministry 1944 Pembroke Dock Record Site Plan DWG No 2710.44

PRN 28459 NAME RAF PEMBROKE DOCK

TYPE Bomb store PERIOD Modern

NGR SM95500350 COMMUNITY Pembroke Dock

CONDITION Damaged STATUS None recorded FORM Other

Structure

SUMMARY

c1934, Flying Boat Base, Components Store, Bomb Dump, now derelict. Single storey, brick built, flat concrete roof, rectangular plan. Single double doorway in west wall. Set back into earth revettment. RJC.Thomas, 14.12.93.

DESCRIPTION

SOURCES Pm Desc Text Evans, J 1985 Flying Boat Haven Aviation and Maritime Record, ISBN 0-9510411-0-X

Pm Desc Text Smith, DJ 1981 Action Stations 3 Patrick Stephens Limited, ISBN 0-85059-485-5

Pm Desc Text Smith, DJ 1989 Britains Military Airfields 1939-45 Patrick Stephens Limited, ISBN 1-85260-038-1

Mm Record Form Thomas, R 1994 Disused Military Buildings Study Site No. ^065-032

Pm Desc Text Thomas, R 1994 Survey of 19th and 20th Century Military Buildings of Pembrokeshire

OTHER SOURCES

PRN 28460 NAME RAF PEMBROKE DOCK; CATALINA AVENUE NOS 1-4

TYPE Ouarters PERIOD Modern

NGR SM96020343 COMMUNITY Pembroke Dock

CONDITION Intact **STATUS** *None recorded* **FORM** Building

SUMMARY

c1934, Flying Boat Base, NCO's Quarters, present use domestic residence. RJC.Thomas, 14.12.93.

DESCRIPTION

SOURCES Pm Desc Text Evans, J 1985 Flying Boat Haven Aviation and Maritime Record, ISBN 0-9510411-0-X

Pm Desc Text Smith, DJ 1981 Action Stations 3 Patrick Stephens Limited, ISBN 0-85059-485-5

Pm Desc Text Smith, DJ 1989 Britains Military Airfields 1939-45 Patrick

Stephens Limited, ISBN 1-85260-038-1

Mm GP Thomas, R 1993

Pm Desc Text Thomas, R 1994 Survey of 19th and 20th Century Military Buildings of Pembrokeshire

Mm Record Form Thomas, R 1994 Disused Military Buildings Study Site No. ^065-033

OTHER SOURCES

PRN 28461 NAME RAF PEMBROKE DOCK; CATALINA AVENUE NOS 6-8

TYPE Quarters PERIOD Modern

NGR SM96050342 COMMUNITY Pembroke Dock

CONDITION Intact **STATUS** *None recorded* **FORM** Building

SUMMARY

c1934, Flying Boat Base, NCO's Quarters, present use domestic residence. RJC.Thomas, 14.12.93.

DESCRIPTION

SOURCES Pm Desc Text Evans, J 1985 Flying Boat Haven Aviation and Maritime Record, ISBN 0-9510411-0-X

Pm Desc Text Smith, DJ 1981 Action Stations 3 Patrick Stephens Limited, ISBN 0-85059-485-5

Pm Desc Text Smith, DJ 1989 Britains Military Airfields 1939-45 Patrick Stephens Limited, ISBN 1-85260-038-1

Mm GP Thomas, R 1993

Pm Desc Text Thomas, R 1994 Survey of 19th and 20th Century Military Buildings of Pembrokeshire

Mm Record Form Thomas, R 1994 Disused Military Buildings Study Site No. ^065-034

OTHER SOURCES

PRN 28462 **NAME** RAF PEMBROKE DOCK; SUNDERLAND AVENUE NOS 2-12

TYPE Married quarters **PERIOD** Modern

NGR SM96030339 COMMUNITY Pembroke Dock

CONDITION Intact **STATUS** *None recorded* **FORM** Building

SUMMARY

c1950, Flying Boat Base, Married Quarters, present use domestic residence. Six semi detached house. RJC.Thomas, 14.12.93.

DESCRIPTION

SOURCES Pm Desc Text Evans, J 1985 Flying Boat Haven Aviation and Maritime Record, ISBN 0-9510411-0-X

Pm Desc Text Smith, DJ 1981 Action Stations 3 Patrick Stephens Limited, ISBN 0-85059-485-5

Pm Desc Text Smith, DJ 1989 Britains Military Airfields 1939-45 Patrick Stephens Limited, ISBN 1-85260-038-1

Mm GP Thomas, R 1993

Pm Desc Text Thomas, R 1994 Survey of 19th and 20th Century Military Buildings of Pembrokeshire

Mm Record Form Thomas, R 1994 Disused Military Buildings Study Site No. ^065-035

OTHER SOURCES

PRN 28463 NAME RAF PEMBROKE DOCK; SUNDERLAND AVENUE NOS 1-11

TYPE Married quarters **PERIOD** Modern

NGR SM96010336 COMMUNITY Pembroke Dock

CONDITION Intact **STATUS** *None recorded* **FORM** Building

SUMMARY

c1950, Flying Boat Base, Married Quarters, present use domestic residence. Six semi detached house. RJC.Thomas, 14.12.93.

DESCRIPTION

SOURCES Pm Desc Text Evans, J 1985 Flying Boat Haven Aviation and Maritime Record, ISBN 0-9510411-0-X

Pm Desc Text Smith, DJ 1981 Action Stations 3 Patrick Stephens Limited, ISBN 0-85059-485-5

Pm Desc Text Smith, DJ 1989 Britains Military Airfields 1939-45 Patrick Stephens Limited, ISBN 1-85260-038-1

Mm GP Thomas, R 1993

Pm Desc Text Thomas, R 1994 Survey of 19th and 20th Century Military Buildings of Pembrokeshire

Mm Record Form Thomas, R 1994 Disused Military Buildings Study Site No. ^065-036

OTHER SOURCES

PRN 28464 NAME RAF PEMBROKE DOCK

TYPE Latrine PERIOD Modern

NGR SM96260347 COMMUNITY Pembroke Dock

CONDITION Near Intact **STATUS** *None recorded* **FORM** Building

SUMMARY

c1945, Flying Boat Base, Latrine/Toilet, Single storey, rendered brick, single pitch corrugated asbestos roof, porched doorways in west and east walls. RJC.Thomas, 14.12.93.

DESCRIPTION

SOURCES Pm Desc Text Evans, J 1985 Flying Boat Haven Aviation and Maritime Record, ISBN 0-9510411-0-X

Pm Desc Text Smith, DJ 1981 Action Stations 3 Patrick Stephens Limited, ISBN 0-85059-485-5

Pm Desc Text Smith, DJ 1989 Britains Military Airfields 1939-45 Patrick Stephens Limited, ISBN 1-85260-038-1

Mm GP Thomas.R 1993

Pm Desc Text Thomas, R 1994 Survey of 19th and 20th Century Military Buildings of Pembrokeshire

Mm Record Form Thomas, R 1994 Disused Military Buildings Study Site No. ^065-037

OTHER SOURCES

PRN 28465 NAME ROYAL DOCKYARD PEMBROKE; HOBB'S POINT TYPE Dockyard PERIOD Post-medieval

NGR SM96760422 COMMUNITY Pembroke Dock
CONDITION Intact STATUS None recorded FORM Other Structure

SUMMARY

c1829-32, Pier, Fitting out Quay, present use public slipway. Complex consisting of a slipway/pier, a basin and a quay, together with a variety of workshops and offices. RJC.Thomas, 28.11.93.

DESCRIPTION

SOURCES Pm Desc Text 1993 Various Deserted Stations, ISBN 0-905978-315

Pm Desc Text Carradice, P 1991 The Book of Pembroke Dock Barracuda Books, ISBN 0-86023-484-3

Mm Desc Text Davies, Goddard, Scott, Evans 1987 P.D. Days Pembroke Town Council

Pm Desc Text Peters, S, Mrs 1905 The History of Pembroke Dock Mm GP Thomas, R 1993

Pm Desc Text Thomas, R 1994 Survey of 19th and 20th Century Military Buildings of Pembrokeshire

Mm Record Form Thomas, R 1994 Disused Military Buildings Study Site No. ^066-000

OTHER SOURCES

PRN 28466 NAME ROYAL DOCKYARD PEMBROKE; HOBB'S POINT

TYPE Fitting-out guay **PERIOD** Post-medieval

NGR SM96760422 COMMUNITY Pembroke Dock

CONDITION Intact **STATUS** *None recorded* **FORM** Other Structure

SUMMARY

c1829-32, Fitting Out Quay, present use public slipway. Stone pier, with granite kerbs. Inclined stone cobble slipway descending to the north east with steps at its base. Waisted iron bollard inscribed "VR" near crest of slipway. One 30pdr (Dutch), Swedish cast gun, used as a bollard at south west corner of quay. Built to serve Irish packet, taken over by Admiralty. Basin and quay to south east. RJC.Thomas, 28.11.93.

DESCRIPTION

SOURCES Pm Desc Text 1993 Various Deserted Stations, ISBN 0-905978

Pm Desc Text Carradice, P 1991 The Book of Pembroke Dock Barracuda Books, ISBN 0-86023-484-3

Mm Desc Text Davies, Goddard, Scott, Evans 1987 P.D. Days Pembroke Town Council

Pm Desc Text Peters, S, Mrs 1905 The History of Pembroke Dock Mm GP Thomas, R 1993

Pm Desc Text Thomas, R 1994 Survey of 19th and 20th Century Military Buildings of Pembrokeshire

Mm Record Form Thomas, R 1994 Disused Military Buildings Study Site No. ^066-001

OTHER SOURCES

PRN 28467 NAME ROYAL DOCKYARD PEMBROKE; HOBB'S POINT

TYPE Office **PERIOD** Post-medieval

NGR SM96740415 COMMUNITY Pembroke Dock

CONDITION Near Intact STATUS None recorded FORM Building

SUMMARY

c1829-32, Dockycard Office, now derelict. Two storey, rendered rubble rectangular plan, seven bay main elevation, hipped slate roof. RJC.Thomas, 28.11.93.

DESCRIPTION

SOURCES Pm Desc Text 1993 Various Deserted Stations, ISBN 0-905978-315

Pm Desc Text Carradice, P 1991 The Book of Pembroke Dock Barracuda Books, ISBN 0-86023-484-3

Mm Desc Text Davies, Goddard, Scott, Evans 1987 P.D. Days Pembroke Town Council

Pm Desc Text Peters, S, Mrs 1905 The History of Pembroke Dock Mm GP Thomas, R 1993

Pm Desc Text Thomas, R 1994 Survey of 19th and 20th Century Military Buildings of Pembrokeshire

Mm Record Form Thomas, R 1994 Disused Military Buildings Study Site No. ^066-002

OTHER SOURCES

PRN 28468 NAME ROYAL DOCKYARD PEMBROKE; HOBB'S

POINT; PEMBROKE HAVEN YACHT CLUB

TYPE Custom house, Office, Coastguard station **PERIOD** Post-medieval

NGR SM96770417 COMMUNITY Pembroke Dock CONDITION Near Intact STATUS listed building LB 2 FORM Building

SUMMARY

c1830, Dockyard Office, present use club house. Two storey, concrete rendered rubble, three bay main elevation, hipped slate roof and band at first floor level. Right hand corner is chamfered. Doorway in left hand bay ground floor (north east corner). RJC.Thomas, 28.11.93.

DESCRIPTION

SOURCES Pm Desc Text 1993 Various Deserted Stations, ISBN 0-905978-315

Pm Desc Text Cadw 1994 BSAHI-Pembroke Dock p.36

Pm Desc Text Carradice, P 1991 The Book of Pembroke Dock Barracuda Books, ISBN 0-86023-484-3

Mm Desc Text Davies, Goddard, Scott, Evans 1987 P.D. Days Pembroke Town Council

Pm Desc Text Peters, S, Mrs 1905 The History of Pembroke Dock Mm GP Thomas, R 1993

Pm Desc Text Thomas, R 1994 Survey of 19th and 20th Century Military Buildings of Pembrokeshire

Mm Record Form Thomas, R 1994 Disused Military Buildings Study Site No. ^066-003

OTHER SOURCES

PRN 28469 NAME ROYAL DOCKYARD PEMBROKE; HOBB'S POINT

TYPE Workshop PERIOD Post-medieval

NGR SM96790418 COMMUNITY Pembroke Dock

CONDITION Intact **STATUS** *None recorded* **FORM** Building

SUMMARY

c1830, Dockycard workshop, present use workshop/shop. Single storey, rendered rubble, gabled slate roof behind a low parapet. South western gable butts up against Pembroke Haven Yacht Club. Bay extension to north west gable. Admiralty boundary stones located adjacent to door in the bay. RJC.Thomas, 28.11.93.

DESCRIPTION

SOURCES Pm Desc Text 1993 Various Deserted Stations, ISBN 0-905978-315

Pm Desc Text Carradice, P 1991 The Book of Pembroke Dock Barracuda Books, ISBN 0-86023-484-3

Mm Desc Text Davies, Goddard, Scott, Evans 1987 P.D. Days Pembroke Town Council

Pm Desc Text Peters, S, Mrs 1905 The History of Pembroke Dock Mm GP Thomas, R 1993

Pm Desc Text Thomas, R 1994 Survey of 19th and 20th Century Military Buildings of Pembrokeshire

Mm Record Form Thomas, R 1994 Disused Military Buildings Study Site No. ^066-004

OTHER SOURCES

PRN 28470 NAME ROYAL DOCKYARD PEMBROKE; HOBB'S POINT

TYPE Quay PERIOD Post-medieval

NGR SM96820420 COMMUNITY Pembroke Dock

CONDITION Intact STATUS listed building LB 2 FORM Other

Structure

SUMMARY

c1830, Dockycard Quay. Limestone walled quay 160'(48.80m) in length. The space between the quay and the fitting out quay forms a basin with its entrance from the north east. RJC.Thomas, 28.11.93.

DESCRIPTION

SOURCES Pm Desc Text 1993 Various Deserted Stations, ISBN 0-905978-315

Pm Desc Text Cadw 1994 BSAHI-Pembroke Dock p.32

Pm Desc Text Carradice, P 1991 The Book of Pembroke Dock Barracuda Books, ISBN 0-86023-484-3

Mm Desc Text Davies, Goddard, Scott, Evans 1987 P.D. Days Pembroke Town Council

Mm GP Murphy, K 1997 Two colour slides GP slide file

Mm GP Murphy, K 1997 DAT97-22-22

Pm Desc Text Peters, S, Mrs 1905 The History of Pembroke Dock Mm GP Thomas, R 1993

Pm Desc Text Thomas, R 1994 Survey of 19th and 20th Century Military Buildings of Pembrokeshire

Mm Record Form Thomas, R 1994 Disused Military Buildings Study Site No. ^066-005

OTHER SOURCES

PRN 28471 NAME LLANION HILL

TYPE Anti aircraft battery PERIOD Modern

NGR SM97520440 COMMUNITY Pembroke Dock

CONDITION Destroyed **STATUS** *None recorded* **FORM** Other Structure

SUMMARY

1940-44, Light Anti-Aircraft Battery. Two hut bases and an emplacement set in a hedgeline. RJC.Thomas, 24.01.93.

DESCRIPTION

SOURCES Mm List DAT 1999 Milford Haven Historic Audit - Part 1 Pembroke Ferry to Garron Pill Stage 1 Data gathering Mm AP Vertical RAF 08.07.46. Sortie No 106G-UK-1629 Frames 3137-3139

Pm Desc Text Thomas, R 1994 Survey of 19th and 20th Century Military

Buildings of Pembrokeshire

Mm Record Form Thomas, R 1994 Disused Military Buildings Study Site No. ^067-000

OTHER SOURCES

PRN 28663 NAME ROYAL DOCKYARD PEMBROKE

TYPE Married quarters **PERIOD** Modern

NGR SM95870349 COMMUNITY Pembroke Dock

CONDITION Near Intact STATUS None recorded FORM Building

SUMMARY

c1912, Hospital, Married Quarters/House, present use flats. Two storey, brick construction, 'L' plan. RJC.Thomas, 14.12.93.

DESCRIPTION

SOURCES Mm GP Thomas, R 1993

Pm Desc Text Thomas, R 1994 Survey of 19th and 20th Century Military Buildings of Pembrokeshire

Mm Record Form Thomas, R 1994 Disused Military Buildings Study Site No. 329-001

OTHER SOURCES

PRN 28664 NAME ROYAL DOCKYARD PEMBROKE

TYPE Surgery PERIOD Modern

NGR SM95860350 COMMUNITY Pembroke Dock

CONDITION Intact **STATUS** *None recorded* **FORM** Building

SUMMARY

c1912, Hospital, Surgery, present use disused. Single storey, brick construction, rectangular plan, hipped slate roof. RJC.Thomas, 14.12.93.

DESCRIPTION

SOURCES Mm GP Thomas, R 1993

Pm Desc Text Thomas, R 1994 Survey of 19th and 20th Century Military Buildings of Pembrokeshire

Mm Record Form Thomas, R 1994 Disused Military Buildings Study Site No. 329-002

OTHER SOURCES

PRN 28668 NAME PRESELI VIEW

TYPE Emergency water supply PERIOD Modern

NGR SM96310295 COMMUNITY Pembroke Dock

CONDITION Destroyed **STATUS** *None recorded* **FORM** Other Structure

SUMMARY

1940-45, Civil Defence, Static Water Tank/Emergency Water Supply, now demolished. RJC.Thomas, 13.11.93.

DESCRIPTION

SOURCES Mm AP Vertical RAF 07.07.46. Sortie No. 106G-UK-1625 Frames 4359-4360

Pm Desc Text Thomas, R 1994 Survey of 19th and 20th Century Military Buildings of Pembrokeshire

Mm Record Form Thomas, R 1994 Disused Military Buildings Study Site No. 344-000

OTHER SOURCES

PRN 28669 NAME BUSH CAMP

TYPE Military camp **PERIOD** Modern

NGR SM97350327 COMMUNITY Pembroke Dock

CONDITION Destroyed **STATUS** *None recorded* **FORM** Building

SUMMARY

1914-18, 1939-45, Army Camp now demolished. Twenty eight assorted huts, including timber framed, nissen and romney designs. Three surface air raid shelters, sports grounds and pavilion. RJC.Thomas, 15.11.93.

DESCRIPTION

SOURCES Mm AP Vertical RAF 07.07.46. Sortie No. 106G-UK-1625 Frames 6345-6346

Pm Desc Text Thomas, R 1994 Survey of 19th and 20th Century Military Buildings of Pembrokeshire

Mm Record Form Thomas, R 1994 Disused Military Buildings Study Site No. 345-000

OTHER SOURCES

PRN 28670 NAME CHAPEL ROAD LLANREATH

TYPE Emergency water supply **PERIOD** Modern

NGR SM95510329 COMMUNITY Pembroke Dock

CONDITION Destroyed **STATUS** *None recorded* **FORM** Other Structure

SUMMARY

1940-45, Civil Defence, Static Water Tank/Emergency Water Supply, now demolished. Octagonal static water tank. RJC.Thomas, 15.11.93.

DESCRIPTION

SOURCES Mm Record Form Thomas, R 1994 Disused Military Buildings Study Site No. 346-000

Pm Desc Text Thomas, R 1994 Survey of 19th and 20th Century Military Buildings of Pembrokeshire

OTHER SOURCES

PRN 28674 NAME MILITARY CEMETRY LLANION

TYPE Cemetery PERIOD Post-medieval

NGR SM97370386 COMMUNITY Pembroke Dock

CONDITION Near Intact **STATUS** *None recorded* **FORM** Other Structure

SUMMARY

c1840, Military Cemetry. RJC. Thomas, 12.12.93.

DESCRIPTION

SOURCES Mm GP Thomas, R 1993

Pm Desc Text Thomas, R 1994 Survey of 19th and 20th Century Military Buildings of Pembrokeshire

Mm Record Form Thomas, R 1994 Disused Military Buildings Study Site No. 350-000

OTHER SOURCES

PRN 28675 NAME RAF PEMBROKE DOCK

TYPE Married quarters **PERIOD** Modern

NGR SM95700265 COMMUNITY Pembroke Dock

CONDITION Intact **STATUS** *None recorded* **FORM** Building

SUMMARY

c1950, Flying Boat Base Airmen's Married Quarters, present use domestic residence. Two storey, brick built, semi detached houses 126 in total. RJC.Thomas, 15.12.93.

DESCRIPTION

SOURCES Mm Letter 24.02.49. Pembroke Dock Site Airman's Married Quarters, W-1491-150 County Records Office Haverfordwest Mm Letter 25.09.50. Service Land Requirements, S-4-2 JAP-PW County

Records Office Haverfordwest

Mm Letter 31.05.49. Service Land Requirements, S-4-2 JAP-AMO County Records Office Haverfordwest

Pm Desc Text Evans, J 1985 Flying Boat Haven Aviation and Maritime Record, ISBN 0-9510411-0-X

Pm Desc Text Smith, DJ 1981 Action Stations 3 Patrick Stephens Limited, ISBN 0-85059-485-5

Pm Desc Text Smith, DJ 1989 Britains Military Airfields 1939-45 Patrick Stephens Limited, ISBN 1-85260-038-1

Mm GP Thomas, R 1993

Pm Desc Text Thomas, R 1994 Survey of 19th and 20th Century Military

Buildings of Pembrokeshire

Mm Record Form Thomas, R 1994 Disused Military Buildings Study Site

No. 351-000

OTHER SOURCES

PRN 28676 NAME RAF PEMBROKE DOCK 143-153 MILITARY ROAD

TYPE Married quarters PERIOD Modern

NGR SM95440276 COMMUNITY Pembroke Dock

CONDITION Intact **STATUS** *None recorded* **FORM** Building

SUMMARY

c1950, Flying Boat Base, Airmen's Married Quarters, present use domestic residence. Six semi-detached houses. RJC.Thomas, 15.12.93.

DESCRIPTION

SOURCES Mm Letter 24.02.49. Pembroke Dock Airmen's Married Quarters, W-1491-150 County Records Office Haverfordwest Mm Letter 25.09.50 Service Land Requirements, S-4-2 JAP-PW County Records Office, Haverfordwest

Mm Letter 31.05.49. Service Land Requirements, S-4-2 JAP-AMO County Records Office, Haverfordwest

Pm Desc Text Evans, J 1985 Flying Boat Haven Aviation and Maritime Record, ISBN 0-9510411-0-X

Pm Desc Text Smith, DJ 1981 Action Stations 3 Patrick Stephens Limited, ISBN 0-85059-485-5

Pm Desc Text Smith, DJ 1989 Britains Military Airfields 1939-45 Patrick Stephens Limited, ISBN 1-85260-038-1

Pm Desc Text Thomas, R 1994 Survey of 19th and 20th Century Military Buildings of Pembrokeshire

Mm Record Form Thomas, R 1994 Disused Military Buildings Survey Site No. 351-001

OTHER SOURCES

PRN 28677 **NAME** RAF PEMBROKE DOCK 115-141 MILITARY ROAD **TYPE** Married quarters **PERIOD** Modern

NGR SM95580272 COMMUNITY Pembroke Dock
CONDITION Intact STATUS *None recorded* FORM Building

SUMMARY

c1950, Flying Boat Base, Airmen's Married Quarters, present use domestic residence. Fourteen semi-detached houses. RJC.Thomas, 15.12.93.

DESCRIPTION

SOURCES Mm Letter 24.02.49. Pembroke Dock Airmen's Married Quarters, W-1491-150 County Records Office Haverfordwest Mm Letter 25.09.50 Service Land Requirements, S-4-2 JAP-PW County Records Office, Haverfordwest

Mm Letter 31.05.49. Service Land Requirements, S-4-2 JAP-AMO County Records Office, Haverfordwest

Pm Desc Text Evans, J 1985 Flying Boat Haven Aviation and Maritime Record, ISBN 0-9510411-0-X

Pm Desc Text Smith, DJ 1981 Action Stations 3 Patrick Stephens Limited, ISBN 0-85059-485-5

Pm Desc Text Smith, DJ 1989 Britains Military Airfields 1939-45 Patrick Stephens Limited, ISBN 1-85260-038-1

Mm GP Thomas, R 1993

Pm Desc Text Thomas, R 1994 Survey of 19th and 20th Century Military Buildings of Pembrokeshire

Mm Record Form Thomas, R 1994 Disused Military Buildings Survey Site No. 351-002

OTHER SOURCES

PRN 28678 NAME RAF PEMBROKE DOCK 95-101 MILITARY ROAD

TYPE Married quarters **PERIOD** Modern

NGR SM95720269 COMMUNITY Pembroke Dock

CONDITION Intact **STATUS** *None recorded* **FORM** Building

SUMMARY

c1950, Flying Boat Base, Airmen's Married Quarters, present use domestic residence. Six semi-detached houses. RJC.Thomas, 15.12.93.

DESCRIPTION

SOURCES Mm Letter 24.02.49. Pembroke Dock Airmen's Married Quarters, W-1491-150 County Records Office Haverfordwest Mm Letter 25.09.50 Service Land Requirements, S-4-2 JAP-PW County Records Office, Haverfordwest

Mm Letter 31.05.49. Service Land Requirements, S-4-2 JAP-AMO County Records Office, Haverfordwest

Pm Desc Text Evans, J 1985 Flying Boat Haven Aviation and Maritime Record, ISBN 0-9510411-0-X

Pm Desc Text Smith, DJ 1981 Action Stations 3 Patrick Stephens Limited, ISBN 0-85059-485-5

Pm Desc Text Smith, DJ 1989 Britains Military Airfields 1939-45 Patrick Stephens Limited, ISBN 1-85260-038-1

Mm GP Thomas, R 1993

Pm Desc Text Thomas, R 1994 Survey of 19th and 20th Century Military Buildings of Pembrokeshire

Mm Record Form Thomas, R 1994 Disused Military Buildings Survey Site No. 351-003

OTHER SOURCES

PRN 28679 NAME RAF PEMBROKE DOCK 1-7 STRANRAER AVENUE

TYPE Married quarters PERIOD Modern

NGR SM95680267 COMMUNITY Pembroke Dock

CONDITION Intact **STATUS** *None recorded* **FORM** Building

SUMMARY

c1950, Flying Boat Base, Airmen's Married Quarters, present use domestic residence. Four semi-detached houses. RJC.Thomas, 15.12.93.

DESCRIPTION

SOURCES Mm Letter 24.02.49. Pembroke Dock Airmen's Married Quarters, W-1491-150 County Records Office Haverfordwest Mm Letter 25.09.50 Service Land Requirements, S-4-2 JAP-PW County Records Office, Haverfordwest

Mm Letter 31.05.49. Service Land Requirements, S-4-2 JAP-AMO County Records Office, Haverfordwest

Pm Desc Text Evans, J 1985 Flying Boat Haven Aviation and Maritime Record, ISBN 0-9510411-0-X

Pm Desc Text Smith, DJ 1981 Action Stations 3 Patrick Stephens Limited, ISBN 0-85059-485-5

Pm Desc Text Smith, DJ 1989 Britains Military Airfields 1939-45 Patrick Stephens Limited, ISBN 1-85260-038-1

Mm GP Thomas, R 1993

Pm Desc Text Thomas, R 1994 Survey of 19th and 20th Century Military Buildings of Pembrokeshire

Mm Record Form Thomas, R 1994 Disused Military Buildings Survey Site No. 351-004

OTHER SOURCES

PRN 28680 NAME RAF PEMBROKE DOCK 2-8 STRANRAER AVENUE

TYPE Married quarters **PERIOD** Modern

NGR SM95650267 COMMUNITY Pembroke Dock

CONDITION Intact **STATUS** *None recorded* **FORM** Building

SUMMARY

c1950, Flying Boat Base, Airmen's Married Quarters, present use domestic residence. Four semi-detached houses. RJC.Thomas, 15.12.93.

DESCRIPTION

SOURCES Mm Letter 24.02.49. Pembroke Dock Airmen's Married Quarters, W-1491-150 County Records Office Haverfordwest Mm Letter 25.09.50 Service Land Requirements, S-4-2 JAP-PW County Records Office. Haverfordwest

Mm Letter 31.05.49. Service Land Requirements, S-4-2 JAP-AMO County Records Office, Haverfordwest

Pm Desc Text Evans, J 1985 Flying Boat Haven Aviation and Maritime Record, ISBN 0-9510411-0-X

Pm Desc Text Smith, DJ 1981 Action Stations 3 Patrick Stephens Limited, ISBN 0-85059-485-5

Pm Desc Text Smith, DJ 1989 Britains Military Airfields 1939-45 Patrick Stephens Limited, ISBN 1-85260-038-1

Mm GP Thomas, R 1993

Pm Desc Text Thomas, R 1994 Survey of 19th and 20th Century Military

Buildings of Pembrokeshire

Mm Record Form Thomas, R 1994 Disused Military Buildings Survey Site No. 351-005

OTHER SOURCES

PRN 28681 NAME RAF PEMBROKE DOCK 82-84 STRANRAER ROAD

TYPE Married quarters **PERIOD** Modern

NGR SM95620265 COMMUNITY Pembroke Dock

CONDITION Intact **STATUS** *None recorded* **FORM** Building

SUMMARY

c1950, Flying Boat Base, Airmen's Married Quarters, present use domestic residence. Pair of semi-detached houses. RJC.Thomas, 15.12.93.

DESCRIPTION

SOURCES Mm Letter 24.02.49. Pembroke Dock Airmen's Married Quarters, W-1491-150 County Records Office Haverfordwest Mm Letter 25.09.50 Service Land Requirements, S-4-2 JAP-PW County Records Office, Haverfordwest

Mm Letter 31.05.49. Service Land Requirements, S-4-2 JAP-AMO County Records Office, Haverfordwest

Pm Desc Text Evans, J 1985 Flying Boat Haven Aviation and Maritime Record, ISBN 0-9510411-0-X

Pm Desc Text Smith, DJ 1981 Action Stations 3 Patrick Stephens Limited, ISBN 0-85059-485-5

Pm Desc Text Smith, DJ 1989 Britains Military Airfields 1939-45 Patrick Stephens Limited, ISBN 1-85260-038-1

Pm Desc Text Thomas, R 1994 Survey of 19th and 20th Century Military Buildings of Pembrokeshire

Mm Record Form Thomas, R 1994 Disused Military Buildings Survey Site No. 351-006

OTHER SOURCES

PRN 28682 **NAME** RAF PEMBROKE DOCK 86-88 STRANRAER ROAD **TYPE** Married quarters **PERIOD** Modern

NGR SM95600267 COMMUNITY Pembroke Dock
CONDITION Intact STATUS *None recorded* FORM Building

SUMMARY

c1950, Flying Boat Base, Airmen's Married Quarters, present use domestic residence. Pair of semi-detached houses. RJC.Thomas, 15.12.93.

DESCRIPTION

SOURCES Mm Letter 24.02.49. Pembroke Dock Airmen's Married Quarters, W-1491-150 County Records Office Haverfordwest Mm Letter 25.09.50 Service Land Requirements, S-4-2 JAP-PW County Records Office, Haverfordwest

Mm Letter 31.05.49. Service Land Requirements, S-4-2 JAP-AMO County Records Office, Haverfordwest

Pm Desc Text Evans, J 1985 Flying Boat Haven Aviation and Maritime Record, ISBN 0-9510411-0-X

Pm Desc Text Smith, DJ 1981 Action Stations 3 Patrick Stephens Limited, ISBN 0-85059-485-5

Pm Desc Text Smith, DJ 1989 Britains Military Airfields 1939-45 Patrick Stephens Limited, ISBN 1-85260-038-1

Pm Desc Text Thomas, R 1994 Survey of 19th and 20th Century Military Buildings of Pembrokeshire

Mm Record Form Thomas, R 1994 Disused Military Buildings Survey Site No. 351-007

OTHER SOURCES

PRN 28683 NAME RAF PEMBROKE DOCK 65-83 STRANRAER ROAD

TYPE Married quarters **PERIOD** Modern

NGR SM95560263 COMMUNITY Pembroke Dock

CONDITION Intact **STATUS** *None recorded* **FORM** Building

SUMMARY

c1950, Flying Boat Base, Airmen's Married Quarters, present use domestic residence. Ten semi-detached houses. RJC.Thomas, 15.12.93.

DESCRIPTION

SOURCES Mm Letter 24.02.49. Pembroke Dock Airmen's Married Quarters, W-1491-150 County Records Office Haverfordwest Mm Letter 25.09.50 Service Land Requirements, S-4-2 JAP-PW County Records Office, Haverfordwest

Mm Letter 31.05.49. Service Land Requirements, S-4-2 JAP-AMO County Records Office, Haverfordwest

Pm Desc Text Evans, J 1985 Flying Boat Haven Aviation and Maritime Record, ISBN 0-9510411-0-X

Pm Desc Text Smith, DJ 1981 Action Stations 3 Patrick Stephens Limited, ISBN 0-85059-485-5

Pm Desc Text Smith, DJ 1989 Britains Military Airfields 1939-45 Patrick Stephens Limited, ISBN 1-85260-038-1

Mm GP Thomas, R 1993

Pm Desc Text Thomas, R 1994 Survey of 19th and 20th Century Military Buildings of Pembrokeshire

Mm Record Form Thomas, R 1994 Disused Military Buildings Survey Site No. 351-008

OTHER SOURCES

PRN 28684 NAME RAF PEMBROKE DOCK 78-80 STRANRAER ROAD

TYPE Married quarters **PERIOD** Modern

NGR SM95700263 COMMUNITY Pembroke Dock

CONDITION Intact **STATUS** *None recorded* **FORM** Building

SUMMARY

c1950, Flying Boat Base, Airmen's Married Quarters, present use domestic residence. Pair of semi-detached houses. RJC.Thomas, 15.12.93.

DESCRIPTION

SOURCES Mm Letter 24.02.49. Pembroke Dock Airmen's Married Quarters, W-1491-150 County Records Office Haverfordwest Mm Letter 25.09.50 Service Land Requirements, S-4-2 JAP-PW County Records Office, Haverfordwest

Mm Letter 31.05.49. Service Land Requirements, S-4-2 JAP-AMO County Records Office, Haverfordwest

Pm Desc Text Evans, J 1985 Flying Boat Haven Aviation and Maritime

Record, ISBN 0-9510411-0-X

Pm Desc Text Smith, DJ 1981 Action Stations 3 Patrick Stephens Limited, ISBN 0-85059-485-5

Pm Desc Text Smith, DJ 1989 Britains Military Airfields 1939-45 Patrick Stephens Limited, ISBN 1-85260-038-1

Pm Desc Text Thomas, R 1994 Survey of 19th and 20th Century Military Buildings of Pembrokeshire

Mm Record Form Thomas, R 1994 Disused Military Buildings Survey Site No. 351-009

OTHER SOURCES

PRN 28685 NAME RAF PEMBROKE DOCK 74-76 STRANRAER ROAD

TYPE Married quarters **PERIOD** Modern

NGR SM95710263 COMMUNITY Pembroke Dock

CONDITION Intact **STATUS** *None recorded* **FORM** Building

SUMMARY

c1950, Flying Boat Base, Airmen's Married Quarters, present use domestic residence. Pair of semi-detached houses. RJC.Thomas, 15.12.93.

DESCRIPTION

SOURCES Mm Letter 24.02.49. Pembroke Dock Airmen's Married Quarters, W-1491-150 County Records Office Haverfordwest Mm Letter 25.09.50 Service Land Requirements, S-4-2 JAP-PW County Records Office, Haverfordwest

Mm Letter 31.05.49. Service Land Requirements, S-4-2 JAP-AMO County Records Office, Haverfordwest

Pm Desc Text Evans, J 1985 Flying Boat Haven Aviation and Maritime Record, ISBN 0-9510411-0-X

Pm Desc Text Smith, DJ 1981 Action Stations 3 Patrick Stephens Limited, ISBN 0-85059-485-5

Pm Desc Text Smith, DJ 1989 Britains Military Airfields 1939-45 Patrick Stephens Limited, ISBN 1-85260-038-1

Mm GP Thomas, R 1993

Pm Desc Text Thomas, R 1994 Survey of 19th and 20th Century Military Buildings of Pembrokeshire

Mm Record Form Thomas, R 1994 Disused Military Buildings Survey Site

No. 351-010

OTHER SOURCES

PRN 28686 NAME RAF PEMBROKE DOCK 2-8 STRANRAER LANE

TYPE Married quarters **PERIOD** Modern

NGR SM95740265 COMMUNITY Pembroke Dock

CONDITION Intact **STATUS** *None recorded* **FORM** Building

SUMMARY

c1950, Flying Boat Base, Airmen's Married Quarters, present use domestic residence. Four semi-detached houses. RJC.Thomas, 15.12.93.

DESCRIPTION

SOURCES Mm Letter 24.02.49. Pembroke Dock Airmen's Married Quarters, W-1491-150 County Records Office Haverfordwest Mm Letter 25.09.50 Service Land Requirements, S-4-2 JAP-PW County Records Office, Haverfordwest

Mm Letter 31.05.49. Service Land Requirements, S-4-2 JAP-AMO County Records Office, Haverfordwest

Pm Desc Text Evans, J 1985 Flying Boat Haven Aviation and Maritime Record, ISBN 0-9510411-0-X

Pm Desc Text Smith, DJ 1981 Action Stations 3 Patrick Stephens Limited, ISBN 0-85059-485-5

Pm Desc Text Smith, DJ 1989 Britains Military Airfields 1939-45 Patrick Stephens Limited, ISBN 1-85260-038-1

Mm GP Thomas, R 1993

Pm Desc Text Thomas, R 1994 Survey of 19th and 20th Century Military Buildings of Pembrokeshire

Mm Record Form Thomas, R 1994 Disused Military Buildings Survey Site No. 351-011

OTHER SOURCES

PRN 28687 NAME RAF PEMBROKE DOCK 1-3 STRANRAER LANE

TYPE Married quarters **PERIOD** Modern

NGR SM95770264 COMMUNITY Pembroke Dock

CONDITION Intact **STATUS** *None recorded* **FORM** Building

SUMMARY

c1950, Flying Boat Base, Airmen's Married Quarters, present use domestic residence. Pair of semi-detached houses. RJC.Thomas, 15.12.93.

DESCRIPTION

SOURCES Mm Letter 24.02.49. Pembroke Dock Airmen's Married Quarters, W-1491-150 County Records Office Haverfordwest Mm Letter 25.09.50 Service Land Requirements, S-4-2 JAP-PW County Records Office, Haverfordwest

Mm Letter 31.05.49. Service Land Requirements, S-4-2 JAP-AMO County Records Office, Haverfordwest

Pm Desc Text Evans, J 1985 Flying Boat Haven Aviation and Maritime Record, ISBN 0-9510411-0-X

Pm Desc Text Smith, DJ 1981 Action Stations 3 Patrick Stephens Limited, ISBN 0-85059-485-5

Pm Desc Text Smith, DJ 1989 Britains Military Airfields 1939-45 Patrick Stephens Limited, ISBN 1-85260-038-1

Pm Desc Text Thomas, R 1994 Survey of 19th and 20th Century Military Buildings of Pembrokeshire

Mm Record Form Thomas, R 1994 Disused Military Buildings Survey Site No. 351-012

OTHER SOURCES

PRN 28688 NAME RAF PEMBROKE DOCK 2-72 STRANRAER ROAD

TYPE Married quarters PERIOD Modern

NGR SM95900259 COMMUNITY Pembroke Dock

CONDITION Intact **STATUS** *None recorded* **FORM** Building

SUMMARY

c1950, Flying Boat Base, Airmen's Married Quarters, present use domestic residence. Thirty six semi-detached houses. RJC.Thomas, 15.12.93.

DESCRIPTION

SOURCES Mm Letter 24.02.49. Pembroke Dock Airmen's Married Quarters, W-1491-150 County Records Office Haverfordwest Mm Letter 25.09.50 Service Land Requirements, S-4-2 JAP-PW County Records Office, Haverfordwest

Mm Letter 31.05.49. Service Land Requirements, S-4-2 JAP-AMO County Records Office, Haverfordwest

Pm Desc Text Evans, J 1985 Flying Boat Haven Aviation and Maritime Record, ISBN 0-9510411-0-X

Pm Desc Text Smith, DJ 1981 Action Stations 3 Patrick Stephens Limited, ISBN 0-85059-485-5

Pm Desc Text Smith, DJ 1989 Britains Military Airfields 1939-45 Patrick Stephens Limited, ISBN 1-85260-038-1

Mm GP Thomas, R 1993

Pm Desc Text Thomas, R 1994 Survey of 19th and 20th Century Military Buildings of Pembrokeshire

Mm Record Form Thomas, R 1994 Disused Military Buildings Survey Site No. 351-013

OTHER SOURCES

PRN 28689 NAME RAF PEMBROKE DOCK 1-63 STRANRAER ROAD

TYPE Married quarters **PERIOD** Modern

NGR SM95900255 COMMUNITY Pembroke Dock

CONDITION Intact **STATUS** *None recorded* **FORM** Building

SUMMARY

c1950, Flying Boat Base, Airmen's Married Quarters, present use domestic residence. Thirty two semi-detached houses. RJC.Thomas, 15.12.93.

DESCRIPTION

SOURCES Mm Letter 24.02.49. Pembroke Dock Airmen's Married Quarters, W-1491-150 County Records Office Haverfordwest Mm Letter 25.09.50 Service Land Requirements, S-4-2 JAP-PW County Records Office, Haverfordwest

Mm Letter 31.05.49. Service Land Requirements, S-4-2 JAP-AMO County Records Office, Haverfordwest

Pm Desc Text Evans, J 1985 Flying Boat Haven Aviation and Maritime Record, ISBN 0-9510411-0-X

Pm Desc Text Smith, DJ 1981 Action Stations 3 Patrick Stephens Limited, ISBN 0-85059-485-5

Pm Desc Text Smith, DJ 1989 Britains Military Airfields 1939-45 Patrick Stephens Limited, ISBN 1-85260-038-1

Mm GP Thomas, R 1993

Pm Desc Text Thomas, R 1994 Survey of 19th and 20th Century Military Buildings of Pembrokeshire

Mm Record Form Thomas, R 1994 Disused Military Buildings Survey Site No. 351-014

OTHER SOURCES

PRN 31035 NAME LLANION BARRACKS

TYPE Squash court PERIOD Modern

NGR SM97200416 COMMUNITY Pembroke Dock

CONDITION Destroyed **STATUS** *None recorded* **FORM** Building

SUMMARY

C. 1904, squash court, now demolished. One and a half storey, brick built, rectangular plan, gabled slate roof with glazed panels and ventilator. All walls blind except one small window in north gable lighting entrance corridor. Doorway at northern corner of east wall. See 063/000. RJC. Thomas. 1993.

DESCRIPTION

SOURCES Pm Desc Text Thomas,R 1994 Survey of 19th and 20th Century Military Buildings of Pembrokeshire Mm Record Form Thomas,R 1994 Disused Military Buildings Study Site No 063-058

OTHER SOURCES

PRN 31036 NAME LLANION BARRACKS

TYPE Dwelling PERIOD Post-medieval

NGR SM9724304272 COMMUNITY Pembroke Dock

CONDITION Destroyed STATUS None recorded FORM Building

SUMMARY

C.1870, caretakers cottage/foreman of magazines quarters, now demolished. Single storey, rectangular plan, brick construction, hipped slate roof, central chimney stack. See 063/000. RJC. Thomas. 1995

DESCRIPTION

SOURCES Mm Record Form Thomas, R 1995 Disused Military Buildings Study Site No 063-059

Pm Desc Text Thomas, R 1995 Survey of 19th and 20th Century Military Buildings of Pembrokeshire

OTHER SOURCES

PRN 31037 NAME LLANION BARRACKS

TYPE Magazine PERIOD Post-medieval

NGR SM9705604207 COMMUNITY Pembroke Dock

CONDITION Damaged STATUS None recorded FORM Building

SUMMARY

C.1904, small arms ammunition, magazine, in very poor condition. Rectangular plan, single storey, flat concrete roof, cavity wall brick construction. Porched entrance NW wall, steel door at southern corner of SW wall. Cement revetted. See 063/000. RJC. Thomas. 1995

DESCRIPTION

SOURCES Pm Desc Text Thomas,R 1994 Survey of 19th and 20th Century Military Buildings of Pembrokeshire Mm Record Form Thomas,R 1995 Disused Military Buildings Study Site No 063-060

OTHER SOURCES

PRN 31038 NAME LLANION BARRACKS

TYPE Magazine PERIOD Modern

NGR SM9705304205 COMMUNITY Pembroke Dock

CONDITION Destroyed STATUS None recorded FORM Building

SUMMARY

C.1904, Small arms ammunition, magazine, now demolished. Rectangular plan, single storey, cavity wall brick construction. Porched entrance in NW wall. Demolished concrete floor remains. Cement rendered. See 063/00. RJC. Thomas 1995.

DESCRIPTION

SOURCES Mm Record Form Thomas, R 1994 Disused Military Buildings Study Site No 063-061

Pm Desc Text Thomas, R 1994 Survey of 19th and 20th Century Military Buildings of Pembrokeshire

OTHER SOURCES

PRN 31039 NAME LLANION BARRACKS

TYPE Storehouse PERIOD Modern

NGR SM9701804164 COMMUNITY Pembroke Dock

CONDITION Destroyed **STATUS** *None recorded* **FORM** Building

SUMMARY

C.1914, Barrack store, now demolished. Single storey, rectangular plan, hipped slate roof, rendered brick construction. Doorway in NE gable, two large sash windows flank a double doorway in NW wall, three sash windows in SE wall. Corrugated steel sheeting 'lean to' aganist NW wall. See 063/000. RJC. Thomas 1995.

DESCRIPTION

SOURCES Pm Desc Text Thomas,R 1994 Survey of 19th and 20th Century Military Buildings of Pembrokeshire Mm Record Form Thomas,R 1994 Disused Military Buildings Study Site No 063-062

OTHER SOURCES

PRN 31040 NAME LLANION BARRACKS

TYPE Mess PERIOD Modern

NGR SM97200404 COMMUNITY Pembroke Dock

CONDITION Destroyed STATUS None recorded FORM Building

SUMMARY

C.1904, Sergeant Mess, now demolished. Single storey, raised central 4 bays, porch and cloakroom against north gable, annex to south, kitchen range to east. Brick construction. Gabled slate roofs. Projecting brick bay with flat roof in west wall with tall 5 X 3 light sash windows. Brick chimney stacks in each gable. See 063/000. RJC. Thomas 1995.

DESCRIPTION

SOURCES Mm Record Form Thomas, R 1994 Disused Military Buildings Study Site No 063-063

Pm Desc Text Thomas, R 1994 Survey of 19th and 20th Century Military Buildings of Pembrokeshire

OTHER SOURCES

PRN 31041 NAME LLANION BARRACKS

TYPE Mess PERIOD Modern

NGR SM9726904228 COMMUNITY Pembroke Dock

CONDITION Destroyed **STATUS** *None recorded* **FORM** Building

SUMMARY

C.1904, Dining room, NCO's and soliders mess, now demolished. Single storey, two parallel ranges, 12 X 3 bay rectangular plan, brick construction, hipped slate roofs with dormer windows and skylights. Double doorway set centrally in south elevation approached by a flight of steps. Rear range occupied by kitchens. See 063/000. RJC. Thomas 1995.

DESCRIPTION

SOURCES Pm Desc Text Thomas,R 1994 Survey of 19th and 20th Century Military Buildings of Pembrokeshire Mm Record Form Thomas,R 1994 Disused Military Buildings Study Site No 063-064

OTHER SOURCES

PRN 31042 NAME LLANION BARRACKS

TYPE Quarters PERIOD Modern

NGR SM97150398 COMMUNITY Pembroke Dock

CONDITION Destroyed **STATUS** *None recorded* **FORM** Building

SUMMARY

C.1904, NCO's quarters, now demolished. Two storey, rectangular plan, 15 x 2 bays, consisting of 5 stepped 3 bay ranges, polychrome brick construction, gabled slate roofs. Each range consists of a projecting central bay entrance porch with lattice over flanked by 16 light sashes per bay. Large chimney stacks in each gable, three dormer windows to front and rear. See 063/000. RJC. Thomas 1995.

DESCRIPTION

SOURCES Mm Record Form Thomas, R 1994 Disused Military Buildings Study Site No 063-065

Pm Desc Text Thomas, R 1994 Survey of 19th and 20th Century Military Buildings of Pembrokeshire

OTHER SOURCES

PRN 31043 NAME LLANION BARRACKS

TYPE Barracks PERIOD Modern

NGR SM9699604120 COMMUNITY Pembroke Dock

CONDITION Destroyed STATUS None recorded FORM Building

SUMMARY

C.1900, Soldiers barracks, now demolished. Hut, single storey, rectangular plan, (approx 80 x 25ft), timber framed corrugated steel clad, gabled corrugated steel roof with ventilated ridge. Door in gable walls

flanked by a pair of windows. 8 windows per side wall. See 063/000. RJC. Thomas 1995.

DESCRIPTION

SOURCES Pm Desc Text Thomas,R 1994 Survey of 19th and 20th Century Military Buildings of Pembrokeshire Mm Record Form Thomas,R 1994 Disused Military Buildings Study Site No 063-066

OTHER SOURCES

PRN 31044 NAME LLANION BARRACKS

TYPE Barracks PERIOD Modern

NGR SM97010410 COMMUNITY Pembroke Dock

CONDITION Destroyed **STATUS** *None recorded* **FORM** Building

SUMMARY

C.1900, Soldiers barracks, now demolished. Hut, single storey, rectangular plan, (approx 80 x 25ft), timber framed corrugated steel clad, gabled corrugated steel roof with ventilated ridge. Door in gable walls flanked by a pair of windows. 8 windows per side wall. See 063/000. RJC. Thomas 1995.

DESCRIPTION

SOURCES Mm Record Form Thomas, R 1994 Disused Military Buildings Study Site No 063-067

Pm Desc Text Thomas, R 1994 Survey of 19th and 20th Century Military Buildings of Pembrokeshire

OTHER SOURCES

PRN 31045 NAME LLANION BARRACKS

TYPE Storehouse PERIOD Modern

NGR SM9705204100 COMMUNITY Pembroke Dock

CONDITION Destroyed **STATUS** *None recorded* **FORM** Building

SUMMARY

C.1950, barrack store, now demolished. 'Romney hut', 100' x 30', vehicle and pedestrian doorways in south east elevation. Single storey, semicircular section, 7 eight foot (2.44m) bays, 2.5 inch (6.3) tubular steel ribs carrying corrugated steel sheeting. 1 dead light per bay. See 063/000. RJC. Thomas 1995.

DESCRIPTION

SOURCES Pm Desc Text Thomas,R 1994 Survey of 19th and 20th Century Military Buildings of Pembrokeshire Mm Record Form Thomas,R 1994 Disused Military Buildings Study Site No 063-068

OTHER SOURCES

PRN 31046 NAME LLANION BARRACKS

TYPE Air raid shelter PERIOD Modern

NGR SM9702404104 COMMUNITY Pembroke Dock

CONDITION Destroyed **STATUS** *None recorded* **FORM** Other

Structure

SUMMARY

C.1940, Air raid shelter, now demolished. Semi-sunken, rectangular plan, brick walled, parallel barrel vaulted chamber, reinforced concrete roof. Entrance in north west wall protected by an 'L' shaped blast wall. Plotted from aerial photographs. See 063/000. RJC. Thomas 1995.

DESCRIPTION

SOURCES Mm AP Vertical RAF 1946 Sortie 106G-UK-1629 Frames 3138-3139

Mm Record Form Thomas, R 1994 Disused Military Buildings Study Site No 063-069

Pm Desc Text Thomas, R 1994 Survey of 19th and 20th Century Military Buildings of Pembrokeshire

PRN 31047 NAME LLANION BARRACKS

TYPE Barracks PERIOD Modern

NGR SM9702604078 COMMUNITY Pembroke Dock

CONDITION Destroyed STATUS None recorded FORM Building

SUMMARY

C.1900, Soliders barracks, now demolished. Rectangular plan, (approx 80'x 25'), timber framed, corrugated steel clad gabled corrugated steel clad roof with ventilated ridge. Doors in galbe walls flanked by a pair of windows. 8 windows per side wall. See 063/000. RJC. Thomas 1995.

DESCRIPTION

SOURCES Pm Desc Text Thomas,R 1994 Survey of 19th and 20th Century Military Buildings of Pembrokeshire Mm Record Form Thomas,R 1994 Disused Military Buildings Study Site No 063-070

OTHER SOURCES

PRN 31048 NAME LLANION BARRACKS

TYPE Barracks PERIOD Modern

NGR SM9703904086 COMMUNITY Pembroke Dock

CONDITION Destroyed **STATUS** *None recorded* **FORM** Building

SUMMARY

C.1900, Soliders barracks, now demolished. Hut, single storey, rectangular plan, (approx 80'x 25'), timber framed, corrugated steel clad gabled corrugated steel clad roof with ventilated ridge. Door in gable walls flanked by a pair of windows. 8 windows per side wall. See 063/000. RJC. Thomas 1995.

SOURCES Mm Record Form Thomas, R 1994 Disused Military Buildings Study Site No 063-071

Pm Desc Text Thomas, R 1994 Survey of 19th and 20th Century Military Buildings of Pembrokeshire

OTHER SOURCES

PRN 31049 NAME LLANION BARRACKS

TYPE Air raid shelter PERIOD Modern

NGR SM9704604092 COMMUNITY Pembroke Dock

CONDITION Destroyed STATUS None recorded FORM Other

Structure

SUMMARY

C.1940, Air raid shelter, now demolished. Semi-sunken, rectangular plan, brick walled, two parallel vaulted chambers reinforced concrete roof. Entrance in south east wall protected by a brick blast wall. See 063/000. RJC. Thomas 1995.

DESCRIPTION

SOURCES Mm AP Vertical RAF 1946 Sortie 106G-UK 1629 Frames 3138-3139

Mm Record Form Thomas, R 1994 Disused Military Buildings Study Site No 063-072

Pm Desc Text Thomas, R 1994 Survey of 19th and 20th Century Military Buildings of Pembrokeshire

OTHER SOURCES

PRN 31050 NAME LLANION BARRACKS

TYPE Barracks PERIOD Modern

NGR SM9704404053 COMMUNITY Pembroke Dock

CONDITION Destroyed **STATUS** *None recorded* **FORM** Building

SUMMARY

C.1900, Soldiers barracks, now demolished. Hut, single storey, rectangular plan (approx 80' x 25'), timber framed steel clad, gabled

corrugated steel clad roof with ventilated ridge. Door in gable walls flanked by a pair of windows. 8 windows per side wall. See 063/000. RJC. Thomas 1995.

DESCRIPTION

SOURCES Mm Record Form Thomas, R 1994 Disused Military Buildings Study Site No 063-073

Pm Desc Text Thomas, R 1994 Survey of 19th and 20th Century Military Buildings of Pembrokeshire

OTHER SOURCES

PRN 31051 NAME LLANION BARRACKS

TYPE Barracks PERIOD Modern

NGR SM9705604060 COMMUNITY Pembroke Dock

CONDITION Destroyed **STATUS** *None recorded* **FORM** Building

SUMMARY

C.1900, Soldiers barracks, now demolished. Hut, single storey, rectangular plan (approx 80' x 25'), timber framed steel clad, gabled corrugated steel clad roof with ventilated ridge. Door in gable walls flanked by a pair of windows. 8 windows per side wall. See 063/000. RJC. Thomas 1995.

DESCRIPTION

SOURCES Pm Desc Text Thomas,R 1994 Survey of 19th and 20th Century Military Buildings of Pembrokeshire Mm Record Form Thomas,R 1994 Disused Military Buildings Study Site No 063-074

OTHER SOURCES

PRN 31052 NAME LLANION BARRACKS

TYPE Air raid shelter PERIOD Modern

NGR SM9706604064 COMMUNITY Pembroke Dock

CONDITION Destroyed **STATUS** *None recorded* **FORM** Other Structure

SUMMARY

C.1940, Air raid shelters, now demolished. Semi-sunken, rectangular plan, brick walled, two parallel barrel vaulted chambers, reinforced concrete roof. Entrance in south east wall protected by a brick blast wall. Plotted off aerial photographs. See 063/000. RJC. Thomas 1995.

DESCRIPTION

SOURCES Mm AP Vertical RAF 1946 Sortie 106G-UK 1629 Frames 3138-3139

Mm Record Form Thomas, R 1994 Disused Military Buildings Study Site No 063-075

Pm Desc Text Thomas, R 1994 Survey of 19th and 20th Century Military Buildings of Pembrokeshire

OTHER SOURCES

PRN 31053 NAME LLANION BARRACKS

TYPE Barracks PERIOD Modern

NGR SM9706004030 COMMUNITY Pembroke Dock

CONDITION Destroyed **STATUS** *None recorded* **FORM** Building

SUMMARY

C.1900 soldiers barracks. A single storey hut of rectangular plan (80 x 25 ft approx). Timber framed corrugated iron clad with a gabled corrugated iron roof with ventilated ridge. Door in gable walls flanked by a pair of windows. 8 windows per side wall. RJC Thomas Jul 1995

DESCRIPTION

SOURCES Mm AP Vertical RAF 1946 Sortie 106G-UK 1629 Frames 3138-3139

Mm Record Form Thomas, R 1994 Disused Military Buildings Study Site No 063-076

Pm Desc Text Thomas, R 1994 Survey of 19th and 20th Century Military

Buildings of Pembrokeshire

OTHER SOURCES

PRN 31054 NAME LLANION BARRACKS

TYPE Barracks PERIOD Modern

NGR SM9707404007 COMMUNITY Pembroke Dock

CONDITION Destroyed STATUS None recorded FORM Building

SUMMARY

C.1900, Soldiers barracks, now demolished. Hut, single storey, rectangular plan (approx 80' x 25'), timber framed steel clad, gabled corrugated steel clad roof with ventilated ridge. Door in gable walls flanked by a pair of windows. 8 windows per side wall. See 063/000. RJC. Thomas 1995.

DESCRIPTION

SOURCES Pm Desc Text Thomas,R 1994 Survey of 19th and 20th Century Military Buildings of Pembrokeshire Mm Record Form Thomas,R 1994 Disused Military Buildings Study Site No 063-077

OTHER SOURCES

PRN 31055 NAME LLANION BARRACKS

TYPE Trench PERIOD Modern

NGR SM9708804002 COMMUNITY Pembroke Dock

CONDITION Destroyed STATUS None recorded FORM Other

Structure

SUMMARY

C.1940, Trench/Passive Air Defence, now demolished. Flattend 'S' plan trench, approx 15metres (50ft) long. Plotted off an aerial photograph. See 063/000. RJC. Thomas 1995.

SOURCES Mm AP Vertical RAF 1946 Sortie 106G-UK 1629 Frames 3138-3139

Mm Record Form Thomas, R 1994 Disused Military Buildings Study Site No 063-078

Pm Desc Text Thomas, R 1994 Survey of 19th and 20th Century Military Buildings of Pembrokeshire

OTHER SOURCES

PRN 31056 NAME LLANION BARRACKS

TYPE Barracks PERIOD Modern

NGR SM9723404026 COMMUNITY Pembroke Dock

CONDITION Destroyed STATUS None recorded FORM Building

SUMMARY

C.1940, Soldiers barracks, now demolished. Hut, single storey, rectangular plan 15 x 5 metres (50' x 20'), four bay timber framed, corrugated asbestos clad, gabled corruagated roof asbestos roof. 4 windows in each side wall, door in east gable. See 063/000. RJC. Thomas 1995.

DESCRIPTION

SOURCES Pm Desc Text Thomas,R 1994 Survey of 19th and 20th Century Military Buildings of Pembrokeshire Mm Record Form Thomas,R 1994 Disused Military Buildings Study Site No 063-079

OTHER SOURCES

PRN 31057 NAME LLANION BARRACKS

TYPE Trench PERIOD Modern

NGR SM9708604078 COMMUNITY Pembroke Dock

CONDITION Damaged STATUS None recorded FORM Other

Structure

SUMMARY

C.1940, Trench, now demolished. Cremaillere or indented plan trench, approx 20 metres (65ft) long. Plotted off aerial photographs. See 063/000. RJC. Thomas 1995.

DESCRIPTION

SOURCES Mm AP Vertical RAF 1946 Sortie 106G-UK 1629 Frames 3138-3139

Mm Record Form Thomas, R 1994 Disused Military Buildings Study Site No 063-080

Pm Desc Text Thomas, R 1994 Survey of 19th and 20th Century Military Buildings of Pembrokeshire

OTHER SOURCES

PRN 3186 NAME LLANSTADWEL PARISH CHURCH: ST TUDWAL'S

TYPE Church **PERIOD** Medieval, Post-medieval

NGR SM95520502 COMMUNITY Llanstadwell

CONDITION Intact **STATUS** *None recorded* **FORM** Building

SUMMARY

Medieval parish church, medium-large, comprising chancel, nave, north transept and west tower. South transept and north porch added 1876. See churchyard PRN 46820 for site description and management recommendations. NDL 2003 Church in use. BA & KM 1997

DESCRIPTION

SOURCES Pm Desc Text 1911-12 Pembrokeshire Parsons West Wales Historical Records, Vol. II, p. 255-8

Pm List 1984 St David's Diocesan Yearbook

Mm Mention Allen, B & Murphy, K 1997 Milford Haven Survey SMR Library Mm Database DAT 2000 Churches FPW26 Database

Ph Mention Fenton, R 1811 Historical Tour Through Pemb 1903 Edition, p. 152

Ph Desc Text Glynne, SR 1885 Archaeologia Cambrensis 5th Series, Vol. 2, p. 213

Ph Mention Laws, E 1888 Little England Beyond Wales p.56,379

Ph List Lewis, S 1833 Topographical Dictionary of Wales Llanstadwell Mm Desc Text Ludlow, N 1998 St Tudwal North Pembrokeshire Historic Churches

Mm File Ludlow, N 2001 Archive for CADW funded churches project Categories A B G 'DRF

Mm Mention Ludlow, N 2002 Cadw Early Medieval Ecclesiastical Sites Project, Part 1

Mm List OS 1965 SM90 NE1

Mm List PCM 1980 Card Index E92

Pm List RCAHM 1925 Pemb No.532,p.178-9

Pm Map Rees, W 1932 S. Wales & Border in 14th c. SW Sheet

Mh Map Saxton, C 1578 Penbrok

Mm Letter Thomas, WG 1964 3.7.64

OTHER SOURCES

Report DAT 2011 Llanstadwell, St Tudwal: Archaeological Survey of the Standing Fabric

Report Hall, J and Sambrook, P 2011 NEYLAND HUB HERITAGE AND NATURAL ENVIRONMENT AUDIT: PART F LLANSTADWELL COMMUNITY AUDIT

Report Austin, L 2011 Llanstadwell Church, during construction of a plinth for a display of a medieval grave slab

PRN 3260 NAME PEMBROKE

TYPE Findspot PERIOD Roman

NGR SM95810275 COMMUNITY Pembroke Dock
CONDITION STATUS None recorded FORM Finds

SUMMARY

DESCRIPTION

SOURCES Pm List Nash-Williams, VE 1931 BBCS Vol. 6, Pt. I, p. 94 Mm List OS 1965 SM90 SE1

Pm Mention Wheeler, REM 1923 Arch. Camb 7th Series, Vol. 3, p. 224

PRN 3261 NAME ST PATRICK'S CHAPEL: PATERCHURCH

TYPE Chapel, Cemetery, Mansion PERIOD Medieval

NGR SM95760356 COMMUNITY Pembroke Dock

CONDITION Damaged **STATUS** *listed building LB 2, scheduled ancient monument PE380* **FORM** Building

SUMMARY

There is some uncertainty as to whether Paterchurch Tower, which now lies within Pembroke Dock dockyard, was domestic or ecclesiastical. It may have formed part of a medieval mansion, ruinous by the early 19th century, and otherwise demolished by mid 19th century. In the 15th century the mansion was occupied by David de Patrickchurch, and in 1422 it passed to Adames of Buckpool, who held it until 1731. However, burials were discovered close to the tower during construction of the dockyard wall in 1844, and the area was known as the Cemetery in 1925. The tower stands to three storeys, with a castellated parapet. There is a vaulted chamber to each floor. K Murphy March 2011, Compiled from several sources.

DESCRIPTION

Substantial, but altered remains of chapelry to Pembroke St Mary parish, with no recorded history. However, appears to have had burial rights - adjoining land was still known as the 'Cemetery' in 1925, when 'burials have been met with during trenching operations' (RCAHM 1925, 288). The chapel appears to have been forgotten by 1800 (ibid.). It appears to have been dedicated to the 'Celtic' St Patrick, but there is no current evidence for an early medieval date. NDL 2003

SOURCES Ph Mention 1851 Archaeologia Cambrensis 2nd

Series, Vol. 2, p. 320 & 322

Mm Desc Text CADW 1987 AM107 SAM File-Pem 380

Mm Desc Text CADW 1994 BSAHI - Pembroke Dock p.60

Mm Desc Text Cadw 1999 AM107 SAM file, PE380 (PEM)

Ph Mention Fenton, R 1811 Historical Tour Through Pembrokeshire 1903 Edition, p. 151

Pm List Laws &Owen 1908 Pembrokeshire Arch. Survey 89-2

Mm Mention Ludlow, N 2002 Cadw Early Medieval Ecclesiastical Sites Project, Part 1

Pm List MHLG 1950 Listed Buildings

Mm AP Oblique Musson, CR 1993 AP93-1.27 Good close view from S Mm AP Oblique Musson, CR 1993 AP93-1.28 Good close view from NW

Mm List OS 1965 SM90 SE2

Mm List PCM 1980 Card Index E200, E380

Pm List RCAHM 1925 Pembrokeshire No.839,p.288-90

Mm Desc Text Rees, SE 1981 Pembrokeshire SAMs 380

Mm Desc Text Rees, SE 1981 Pembrokeshire SAMs No. 380

Pm Map Rees, W 1932 S. Wales & Border in 14th c. SW Sheet

Mh Map Saxton, C 1578 Penbrok

Pm List WO 1981 BSAHI-Pembroke Dock p.71

Pm Desc Text Western Telegraph 1994 Historic tower set for tourist attraction role DRF

OTHER SOURCES

CADW 2007 AM107

Report 3261.pdf

PRN 3262 NAME PEMBROKE TOWER; MARTELLO TOWER

TYPE Artillery tower PERIOD Post-medieval

NGR SM95520361 COMMUNITY Pembroke Dock

CONDITION Near Intact, Intact **STATUS** *listed building LB 2*, scheduled ancient monument PE332* **FORM** Building

SUMMARY

Martello tower of four storeys with a rooftop gun platform. Irregular octagonal plan, dated 1851, but reused in the Second World War. In private ownership when visited in 2013. A Pyper 2013.

DESCRIPTION

Four storey ashlar limestone irregular octagonal plan. R.Thomas 1994. Datestone of 1851. OS

SOURCES Pm Desc Text 1958 Encyclopaedia Britannica Vol.14,p.98 Mm Desc Text Acanthus Holden Architects 2002 The West Gun (Martello) Tower Proposed alterations and conversion to residential use PRN 46880 Mm Desc Text CADW 1987 AM107 SAM File-Pem 332

Mm Desc Text CADW 1995 Revision of scheduled area and name SAM file, Pe 332

Mm File CADW 2003 SMC decision letter for proposed works SAM file

Pm Desc Text Cadw 1994 BSAHI-Pembroke Dock p.17

Mm Desc Text Cadw 1999 AM107 SAM file, PE332(PEM)

Mm List DAT 1983 Cr 3263

Mm Letter DAT 1983 DRF Re SM Consent

Mm List DAT 1987 CR 24429

Mm AP Oblique James, TA 19.2.86 AP86.43.17

Mm File Many 2003 App A-CAM1-2-2941-01 to convert tower into ^dwelling SAM file

Mm GP Murphy, K 1997 DAT97-21-31, DAT97-21-32

Mm GP Murphy, K 1997 Two colour slides GP slide file

Mm GP Murphy, K and Allen, B 1997 1997-98 Coastal Survey report, Lower Milford Haven, Appendix 2, photograph 23 SMR Library

Mm AP Oblique Musson, CR 1993 AP93-1.21 Good close up from S.

Foreshore feature? rems of causeway extending road to LW mark (14691)

Mm AP Oblique Musson, CR 1993 AP93-1.26 Good close view from NNW Mm AP Oblique Musson, CR 1993 AP93-1.22 Good close up from W

foreshore feature? rems of causeway extending road to LW mark (14691) Mm List OS 1965 SM90 SE3

Mm Desc Text Rees, SE 1981 Pemb SAM 332

Mm Desc Text Rees, SE 1981 Pemb. SAMs No. 332

Mm AP Oblique TAJ 1986-2 Colour slide SM90SE

Mm Record Form Thomas, R 1994 Site No. 045-000

Pm Desc Text Thomas, R 1994 A survey of 19th and 20th century Military Buildings of Pembrokeshire SMR Library

Pm Mention Western Mail 2000 Historic sea tower put up for sale DRF

OTHER SOURCES

Plan Air Ministry 1944 Pembroke Dock Record Site Plan DWG No 2710.44

PRN 3263 NAME EAST MARTELLO TOWER

TYPE Artillery tower **PERIOD** Post-medieval

NGR SM96400384 COMMUNITY Pembroke Dock

CONDITION Near Intact **STATUS** *listed building LB*

2* FORM Building

SUMMARY

Three storey limestone ashlar construction. R Thomas 1994

DESCRIPTION

Datestone of 1851. OS

SOURCES Pm Desc Text 1958 Encyclopaedia Britannica Vol.14,p.981 Mm Mention 1985 DRF W.Mail,8-3-83

Mm Mention 1985 DRF W.Mail: 8.3.83

Mm Letter Barry, N 1983 DRF Scheduled Monument Consent

Mm Desc Text CADW 1987 AM107 SAM File-Pem 332

Mm File CADW 1993 SMC SAM file

Mm Desc Text CADW 1993 Application for Scheduled Monument Consent SAM file, Pe 332

Mm Desc Text CADW 1995 Notification of change from SAM to LB2 SAM file Pe 332

Pm Desc Text Cadw 1994 BSAHI-Pembroke Dock p.18

Mm List DAT 1983 Cr 3262

Mm AP Oblique James, TA 2.19.86 SAP.86.43.16

Mm File Many 1989 P.A. Public Slipway, Front Street, Pembroke Dock DRF Mm File Many 1990 Application to construct new public slipway facility at Front Street, Pembroke Dock DRF

Mm GP Murphy, K 1997 Two colour slides GP Slide file

Mm GP Murphy, K 1997 DAT97-22-5, DAT97-22-6, DAT97-22-7, DAT97-22-8

Mm AP Oblique Musson, CR 1993 AP93-1.29 Good close view from SW

Mm AP Oblique Musson, CR 1993 AP93-1.30 Good close view from NW

Mm AP Oblique Musson, CR 1993 AP93-1.31 Good close near overhead from NE

Mm List OS 1965 SM90 SE4

Mm GP PCNP 2004 S.E. Tower, Pembroke SMR CD Collection, (PRN 35095)

Pm AP Vertical RAF 106G-UK-1629, Frames 3137-3138

Mm List RCAHM 1983 18b, PE

Mm Desc Text Rees, SE 1981 Pemb. SAMs No. 332

Mm AP Oblique TAJ 1986-2 Colour slide SM90SE

Mm GP TAJ 1987 Colour slide under 24429

Pm Desc Text Thomas, R 1994 A survey of 19th and 20th century Military Buildings of Pembrokeshire SMR Library

Mm Record Form Thomas, R 1994 Site No. 044-000

OTHER SOURCES

Aerial photograph (digital) James, T SM90SE008.jpg Aerial photograph (digital) James, T SM90SE009.jpg

PRN 34532 NAME LLANSTADWELL

TYPE Vicarage **PERIOD** Post-medieval

NGR SM95470503 COMMUNITY Llanstadwell

CONDITION Intact STATUS None recorded FORM Building

SUMMARY

Vicarage identified from 1st Edition OS. Eighteenth century building, not studied in detail, appears to be in very good conition. BA & KM 1997.

DESCRIPTION

SOURCES Mm Desc Text Allen, B & Murphy, K 1997 Milford Haven Survey SMR Library

Ph Map OS Pembrokeshire 1st Edition 6"XXXIX NE

OTHER SOURCES

Report Hall, J and Sambrook, P 2011 NEYLAND HUB HERITAGE AND NATURAL ENVIRONMENT AUDIT: PART F LLANSTADWELL COMMUNITY AUDIT

PRN 34534 NAME LLANSTADWELL

TYPE Churchyard PERIOD Post-medieval

NGR SM95540506 COMMUNITY Llanstadwell

CONDITION Intact **STATUS** *None recorded* **FORM** Earthwork

SUMMARY

Churchyard identified from 1st Edition OS. BA & KM 1997.

DESCRIPTION

SOURCES Mm Desc Text Allen, B & Murphy, K 1997 Milford Haven Survey SMR Library

Ph Map OS Pembrokeshire 1st Edition 6"XXXIX NE

OTHER SOURCES

PRN 34535 NAME NEYLAND

TYPE Footbridge PERIOD Post-medieval

NGR SM95880514 COMMUNITY Neyland

CONDITION Destroyed STATUS None recorded FORM Other

Structure

SUMMARY

Footbridge identified from 1st Edition OS. This footbridge has been replaced by a modern stone and concrete bridge PRN 34842, built in 1911, the public road now goes over it. BA & KM 1997.

DESCRIPTION

SOURCES Mm Desc Text Allen, B & Murphy, K 1997 Milford Haven Survey SMR Library

Ph Map OS Pembs 1st Edition 6"XXXIX NE

OTHER SOURCES

PRN 34536 NAME NEYLAND

TYPE Ford PERIOD Post-medieval

NGR SM95880514 COMMUNITY Neyland

CONDITION Destroyed **STATUS** *None recorded* **FORM** Other Structure

SUMMARY

Ford identified from 1st Edition OS. This ford has been replaced by a modern stone and concrete bridge PRN 34842, built in 1911, the public road now goes over it. BA & KM 1997.

DESCRIPTION

SOURCES Mm Desc Text Allen, B & Murphy, K 1997 Milford Haven Survey SMR Library

Ph Map OS Pembs 1st Edition 6"XXXIX NE

OTHER SOURCES

PRN 34537 NAME NEYLAND

TYPE Chapel PERIOD Post-medieval

NGR SM96250490 COMMUNITY Neyland

CONDITION Destroyed STATUS None recorded FORM Building

SUMMARY

Wesleyan Methodist chapel identified from 1st Edition OS. The chapel has been replaced by a modern bungalow. BA & KM 1997.

DESCRIPTION

SOURCES Mm Desc Text Allen, B & Murphy, K 1997 Milford Haven Survey SMR Library

Ph Map OS Pembs 1st Edition 6"XXXIX NE

OTHER SOURCES

Report Hall, J and Sambrook, P 2011 NEYLAND HUB HERITAGE AND NATURAL ENVIRONMENT AUDIT: PART G NEYLAND COMMUNITY AUDIT

PRN 34538 NAME NEYLAND

TYPE Landing stage PERIOD Post-medieval

NGR SM96450469 COMMUNITY Neyland

CONDITION Destroyed **STATUS** *None recorded* **FORM** Other Structure

SUMMARY

Landing stage identified from 1st Edition OS. There is no surviving evidence of this site. BA & KM 1997.

DESCRIPTION

SOURCES Mm Desc Text Allen, B & Murphy, K 1997 Milford Haven Survey SMR Library

Ph Map OS Pembs 1st Edition 6"XXXIX NE

OTHER SOURCES

PRN 34539 NAME NEYLAND

TYPE Blacksmiths workshop **PERIOD** Post-medieval

NGR SM96540477 COMMUNITY Neyland

CONDITION Destroyed **STATUS** *None recorded* **FORM** Building

SUMMARY

Smithy identified from 1st Edition OS. There is no surviving evidence of this site. BA & KM 1997.

DESCRIPTION

SOURCES Mm Desc Text Allen, B & Murphy, K 1997 Milford Haven Survey SMR Library

Ph Map OS Pembs 1st Edition 6"XXXIX NE

OTHER SOURCES

PRN 34540 NAME NEYLAND

TYPE Landing stage PERIOD Post-medieval
NGR SM96580476 COMMUNITY Neyland
CONDITION Destroyed STATUS None recorded FORM Other

Structure

SUMMARY

Landing stage identified from 1st Edition OS. There is no surviving evidence of this site. BA & KM 1997.

DESCRIPTION

SOURCES Mm Desc Text Allen, B & Murphy, K 1997 Milford Haven Survey SMR Library

Ph Map OS Pembs 1st Edition 6"XXXIX NE

OTHER SOURCES

PRN 34541 NAME NEYLAND

TYPE Slipway PERIOD Post-medieval

NGR SM96680478 COMMUNITY Neyland

CONDITION Near Destroyed **STATUS** *None recorded* **FORM** Other Structure

SUMMARY

Slipway idenitified from 1st Edition OS. Originally a wooden structure,

part of Brunel Quay, later replaced in WWII by concrete structure, identified by Roger Thomas, RT253, Sunderlands were hauled out from it. Demolished in 1989. (Information obtained from Neyland dock information panels). BA & KM 1997.

DESCRIPTION

SOURCES Mm Desc Text Allen, B & Murphy, K 1997 Milford Haven Survey SMR Library

Ph Map OS Pembrokeshire 1st Edition 6" XXXIX NE Mm Desc Text Thomas, RJC 1994 Survey of 20th and Century Military Building of Pembrokeshire Site No 253-000

OTHER SOURCES

PRN 34542 NAME NEYLAND

TYPE Hydraulic table **PERIOD** Post-medieval **NGR** SM96780481 **COMMUNITY** Neyland

CONDITION Destroyed **STATUS** *None recorded* **FORM** Other Structure

SUMMARY

Hydraulic table identified from 1st Edition OS. There is no surviving evidence of this site. BA & KM 1997.

DESCRIPTION

SOURCES Mm Desc Text Allen, B & Murphy, K 1997 Milford Haven Survey SMR Library

Ph Map OS Pembs 1st Edition 6" XXXIX.NE

OTHER SOURCES

PRN 34543 NAME NEYLAND

TYPE Pontoon pier **PERIOD** Post-medieval **NGR** SM96800487 **COMMUNITY** Neyland

CONDITION Near Destroyed STATUS None recorded FORM Other

Structure

SUMMARY

Pontoon pier identified from 1st Edition OS. Two substantial timber driven uprights within the channel are all that remain of the pontoon. BA & KM 1997.

DESCRIPTION

SOURCES Mm Desc Text Allen, B & Murphy, K 1997 Milford Haven Survey SMR Library

Ph Map OS Pembs 1st Edition 6"XXXIX NE

OTHER SOURCES

Report Hall, J and Sambrook, P 2011 NEYLAND HUB HERITAGE AND NATURAL ENVIRONMENT AUDIT: PART G NEYLAND COMMUNITY AUDIT

PRN 34544 NAME NEYLAND

TYPE Railway terminus **PERIOD** Post-medieval

NGR SM96690498 COMMUNITY Neyland

CONDITION Destroyed **STATUS** *None recorded* **FORM** Other

SUMMARY

Structure

South Wales Terminus identified from 1st Edition OS. The terminus is at the end of the railway line PRN 17844. The entire area has been relandscaped and built upon, information panels are now erected covering the historical background of this area. BA & KM 1997.

DESCRIPTION

SOURCES Mm Desc Text Allen, B & Murphy, K 1997 Milford Haven Survey SMR Library

Ph Map OS Pembs 1st Edition 6"XXXIX NE

OTHER SOURCES

Report Hall, J and Sambrook, P 2011 NEYLAND HUB HERITAGE AND NATURAL ENVIRONMENT AUDIT: PART G NEYLAND COMMUNITY AUDIT

PRN 34545 NAME NEYLAND

TYPE Gas works PERIOD Post-medieval

NGR SM96700528 COMMUNITY Neyland

CONDITION Destroyed **STATUS** *None recorded* **FORM** Other

Structure

SUMMARY

Gasworks identified from 1st Edition OS. There is no evidence of this site surviving. BA & KM 1997.

DESCRIPTION

SOURCES Mm Desc Text Allen, B & Murphy, K 1997 Milford Haven Survey SMR Library

Ph Map OS Pembs 1st Edition 6"XXXIX NE

OTHER SOURCES

Report Hall, J and Sambrook, P 2011 NEYLAND HUB HERITAGE AND NATURAL ENVIRONMENT AUDIT: PART G NEYLAND COMMUNITY AUDIT

PRN 34546 NAME NEYLAND

TYPE Ferry crossing **PERIOD** Post-medieval **NGR** SM96830528 **COMMUNITY** Neyland

CONDITION Damaged STATUS None recorded FORM Other

Structure

SUMMARY

Ferry crossing identified from 1st Edition OS. All that is evident of this crossing is a set of steps leading down to the channel on the Neyland side. BA & KM 1997

DESCRIPTION

SOURCES Mm Desc Text Murphy K & Allen B 1997 Milford Haven Survey SMR Library

OTHER SOURCES

Report Hall, J and Sambrook, P 2011 NEYLAND HUB HERITAGE AND NATURAL ENVIRONMENT AUDIT: PART A BURTON COMMUNITY AUDIT

PRN 34547 NAME BARNLAKE POINT

TYPE Lime kiln PERIOD Post-medieval

NGR SM96880519 COMMUNITY Burton

CONDITION Destroyed **STATUS** *None recorded* **FORM** Other Structure

SUMMARY

'Old Limekiln' identified from 1st Edition OS. The area was very overgrown therefore no evidence of the lime kiln was seen. BA & KM 1997

DESCRIPTION

SOURCES Mm Desc Text Allen, B & Murphy, K 1997 Milford Haven survey SMR Library

Ph Map OS Pembs 1st Edition 6" XXXIX NE

OTHER SOURCES

Report Hall, J and Sambrook, P 2011 NEYLAND HUB HERITAGE AND NATURAL ENVIRONMENT AUDIT: PART A BURTON COMMUNITY AUDIT

PRN 34548 NAME NEYLAND

TYPE Building **PERIOD** Post-medieval

NGR SM96780541 COMMUNITY Neyland

CONDITION Destroyed **STATUS** *None recorded* **FORM** Building

SUMMARY

Small rectangular building alongside riverbank with trackway identified from 1st Edition OS. There is no evidence of this site surviving. BA & KM 1997.

DESCRIPTION

SOURCES Mm Desc Text Allen, B & Murphy, K 1997 Milford Haven Survey SMR Library

Ph Map OS Pembs 1st Edition 6"XXXIII SE

PRN 34558 NAME NEYLAND

TYPE Water tank PERIOD Post-medieval

NGR SM96770565 COMMUNITY Neyland

CONDITION Destroyed **STATUS** *None recorded* **FORM** Other

Structure

SUMMARY

Two tanks identified from 2nd Edition OS. The tanks probably held water in association with the railway PRN 17844. There is no evidence of these surviving. BA & KM 1997.

DESCRIPTION

SOURCES Mm Desc Text Allen, B & Murphy, K 1997 Milford Haven Survey SMR Library

Ph Map OS Pembs 2nd Edition 25" XXXIII.16

OTHER SOURCES

PRN 34559 NAME BARNLAKE POINT

TYPE Loading stage **PERIOD** Post-medieval **NGR** SM96820525 **COMMUNITY** Burton

CONDITION Near Intact STATUS None recorded FORM Other

Structure

SUMMARY

Ferry loading stage identified from 1st Edition OS. This site was associated with the ferry crossing PRN34546. The loading stage and the crossing are now both disued. BA & KM 1997

DESCRIPTION

SOURCES Mm Desc Text Allen, B & Murphy, K 1997 Milford Haven survey SMR Library

PRN 34560 NAME BURTON FERRY

TYPE Lime kiln PERIOD Post-medieval

NGR SM98160509 COMMUNITY Burton

CONDITION Not Known **STATUS** *None recorded* **FORM** Documents

SUMMARY

Limekiln identified from 1st Edition 6" OS map but not marked on the 2nd edition of 1909. The site was not visited during fieldwork (BA & KM 1997) and was not located during later fieldwork. RSR December 2002.

DESCRIPTION

SOURCES Mm Mention Allen, B & Murphy, K 1997 Milford Haven survey SMR Library

Mm Desc Text DAT 2003 Milford Haven Historic Audit report no.2003-93 ACA Reports

Ph Map OS 1869 Pembrokeshire sheet XL.NW 1st Edition 6"

OTHER SOURCES

Report Hall, J and Sambrook, P 2011 NEYLAND HUB HERITAGE AND NATURAL ENVIRONMENT AUDIT: PART A BURTON COMMUNITY AUDIT

PRN 34562 NAME PEMBROKE DOCK

TYPE Gas works PERIOD Post-medieval

NGR SM97050363 COMMUNITY Pembroke Dock

CONDITION Destroyed STATUS None recorded FORM Building

SUMMARY

Gas works identified from 1st Edition OS. No evidence survives of this site. BA & KM 1997.

DESCRIPTION

SOURCES Mm Desc Text Allen, B & Murphy, K 1997 Milford Haven survey

SMR Library
Ph Map OS Pembs 1st Edition 6" XL NW

OTHER SOURCES

PRN 34563 NAME PEMBROKE DOCK

TYPE Dock PERIOD Post-medieval

NGR SM96770370 COMMUNITY Pembroke Dock

CONDITION Destroyed STATUS None recorded FORM Other

Structure

SUMMARY

Dock identified from 1st Edition OS. No evidence survives of this site because the entire area has been infilled and converted to a car park. BA & KM 1997.

DESCRIPTION

SOURCES Mm Desc Text Allen, B & Murphy, K 1997 Milford Haven survey SMR Library

Ph Map OS Pembs 1st Edition 6" XXXIX NE

OTHER SOURCES

PRN 34564 NAME PEMBROKE DOCK

TYPE Well PERIOD Post-medieval

NGR SM95070329 COMMUNITY Pembroke Dock

CONDITION Not Known STATUS None recorded FORM Other

Structure

SUMMARY

Well identified from 1st Edition OS. Site not visited during fieldwork. BA & KM 1997

DESCRIPTION

SOURCES Mm Desc Text Allen, B & Murphy, K 1997 Milford Haven survey

PRN 34565 NAME PEMBROKE DOCK

TYPE Reservoir PERIOD Modern

NGR SM95480344 COMMUNITY Pembroke Dock

CONDITION Not Known **STATUS** *None recorded* **FORM** Earthwork

SUMMARY

Disused reservoir identified from 25" OS 1976. The site was not visited during fieldwork. BA & KM 1997

DESCRIPTION

SOURCES Mm Desc Text Allen, B & Murphy, K 1997 Milford Haven survey SMR Library

Ph Map OS 1976 SM 9403 9503 25"

OTHER SOURCES

PRN 34566 NAME PEMBROKE DOCK

TYPE Signal station PERIOD Post-medieval

NGR SM95540339 COMMUNITY Pembroke Dock

CONDITION Not Known STATUS None recorded FORM Other

Structure

SUMMARY

Signal station identified from 1st Edition OS. Site not visited during fieldwork. BA & KM 1997

DESCRIPTION

SOURCES Mm Desc Text Allen, B & Murphy, K 1997 Milford Haven survey SMR Library

PRN 34567 NAME PEMBROKE DOCK

TYPE Water tank PERIOD Post-medieval

NGR SM95450342 COMMUNITY Pembroke Dock

CONDITION Not Known STATUS None recorded FORM Other

Structure

SUMMARY

Tank identified from 1st Edition OS. Site not visited during fieldwork. BA & KM 1997

DESCRIPTION

SOURCES Mm Desc Text Allen, B & Murphy, K 1997 Milford Haven survey SMR Library

Ph Map OS Pembs 1st Edition 25" XXXIX.8

OTHER SOURCES

PRN 34568 NAME PENNAR

TYPE Quarry PERIOD Post-medieval

NGR SM96350208 COMMUNITY Pembroke Dock

CONDITION Damaged **STATUS** *None recorded* **FORM** Earthwork

SUMMARY

Pennar quarry identified from 1st Edition OS. A quarry pit alongside foreshore, approximately 20m wide, 10m long and 3m high. Now overgrown and partially infilled. BA & KM 1997

DESCRIPTION

SOURCES Mm Desc Text Allen, B & Murphy, K 1997 Milford Haven survey SMR Library

PRN 34569 NAME PENNAR

TYPE Lime kiln PERIOD Post-medieval

NGR SM9647002142 COMMUNITY Pembroke Dock

CONDITION Destroyed **STATUS** *None recorded* **FORM** Other

Structure

SUMMARY

Lime kiln identified from 1st Edition OS. The site appears to be under a rubble dump, therefore it is either destroyed or buried. BA & KM 1997

DESCRIPTION

SOURCES Mm Desc Text Allen, B & Murphy, K 1997 Milford Haven survey SMR Library

Ph Map OS Pembs 1st Edition 25" XXXIX.8

OTHER SOURCES

PRN 34570 NAME PENNAR

TYPE Lime kiln PERIOD Post-medieval

NGR SM9660502177 COMMUNITY Pembroke Dock

CONDITION Destroyed STATUS None recorded FORM Other

Structure

SUMMARY

Lime kiln identified from 1st Edition OS. There is no trace of this site. BA & KM 1997

DESCRIPTION

SOURCES Mm Desc Text Allen, B & Murphy, K 1997 Milford Haven survey SMR Library

PRN 34573 **NAME** PENNAR

TYPE Gravel pit PERIOD Post-medieval

NGR SM95990216 COMMUNITY Pembroke Dock

CONDITION Destroyed **STATUS** *None recorded* **FORM** Earthwork

SUMMARY

Gravel pit identified from 1st Edition OS. There is no trace of this site, presumed to have eroded away. BA & KM 1997

DESCRIPTION

SOURCES Mm Desc Text Allen, B & Murphy, K 1997 Milford Haven survey SMR Library

Ph Map OS Pembs 1st Edition 25" XXXIX.8

OTHER SOURCES

PRN 34588 NAME CATSHOLE QUARRY

TYPE Quay PERIOD Post-medieval

NGR SM97370190 COMMUNITY Pembroke

CONDITION Destroyed **STATUS** *None recorded* **FORM** Documents

SUMMARY

Three piers/quays associated with Catshole Quarry located at the end of an inlet were identified from 1st Edition OS. The entire area has now been infilled with rubble and upon one section there is now a road. BA & KM 1997

DESCRIPTION

SOURCES Mm Desc Text Allen, B & Murphy, K 1997 Milford Haven survey SMR Library

PRN 34590 NAME MONKTON

TYPE Lime kiln PERIOD Post-medieval

NGR SM9731101915 COMMUNITY Pembroke

CONDITION Near Destroyed **STATUS** *None recorded* **FORM** Other Structure

SUMMARY

Lime kiln identified from 1st Edition OS. Stone built square lime kiln. Projecting out from bank, approximately 4m high. Now almost entirely covered in rubble and draw holes not seen, pot infilled. BA & KM 1997

DESCRIPTION

SOURCES Mm Desc Text Allen, B & Murphy, K 1997 Milford Haven survey SMR Library

Ph Map OS Pembs 1st Edition 25" XL.9

OTHER SOURCES

PRN 34620 NAME LLANREATH

TYPE Building, Dwelling **PERIOD** Post-medieval **NGR** SM95220334 **COMMUNITY** Pembroke Dock

CONDITION Destroyed STATUS None recorded FORM Building

SUMMARY

Building complex identified from 1st Edition OS. There was no evidence of either the main building or its associated outbuildings surviving. BA & KM 1997

DESCRIPTION

SOURCES Mm Desc Text Allen, B & Murphy, K 1997 Milford Haven survey SMR Library

PRN 34621 NAME LLANREATH

TYPE Boat house PERIOD Post-medieval

NGR SM95220337 COMMUNITY Pembroke Dock

CONDITION Destroyed STATUS None recorded FORM Building

SUMMARY

Boat house identified from 1st Edition OS. There was no evidence of this site surviving. BA & KM 1997

DESCRIPTION

SOURCES Mm Desc Text Allen, B & Murphy, K 1997 Milford Haven survey SMR Library

Ph Map OS Pembs 1st Edition 25" XXXIX.11

OTHER SOURCES

PRN 34622 NAME PEMBROKE DOCK

TYPE Well PERIOD Post-medieval

NGR SM95250337 COMMUNITY Pembroke Dock

CONDITION Not Known **STATUS** *None recorded* **FORM** Other Structure

SUMMARY

Well identified from 1st Edition OS. The site was not visited during fieldwork. BA & KM 1997

DESCRIPTION

SOURCES Mm Desc Text Allen, B & Murphy, K 1997 Milford Haven survey SMR Library

Ph Map OS Pembs 1st Edition 25" XXXIX.11

PRN 34623 NAME PEMBROKE DOCK

TYPE Well PERIOD Post-medieval

NGR SM95450344 COMMUNITY Pembroke Dock

CONDITION Not Known STATUS None recorded FORM Other

Structure

SUMMARY

Well identified from 1st Edition OS. Site not visited during fieldwork. BA & KM 1997

DESCRIPTION

SOURCES Mm Desc Text Allen, B & Murphy, K 1997 Milford Haven survey SMR Library

Ph Map OS Pembs 1st Edition 25" XXXIX.11

OTHER SOURCES

PRN 34624 NAME PEMBROKE DOCK

TYPE Lime kiln **PERIOD** Post-medieval

NGR SM95550358 COMMUNITY Pembroke Dock

CONDITION Destroyed STATUS None recorded FORM Other

Structure

SUMMARY

Lime kiln identified from 1st Edition OS. There is no evidence of this site surviving. Presumably demolished during construction of bomb store, PRN 28456. BA & KM 1997

DESCRIPTION

SOURCES Mm Desc Text Allen, B & Murphy, K 1997 Milford Haven survey SMR Library

Ph Map OS Pembs 1st Edition 25" XXXIX.11

PRN 34625 NAME MOUNT PLEASANT

TYPE Dwelling PERIOD Post-medieval

NGR SM95140332 COMMUNITY Pembroke Dock

CONDITION Destroyed STATUS None recorded FORM Building

SUMMARY

Building named Mount Pleasant identified from 1st Edition OS. There is now a modern building on this site. BA & KM 1997

DESCRIPTION

SOURCES Mm Desc Text Allen, B & Murphy, K 1997 Milford Haven survey SMR Library

Ph Map OS Pembs 1st Edition 25" XXXIX.11

OTHER SOURCES

PRN 34626 NAME PEMBROKE DOCK

TYPE Lime kiln **PERIOD** Post-medieval

NGR SM95510352 COMMUNITY Pembroke Dock

CONDITION Destroyed **STATUS** *None recorded* **FORM** Other Structure

SUMMARY

Two lime kilns identified from 1st Edition OS. There is no evidence of either kilns surviving. BA & KM 1997

DESCRIPTION

SOURCES Mm Desc Text Allen, B & Murphy, K 1997 Milford Haven survey SMR Library

Ph Map OS Pembs 1st Edition 25" XXXIX.11

PRN 34627 NAME PEMBROKE DOCK

TYPE Groyne PERIOD Post-medieval

NGR SM95580371 COMMUNITY Pembroke Dock

CONDITION Near Destroyed **STATUS** *None recorded* **FORM** Other Structure

SUMMARY

Two groynes identified from 1st Edition OS. Four timber uprights exposed along the intertidal stretch, however it is unclear whether these uprights are the remains of the groynes or the nearby timber pond PRN 34628. BA & KM 1997

DESCRIPTION

SOURCES Mm Desc Text Allen, B & Murphy, K 1997 Milford Haven survey SMR Library

Ph Map OS Pembs 1st Edition 25" XXXIX.11

OTHER SOURCES

PRN 34628 NAME PEMBROKE DOCK

TYPE Pond PERIOD Post-medieval

NGR SM95540376 COMMUNITY Pembroke Dock

CONDITION Near Destroyed **STATUS** *None recorded* **FORM** Other Structure

SUMMARY

Timber pond identified from 1st Edition OS. Four timber uprights exposed along the intertidal stretch, however it is unclear wether these uprights are the remains of the pond or the nearby groyne PRN 34627. BA & KM 1997

DESCRIPTION

SOURCES Mm Desc Text Allen, B & Murphy, K 1997 Milford Haven survey SMR Library

PRN 34639 NAME PEMBROKE DOCK

TYPE Fort PERIOD Post-medieval

NGR SM95630393 COMMUNITY Pembroke Dock

CONDITION Intact **STATUS** *None recorded* **FORM** Building

SUMMARY

Fort shown just outside Pembroke Dock defensive barracks in St Mary tithe map. Now gone, part of barracks? BA & KM 1997

DESCRIPTION

SOURCES Mh Map St Mary tithe map Mm Desc Text Allen, B & Murphy, K 1997 Milford Haven survey SMR Library

OTHER SOURCES

PRN 34647 NAME PENNAR

TYPE Dock gate PERIOD Post-medieval

NGR SM96570213 COMMUNITY Pembroke Dock

CONDITION Damaged **STATUS** *HLW* **FORM** Other Structure

SUMMARY

Flood gates identified from SMR Base Map and aerial photographs. All that remains are two concrete blocks with a concrete cill in the centre. On either side of the flood gates there appears to have been an earth bank leading to the main structure from the river banks. However this artificial bank has been breached approximately 10m on either side. BA & KM 1997

DESCRIPTION

SOURCES Mm AP Vertical 1955 Meridian Airmaps 180-200 25474-5 Mm Desc Text Allen, B & Murphy, K 1997 Milford Haven survey SMR Library

Mm GP Murphy, K 1997 DAT97-20-32, DAT97-20-33 Mm GP Murphy, K 1997 Three colour slides GP slide file, one of them under PRN 34995

Ph Map OS 1971 SMR Base Map SM90SE

OTHER SOURCES

PRN 34804 NAME PEMBROKE DOCK

TYPE Decontamination building **PERIOD** Modern **NGR** SM96590375 **COMMUNITY** Pembroke Dock

CONDITION Destroyed **STATUS** *None recorded* **FORM** Building

SUMMARY

Decontamination block identified by Roger Thomas, RT336. This site has been demolished. BA & KM 1997

DESCRIPTION

SOURCES Mm Desc Text Allen, B & Murphy, K 1997 Milford Haven survey SMR Library

Mm Desc Text Thomas, RJC 1994 Survey of 19th and 20th century military buildings of Pembrokeshire

OTHER SOURCES

PRN 34817 NAME HAZELBEACH

TYPE Sea defences **PERIOD** Post-medieval

NGR SM95380493 COMMUNITY Llanstadwell

CONDITION Various STATUS None recorded FORM Other

Structure

SUMMARY

Stone built sea wall, built to protect house. The wall survives in various conditions, along one stretch there is evidence of two parallel lines of foundation stones, highlighting various phases of construction. BA & KM 1997.

SOURCES Mm Desc Text Allen, B & Murphy, K 1997 Milford Haven Survey SMR Library

OTHER SOURCES

PRN 34823 NAME HAZELBEACH

TYPE Wreck PERIOD Modern

NGR SM95080490 COMMUNITY Llanstadwell

CONDITION Damaged STATUS None recorded FORM Other

Structure

SUMMARY

Metal hulk, complete outline exposed, located tight against shoreline possible deliberate positioning, coastline subject to erosion. Hulk is approximately 17m by 5m. Prow SE, stern NW, corroded worst on SW. BA & KM 1997.

DESCRIPTION

SOURCES Mm Desc Text Allen, B & Murphy, K 1997 Milford Haven Survey SMR Library

OTHER SOURCES

PRN 34824 NAME HAZELBEACH

TYPE Well PERIOD Post-medieval

NGR SM95320495 COMMUNITY Llanstadwell

CONDITION Near Intact STATUS None recorded FORM Other

Structure

SUMMARY

Brick vaulted stone walled well? Water seeping from bedrock into enclosed tunnel area. Alongside this is an ornate stone font, collecting water seeping from the bedrock. BA & KM 1997.

SOURCES Mm Desc Text Allen, B & Murphy, K 1997 Milford Haven Survey SMR Library

OTHER SOURCES

PRN 34825 NAME HAZELBEACH

TYPE Quay PERIOD Post-medieval

NGR SM95330493 COMMUNITY Llanstadwell

CONDITION Damaged **STATUS** *None recorded* **FORM** Other

Structure

SUMMARY

Stone built quay, approximately 4m high, now partly destroyed although it is traceable along the beach as single course of foundation stones. BA & KM 1997.

DESCRIPTION

SOURCES Mm Desc Text Allen, B & Murphy, K 1997 Milford Haven Survey SMR Library

OTHER SOURCES

PRN 34826 NAME HAZELBEACH

TYPE Sea defences **PERIOD** Post-medieval **NGR** SM95470499 **COMMUNITY** Llanstadwell

CONDITION Intact **STATUS** *None recorded* **FORM** Other Structure

SUMMARY

Stone built sea wall, defending the vicarage, church and churchyard. The wall is approximately 4m high, there are several timber groynes positioned perpendicular to the wall to protect it, PRN 34827. BA & KM 1997.

SOURCES Mm Desc Text Allen, B & Murphy, K 1997 Milford Haven Survey SMR Library

OTHER SOURCES

PRN 34827 NAME LLANSTADWELL

TYPE Groyne PERIOD Modern

NGR SM95550501 COMMUNITY Llanstadwell

CONDITION Damaged STATUS None recorded FORM Other

Structure

SUMMARY

Wooden squared timber uprights, protruding from stone beach, maximum protrusion approximately 0.4m. Three lines, middle one diagonal to shoreline other two perpendicular. Later phase to protect sea wall PRN 34826. BA & KM 1997.

DESCRIPTION

SOURCES Mm Desc Text Allen, B & Murphy, K 1997 Milford Haven Survey SMR Library

OTHER SOURCES

PRN 34828 NAME LLANSTADWELL

TYPE Building **PERIOD** Post-medieval

NGR SM95610502 COMMUNITY Llanstadwell

CONDITION Damaged **STATUS** *None recorded* **FORM** Building

SUMMARY

Remains of a stone building on top of low cliff. A stone wall approximately 3m high, very overgrown. Evidence of walls and mortar floor eroding out from cliff section. This stretch of shoreline is not protected by a sea wall. The function of the building is unknown. BA & KM 1997.

DESCRIPTION

SOURCES Mm Desc Text Allen, B & Murphy, K 1997 Milford Haven Survey SMR Library

OTHER SOURCES

PRN 34829 NAME LLANSTADWELL

TYPE Boundary stone **PERIOD** Post-medieval

NGR SM95790507 COMMUNITY Llanstadwell

CONDITION Damaged STATUS None recorded FORM Other

Structure

SUMMARY

Two MOD marker stones on shoreline. Limestone blocks, approximately 0.6m high. Inscriptions illegable. BA & KM 1997.

DESCRIPTION

SOURCES Mm Desc Text Allen, B & Murphy, K 1997 Milford Haven Survey SMR Library

OTHER SOURCES

PRN 34830 NAME NEYLAND

TYPE Lime kiln PERIOD Post-medieval

NGR SM95900517 COMMUNITY Neyland

CONDITION Damaged **STATUS** *None recorded* **FORM** Other

Structure

SUMMARY

The drawhole and surrounding wall is all that remains of the kiln. The remainder has been incorporated in corner of garden wall. The top of the kiln has been incorporated into the garden. BA & KM 1997.

DESCRIPTION

SOURCES Mm Desc Text Allen, B & Murphy, K 1997 Milford Haven Survey

SMR Library

OTHER SOURCES

Report Hall, J and Sambrook, P 2011 NEYLAND HUB HERITAGE AND NATURAL ENVIRONMENT AUDIT: PART G NEYLAND COMMUNITY AUDIT

PRN 34831 NAME NEYLAND

TYPE Slipway PERIOD Modern

NGR SM95890511 COMMUNITY Neyland

CONDITION Near Intact **STATUS** *None recorded* **FORM** Other

Structure

SUMMARY

Modern concrete slipway. BA & KM 1997.

DESCRIPTION

SOURCES Mm Desc Text Allen, B & Murphy, K 1997 Milford Haven Survey SMR Library

OTHER SOURCES

PRN 34832 NAME NEYLAND

TYPE Pontoon PERIOD Modern

NGR SM96330478 COMMUNITY Neyland

CONDITION Intact **STATUS** *None recorded* **FORM** Other Structure

SUMMARY

Modern pontoon with rubble dump behind. BA & KM 1997.

DESCRIPTION

SOURCES Mm Desc Text Allen, B & Murphy, K 1997 Milford Haven Survey SMR Library

OTHER SOURCES

PRN 34833 NAME NEYLAND

TYPE Hard PERIOD Modern

NGR SM96390475 COMMUNITY Neyland

CONDITION Intact **STATUS** *None recorded* **FORM** Other Structure

SUMMARY

Hard identified by Roger Thomas, RT255. Hard approximately 50m long, constructed from concrete. Originally MOD, now used by Neyland Yacht Club. BA & KM 1997.

DESCRIPTION

SOURCES Mm Desc Text Allen, B & Murphy, K 1997 Milford Haven Survey SMR Library

Mm Desc Text Thomas, RJC 1994 Survey of 20th and Century Military Building of Pembrokeshire Site No 255-000

OTHER SOURCES

Report Hall, J and Sambrook, P 2011 NEYLAND HUB HERITAGE AND NATURAL ENVIRONMENT AUDIT: PART G NEYLAND COMMUNITY AUDIT

PRN 34834 NAME NEYLAND

TYPE Hard PERIOD Modern

NGR SM96540474 COMMUNITY Neyland

CONDITION Intact **STATUS** *None recorded* **FORM** Other Structure

SUMMARY

Hard identified by Roger Thomas, RT254. Hard approximately 50m long, constructed from concrete. Originally MOD, no longer in use. BA & KM 1997.

DESCRIPTION

SOURCES Mm Desc Text Allen, B & Murphy, K 1997 Milford Haven Survey SMR Library

Mm GP Murphy, K 1997 DAT97-20-2, DAT97-20-3, DAT97-20-19, DAT97-22-20, DAT97-22-21

Mm GP Murphy, K 1997 Three colour slides GP slide file under PRN 24428 Mm Desc Text Thomas, RJC 1994 Survey of 20th and Century Military

Building of Pembrokeshire Site No 254-000

OTHER SOURCES

Report Hall, J and Sambrook, P 2011 NEYLAND HUB HERITAGE AND NATURAL ENVIRONMENT AUDIT: PART G NEYLAND COMMUNITY AUDIT

PRN 34835 NAME NEYLAND

TYPE Military building **PERIOD** Post-medieval

NGR SM96500476 COMMUNITY Neyland

CONDITION Near Intact **STATUS** *None recorded* **FORM** Building

SUMMARY

This building is within the battery site, PRN 24428, identified by Roger Thomas. Stone built, rendered, two storey building, now disused with openings blocked. Originally 19th century, now modified. BA & KM 1997.

DESCRIPTION

SOURCES Mm Desc Text Allen, B & Murphy, K 1997 Milford Haven Survey SMR Library

Mm File Many 2004 Planning application 03-1422 for 3 dwellings on land adjacent to The Bath House and Redan (SAM Pe452)

Mm GP Murphy, K 1997 DAT97-20-2, DAT97-20-3, DAT97-20-18, DAT97-22-21, DAT97-22-23

Mm GP Murphy, K 1997 Four colour slides GP slide file under PRN 24428 Mm File PCC 2004 Approval of planning application 03-1422 with conditions DRF

Mm Desc Text Thomas, RJC 1994 Survey of 20th and Century Military Building of Pembrokeshire

OTHER SOURCES

PRN 34836 NAME NEYLAND

TYPE Wreck PERIOD Post-medieval

NGR SM96570475 COMMUNITY Neyland

CONDITION Damaged **STATUS** *None recorded* **FORM** Other

Structure

SUMMARY

Alongside hard, perpendicular to shoreline-deliberate positioning. Squared ribs, possibly paired, pine/softwood, maximum protrusion 0.4m high. An assortment of iron and wooden pegs used to fix the softwood ceiling and hull planking, also copper nails seen in hull planking. Clinker built. Hulk approximately 17m long and 8m wide. Prow at landward end, mast lying on side down centre section of ship. BA & KM 1997.

DESCRIPTION

SOURCES Mm Desc Text Allen, B & Murphy, K 1997 Milford Haven Survey SMR Library

Mm GP Murphy, K 1997 Two colour slides GP slide file under PRN 24428

Mm GP Murphy, K 1997 One colour slides GP slide file

Mm GP Murphy, K 1997 DAT97-20-20, DAT97-22-21

Mm Desc Text Thomas, RJC 1994 Survey of 20th and Century Military Building of Pembrokeshire

OTHER SOURCES

PRN 34837 NAME NEYLAND

TYPE Slipway PERIOD Modern

NGR SM96650485 COMMUNITY Neyland

CONDITION Intact **STATUS** *None recorded* **FORM** Other Structure

SUMMARY

Modern concrete slipway alongside stone sea wall. BA & KM 1997.

DESCRIPTION

SOURCES Mm Desc Text Allen, B & Murphy, K 1997 Milford Haven Survey SMR Library

OTHER SOURCES

PRN 34838 NAME NEW SOUTH WALES HOTEL

TYPE Hotel PERIOD Post-medieval

NGR SM96560487 COMMUNITY Neyland

CONDITION Destroyed STATUS None recorded FORM Building

SUMMARY

The New South Wales Hotel was built in the 1850's, demolished in 1970 (information obtained from Neyland docklands tourist pannels). BA & KM 1997.

DESCRIPTION

SOURCES Mm Desc Text Allen, B & Murphy, K 1997 Milford Haven Survey SMR Library

OTHER SOURCES

Report Hall, J and Sambrook, P 2011 NEYLAND HUB HERITAGE AND NATURAL ENVIRONMENT AUDIT: PART G NEYLAND COMMUNITY AUDIT

PRN 34839 NAME NEYLAND

TYPE Custom house **PERIOD** Post-medieval

NGR SM96640487 COMMUNITY Neyland

CONDITION Not Known **STATUS** *None recorded* **FORM** Building

SUMMARY

The customs house was built approximately 1870 and demolished 1970, (information obtained from Neyland docklands tourist pannels). BA & KM 1997.

DESCRIPTION

SOURCES Mm Desc Text Allen, B & Murphy, K 1997 Milford Haven Survey SMR Library

OTHER SOURCES

Report Hall, J and Sambrook, P 2011 NEYLAND HUB HERITAGE AND NATURAL ENVIRONMENT AUDIT: PART G NEYLAND COMMUNITY AUDIT

PRN 34840 NAME BRUNEL QUAY

TYPE Quay PERIOD Post-medieval

NGR SM96730490 COMMUNITY Neyland

CONDITION Restored STATUS None recorded FORM Other

Structure

SUMMARY

Stone built quay, built in 1850's as part of railway terminus, (information obtained from Neyland docklands tourist pannels). Roger Thomas identified this quay, RT314. The quay has been restored and landscaped for tourists now. BA & KM 1997.

DESCRIPTION

SOURCES Mm Desc Text Allen, B & Murphy, K 1997 Milford Haven Survey SMR Library

Mm Desc Text Thomas, RJC 1994 Survey of 20th and Century Military Building of Pembrokeshire Site No 314-000

OTHER SOURCES

Report Hall, J and Sambrook, P 2011 NEYLAND HUB HERITAGE AND NATURAL ENVIRONMENT AUDIT: PART G NEYLAND COMMUNITY AUDIT

PRN 34841 NAME NEYLAND

TYPE Findspot PERIOD Post-medieval

NGR SM96710483 COMMUNITY Neyland

CONDITION STATUS *None recorded* **FORM** Finds

SUMMARY

Rails from the original railway are now used as a fence along the quay side PRN 34840. The rails are Brunels design and Barlows rails, (information obtained from Neyland docklands tourist panels). BA & KM 1997.

DESCRIPTION

SOURCES Mm Desc Text Allen, B & Murphy, K 1997 Milford Haven Survey SMR Library

OTHER SOURCES

PRN 34842 NAME NEYLAND

TYPE Bridge PERIOD Modern

NGR SM96880515 COMMUNITY Neyland

CONDITION Intact **STATUS** *None recorded* **FORM** Other Structure

SUMMARY

Modern stone and concrete bridge built in 1911. The public road goes over it. The bridge replaces a footbridge PRN 34535 and a ford PRN 34536. BA & KM 1997.

DESCRIPTION

SOURCES Mm Desc Text Allen, B & Murphy, K 1997 Milford Haven Survey SMR Library

OTHER SOURCES

PRN 34975 NAME BARNLAKE POINT

TYPE Ice factory PERIOD Modern

NGR SM96920523 COMMUNITY Burton

CONDITION Destroyed STATUS None recorded FORM Building

SUMMARY

Ice factory, opened in 1906, demolished in 1975, (information obtained from tourist panels located on site. Now no trace of this building survives. BA & KM 1997.

DESCRIPTION

SOURCES Mm Desc Text Allen, B & Murphy, K 1997 Milford Haven Survey SMR Library

OTHER SOURCES

Report Hall, J and Sambrook, P 2011 NEYLAND HUB HERITAGE AND NATURAL ENVIRONMENT AUDIT: PART A BURTON COMMUNITY AUDIT

PRN 34976 NAME BARNLAKE POINT

TYPE Dock PERIOD Modern

NGR SM96850523 COMMUNITY Burton
CONDITION Near Intact STATUS None recorded FORM Other
Structure

SUMMARY

Substantial concrete boat shaped dock, built to load up trawlers with ice from factory PRN 34975. BA & KM 1997

DESCRIPTION

SOURCES Mm Desc Text Allen, B & Murphy, K 1997 Milford Haven survey SMR Library

OTHER SOURCES

PRN 34977 NAME NEYLAND
TYPE Weir PERIOD Modern

NGR SM96840562 COMMUNITY Neyland

CONDITION Intact **STATUS** *None recorded* **FORM** Other Structure

SUMMARY

Modern stone weir to maintain water levels for marina higher up the pill. Extends full width of the pill and has a marker positioned at either end of the cill. BA & KM 1997

DESCRIPTION

SOURCES Mm Desc Text Murphy K & Allen B 1997 Milford Haven Survey SMR Library

OTHER SOURCES

PRN 34984 NAME WESTFIELD PILL

TYPE Unknown PERIOD Modern

NGR SM96880559 COMMUNITY Burton

CONDITION Near Destroyed **STATUS** *None recorded* **FORM** Other

Structure

SUMMARY

Modern concrete structure, now foundations only, function unknown. BA & KM 1997

DESCRIPTION

SOURCES Mm Desc Text Murphy K & Allen B 1997 Milford Haven Survey SMR Library

OTHER SOURCES

PRN 34985 NAME WESTFIELD PILL

TYPE Trackway, Slipway **PERIOD** Post-medieval

NGR SM96880558 COMMUNITY Burton

CONDITION Restored STATUS None recorded FORM Other

Structure

SUMMARY

The trackway leads down from a steep slope onto the foreshore. Along the foreshore it is represented by a terrace, covered at high water. At the southern end the steep descent is concreted and functions as a slipway. BA & KM 1997

DESCRIPTION

SOURCES Mm Desc Text Murphy K & Allen B 1997 Milford Haven Survey SMR Library

OTHER SOURCES

PRN 34986 NAME BARNLAKE POINT

TYPE Quay PERIOD Post-medieval

NGR SM96910516 COMMUNITY Burton

CONDITION Near Intact **STATUS** *None recorded* **FORM** Other

Structure

SUMMARY

Concrete built quay-landing place for Pembroke ferry. Closed when Cheddar Bridge opened in 1970's. BA & KM 1997

DESCRIPTION

SOURCES Mm Desc Text Allen, B & Murphy, K 1997 Milford Haven survey SMR Library

Mm GP Murphy, K 1997 DAT97-20-21

OTHER SOURCES

PRN 34994 NAME PENNAR

TYPE Quarry PERIOD Post-medieval

NGR SM96490208 COMMUNITY Pembroke Dock

CONDITION Damaged **STATUS** *None recorded* **FORM** Earthwork

SUMMARY

Quarry identified from 1st Edition OS. Quarry pit approximately 50m by 30m and 5m high, now filled with a small lagoon. Becoming a dumping ground for rubbish. BA & KM 1997

DESCRIPTION

SOURCES Mm Desc Text Allen, B & Murphy, K 1997 Milford Haven survey SMR Library

Ph Map OS Pembs 1st Edition 25" XXXIX.8

OTHER SOURCES

PRN 34995 NAME PENNAR

TYPE Wreck PERIOD Post-medieval

NGR SM96590212 COMMUNITY Pembroke Dock

CONDITION Damaged **STATUS** *None recorded* **FORM** Other

Structure

SUMMARY

Prow towards the main channel and the boat is perpendicular to the foreshore. The boat is nestled within the inlet and is probably associated with the shipbuilding, PRN34996 rather than a result of being wrecked. Clinker built, iron fittings with limited concretions, no signs of any wooden pegs, paired ribs 0.30m appart. Ribs squared oak, 0.20m x 0.20m, hull planking 0.30m x 0.20m, ceiling planking0.20m x 0.10m.. BA & KM 1997

DESCRIPTION

SOURCES Mm Desc Text Allen, B & Murphy, K 1997 Milford Haven survey SMR Library

Mm GP Murphy, K 1997 Two colour slides GP slide file Mm GP Murphy, K 1997 DAT97-20-34, DAT97-20-35 Ph Map OS Pembs 1st Edition 25" XXXIX.8

OTHER SOURCES

PRN 34996 NAME PENNAR

TYPE Hospital **PERIOD** Post-medieval

NGR SM96680218 COMMUNITY Pembroke Dock

CONDITION Damaged STATUS None recorded FORM Building

SUMMARY

Post Med stone-built building, now ruined, a corner of one wall stands to first floor. Part of shipbuilding yard, PRN 35865, later converted to an isolation hospital, PRN 35866. BA & KM 1997

DESCRIPTION

SOURCES Mm Desc Text Allen, B & Murphy, K 1997 Milford Haven survey SMR Library

OTHER SOURCES

PRN 34997 NAME PENNAR

TYPE Quay PERIOD Post-medieval

NGR SM96610207 COMMUNITY Pembroke Dock
CONDITION Damaged STATUS None recorded FORM Other
Structure

SUMMARY

Stone built limestone quay with steel holdfasts, reinforcing bars. Now almost collapsed, little left. Part of shipbuilding yard, PRN 35865. BA & KM 1997

DESCRIPTION

SOURCES Mm Desc Text Allen, B & Murphy, K 1997 Milford Haven survey SMR Library

Mm GP Murphy, K 1997 Two colour slides GP slide file Mm GP Murphy, K 1997 DAT97-20-36

OTHER SOURCES

PRN 34999 NAME MONKTON

TYPE Wreck PERIOD Modern

NGR SM97430201 COMMUNITY Pembroke

CONDITION Damaged STATUS None recorded FORM Other

Structure

SUMMARY

Small rowing boat, prow landward, wood construction, approximately 5m long and 3m wide max, squared off at stern, lies within channel silts on edge of channel and within small tributary. BA & KM 1997

DESCRIPTION

SOURCES Mm Desc Text Allen, B & Murphy, K 1997 Milford Haven survey SMR Library

Mm GP Murphy, K 1997 One colour slide GP slide file

OTHER SOURCES

PRN 35000 NAME MONKTON

TYPE Wreck PERIOD Post-medieval

NGR SM97410199 COMMUNITY Pembroke

CONDITION Damaged **STATUS** *None recorded* **FORM** Other

Structure

SUMMARY

Lies diagonally NE-SW, prow to the NE, full length exposed approximately 13m, width 3.5m, clinker built, fe fittings heavily concreted, ribs evenly spaced, timbers eroded. BA & KM 1997

DESCRIPTION

SOURCES Mm Desc Text Allen, B & Murphy, K 1997 Milford Haven survey SMR Library

Mm GP Murphy, K 1997 One colour slide GP slide file under PRN 34999

OTHER SOURCES

PRN 35001 NAME MONKTON

TYPE Wreck PERIOD Modern

NGR SM97190185 COMMUNITY Pembroke

CONDITION Damaged **STATUS** *None recorded* **FORM** Other

Structure

SUMMARY

Small fishing vessel, full length approximately 8m, prow surviving to approximately 3m high. Vessel lying parallel to tributary, prow upstream. Carvel built, steep prow, combination of brass and iron fittings, fine ribbing, two fe braces at prow. Ceiling planking, ribs and hull planking attached by numerous brass rivets. BA & KM 1997

DESCRIPTION

SOURCES Mm Desc Text Allen, B & Murphy, K 1997 Milford Haven survey SMR Library

OTHER SOURCES

PRN 35037 NAME LLANREATH

TYPE Sea defences PERIOD Post-medieval

NGR SM95150335 COMMUNITY Pembroke Dock

CONDITION Damaged **STATUS** *None recorded* **FORM** Other

Structure

SUMMARY

Two short lengths of stone built sea wall, approximately 5m long each, 2m high with beach access in the form a road between. BA & KM 1997

DESCRIPTION

SOURCES Mm Desc Text Allen, B & Murphy, K 1997 Milford Haven survey SMR Library

OTHER SOURCES

PRN 35038 NAME LLANREATH

TYPE Pipeline PERIOD Modern

NGR SM95440346 COMMUNITY Pembroke Dock

CONDITION Intact **STATUS** *None recorded* **FORM** Other Structure

SUMMARY

Modern (sewer?) pipe along foreshore and two concrete protection blocks and steps leading down cliff for access. BA & KM 1997

DESCRIPTION

SOURCES Mm Desc Text Allen, B & Murphy, K 1997 Milford Haven survey SMR Library

OTHER SOURCES

PRN 35039 NAME PEMBROKE DOCK

TYPE Pipeline PERIOD Modern

NGR SM95540372 COMMUNITY Pembroke Dock
CONDITION Intact STATUS None recorded FORM Other Structure

SUMMARY

Concrete outflow pipe. BA & KM 1997

DESCRIPTION

SOURCES Mm Desc Text Allen, B & Murphy, K 1997 Milford Haven survey SMR Library

OTHER SOURCES

PRN 35040 NAME PEMBROKE DOCK

TYPE Findspot PERIOD Post-medieval

NGR SM95550364 COMMUNITY Pembroke Dock
CONDITION STATUS None recorded FORM Finds

SUMMARY

Location of nineteenth century gun on carraige now in car park. BA & KM 1997

DESCRIPTION

SOURCES Mm Desc Text Allen, B & Murphy, K 1997 Milford Haven survey SMR Library

OTHER SOURCES

PRN 35048 NAME PIER HOUSE

TYPE Hotel PERIOD Post-medieval

NGR SM9674304112 COMMUNITY Pembroke Dock

CONDITION Intact STATUS listed building LB 2 FORM Building

SUMMARY

Hotel, three storey, three bayed rendered building with two storey outbuildings-probably stables. Now used as government offices. Mid

nineteenth century. BA & KM 1997.

DESCRIPTION

SOURCES Mm Desc Text Allen, B & Murphy, K 1997 Milford Haven survey SMR Library

Pm Desc Text Cadw 1994 BSAHI-Pembroke Dock p.35 Mm File Many 2004 Planning application 04-0004-LB DRF

OTHER SOURCES

PRN 35049 NAME PEMBROKE DOCK

TYPE Quay PERIOD Post-medieval

NGR SM96690410 COMMUNITY Pembroke Dock

CONDITION Near Intact STATUS None recorded FORM Other

Structure

SUMMARY

Stone built Post Med quay with a modern concrete and steel jetty built at its end. BA & KM 1997.

DESCRIPTION

SOURCES Mm Desc Text Allen, B & Murphy, K 1997 Milford Haven survey SMR Library

OTHER SOURCES

PRN 35050 NAME PEMBROKE DOCK

TYPE Shipyard PERIOD Post-medieval

NGR SM96630375 **COMMUNITY** Pembroke Dock

CONDITION Near Intact STATUS None recorded FORM Other

Structure

SUMMARY

This ship building yard consists of a dry dock, 35051, crane 35052 and a slip 35053. Presently owned by Pembrokeshire County Council, on sale for

redevelopment. BA & KM 1997

DESCRIPTION

SOURCES Mm Desc Text Allen, B & Murphy, K 1997 Milford Haven survey SMR Library

Mm GP Murphy, K 1997 One colour slides GP slide file Mm GP Murphy, K 1997 DAT97-21-36, DAT97-22-3, DAT97-22-4

OTHER SOURCES

PRN 35051 NAME PEMBROKE DOCK

TYPE Dock PERIOD Post-medieval

NGR SM96650375 COMMUNITY Pembroke Dock

CONDITION Near Intact **STATUS** *None recorded* **FORM** Other

Structure

SUMMARY

Stone built dry dock with steel gates in situ. Part of the shipbuilding yard, PRN 35050. BA & KM 1997

DESCRIPTION

SOURCES Mm Desc Text Allen, B & Murphy, K 1997 Milford Haven survey SMR Library

Mm GP Murphy, K 1997 One colour slides GP slide file under PRN 35050 Mm GP Murphy, K 1997 DAT97-21-36, DAT97-22-3, DAT97-22-4

OTHER SOURCES

PRN 35052 NAME PEMBROKE DOCK

TYPE Crane PERIOD Modern

NGR SM96630373 COMMUNITY Pembroke Dock

CONDITION Intact **STATUS** *None recorded* **FORM** Other Structure

SUMMARY

Steel ship building crane. Part of the shipbuilding yard, PRN 35050. BA &

DESCRIPTION

SOURCES Mm Desc Text Allen, B & Murphy, K 1997 Milford Haven survey SMR Library

Mm GP Murphy, K 1997 One colour slides GP slide file under PRN 35050 Mm GP Murphy, K 1997 DAT97-21-36, DAT97-22-3, DAT97-22-4

OTHER SOURCES

PRN 35053 NAME PEMBROKE DOCK

TYPE Slipway PERIOD Modern

NGR SM96680374 COMMUNITY Pembroke Dock

CONDITION Intact **STATUS** *None recorded* **FORM** Other Structure

SUMMARY

Concrete slipway. Part of the shipbuilding yard, PRN 35050. BA & KM 1997

DESCRIPTION

SOURCES Mm Desc Text Allen, B & Murphy, K 1997 Milford Haven survey SMR Library

OTHER SOURCES

PRN 35061 NAME PEMBROKE DOCK

TYPE Barrage balloon site **PERIOD** Modern

NGR SM97340436 COMMUNITY Pembroke Dock

CONDITION Destroyed **STATUS** *None recorded* **FORM** Other

Structure

SUMMARY

Site of barrage balloon identified by Roger Thomas. The site of the installation is a field. Concrete blocks on the foreshore below the site, a concrete (anchor block) block lies in the adjacent field at the point

marked on the base map. BA & KM 1997.

DESCRIPTION

SOURCES Mm Desc Text Allen, B & Murphy, K 1997 Milford Haven survey SMR Library

Mm Desc Text Thomas, RJC 1994 Survey of 19th and 20th century military buildings of Pembrokeshire Site No 252-000

OTHER SOURCES

PRN 35062 NAME PEMBROKE DOCK

TYPE Magazine PERIOD Modern

NGR SM97180427 COMMUNITY Pembroke Dock

CONDITION Near Intact **STATUS** *listed building LB 2* **FORM** Other Structure

SUMMARY

Stone and concrete construction surrounded by a high steel security fence. Now overgrown with blackthorn scrub. Function uncertain as could not be examined in detail. possible reservoir? amunition magazine? BA & KM 1997.

DESCRIPTION

SOURCES Mm Desc Text Allen, B & Murphy, K 1997 Milford Haven survey SMR Library

Pm Desc Text Cadw 1994 BSAHI-Pembroke Dock p.24

OTHER SOURCES

PRN 35063 NAME PEMBROKE DOCK

TYPE Military building **PERIOD** Modern

NGR SM97070421 COMMUNITY Pembroke Dock

CONDITION Damaged **STATUS** *None recorded* **FORM** Building

SUMMARY

Single storey brick and concrete building. Flat concrete roof, two rooms. Function unknown. Military-modern. Now becoming ruinous BA & KM 1997.

DESCRIPTION

SOURCES Mm Desc Text Allen, B & Murphy, K 1997 Milford Haven survey SMR Library

OTHER SOURCES

PRN 35064 NAME PEMBROKE DOCK

TYPE Building PERIOD Modern

NGR SM97040418 COMMUNITY Pembroke Dock

CONDITION Damaged STATUS None recorded FORM Building

SUMMARY

All that remains is a concrete floor slab and brick rubble. BA & KM 1997.

DESCRIPTION

SOURCES Mm Desc Text Allen, B & Murphy, K 1997 Milford Haven survey SMR Library

OTHER SOURCES

PRN 35070 NAME PEMBROKE DOCK

TYPE Magazine PERIOD Post-medieval

NGR SM97180427 COMMUNITY Pembroke Dock

CONDITION Near Intact **STATUS** *listed building LB 2* **FORM** Other Structure

SUMMARY

DESCRIPTION

SOURCES Mm Desc Text Allen, B & Murphy, K 1997 Milford Haven survey SMR Library

Pm Desc Text Cadw 1994 BSAHI-Pembroke Dock p.25

OTHER SOURCES

PRN 35071 NAME PEMBROKE DOCK

TYPE Bollard **PERIOD** Post-medieval

NGR SM96820420 COMMUNITY Pembroke Dock

CONDITION Intact **STATUS** *listed building LB 2* **FORM** Other

Structure

SUMMARY

Two cast iron bollards of late nineteenth century and a canon barrel set up as a bollard. BA & KM 1997

DESCRIPTION

SOURCES Mm Desc Text Allen, B & Murphy, K 1997 Milford Haven survey SMR Library

Pm Desc Text Cadw 1994 BSAHI-Pembroke Dock p.33

Mm GP Murphy, K 1997 DAT97-22-9

Mm GP Murphy, K 1997 One colour slide GP slide file

OTHER SOURCES

PRN 35072 NAME PEMBROKE DOCK

TYPE Warehouse PERIOD Post-medieval

NGR SM96740412 COMMUNITY Pembroke Dock

CONDITION Intact STATUS listed building LB 2 FORM Building

SUMMARY

DESCRIPTION

SOURCES Mm Desc Text Allen, B & Murphy, K 1997 Milford Haven survey SMR Library

Pm Desc Text Cadw 1994 BSAHI-Pembroke Dock p.34

OTHER SOURCES

PRN 35077 NAME CATSHOLE QUARRY

TYPE Quay PERIOD Modern

NGR SM97630203 COMMUNITY Pembroke

CONDITION Near Intact **STATUS** *None recorded* **FORM** Other

Structure

SUMMARY

Modern concrete quay, probable replacement for quay, PRN 34587. BA & KM 1997

DESCRIPTION

SOURCES Mm Desc Text Allen, B & Murphy, K 1997 Milford Haven survey SMR Library

OTHER SOURCES

PRN 35096 NAME BURTON FERRY

TYPE Saw pit PERIOD Post-medieval

NGR SM97920507 COMMUNITY Burton

CONDITION Not Known **STATUS** *None recorded* **FORM** Documents

SUMMARY

Saw pit identified from 1st Edition 6" OS map. The site was not visited during fieldwork (BA & KM 1997) and was not located during further fieldwork. RSR December 2002.

DESCRIPTION

SOURCES Mm Mention Allen, B & Murphy, K 1997 Milford Haven survey SMR Library

Mm Desc Text DAT 2003 Milford Haven Historic Audit report no.2003-93 ACA Reports

Ph Map OS Pembs 1st Edition 6" XL NW

OTHER SOURCES

PRN 35097 NAME PEMBROKE DOCK

TYPE Hospital PERIOD Post-medieval

NGR SM95860348 COMMUNITY Pembroke Dock

CONDITION Not Known **STATUS** *None recorded* **FORM** Building

SUMMARY

Hospital identified by Roger Thomas, RT329. Site not visited during fieldwork. BA & KM 1997

DESCRIPTION

SOURCES Mm Desc Text Allen, B & Murphy, K 1997 Milford Haven survey SMR Library

Mm Desc Text Thomas, RJC 1994 Survey of 19th and 20th century military buildings of Pembrokeshire Site No 329-000

OTHER SOURCES

PRN 35098 NAME RAF PEMBROKE DOCK

TYPE Radio station PERIOD Modern

NGR SM95520341 COMMUNITY Pembroke Dock

CONDITION Not Known, Near Intact STATUS None

recorded FORM Building

SUMMARY

Wireless station identified by Roger Thomas, 328/000, with a square, single storey, three bay bungalow in the centre of the plot. Slate gablet roof. The earlier radio masts have gone, to be replaced by two communications masts. A Pyper 2013

DESCRIPTION

The site was not visited during fieldwork. BA & KM 1997

SOURCES Mm Desc Text Allen, B & Murphy, K 1997 Milford Haven survey SMR Library

Mm Desc Text Thomas, RJC 1994 Survey of 19th and 20th century military buildings of Pembrokeshire Site No 328-000

OTHER SOURCES

Plan Air Ministry 1944 Pembroke Dock Record Site Plan DWG No 2710.44

PRN 35099 NAME PEMBROKE DOCK

TYPE Anti aircraft battery PERIOD Modern

NGR SM95350336 COMMUNITY Pembroke Dock

CONDITION Not Known **STATUS** *None recorded* **FORM** Other Structure

SUMMARY

Light anti aircraft battery identified by Roger Thomas, RT249. The site was not visited during fieldwork. BA & KM 1997

DESCRIPTION

SOURCES Mm Desc Text Allen, B & Murphy, K 1997 Milford Haven survey SMR Library

Mm Desc Text Thomas, RJC 1994 Survey of 19th and 20th century military buildings of Pembrokeshire Site No 249-000

OTHER SOURCES

PRN 35100 NAME BUSH QUARRY

TYPE Quay **PERIOD** Post-medieval

NGR SM97580218 COMMUNITY Pembroke Dock

CONDITION Damaged STATUS None recorded FORM Other

Structure

SUMMARY

Wooden quay associated with Bush Quarry, PRN 20084, located on the eastern side of small inlet off main channel. BA & KM 1997

DESCRIPTION

SOURCES Mm Desc Text Allen, B & Murphy, K 1997 Milford Haven survey SMR Library

Mm GP Murphy, K 1997 Three colour slides GP slide file

OTHER SOURCES

PRN 35101 NAME BUSH QUARRY

TYPE Quay PERIOD Post-medieval

NGR SM97640209 COMMUNITY Pembroke Dock

CONDITION Damaged STATUS None recorded FORM Other

Structure

SUMMARY

Wooden quay associated with Bush Quarry, PRN 20084, located on the edge of the main channel. BA & KM 1997

DESCRIPTION

SOURCES Mm Desc Text Allen, B & Murphy, K 1997 Milford Haven survey SMR Library

OTHER SOURCES

PRN 35865 **NAME** THE MILFORD HAVEN SHIPPING AND ENGINEERING COMPANY LTD

TYPE Shipyard **PERIOD** Post-medieval

NGR SM965021 COMMUNITY Pembroke Dock

CONDITION Various **STATUS** *HLW* **FORM** Complex

SUMMARY

The Milford Haven Shipping and Engineering Company Ltd was established in Jacob's Pill in 1874 and closed in 1885. Several ships were built. The building was later reused as an isolation hospital. KM 1998

DESCRIPTION

SOURCES Mm Desc Text Allen, B & Murphy, K 1997 Milford Haven survey SMR Library

Pm Desc Text Carradice, P 1991 The Book of Pembroke Dock p.68, 2 plates

Pm Desc Text Carradice, P 1992 Pembroke for King and Parliament p.93 Pm Desc Text Peters, S 1905 The story of Pembroke Dock p.53

OTHER SOURCES

PRN 35866 **NAME**

TYPE Infectious diseases hospital **PERIOD** Modern **NGR** SM96670218 **COMMUNITY** Pembroke Dock **CONDITION** Near Destroyed **STATUS** *HLW* **FORM** Building

SUMMARY

In 1905, the building, PRN 34996, of the former shipyard, PRN 35865, were used as an isolation hospital. KM 1998

DESCRIPTION

SOURCES OTHER SOURCES

PRN 36880 NAME PATERCHURCH

TYPE Cemetery **PERIOD** Post-medieval

NGR SM957035 COMMUNITY Pembroke Dock

CONDITION Not Known **STATUS** *None*

recorded FORM Topography

SUMMARY

At least 28 skeletons were discovered close to Pater Church (PRN 3261) during the excavation of construction trenches for the foundations of the dockyard wall. These skeletons were re-interred (PRN 36881) on the site where the hospital was later constructed. EMB based on Mason 1905 and CAA 1844?.

DESCRIPTION

SOURCES Ph Desc Text 1844? Cambrian Archaeological Association excursion report DRF

Mm Desc Text Many 1999 Correspondence relating to PRNs 36880-1 DRF Pm Desc Text Mason, G 1905 Royal Dockyard and Neighbourhood. Historical Sketch DRF

OTHER SOURCES

PRN 36881 NAME PATERCHURCH

TYPE Cemetery PERIOD Post-medieval

NGR SM957035 COMMUNITY Pembroke Dock

CONDITION Not Known **STATUS** *None recorded* **FORM** Documents

SUMMARY

Re-burial site. At least 28 skeletons were discovered (PRN 36880) close to Pater Church (PRN 3261) during the excavation of construction trenches for the foundations of the dockyard wall. These skeletons were re-interred on the site where the hospital was later constructed. EMB based on Mason 1905 and CAA 1844?

DESCRIPTION

SOURCES Ph Desc Text 1844? Cambrian Archaeological Association excursion report DRF

Mm Desc Text Many 1999 Correspondence relating to PRNs 36880-1 DRF for PRN 36880

Pm Desc Text Mason, G 1905 Royal Dockyard and Neighbourhood. Historical Sketch DRF

OTHER SOURCES

PRN 37051 NAME LLANION JETTY

TYPE Jetty PERIOD Modern

NGR SM98160432 COMMUNITY Pembroke Dock

CONDITION Intact **STATUS** *None recorded* **FORM** Other Structure

SUMMARY

Three deep water jetties serving former naval oil fuel depot at Llanion, PRN 8457, and linked to it by a tunnel. They are still in use today, but obviously not for their original purpose. RSR March 1999.

DESCRIPTION

SOURCES Mm List DAT 1999 Milford Haven Historic Audit - Part 1
Pembroke Ferry to Garron Pill Stage 1 Data gathering
Mm Desc Text RCAHM 1978 DRF
Mm List RCAHM 1978 13e,Pe
Pm Desc Text Thomas,R 1994 Survey of 19th and 20th Century Military Buildings of Pembrokeshire

OTHER SOURCES

PRN 37052 NAME CLEDDAU REACH NAVIGATION MARKER

TYPE Navigation aid **PERIOD** Modern

NGR SM98270428 COMMUNITY Pembroke Dock

CONDITION Intact **STATUS** *None recorded* **FORM** Other Structure

SUMMARY

A modern navigation marker made of metal, indicating the mouth of Cosheston Pill. RSR March 1999

DESCRIPTION

SOURCES Mm List DAT 1999 Milford Haven Historic Audit - Part 1 Pembroke Ferry to Garron Pill Stage 1 Data gathering

OTHER SOURCES

CPAT 2007 Waterloo Public Amenity Site, Nr Pembroke Dock, Pembrokeshire DRF

PRN 37053 NAME LLANION PILL PIERTYPE Pier PERIOD Post-medieval

NGR SM98210374 COMMUNITY Pembroke Dock
CONDITION Not Known STATUS None recorded FORM Documents

SUMMARY

Shown on 1st edition OS 6" map of 1881 but not on subsequent editions. A wooden pier extending north eastwards from a causeway constructed from the junction of Lanion and Kingswood Pills. By the time of the publication of the 2nd edition 6" OS map these structures had been replaced by a military rifle range, PRN 37448. An engine shed is marked at the seaward end of the pier, evidently built out across the intertidal saltings of the shallow Lanion Pill in order to gain access to the narrow deep water channel of Cosheston Pill. RSR & HJ April 1999.

DESCRIPTION

SOURCES Mm List DAT 1999 Milford Haven Historic Audit - Part 1 Pembroke Ferry to Garron Pill Stage 1 Data gathering Ph Map OS 1881 Pembs XL.I 6"

OTHER SOURCES

CPAT 2007 Waterloo Public Amenity Site, Nr Pembroke Dock, Pembrokeshire DRF

PRN 37054 NAME WATERLOO CEMETERY

TYPE Cemetery PERIOD Modern

NGR SM98000354 COMMUNITY Pembroke Dock

CONDITION STATUS *None recorded* **FORM** None

SUMMARY

A large grid-planned municipal cemetery established between 1881 & 1909, with an entrance lodge and mortuary chapels on the south side of Lanion Pill. Marked on the 2nd edition 6" OS map of 1909 and all subsequent OS maps. RSR & HJ April 1999

DESCRIPTION

SOURCES Mm List DAT 1999 Milford Haven Historic Audit - Part 1 Pembroke Ferry to Garron Pill Stage 1 Data gathering Pm Map OS 1909 Pembs Sheet XL NW 6" 2nd Edition

OTHER SOURCES

CPAT 2007 Waterloo Public Amenity Site, Nr Pembroke Dock, Pembrokeshire DRF

PRN 37055 NAME LLANION PILL SMITHY

TYPE Blacksmiths workshop **PERIOD** Post-medieval

NGR SM98250357 COMMUNITY Pembroke Dock

CONDITION Not Known **STATUS** *None recorded* **FORM** Documents

SUMMARY

Shown on 1st edition OS 6" map of 1881 but has become "Shore Cottage", PRN 37056, on 2nd edition OS 6" map. RSR March 1999.

DESCRIPTION

SOURCES Mm List DAT 1999 Milford Haven Historic Audit - Part 1 Pembroke Ferry to Garron Pill Stage 1 Data gathering Ph Map OS 1881 Pembs XL.I 6"

OTHER SOURCES

CPAT 2007 Waterloo Public Amenity Site, Nr Pembroke Dock, Pembrokeshire DRF

PRN 37056 NAME SHORE COTTAGE

TYPE Cottage PERIOD Modern

NGR SM98250357 COMMUNITY Pembroke Dock

CONDITION Destroyed **STATUS** *None recorded* **FORM** Building

SUMMARY

Shore Cottage is shown as a building on 2nd edition OS 6" map of 1909 but not on subsequent editions. May have been converted from the former smithy, PRN 37055. RSR March 1999.

DESCRIPTION

SOURCES Mm List DAT 1999 Milford Haven Historic Audit - Part 1 Pembroke Ferry to Garron Pill Stage 1 Data gathering Pm Map OS 1909 Pembs Sheet XL NW 6"

OTHER SOURCES

CPAT 2007 Waterloo Public Amenity Site, Nr Pembroke Dock, Pembrokeshire DRF

PRN 37445 **NAME** PEMBROKE FERRY

TYPE Ferry crossing **PERIOD** Medieval, Post-medieval

NGR SM97650467 **COMMUNITY** Pembroke Dock

CONDITION Not Known **STATUS** *None recorded* **FORM** Documents

SUMMARY

The route of the "Burton-Pembroke" ferry is of medieval origins and was probably in use well into the 20th century. The ferry was an essential link in the route between Pembroke and Haverfordwest. The only surviving physical trace of the ferry embarkation point today is a slip down to the waters edge close to the Ferry Inn pub on the Burton side of the river. HJ April 1999.

DESCRIPTION

SOURCES Mm List DAT 1999 Milford Haven Historic Audit - Part 1 Pembroke Ferry to Garron Pill Stage 1 Data gathering Pm Map Rees,W 1932 S.Wales & Border in 14th c. SW Sheet **OTHER SOURCES**

PRN 37446 NAME WATERLOO REFUSE DISPOSAL SITE

TYPE Refuse disposal site PERIOD Modern

NGR SM97800377 COMMUNITY Pembroke Dock

CONDITION Not Known **STATUS** *None recorded* **FORM** Other Structure

SUMMARY

A former rubbish tip over saltings within the former Llanion pill, developed from the expansion of settlement at Llanion and Waterloo from the late 19th century. The land was reclaimed in 1984 as part of the Pembroke Dock Enterprise Zone programmes and is now the site of the Cleddau Reach Business Park. Former features and land usage are not individually referenced here, but see 1st & 2nd edition 6" OS maps of 1869 and 1909.

DESCRIPTION

SOURCES Mm List DAT 1999 Milford Haven Historic Audit - Part 1
Pembroke Ferry to Garron Pill Stage 1 Data gathering
Ph Map OS 1869 Pembs Sheet XL NW 6" 1st Edition
Pm Map OS 1909 Pembs Sheet XL NW 6" 2nd Edition
Pm Map OS 1971 Pembs Sheet SM90SE 1:10,000

OTHER SOURCES

CPAT 2007 Waterloo Public Amenity Site, Nr Pembroke Dock, Pembrokeshire DRF Many 2008 Waterloo Public Amenity Site DRF

PRN 37447 NAME WATERLOO QUAY

TYPE Sea defences, Slipway PERIOD Modern

NGR SM98270380 COMMUNITY Pembroke Dock

CONDITION Intact **STATUS** *None recorded* **FORM** Other Structure

SUMMARY

The Waterloo Quay Industrial Development Project combined with the new waterfront industrial and leisure area known generally as Cleddau Reach covers a large part of what was formerly Llanion Pill (See also PRN 37446 Waterloo Refuse Tip) and is, therefore, largely reclaimed land. This complex has formed a new coastal edge made up of a concrete sea wall and slip way for water access. The development is part of the Pembroke Dock Enterprise Zone created in 1984. The seawall encloses new car parking space. HJ & RSR April 1999.

DESCRIPTION

SOURCES Mm List DAT 1999 Milford Haven Historic Audit - Part 1 Pembroke Ferry to Garron Pill Stage 1 Data gathering Mm GP DAT 1999 2 Colour print in DFR for PRN

OTHER SOURCES

CPAT 2007 Waterloo Public Amenity Site, Nr Pembroke Dock, Pembrokeshire DRF

PRN 37448 NAME LLANION PILL RIFLE RANGE

TYPE Firing range **PERIOD** Post-medieval, Modern

NGR SM98270360 COMMUNITY Pembroke Dock

CONDITION Not Known **STATUS** *None recorded* **FORM** Documents

SUMMARY

A military rifle range assumed to have been established following the construction of Llanion barracks, PRN 24446. A rifle range of 500 & 200 yards is shown on the 2nd edition 6" OS map of 1909 occupying a spur of made ground which has replaced the causeway and wooden pier, PRN 37053. Two target areas are indicated, one 200 yards on the N side of Llanion Pill, the second (marked Target) on the steep wooded west side of the junction of Cosheston Pill and the main Daugleddau channel. The range was presumably short-lived pre-dating as it does the establishment of the Naval oil fuel depot complex, PRN 8451. HJ April 1999.

DESCRIPTION

SOURCES Mm List DAT 1999 Milford Haven Historic Audit - Part 1 Pembroke Ferry to Garron Pill Stage 1 Data gathering Pm Map OS 1909 Pembs Sheet XL NW 2nd Edition 6"

OTHER SOURCES

CPAT 2007 Waterloo Public Amenity Site, Nr Pembroke Dock, Pembrokeshire DRF

PRN 37449 NAME KINGSWOOD FARM

TYPE Settlement **PERIOD** Medieval, Post-medieval

NGR SM98370320 COMMUNITY Pembroke

CONDITION STATUS *None recorded* **FORM** None

SUMMARY

A complex of farm buildings possibly on the site of a knight's fee of the same name marked on Rees's map. Also the name of a pill and a block of woodland. In Charles, BG (1992) there is reference to a "kyngeswode", in 1326, "so called because the earldom of Pembroke was often in the king's hands". HJ April 1999.

DESCRIPTION

SOURCES Pm Desc Text Charles, BG 1992 The Place-Names of

Pembrokeshire Vol. 2, p. 721

Mm List DAT 1999 Milford Haven Historic Audit - Part 1 Pembroke Ferry to

Garron Pill Stage 1 Data gathering

Ph Map OS 1881 Pembs Sheet XL NW 6" 1st Edition

Pm Map OS 1909 Pembs Sheet XL NW 6" 2nd Edition

Pm Map OS 1971 SM90SE

Pm Map Rees, W 1932 S. Wales & Border in the 14th Century SW sheet

OTHER SOURCES

File Many 2000 Outbuildings at Kingswood Farm, Pembroke Conversion

PRN 37450 NAME FERRY WOOD QUARRY

TYPE Sandstone quarry **PERIOD** Post-medieval

NGR SM98230427 COMMUNITY Pembroke Dock

CONDITION STATUS *None recorded* **FORM** None

SUMMARY

A quarry, probably for Old Red Sandstone, marked on the 2nd edition 6" OS map of 1909 and situated on the western promontory, within Ferry Wood, at the mouth of Cosheston Pill. The exact location is uncertain from the cartographic evidence, however there is a distinct possibility that the quarry was located on the coast in the cliffs where the naval jetties, PRN 37051 were constructed. RSR April 1999.

DESCRIPTION

SOURCES Mm List DAT 1999 Milford Haven Historic Audit - Part 1 Pembroke Ferry to Garron Pill Stage 1 Data gathering Pm Map OS 1909 Pembs Sheet XL NW 6" 2nd Edition

OTHER SOURCES

CPAT 2007 Waterloo Public Amenity Site, Nr Pembroke Dock, Pembrokeshire DRF

PRN 37451 NAME ST.MARY/COSHESTON PARISH BOUNDARY

TYPE Parish boundary PERIOD Medieval, Post-medieval, Modern

NGR SM98700376 COMMUNITY Pembroke Dock

CONDITION STATUS None recorded FORM Documents

SUMMARY

Parish boundary between the parishes of Pembroke St.Mary and Cosheston. The deep water channel down Cosheston Pill delineates the parish boundaries. Changes in the course of the channel are presumably reflected in the changing line of the boundary on earlier maps. HJ April 1999.

DESCRIPTION

SOURCES Mm List DAT 1999 Milford Haven Historic Audit - Part 1 Pembroke Ferry to Garron Pill Stage 1 Data gathering Pm Map OS 1971 Sheet SM90SE

OTHER SOURCES

CPAT 2007 Waterloo Public Amenity Site, Nr Pembroke Dock, Pembrokeshire DRF

PRN 38327 NAME CAMBRIA HOUSE; BUSH STREET NO.50

TYPE House PERIOD Post-medieval

NGR SM9678803310 COMMUNITY Pembroke Dock

CONDITION Intact STATUS listed building LB 2 FORM Building

SUMMARY

Listed as one of a pair of buildings forming the end of an unusually grand row of late Georgian style buildings CADW 1999

DESCRIPTION

SOURCES Pm Drawing 1987 Pembroke Dock p.64 Mm Plan Acanthus Holden Planning App 00-26-LB survey and proposed elevations DRF

Mm Desc Text CADW 1999 BSAHI Listed Building description ^DRF

OTHER SOURCES

PRN 38328 NAME RHIANNON HOUSE

TYPE House PERIOD Post-medieval

NGR SM9679403310 COMMUNITY Pembroke Dock

CONDITION Intact **STATUS** *None recorded* **FORM** Building

SUMMARY

Rhiannon House in Pembroke Dock is a 3-storey Georgian style building dating from about 1850.

DESCRIPTION

SOURCES OTHER SOURCES

PRN 4509 NAME NEYLAND PILLAR BOX

TYPE Pillar box PERIOD Post-medieval

NGR SM9656404911 COMMUNITY Neyland

CONDITION Intact STATUS listed building 13011 II FORM Other

Structure

SUMMARY

DESCRIPTION

Built 1865*

SOURCES Mm List RCAHM 1976 11e,PE

OTHER SOURCES

Report Hall, J and Sambrook, P 2011 NEYLAND HUB HERITAGE AND NATURAL ENVIRONMENT AUDIT: PART G NEYLAND COMMUNITY AUDIT

PRN 4511 NAME TERRACE THE

TYPE Port office **PERIOD** Post-medieval

NGR SM96010360 COMMUNITY Pembroke

CONDITION Intact STATUS listed building LB 2 FORM Building

SUMMARY

c.1820-1830 two storey with basement limestone ashlar with quoined corners. Four bay flanked by single bay entrances/stair turrets at either end. Canopy over doorways with scroll brackets. String course at 1st floor cill level. Cornice with low parapet. Hipped corrugated asbestos roof limestone ashlar stacks. RJC Thomas 27-11-93.

DESCRIPTION

Early to mid C19th. Captain Superintendents Office.

SOURCES Mm List DAT 1984 CR 7224

Mm GP Murphy, K 1997 DAT97-22-14

Mm GP Murphy, K 1997 One colour slide GP slide file

Mm Desc Text RCAHM 1974 DRF

Mm List RCAHM 1974 18b, PE

Mm List RCAHM 1976 10f, PE

Mm Record Form Thomas, R 1994 Disused Military Buildings Study Site 064-000, DRF

Pm Desc Text Thomas, R 1994 Survey of 19th and 20th century Military Buildings of Pembrokeshire

Pm List WO 1981 BSAHI-Pembroke Dock p.70

OTHER SOURCES

PRN 4512 NAME DOCKYARD THE

TYPE Guardhouse, Port office **PERIOD** Post-medieval

NGR SM96030364 COMMUNITY Pembroke

CONDITION Intact STATUS listed building LB 2 FORM Building

SUMMARY

c.1820-1830 two storey five bay coursed limestone rubble with ashlar quoins and dressing hipped slate roof. Square plan with projecting wings. Central three bays have a portico supported on four limestone columns. Gibb's style windows to 1st floor. Central chimney stack. RJC Thomas 27-11-94.

DESCRIPTION

Built mid C19th. Cash office.

SOURCES Mm List DAT 1984 CR 7224

Mm GP Murphy, K 1997 DAT97-22-14

Mm GP Murphy, K 1997 One colour slide GP slide file under PRN 4511

Mm Desc Text RCAHM 1974 DRF

Mm List RCAHM 1974 18b, PE

Mm List RCAHM 1976 10f, PE

Pm Desc Text Thomas, R 1994 Survey of 19th and 20th century Military Buildings of Pembrokeshire

Mm Record Form Thomas, R 1994 Disused Military Buildings Study Site 064-011, DRF

Pm List WO 1981 BSAHI-Pembroke Dock p.71

OTHER SOURCES

PRN 4513 NAME PEMBROKE HAVEN YACHT CLUB

TYPE Custom house PERIOD Post-medieval

NGR SM9677204172 COMMUNITY Pembroke Dock

CONDITION Intact STATUS listed building 6447 II FORM Building

SUMMARY

DESCRIPTION

Built early to mid C19th.

SOURCES Mm Desc Text RCAHM DRF Mm List RCAHM 18b,PE Mm List RCAHM 1976 10f,PE

OTHER SOURCES

PRN 4514 NAME ROYAL DOCKYARD

TYPE Timber pond PERIOD Post-medieval

NGR SM95980378 COMMUNITY Pembroke Dock

CONDITION Not Known STATUS listed building LB 2 FORM Other

Structure

SUMMARY

DESCRIPTION

Shown on OS map 1864. Pond with walls of dressed masonry used for soaking timbers. Stone rampart.

Mm List DAT 1984 CR 7224 Mm List RCAHM 1974 18b,PE Mm Desc Text RCAHM 1974 DRF Mm List RCAHM 1976 17d,PE

OTHER SOURCES

PRN 4516 NAME PEMBROKE DOCK WALL

TYPE Boundary wall **PERIOD** Post-medieval

NGR SM95800352 COMMUNITY Pembroke

CONDITION Near Intact **STATUS** *listed building LB 2* **FORM** Other Structure

SUMMARY

c.1812-1844 Limestone wall enclosing the Royal Dockyard to the west south and east approx height 12 feet 3.66m and 2 feet 0.61m wall thickness. Random and coursed limestone rubble with stone capping. Rebuilt in places due to bomb damage. RJC Thomas 05-12-93

DESCRIPTION

SOURCES Pm Desc Text 1993 Deserted Bastions ISBN 0 905978 315

Pm Desc Text Cadw 1994 BSAHI-Pembroke Dock p.44

Pm Desc Text Carradice, P 1991 The Book of Pembroke Dock Barracuda Books. ISBN 0 86023 4843

Mm List DAT 1976 CR 7228

WITH LIST DAT 1970 CR 7220

Mm List DAT 1984 CR 7224,24429, Milford Haven Defences

Pm Desc Text Davies, Goddard, Scott, Evans 1987 P D Days Pembroke Dock TC

Pm Desc Text Peters, S 1905 The History of Pembroke Dock

Pm Desc Text Phillips, L 1993 Pembroke Dockyard Pemb County History,

Vol IV, p.152-173

Mm Desc Text RCAHM 1974 DRF

Mm List RCAHM 1974 18b, PE

Mm List RCAHM 1976 9f, PE

Mm Record Form Thomas, R 1994 Disused Military Buildings Study Site 064-056, DRF

Pm Desc Text Thomas, R 1994 Survey of 19th and 20th century Military Buildings of Pembrokeshire

OTHER SOURCES

PRN 4517 NAME DEFENSIBLE BARRACKS

TYPE Barracks, Fort PERIOD Post-medieval

NGR SM96100310 COMMUNITY Pembroke Dock

CONDITION Not Known **STATUS** *listed building LB 2, scheduled ancient monument PE379* **FORM** Building

SUMMARY

DESCRIPTION

Octagonal stone fort surrounded by moat. Built 1844-5. RCAHM NMR NGR wrong. G Williams R Fenton mentions construction work having started c. 1800 (?) Wees

SOURCES Pm Mention 1983 DRF W.Telegraph, 3-3-1983

Mm GP 1987 Colour Slide under 24429

Mm Note Benson, D 1993 SAM file

Mm Letter Benson, DG 1986 Re, Scheduled Monument Consent Application for Change of Use, SAM file

Mm Letter Benson, DG 1986 Re, Planning Application submitted to SPDC for conversion of north wing to hotel accomodation, 12.5.87, SAM file Mm Letter Benson, DG 1987 Re, Defensible Barracks-hotel accomodation 27 May, 87, SAM file

Mm Desc Text CADW 1987 AM107 SAM File Pe 379

Mm Desc Text Cadw 1999 AM107 SAM file, PE379 (PEM)

Ph Mention Fenton, R 1811 Hist. Tour Through Pemb 1903 Edition, p. 151 Mm Letter Hopkins, L 1987 Re, Defensible Barracks, hotel accomodation 17.6.87, SAM file

Mm Letter James, H 1987 Re, Defensible Barracks hotel application 25.6.87, SAM file

Mm AP Oblique James, T 19, 2, 86 AP 86 45, 22

Pm Mention John, B 1981 Milford Haven Waterway p.15

Mm File Many 1987 SMC SAM File

Mm AP Oblique Musson, CR 1993 AP93-1.32 Close up from NW

Mm List OS 1978 SM90 SE35

Mm Letter Old Defensible Barracks Ltd 1986 Re, Scheduled Monument

Consent Application for change of use in accordance with attached

Planning Consent, SAM file

Mm Plan Pembroke Design Limited 1986 Conversion to hotel

accomodation SAM file

Mm AP Vertical RAF 1946 106G-UK-1625, frames 4359-4360

Mm List RCAHM 1974 18b, PE

Mm Desc Text RCAHM 1974 DRF

Mm List RCAHM 1976 9f, PE

Mm Desc Text Rees, SE 1981 Pemb. SAMs No. 379

Mm AP Oblique TAJ 1986-2 Colour slide SM90SE

Mm Record Form Thomas, R 1994 Site No. 051-000, DRF

Pm Desc Text Thomas, R 1994 A survey of 19th and 20th century Military

Buildings of Pembrokeshire SMR Library

Pm List WO 1981 BSAHI-Pembroke Dock p.77

OTHER SOURCES

Aerial photograph (digital) James, T SM90SE007.jpg

Aerial photograph (digital) James, T SM90SE013.jpg

Aerial photograph (digital) James, T 1990 SM90SE015.jpg

Aerial photograph (digital) James, T SM90SE017.jpg

Aerial photograph (digital) James, T 1991 SM90SE023.jpg

Article Lee Day 2010 Pick up a piece of military history for just £350,00

Documents CADW 2011 Notification of Scheduling: Defensible Barracks, Pembroke Dock

Article George, M 2012 Seventieth anniversary of 'unexplained accident' that claimed 19 lives: Tributes paid to victims of tragedy

PRN 4521 NAME ST PATRICK'S

TYPE Church PERIOD Post-medieval

NGR SM96280262 COMMUNITY Pembroke

CONDITION Intact **STATUS** *None recorded* **FORM** Building

SUMMARY

DESCRIPTION

SOURCES Mm List OS 1965 SM90 SE(M5) Mm List RCAHM 1976 8c, PE

OTHER SOURCES

PRN 4522 NAME ST JOHN'S

TYPE Church PERIOD Post-medieval

NGR SM96750332 COMMUNITY Pembroke

CONDITION Intact **STATUS** *None recorded* **FORM** Building

SUMMARY

DESCRIPTION

SOURCES Pm Desc Text 1912-13 WWHR Vol.III,p.239-40 Pm List 1984 St Davids Diocesan Yearbook Mm AP Oblique James,TA 1978 TAJ-AP-SM9603 Colour slide Mm List RCAHM 1976 8c,PE

OTHER SOURCES

PRN 4523 NAME ROYAL NAVAL DOCKYARD CHAPEL; GARRISON CHAPEL

TYPE Chapel PERIOD Post-medieval

NGR SM96270348 COMMUNITY Pembroke Dock

CONDITION Restored **STATUS** *listed building LB 2*, scheduled ancient monument PE381* **FORM** Building

SUMMARY

1831-34 tall single storey chapel five tall round-headed windows between pilasters in each side wall (north & south). West elevation wide flight of steps lead to a pedimented tetrastyle portico in antis three tall narrow doors flanking bays are recessed. Square pilastered bellcotte surmounted by lead clad timber dome. RJC Thomas 27-11-93; Notified by CADW that the chapel was de-scheduled c1999. MM based on R.Turner 2003.01.10

DESCRIPTION

Was a chapel, then garrison theatre, then museum.

SOURCES Pm Mention 1983 DRF W.Telegraph, 7-4-1983

Pm Desc Text 1993 Deserted Bastions ISBN 0 905978 315

Mm File Benson, DG 1989 Letter from Don Benson to Mrs. Hanson re. SMC Application SAM File

Mm Desc Text CADW 1987 AM107 SAM File Pem 381

Mm File CADW 1989 Statement of Inspectorate of Ancient Monuments re.

SMC Application to demolish Chapel SAM File

Mm File CADW 1989 Letter to Catalina Properties refusing SMC consent to demolish Chapel SAM File

Mm File CADW 1989 Letter to DAT requesting Trust to produce evidence at Hearing regarding SMC application to demolish Chapel SAM File

Mm File CADW 1989 Letter to DAT Notifying Trust of Date and Venue of Hearing re. SMC Application to demolish Chapel SAM File

Mm file CADW 1989 Letter to DAT from CADW informing Trust of the Application being withdrawn SAM File

Mm File CADW 1989 SMC Application SAM File

Mm Letter CADW 1991 Cancellation of SMC application - public enquiry SAM File

Mm File CADW 2000 Notification of descheduling SAM file

Mm Desc Text Cadw 1999 AM107 SAM file, PE381 (PEM)

Pm Desc Text Caradice, P 1991 The Book of Pembroke Dock Barracuda Books, ISBN 0 86023 4843

Mm Note DAT Note from Director Noifying that the application for SMC by Govan Davies has been withdrawn SAM File

Mm List DAT 1984 CR 7224

Mm File DAT 1989 Letter from D.G. Benson to the Pembroke Dock Civic Society re. Garrison Chapel SAM File

Mm File DAT 1989 Letter from D.G. Benson to Mr. J.H. Chadwick

Pembroke Dock, Garrison Chapel Inquiry SAM File

Pm Desc Text Davies, Goddard, Scott, Evans 1987 P D Days Pembroke Dock TC

Mm File Dyfed C.C. 1989 Letter to CADW re. SMC SAM File

Mm AP Oblique James, T 19.2.86 AP86.45.21

Mm AP Oblique James, TA 1978 TAJ-AP-SM9603 Colour slide

Mm File Mason, T 1989 Letter to CADW re. Garrison Chapel SAM File

Mm AP Oblique Musson, CR 1993 AP93-1.23 Good low level view through

leafless trees from SE, nb good shot of market in foreground

Mm AP Oblique Musson, CR 1993 AP93-1.24

Mm AP Oblique Musson, CR 1993 AP93-1.25 Good low level view through leafless trees from S, market (20073) at top

Mm List OS 1978 SM90 SE34

Mm File Orchard MP 1989 Letter objecting to deomolition SAM File

Mm File Pembroke Dock Civic Society 1989 Letter to numerous bodies re. Chapel SAM File

Mm File Pembroke Dock Town Council 1989 Letter to CADW re. SMC Application SAM File

Mm File Pembroke Museum 1989 Letter to CADW from R.A. Kennedy SAM File

Pm Desc Text Peters, S 1905 The History of Pembroke Dock

Pm Desc Text Phillips, L 1993 Pembroke Dockyard Pemb County History, Vol IV, p.152-173

Mm List RCAHM 1974 18b, PE

Mm Desc Text RCAHM 1974 DRF

Mm List RCAHM 1976 8c.PE

Mm File RCAHM 1989 Letter from A.J.Parkinson to CADW SAM File

Mm Desc Text Rees, SE 1981 Pemb. SAMs No. 381

Mm File South Pembs District Council 1989 Letter to CADW re. SMC SAM File

Pm Desc Text Thomas, R 1994 Survey of 19th and 20th century Military Buildings of Pembrokeshire

Mm Record Form Thomas, R 1994 Disused Military Buildings Study Site 064-000, DRF

Pm List WO 1981 BSAHI-Pembroke Dock p.70,83

Pm Desc Text Western Telegraph 1989 historic Chapel's fate in Balance 30:8:1989,photograph,DRF

Pm Mention Western Telegraph 2001 Chapel owners may be forced to sell SAM file, Pe381

Pm Mention Western Telegraph 2002 Town's buildings are being restored to their former glory DRF

OTHER SOURCES

PRN 46052 **NAME**

TYPE Findspot PERIOD Unknown

NGR SM978028 COMMUNITY Pembroke Dock

CONDITION STATUS *None recorded* **FORM** Finds

SUMMARY

Findspot for a ring appearing to be gold. PR 2002 based on Howells, MS, 2000.

DESCRIPTION

SOURCES Mm Desc Text Howells, MS Acknowledgement of Report of Find H.M. Coroner for Pembrokeshire

OTHER SOURCES

PRN 46412 NAME BURTON FERRY NATO QUAY

TYPE Quay PERIOD Modern

NGR SM98200478 COMMUNITY Burton

CONDITION Near Intact **STATUS** *None recorded* **FORM** Other Structure

SUMMARY

A rectangular quay of steel trough piling construction built circa 1951 for the Royal Navy and NATO forces. Now disused but in good condition. The quay measures some 200m wide and extends 100m out into the waterway; it has an asphalt road surface and is some 4m high. It encloses the mud flats to the rear and appears as a hollow rectangle in plan. RSR December 2002.

DESCRIPTION

SOURCES Mm Desc Text DAT 2003 Milford Haven Historic Audit report no.2003-93 ACA Reports

Pm Map OS 1975 SM90SE

Mm Database Thomas, R 1997 RT. Dbf Foxpro Database

OTHER SOURCES

Report Hall, J and Sambrook, P 2011 NEYLAND HUB HERITAGE AND NATURAL ENVIRONMENT AUDIT: PART A BURTON COMMUNITY AUDIT

PRN 46413 **NAME** BURTON FERRY LANDING STAGE **TYPE** Landing place **PERIOD** Modern

NGR SM9843004827 COMMUNITY Burton
CONDITION Near Destroyed STATUS scheduled ancient monument
SAM PE531 FORM Other Structure

SUMMARY

Remnants of a Second World War landing stage for naval vessels. All that remains now are two wooden piles and two concrete bases some 4m apart visible on the pebble shore. Some 10m behind these, however, is a rectangular concrete apron of slightly sloping concrete, measuring circa 65m by 30m which was obviously an integral component of the landing stage arrangement in use during the war. RSR December 2002.

DESCRIPTION

SOURCES Mm Desc Text DAT 2003 Milford Haven Historic Audit report no.2003-93 ACA Reports

Pm Map OS 1975 SM90SE

Mm Database Thomas, R 1997 RT. Dbf Foxpro

OTHER SOURCES

CADW 2008 Notification of scheduling A-CAM 001-01-7959-00 CADW 2008 AM107

Report Hall, J and Sambrook, P 2011 NEYLAND HUB HERITAGE AND NATURAL ENVIRONMENT AUDIT: PART A BURTON COMMUNITY AUDIT

PRN 46429 NAME BURTON FERRY

TYPE Slipway PERIOD Modern

NGR SM97960490 COMMUNITY Burton

CONDITION Intact **STATUS** *None recorded* **FORM** Other Structure

SUMMARY

A modern concrete slipway on the shoreline in front of Burton Ferry sewerage works. RSR December 2002.

DESCRIPTION

SOURCES
OTHER SOURCES

PRN 46430 NAME BURTON FERRY; PEMBROKE FERRY

TYPE Ferry crossing **PERIOD** Medieval, Post-medieval, Modern

NGR SM97890509 COMMUNITY Burton

CONDITION Destroyed **STATUS** *None recorded* **FORM** Documents

SUMMARY

The village gets its name from the ferry which used to embark from this beach to cross the Cleddau to Pembroke Ferry. On the 1st and 2nd edition 6" Ordnance Survey maps this place was also named Pembroke Ferry. An information panel at the location says that ferrymen used to row children to and from school in Pembroke Dock; also on two days each week Llangwm fisherwomen used to be taken across to sell their fish from here, leaving their donkeys and carts in fields next to the Jolly Sailor public house. The ferry service ceased in the 1950s and all that remains today is a slipway close to the pub. RSR December 2002.

DESCRIPTION

SOURCES OTHER SOURCES

Report Hall, J and Sambrook, P 2011 NEYLAND HUB HERITAGE AND NATURAL ENVIRONMENT AUDIT: PART A BURTON COMMUNITY AUDIT

PRN 46820 NAME LLANSTADWEL PARISH CHURCH; ST TUDWAL'S

TYPE Churchyard PERIOD Early Medieval

NGR SM95520502 COMMUNITY Llanstadwell

CONDITION Intact **STATUS** *None recorded* **FORM** Earthwork

SUMMARY

Early medieval A site, ie. high-probability early medieval origins. Suboval churchyard occupied by the medieval Llanstadwell parish church (PRN 3186), which was alienated by the Bishop of St Davids between 1085 and 1115. Coastal/waterfront location, on the shore of Milford Haven. NDL 2003

DESCRIPTION

SOURCES Pm Desc Text 1911-12 Pembrokeshire Parsons West Wales Historical Records, Vol. II, p. 255-8

Pm List 1984 St David's Diocesan Yearbook

Mm Mention Allen, B & Murphy, K 1997 Milford Haven Survey SMR Library Pm List Baring-Gould & Fisher 1913 Lives of the British Saints Vol. 4, p. 274 Pm Mention Conway Davies, J 1946 Episcopal Acts, Vol. 4

Mm Database DAT 2000 Churches FPW26 Database

Ph Mention Fenton, R 1811 Historical Tour Through Pembrokeshire 1903 Edition, p. 152

Ph Desc Text Glynne, SR 1885 Archaeologia Cambrensis 5th Series, Vol. 2, p. 213

Ph Mention Laws, E 1888 Little England Beyond Wales p.56,379

Ph List Lewis, S 1833 Topographical Dictionary of Wales Llanstadwell

Mm Desc Text Ludlow, N 1998 St Tudwal North Pembrokeshire Historic Churches

Mm File Ludlow, N 2001 Archive for CADW funded churches project Categories A B G 'DRF

Mm Desc Text Ludlow, N 2003 Cadw Early Medieval Ecclesiastical Sites Project, Part 2

Mm AP Vertical Meridian Airmaps 1955 190-200 17897

Mm List OS 1965 SM90 NE1

Mm List PCM 1980 Card Index E92

Pm List RCAHM 1925 Pembrokeshire No.532,p.178-9

Ph Mention Record Commission 1802 1291 Taxatio

Pm Map Rees, W 1932 S. Wales & Border in 14th c. SW Sheet

Mh Map Saxton, C 1578 Penbrok

Mm Letter Thomas, WG 1964 3.7.64

OTHER SOURCES

PRN 47138 NAME TRINITY HOUSE

TYPE Building PERIOD Post-medieval

NGR SM97900511 COMMUNITY Burton

CONDITION Intact **STATUS** *None recorded* **FORM** Building

SUMMARY

Trinity House was built in 1861 as the administrative centre of the Trinity House depot, which served and serviced lighthouses, lightships, and fleet tankers. The part of the building visible through the wrought iron gates

from the road is two-storeyed and hip-roofed and probably original. It has a three-bayed facade, is rendered, and has a central portico in classical style. There are adjoining wings to the northwest which were not seen during fieldwork. The depot closed in 1926 and its functions and services were transferred to a depot in Swansea. RSR December 2002.

DESCRIPTION

SOURCES Mm Desc Text DAT 2003 Milford Haven Historic Audit report no.2003-93 ACA Reports

Pm Map OS 1909 2nd Ed.Pembrokeshire Sheet XL.NW

Pm Map OS 1975 1:10000 SM90NE

OTHER SOURCES

Report Hall, J and Sambrook, P 2011 NEYLAND HUB HERITAGE AND NATURAL ENVIRONMENT AUDIT: PART A BURTON COMMUNITY AUDIT

PRN 49662 NAME CLEDDAU BRIDGE

TYPE Bridge PERIOD Modern

NGR SM9743404828 COMMUNITY Pembroke Dock

CONDITION Intact **STATUS** *None recorded* **FORM** Other Structure

SUMMARY

The Cleddau, or Milford Haven, Bridge is a high level box-girder bridge which crosses the Haven at a narrow point between Pembroke Ferry and Barnlake. It carries the A477 Trunk road. There is a supplementary bridge crossing Westfield Pill to the north-west. Construction began in 1968 but was delayed following the collapse of a whole section in June 1970, an accident which took the lives of 4 tradesmen. The tragedy led to a government inquiry into box-girder structures. The bridge was finally opened to all traffic in 1975 with tolls charged to cover the greatly increased costs of construction. HJ April 1999.

DESCRIPTION

This PRN was originally 35003, now the project record number for the 1997-98 Coastal Survey (Lower Milford Haven).

SOURCES Mm List DAT 1999 Milford Haven Historic Audit - Part 1 Pembroke Ferry to Garron Pill Stage 1 Data gathering Pm Desc Text John, B 1995 Pembrokeshire Past & Present pp.144-145

OTHER SOURCES

Report Hall, J and Sambrook, P 2011 NEYLAND HUB HERITAGE AND NATURAL ENVIRONMENT AUDIT: PART A BURTON COMMUNITY AUDIT

PRN 59228 NAME THE MARKET (FORMERLY ONLY NE ELEVATION LISTED)

TYPE Market **PERIOD** Post-medieval

NGR SM9627503397 COMMUNITY Pembroke Dock

CONDITION STATUS *listed building 14340 II* **FORM** Building

SUMMARY

Grade II listed market

DESCRIPTION

SOURCES OTHER SOURCES

PRN 59229 NAME PATERCHURCH TOWER, THE DOCKYARD

TYPE Tower PERIOD Post-medieval

NGR SM9576303558 COMMUNITY Pembroke Dock

CONDITION STATUS *listed building* 14341 *I* **FORM** Building

SUMMARY

Grade I listed tower

DESCRIPTION

SOURCES OTHER SOURCES

PRN 59230 NAME CENTENARY MEMORIAL STANDARD LAMP, ALBION SQUARE (IN CENTRE)

TYPE Lamp **PERIOD** Post-medieval

NGR SM9643803403 COMMUNITY Pembroke Dock
CONDITION STATUS listed building 14342 II FORM Building

SUMMARY

Grade II listed lamp

DESCRIPTION

SOURCES OTHER SOURCES

PRN 59231 **NAME** CHURCH OF SAINT JOHN THE EVANGELIST, BUSH STREET (S SIDE)

TYPE Church PERIOD Post-medieval

NGR SM9674803307 COMMUNITY Pembroke Dock

CONDITION STATUS *listed building 14343 II* **FORM** Building

SUMMARY

Grade II listed church

DESCRIPTION

SOURCES OTHER SOURCES

PRN 59232 **NAME** SECTION 1 OF CHURCHYARD RAILINGS AT CHURCH OF SAINT JOHN, BUSH STREET (S SIDE)

TYPE Railings PERIOD Post-medieval

NGR SM9674303323 COMMUNITY Pembroke Dock

CONDITION STATUS *listed building 14344 II* **FORM** Building

SUMMARY

Grade II listed railings

DESCRIPTION

SOURCES OTHER SOURCES

PRN 59233 **NAME** SECTION 2 OF CHURCHYARD RAILINGS AT CHURCH OF SAINT JOHN, BUSH STREET (S SIDE)

TYPE Railings PERIOD Post-medieval

NGR SM9676803291 COMMUNITY Pembroke Dock

CONDITION STATUS *listed building 14345 II* **FORM** Building

SUMMARY

Grade II listed railings

DESCRIPTION

SOURCES OTHER SOURCES

PRN 59234 NAME THE WAR MEMORIAL, BUSH STREET (S SIDE)

TYPE War memorial PERIOD Post-medieval

NGR SM9676903315 COMMUNITY Pembroke Dock

CONDITION STATUS *listed building 14346 II* **FORM** Building

SUMMARY

Grade II listed war memorial

DESCRIPTION

SOURCES
OTHER SOURCES

PRN 59235 NAME CAMBRIA HOUSE (NOS 50 AND 52)

TYPE House PERIOD Post-medieval

NGR SM9679003308 **COMMUNITY** Pembroke Dock

CONDITION STATUS listed building 14347 II FORM Building

SUMMARY

Grade II listed house

DESCRIPTION

SOURCES OTHER SOURCES

PRN 59236 NAME RHIANNON HOUSE

TYPE House PERIOD Post-medieval

NGR SM9680303306 COMMUNITY Pembroke Dock

CONDITION STATUS *listed building 14348 II* FORM Building

SUMMARY

Grade II listed house

DESCRIPTION

SOURCES OTHER SOURCES

PRN 59237 **NAME** SAINT ANDREW'S PRESBYTERIAN CHURCH INCLUDING GATES AND RAILINGS TO STREET, BUSH STREET (S SIDE)

TYPE Chapel PERIOD Post-medieval

NGR SM9689503276 COMMUNITY Pembroke Dock

CONDITION STATUS *listed building 14349 II* **FORM** Building

SUMMARY

Grade II listed chapel

DESCRIPTION

SOURCES OTHER SOURCES

PRN 59238 NAME THE VICARAGE, CHURCH STREET (W SIDE)

TYPE Vicarage & wall PERIOD Post-medieval

NGR SM9675003267 **COMMUNITY** Pembroke Dock

CONDITION STATUS *listed building 14350 II* **FORM** Building

SUMMARY

Grade II listed vicarage, wall

DESCRIPTION

SOURCES OTHER SOURCES

PRN 59239 NAME NO 20, CHURCH STREET (W SIDE)

TYPE House PERIOD Post-medieval

NGR SM9674803216 COMMUNITY Pembroke Dock

CONDITION STATUS *listed building 14351 II* **FORM** Building

SUMMARY

Grade II listed house

DESCRIPTION

SOURCES OTHER SOURCES

PRN 59240 NAME NO 28, COMMERCIAL ROW (E SIDE)

TYPE Shop PERIOD Post-medieval

NGR SM9634303436 **COMMUNITY** Pembroke Dock

CONDITION STATUS *listed building 14352 II* **FORM** Building

SUMMARY

Grade II listed shop

DESCRIPTION

SOURCES OTHER SOURCES

PRN 59241 NAME THE SOUTH WEST MARTELLO TOWER, FORT ROAD (W END)

TYPE Tower PERIOD Post-medieval

NGR SM9551803606 COMMUNITY Pembroke Dock

CONDITION STATUS *listed building 14353 II** FORM Building

SUMMARY

Grade II* listed tower

DESCRIPTION

SOURCES OTHER SOURCES

PRN 59242 NAME NORTH EAST MARTELLO TOWER, FRONT STREET (N SIDE)

TYPE Tower PERIOD Post-medieval

NGR SM9640603835 COMMUNITY Pembroke Dock

CONDITION STATUS listed building 14354 II* FORM Building

SUMMARY

Grade II* listed tower

DESCRIPTION

SOURCES OTHER SOURCES

PRN 59243 **NAME** DRY DOCK IN YARD OCCUPIED BY HAVEN YACHTS, FRONT STREET (N SIDE)

TYPE Dock yard **PERIOD** Post-medieval

NGR SM9665103738 **COMMUNITY** Pembroke Dock

CONDITION STATUS *listed building 14355 II* FORM Building

SUMMARY

Grade II listed dock yard

DESCRIPTION

SOURCES OTHER SOURCES

PRN 59244 NAME NO 67, LAWS STREET (E SIDE)

TYPE House PERIOD Post-medieval

NGR SM9687103257 COMMUNITY Pembroke Dock

CONDITION STATUS *listed building 14356 II* **FORM** Building

SUMMARY

Grade II listed house

DESCRIPTION

SOURCES OTHER SOURCES

PRN 59245 NAME NO 71, LAWS STREET (E SIDE)

TYPE House PERIOD Post-medieval

NGR SM9686803244 COMMUNITY Pembroke Dock

CONDITION STATUS *listed building 14357 II* **FORM** Building

SUMMARY

Grade II listed house

DESCRIPTION

SOURCES OTHER SOURCES

PRN 59246 **NAME** FORMER CARTRIDGE MAGAZINE AND SURROUNDING WALL, LLANION HILL

TYPE Cartridge magazine & wall **PERIOD** Post-medieval

NGR SM9715604253 **COMMUNITY** Pembroke Dock

CONDITION STATUS *listed building 14358 II* **FORM** Building

SUMMARY

Grade II listed cartridge magazine, wall

DESCRIPTION

SOURCES OTHER SOURCES

PRN 59247 NAME NO 100, LAWS STREET (W SIDE)

TYPE House **PERIOD** Post-medieval

NGR SM9682103136 COMMUNITY Pembroke Dock

CONDITION STATUS listed building 14359 II FORM Building

SUMMARY

Grade II listed house

DESCRIPTION

SOURCES OTHER SOURCES

PRN 59248 NAME FORMER MAIN MAGAZINE, LLANION HILL

TYPE Magazine PERIOD Post-medieval

NGR SM9718504264 **COMMUNITY** Pembroke Dock

CONDITION STATUS *listed building 14360 II* **FORM** Building

SUMMARY

Grade II listed magazine

DESCRIPTION

SOURCES OTHER SOURCES

PRN 59249 NAME SURROUNDING WALL, LLANION HILL

TYPE Magazine **PERIOD** Post-medieval

NGR SM9717804277 COMMUNITY Pembroke Dock

CONDITION STATUS *listed building 14361 II* **FORM** Building

SUMMARY

Grade II listed magazine

DESCRIPTION

SOURCES OTHER SOURCES

PRN 59250 NAME NO 96, LAWS STREET (W SIDE)

TYPE House PERIOD Post-medieval

NGR SM9682403148 COMMUNITY Pembroke Dock

CONDITION STATUS listed building 14362 II FORM Building

SUMMARY

Grade II listed house

DESCRIPTION

SOURCES OTHER SOURCES

PRN 59251 NAME NO 10, (NATIONAL WESTMINSTER BANK), MEYRICK STREET (W SIDE)

TYPE Bank **PERIOD** Post-medieval

NGR SM9669503465 COMMUNITY Pembroke Dock

CONDITION STATUS *listed building 14363 II* **FORM** Building

SUMMARY

Grade II listed bank

DESCRIPTION

SOURCES OTHER SOURCES

PRN 59252 **NAME** NO 14, (WESTERN TELEGRAPH), MEYRICK STREET (W SIDE)

TYPE House PERIOD Post-medieval

NGR SM9669303447 COMMUNITY Pembroke Dock

CONDITION STATUS *listed building 14364 II* **FORM** Building

SUMMARY

Grade II listed house

DESCRIPTION

SOURCES OTHER SOURCES

PRN 59253 **NAME** NO 16 MEYRICK STREET (W SIDE)

TYPE House PERIOD Post-medieval

NGR SM9668803420 COMMUNITY Pembroke Dock

CONDITION STATUS *listed building 14365 II* **FORM** Building

SUMMARY

Grade II listed house

DESCRIPTION

SOURCES OTHER SOURCES

PRN 59254 **NAME** BETHEL BAPTIST CHURCH INCLUDING NW SCHOOLROOM AND AREA RAILINGS, MEYRICK STREET (W SIDE)

TYPE Chapel **PERIOD** Post-medieval

NGR SM9665903332 COMMUNITY Pembroke Dock

CONDITION STATUS *listed building 14366 II* **FORM** Building

SUMMARY

Grade II listed chapel

DESCRIPTION

SOURCES

OTHER SOURCES

PRN 59255 NAME TWO BOLLARDS ON N SIDE OF QUAY, PIER ROAD (N END)

TYPE Bollard **PERIOD** Post-medieval

NGR SM9678604229 COMMUNITY Pembroke Dock

CONDITION STATUS *listed building 14367 II* **FORM** Building

SUMMARY

Grade II listed bollard

DESCRIPTION

SOURCES OTHER SOURCES

PRN 59256 **NAME** ONE FORMER CANNON BARREL TO SW SIDE, PIER ROAD (N END)

TYPE Bollard **PERIOD** Post-medieval

NGR SM9676404221 COMMUNITY Pembroke Dock

CONDITION STATUS *listed building 14368 II* **FORM** Building

SUMMARY

Grade II listed bollard

DESCRIPTION

SOURCES OTHER SOURCES

PRN 59257 NAME HOBBS POINT, PIER ROAD (N END)

TYPE Cannon barrel PERIOD Post-medieval

NGR SM9675704179 COMMUNITY Pembroke Dock

CONDITION STATUS *listed building 14369 II* **FORM** Building

SUMMARY

Grade II listed cannon barrel

DESCRIPTION

SOURCES OTHER SOURCES

PRN 59258 **NAME** PIER HOUSE, PIER ROAD (W SIDE)

TYPE House, Hotel PERIOD Post-medieval

NGR SM9674404114 COMMUNITY Pembroke Dock

CONDITION STATUS *listed building 14370 II* **FORM** Building

SUMMARY

Grade II listed house/hotel

DESCRIPTION

SOURCES OTHER SOURCES

PRN 59259 NAME DRY-MOAT WALLS, PRESELY VIEW (W END)

TYPE Moat PERIOD Post-medieval

NGR SM9606703083 COMMUNITY Pembroke Dock

CONDITION STATUS *listed building 14371 II** **FORM** Building

SUMMARY

Grade II* listed moat

DESCRIPTION

SOURCES

OTHER SOURCES

PRN 59260 NAME BARRACKS PLATFORM, PRESELY VIEW (W SIDE)

TYPE Platform PERIOD Post-medieval

NGR SM9606703083 COMMUNITY Pembroke Dock

CONDITION STATUS *listed building 14372 II** FORM Building

SUMMARY

Grade II* listed platform

DESCRIPTION

SOURCES OTHER SOURCES

PRN 59261 NAME NO 50, PROSPECT PLACE (S SIDE)

TYPE House PERIOD Post-medieval

NGR SM9683503065 COMMUNITY Pembroke Dock

CONDITION STATUS listed building 14373 II FORM Building

SUMMARY

Grade II listed house

DESCRIPTION

SOURCES OTHER SOURCES

PRN 59262 NAME FORMER NATIONAL SCHOOL (NOW EMPLOYMENT EXCHANGE), VICTORIA ROAD (N SIDE)

TYPE Labour exchange, School PERIOD Post-medieval

NGR SM9623003255 **COMMUNITY** Pembroke Dock

CONDITION STATUS *listed building 14374 II* **FORM** Building

SUMMARY

Grade II listed labour exchange/school

DESCRIPTION

SOURCES OTHER SOURCES

PRN 59263 NAME THE PUMP HOUSE, WATER STREET (W SIDE)

TYPE House PERIOD Post-medieval

NGR SM9696903802 COMMUNITY Pembroke Dock

CONDITION STATUS *listed building 14375 II* **FORM** Building

SUMMARY

Grade II listed house

DESCRIPTION

SOURCES OTHER SOURCES

PRN 59264 NAME THE DOCKYARD WALLS, THE DOCKYARD

TYPE Walls **PERIOD** Post-medieval

NGR SM9569503556 COMMUNITY Pembroke Dock

CONDITION STATUS *listed building 14376 II* **FORM** Building

SUMMARY

Grade II listed walls

DESCRIPTION

SOURCES

OTHER SOURCES

PRN 59265 NAME DOCKYARD GATES, THE DOCKYARD

TYPE Gates **PERIOD** Post-medieval

NGR SM9602803524 COMMUNITY Pembroke Dock

CONDITION STATUS *listed building* 14377 II* **FORM** Building

SUMMARY

Grade II* listed gates

DESCRIPTION

SOURCES OTHER SOURCES

PRN 59266 NAME PIERS AND LODGES (FORMERLY LISTED WITH DOCKYARD WALL), THE DOCKYARD

TYPE Piers and lodges **PERIOD** Post-medieval

NGR SM9601403529 COMMUNITY Pembroke Dock

CONDITION STATUS listed building 14378 II* FORM Building

SUMMARY

Grade II* listed piers and lodges

DESCRIPTION

SOURCES OTHER SOURCES

PRN 59267 **NAME** THE PORT HOTEL (FORMERLY LISTED AS THE COMMODORE CLUB), THE DOCKYARD

TYPE Hotel **PERIOD** Post-medieval

NGR SM9599803533 COMMUNITY Pembroke Dock

CONDITION STATUS *listed building 14379 II** **FORM** Building

SUMMARY

Grade II* listed hotel

DESCRIPTION

SOURCES OTHER SOURCES

PRN 59268 NAME LONG STABLE RANGE TO S, THE DOCKYARD

TYPE Stable PERIOD Post-medieval

NGR SM9599103507 **COMMUNITY** Pembroke Dock

CONDITION STATUS *listed building* 14380 II* **FORM** Building

SUMMARY

Grade II* listed stable

DESCRIPTION

SOURCES OTHER SOURCES

PRN 59269 NAME NO 3, THE TERRACE, THE DOCKYARD

TYPE House PERIOD Post-medieval

NGR SM9607403501 COMMUNITY Pembroke Dock

CONDITION STATUS listed building 14381 II* FORM Building

SUMMARY

Grade II* listed house

DESCRIPTION

SOURCES

OTHER SOURCES

PRN 59270 **NAME** GARDEN WALLS TO REAR OF NO 1, THE TERRACE THE DOCKYARD

TYPE Walls PERIOD Post-medieval

NGR SM9604003494 COMMUNITY Pembroke Dock

CONDITION STATUS *listed building 14382 II* **FORM** Building

SUMMARY

Grade II listed walls

DESCRIPTION

SOURCES OTHER SOURCES

PRN 59271 NAME GARDEN WALLS TO REAR TO NO 2, THE TERRACE, THE DOCKYARD

TYPE Walls **PERIOD** Post-medieval

NGR SM9606003474 COMMUNITY Pembroke Dock

CONDITION STATUS *listed building 14383 II* **FORM** Building

SUMMARY

Grade II listed walls

DESCRIPTION

SOURCES OTHER SOURCES

PRN 59272 NAME GARDEN WALLS TO REAR TO NO 3, THE TERRACE, THE DOCKYARD

TYPE Wallis **PERIOD** Post-medieval

NGR SM9608703477 COMMUNITY Pembroke Dock
CONDITION STATUS listed building 14384 II FORM Building

SUMMARY

Grade II listed walls

DESCRIPTION

SOURCES OTHER SOURCES

PRN 59273 NAME COACH-HOUSE BUILDING TO REAR OF NOS 1 AND 2 THE TERRACE, THE DOCKYARD

TYPE Coach-house PERIOD Post-medieval

NGR SM9603103470 COMMUNITY Pembroke Dock

CONDITION STATUS *listed building 14385 II* **FORM** Building

SUMMARY

Grade II listed coach-house

DESCRIPTION

SOURCES OTHER SOURCES

PRN 59274 NAME NO 5, THE TERRACE, THE DOCKYARD

TYPE House PERIOD Post-medieval

NGR SM9612303486 COMMUNITY Pembroke Dock

CONDITION STATUS *listed building 14386 II* **FORM** Building

SUMMARY

Grade II listed house

DESCRIPTION

SOURCES OTHER SOURCES

PRN 59277 NAME FORMER FOREMEN'S OFFICE, THE DOCKYARD

TYPE Office, Guard house **PERIOD** Post-medieval

NGR SM9577903816 COMMUNITY Pembroke Dock

CONDITION STATUS *listed building 14389 II* **FORM** Building

SUMMARY

Grade II listed office/guard house

DESCRIPTION

SOURCES
OTHER SOURCES

PRN 59278 NAME PATER FORT SW AND W WALLS, THE DOCKYARD

TYPE Wall PERIOD Post-medieval

NGR SM9564203904 COMMUNITY Pembroke Dock

CONDITION STATUS *listed building 14390 II* **FORM** Building

SUMMARY

Grade II listed wall

DESCRIPTION

SOURCES
OTHER SOURCES

PRN 59279 NAME BUILDING SLIP NO 1 (FORMERLY LISTED WITH OTHER BUILDING SLIPS), THE DOCKYARD

TYPE Building slip PERIOD Post-medieval

NGR SM9573603979 COMMUNITY Pembroke Dock
CONDITION STATUS listed building 14391 II FORM Building

SUMMARY

Grade II listed building slip

DESCRIPTION

SOURCES OTHER SOURCES

PRN 59280 NAME BUILDING SLIP NO 2 (FORMERLY LISTED WITH OTHER BUILDING SLIPS), THE DOCKYARD

TYPE Slip PERIOD Post-medieval

NGR SM9578303960 COMMUNITY Pembroke Dock

CONDITION STATUS *listed building 14392 II* **FORM** Building

SUMMARY

Grade II listed slip

DESCRIPTION

SOURCES OTHER SOURCES

PRN 59281 **NAME** THE GRAVING DOCK INCLUDING BOLLARDS AND CPSTANS (FORMERLY LISTED WITH 13 BUILDING SLIPS AND CARR JET

TYPE Dry-dock PERIOD Post-medieval

NGR SM9583903927 COMMUNITY Pembroke Dock

CONDITION STATUS *listed building 14393 II** **FORM** Building

SUMMARY

Grade II* listed dry-dock

DESCRIPTION

SOURCES OTHER SOURCES

PRN 59282 NAME THE WESTERN CAMBER (FORMERLY LISTED AS SLIP NO 3)

TYPE Camber **PERIOD** Post-medieval

NGR SM9590903946 COMMUNITY Pembroke Dock

CONDITION STATUS *listed building 14394 II* **FORM** Building

SUMMARY

Grade II listed camber

DESCRIPTION

SOURCES OTHER SOURCES

PRN 59283 NAME BUILDING SLIP NO 4 (FORMERLY LISTED WITH BUILDING SLIPS NOS 1-13 GRAVING DOCK AND CARR JETTY), THE D

TYPE Slip PERIOD Post-medieval

NGR SM9596203929 COMMUNITY Pembroke Dock

CONDITION STATUS *listed building 14395 II* **FORM** Building

SUMMARY

Grade II listed slip

DESCRIPTION

SOURCES OTHER SOURCES

PRN 59289 **NAME** FORECOURT, RAILINGS, PIERS AND GATES, MEYRICK STREET (W SIDE)

TYPE Forecourt and railings **PERIOD** Post-medieval **NGR** SM9669403432 **COMMUNITY** Pembroke Dock **CONDITION STATUS** *listed building 14420 II** **FORM** Building

SUMMARY

Grade II* listed forecourt and railings

DESCRIPTION

SOURCES OTHER SOURCES

PRN 59290 NAME OLD PIER HOUSE, PIER ROAD (W SIDE)

TYPE House, Club, Warehouse PERIOD Post-medieval

NGR SM9674804161 COMMUNITY Pembroke Dock

CONDITION STATUS listed building 14421 II FORM Building

SUMMARY

Grade II listed house/ club/warehouse

DESCRIPTION

SOURCES OTHER SOURCES

PRN 59291 **NAME** PREMISES ATTACHED TO SOUTH, PIER ROAD (W SIDE)

TYPE Club, Warehouse, House PERIOD Post-medieval NGR SM9674604146 COMMUNITY Pembroke Dock CONDITION STATUS listed building 14422 II FORM Building

SUMMARY

Grade II listed club/house/warehouse

DESCRIPTION

SOURCES OTHER SOURCES

PRN 60220 NAME PEMBROKE DOCK RAILWAY STATION, APLEY TERRACE (N SIDE)

TYPE Railway station **PERIOD** Post-medieval

NGR SM9704103542 COMMUNITY Pembroke Dock

CONDITION STATUS listed building 6311 II FORM Building

SUMMARY

Grade II listed railway station

DESCRIPTION

SOURCES OTHER SOURCES

PRN 60221 NAME NOS 64 AND 64A, BUSH STREET (S SIDE)

TYPE Shops PERIOD Post-medieval

NGR SM9684303299 COMMUNITY Pembroke Dock

CONDITION STATUS *listed building 6312 II* **FORM** Building

SUMMARY

Grade II listed shops

DESCRIPTION

SOURCES
OTHER SOURCES

PRN 60224 NAME NO 19, CHURCH STREET (E SIDE)

TYPE House PERIOD Post-medieval

NGR SM9676903215 COMMUNITY Pembroke Dock

CONDITION STATUS *listed building 6315 II* **FORM** Building

SUMMARY

Grade II listed house

DESCRIPTION

SOURCES OTHER SOURCES

PRN 60225 NAME NO 21, CHURCH STREET (E SIDE)

TYPE House PERIOD Post-medieval

NGR SM9676703209 COMMUNITY Pembroke Dock

CONDITION STATUS *listed building 6316 II* **FORM** Building

SUMMARY

Grade II listed house

DESCRIPTION

SOURCES OTHER SOURCES

PRN 60226 NAME NO 23, CHURCH STREET (E SIDE)

TYPE House PERIOD Post-medieval

NGR SM9676603203 COMMUNITY Pembroke Dock

CONDITION STATUS *listed building 6317 II* **FORM** Building

SUMMARY

Grade II listed house

DESCRIPTION

SOURCES OTHER SOURCES

PRN 60227 NAME NO 25, CHURCH STREET (E SIDE)

TYPE House PERIOD Post-medieval

NGR SM9676503197 **COMMUNITY** Pembroke Dock

CONDITION STATUS *listed building 6318 II* FORM Building

SUMMARY

Grade II listed house

DESCRIPTION

SOURCES OTHER SOURCES

PRN 60228 NAME NO 27, CHURCH STREET (E SIDE)

TYPE House PERIOD Post-medieval

NGR SM9676403191 COMMUNITY Pembroke Dock

CONDITION STATUS *listed building 6319 II* **FORM** Building

SUMMARY

Grade II listed house

DESCRIPTION

SOURCES OTHER SOURCES

PRN 60229 NAME NO 29, CHURCH STREET (E SIDE)

TYPE House PERIOD Post-medieval

NGR SM9676303185 COMMUNITY Pembroke Dock

CONDITION STATUS listed building 6320 II FORM Building

SUMMARY

Grade II listed house

DESCRIPTION

SOURCES OTHER SOURCES

PRN 60230 NAME NO 31, CHURCH STREET (E SIDE)

TYPE House PERIOD Post-medieval

NGR SM9676103179 COMMUNITY Pembroke Dock

CONDITION STATUS *listed building 6321 II* **FORM** Building

SUMMARY

Grade II listed house

DESCRIPTION

SOURCES OTHER SOURCES

PRN 60231 NAME NO 33, CHURCH STREET (E SIDE)

TYPE House PERIOD Post-medieval

NGR SM9676003173 COMMUNITY Pembroke Dock

CONDITION STATUS *listed building 6322 II* **FORM** Building

SUMMARY

Grade II listed house

DESCRIPTION

SOURCES OTHER SOURCES

PRN 60232 **NAME** NO 43, CHURCH STREET, INCLUDING AREA RAILINGS (E SIDE)

TYPE House & railings, House/railings PERIOD Post-medieval

NGR SM9675403143 COMMUNITY Pembroke Dock

CONDITION STATUS *listed building 6323 II* **FORM** Building

SUMMARY

Grade II listed house/railings

DESCRIPTION

SOURCES OTHER SOURCES

PRN 60233 NAME NO 22, CHURCH STREET (W SIDE)

TYPE House PERIOD Post-medieval

NGR SM9674703210 COMMUNITY Pembroke Dock

CONDITION STATUS *listed building 6324 II* **FORM** Building

SUMMARY

Grade II listed house

DESCRIPTION

SOURCES
OTHER SOURCES

PRN 60234 NAME NO 42, CHURCH STREET (W SIDE)

TYPE House PERIOD Post-medieval

NGR SM9673503150 COMMUNITY Pembroke Dock

CONDITION STATUS *listed building 6325 II* **FORM** Building

SUMMARY

Grade II listed house

DESCRIPTION

SOURCES OTHER SOURCES

PRN 60235 NAME NO 44, CHURCH STREET (W SIDE)

TYPE House PERIOD Post-medieval

NGR SM9673403144 COMMUNITY Pembroke Dock

CONDITION STATUS *listed building 6326 II* **FORM** Building

SUMMARY

Grade II listed house

DESCRIPTION

SOURCES OTHER SOURCES

PRN 60243 NAME NO 18, COMMERCIAL ROW (E SIDE)

TYPE Shop PERIOD Post-medieval

NGR SM9635403514 COMMUNITY Pembroke Dock

CONDITION STATUS *listed building 6338 II* **FORM** Building

SUMMARY

Grade II listed shop

DESCRIPTION

SOURCES OTHER SOURCES

PRN 60244 NAME NO 27 AND 27A, COMMERCIAL ROW (E SIDE)

TYPE Shops PERIOD Post-medieval

NGR SM9634303445 COMMUNITY Pembroke Dock

CONDITION STATUS *listed building 6339 II* **FORM** Building

SUMMARY

Grade II listed shops

DESCRIPTION

SOURCES
OTHER SOURCES

PRN 60251 NAME NO.3 FRONT STREET

TYPE House PERIOD Post-medieval

NGR SM9640703750 COMMUNITY Pembroke Dock

CONDITION STATUS *listed building 6346 II* **FORM** Building

SUMMARY

Grade II listed house

DESCRIPTION

SOURCES
OTHER SOURCES

PRN 60252 **NAME** NO 10, FRONT STREET (S SIDE) **TYPE** House **PERIOD** Post-medieval

NGR SM9644903743 COMMUNITY Pembroke Dock
CONDITION STATUS listed building 6347 II FORM Building

SUMMARY

Grade II listed house

DESCRIPTION

SOURCES OTHER SOURCES

PRN 60253 NAME 27 FRONT STREET

TYPE House PERIOD Post-medieval

NCB SM04F700371F COMMUNITY Dombrok

NGR SM9657003715 COMMUNITY Pembroke Dock

CONDITION STATUS *listed building 6348 II* **FORM** Building

SUMMARY

Grade II listed house

DESCRIPTION

SOURCES OTHER SOURCES

PRN 60254 NAME NO.29 FRONT STREET

TYPE House **PERIOD** Post-medieval

NGR SM9658603708 COMMUNITY Pembroke Dock

CONDITION STATUS *listed building 6349 II* **FORM** Building

SUMMARY

Grade II listed house

DESCRIPTION

SOURCES OTHER SOURCES

PRN 60255 NAME NO 33, FRONT STREET (S SIDE)

TYPE House PERIOD Post-medieval

NGR SM9661203692 COMMUNITY Pembroke Dock

CONDITION STATUS *listed building 6350 II* **FORM** Building

SUMMARY

Grade II listed house

DESCRIPTION

SOURCES
OTHER SOURCES

PRN 60258 NAME NO.15 HILL STREET

TYPE House PERIOD Post-medieval

NGR SM9640302769 COMMUNITY Pembroke Dock

CONDITION STATUS *listed building 6356 II* **FORM** Building

SUMMARY

Grade II listed house

DESCRIPTION

SOURCES
OTHER SOURCES

PRN 60266 NAME NOS 65, LAWS STREET (E SIDE)

TYPE House PERIOD Post-medieval

NGR SM9687203264 COMMUNITY Pembroke Dock

CONDITION STATUS *listed building 6364 II* **FORM** Building

SUMMARY

Grade II listed house

DESCRIPTION

SOURCES OTHER SOURCES

PRN 60267 NAME NO 75, LAWS STREET (E SIDE)

TYPE House PERIOD Post-medieval

NGR SM9686503231 COMMUNITY Pembroke Dock

CONDITION STATUS *listed building 6366 II* **FORM** Building

SUMMARY

Grade II listed house

DESCRIPTION

SOURCES OTHER SOURCES

PRN 60268 NAME NO.81 LAWS STREET

TYPE House **PERIOD** Post-medieval

NGR SM9686103211 COMMUNITY Pembroke Dock

CONDITION STATUS *listed building 6367 II* **FORM** Building

SUMMARY

Grade II listed house

DESCRIPTION

SOURCES

OTHER SOURCES

PRN 60269 NAME NO 97, LAWS STREET (E SIDE)

TYPE House PERIOD Post-medieval

NGR SM9685003158 COMMUNITY Pembroke Dock

CONDITION STATUS *listed building 6368 II* **FORM** Building

SUMMARY

Grade II listed house

DESCRIPTION

SOURCES OTHER SOURCES

PRN 60270 NAME NO 62, LAWS STREET (W SIDE)

TYPE House PERIOD Post-medieval

NGR SM9684503250 COMMUNITY Pembroke Dock

CONDITION STATUS *listed building 6369 II* **FORM** Building

SUMMARY

Grade II listed house

DESCRIPTION

SOURCES OTHER SOURCES

PRN 60271 NAME NO.64 LAWS STREET

TYPE House **PERIOD** Post-medieval

NGR SM9684403244 COMMUNITY Pembroke Dock

CONDITION STATUS *listed building 6370 II* **FORM** Building

SUMMARY

Grade II listed house

DESCRIPTION

SOURCES OTHER SOURCES

PRN 60272 NAME NOS.2-16 (EVEN NOS.) LLANION

COTTAGES, LLANION

TYPE Cottages **PERIOD** Post-medieval

NGR SM9760503459 COMMUNITY Pembroke Dock

CONDITION STATUS *listed building 6371 II* **FORM** Building

SUMMARY

Grade II listed cottages

DESCRIPTION

SOURCES OTHER SOURCES

PRN 60305 NAME ZION FREE CHURCH (FORMERLY LISTED AS WESLEYAN METHODIST CHAPEL) MEYRICK STREET

TYPE Chapel PERIOD Post-medieval

NGR SM9667403435 COMMUNITY Pembroke Dock

CONDITION STATUS listed building 6415 II* FORM Building

SUMMARY

Grade II* listed chapel

DESCRIPTION

SOURCES

OTHER SOURCES

PRN 60306 NAME NO.16 MEYRICK STREET

TYPE PERIOD Post-medieval

NGR SM9668603420 COMMUNITY Pembroke Dock

CONDITION STATUS *listed building 6416 II* **FORM** Building

SUMMARY

Grade II listed

DESCRIPTION

SOURCES
OTHER SOURCES

PRN 60307 NAME NO.3 MILITARY ROAD

TYPE Cottage PERIOD Post-medieval

NGR SM9621902601 COMMUNITY Pembroke Dock

CONDITION STATUS *listed building 6417 II* **FORM** Building

SUMMARY

Grade II listed cottage

DESCRIPTION

SOURCES
OTHER SOURCES

PRN 60309 NAME NO.37 NORTH STREET

TYPE House **PERIOD** Post-medieval

NGR SM9666002805 COMMUNITY Pembroke Dock

CONDITION STATUS *listed building 6419 II* **FORM** Building

SUMMARY

Grade II listed house

DESCRIPTION

SOURCES OTHER SOURCES

PRN 60310 NAME NO.39 NORTH STREET

TYPE House PERIOD Post-medieval

NGR SM9667002805 **COMMUNITY** Pembroke Dock

CONDITION STATUS listed building 6420 II FORM Building

SUMMARY

Grade II listed house

DESCRIPTION

SOURCES OTHER SOURCES

PRN 60311 NAME NO.41 NORTH STREET

TYPE House **PERIOD** Post-medieval

NGR SM9667902804 COMMUNITY Pembroke Dock

CONDITION STATUS listed building 6421 II FORM Building

SUMMARY

Grade II listed house

DESCRIPTION

SOURCES OTHER SOURCES

PRN 60312 NAME 48 NORTH STREET

TYPE House PERIOD Post-medieval

NGR SM9668402784 COMMUNITY Pembroke Dock

CONDITION STATUS *listed building 6422 II* **FORM** Building

SUMMARY

Grade II listed house

DESCRIPTION

SOURCES OTHER SOURCES

PRN 60313 NAME NO.50 NORTH STREET

TYPE House PERIOD Post-medieval

NGR SM9669202783 COMMUNITY Pembroke Dock

CONDITION STATUS *listed building 6423 II* **FORM** Building

SUMMARY

Grade II listed house

DESCRIPTION

SOURCES OTHER SOURCES

PRN 60321 NAME THE DOCKYARD WALLS, THE DOCKYARD

TYPE Walls PERIOD Post-medieval

NGR SM9633003517 COMMUNITY Pembroke Dock

CONDITION STATUS *listed building 6434 II* **FORM** Building

SUMMARY

Grade II listed walls

DESCRIPTION

SOURCES OTHER SOURCES

PRN 60322 **NAME** FORMER CAPTAIN SUPERINTENDENT'S OFFICE, THE DOCKYARD

TYPE Office **PERIOD** Post-medieval

NGR SM9602503602 COMMUNITY Pembroke Dock

CONDITION STATUS *listed building 6435 II* **FORM** Building

SUMMARY

Grade II listed office

DESCRIPTION

SOURCES OTHER SOURCES

PRN 60323 NAME FORMER GUARD HOUSE, THE DOCKYARD

TYPE Guardhouse PERIOD Post-medieval

NGR SM9603603636 COMMUNITY Pembroke Dock

CONDITION STATUS *listed building 6436 II** **FORM** Building

SUMMARY

Grade II* listed guardhouse

DESCRIPTION

SOURCES
OTHER SOURCES

PRN 60324 NAME THE TIMBER POND, THE DOCKYARD

TYPE Pond PERIOD Post-medieval

NGR SM9565003690 COMMUNITY Pembroke Dock

CONDITION STATUS *listed building 6437 II* **FORM** Building

SUMMARY

Grade II listed pond

DESCRIPTION

SOURCES OTHER SOURCES

PRN 60325 NAME FORMER OAKUM STORE, THE DOCYARD

TYPE Office, Oakum store PERIOD Post-medieval

NGR SM9587003815 COMMUNITY Pembroke Dock

CONDITION STATUS *listed building 6438 II* **FORM** Building

SUMMARY

Grade II listed offices/oakum store

DESCRIPTION

SOURCES OTHER SOURCES

PRN 60326 NAME THE OLD STOREHOUSE (FORMERLY LISTED AS MAIN STORES OF R HAYES INVESTMENTS LTD), THE DOCKYARD

TYPE Stores PERIOD Post-medieval

NGR SM9602503742 COMMUNITY Pembroke Dock

CONDITION STATUS *listed building 6441 II** **FORM** Building

SUMMARY

DESCRIPTION

SOURCES OTHER SOURCES

PRN 60327 NAME SUNDERLAND HOUSE (FORMERLY LISTED AS BUILDING OCCUPIED BY OFFICES OF GOVAN DAVIES ESTATES LTD), THE

TYPE Offices PERIOD Post-medieval

NGR SM9606103730 COMMUNITY Pembroke Dock

CONDITION STATUS listed building 6442 II FORM Building

SUMMARY

Grade II listed offices

DESCRIPTION

SOURCES OTHER SOURCES

PRN 60328 NAME CARR JETTY (FORMERLY LISTED WITH BUILDING SLIPS ANS GRAVING DOCK)

TYPE Jetty **PERIOD** Post-medieval

NGR SM9571604121 COMMUNITY Pembroke Dock

CONDITION STATUS *listed building 6443 II* **FORM** Building

SUMMARY

Grade II listed jetty

DESCRIPTION

SOURCES

OTHER SOURCES

PRN 60329 NAME NOS.18 AND 20 PEMBROKE FERRY

TYPE House PERIOD Post-medieval

NGR SM9751504677 **COMMUNITY** Pembroke Dock

CONDITION STATUS *listed building 6444 II* **FORM** Building

SUMMARY

Grade II listed houses

DESCRIPTION

SOURCES OTHER SOURCES

PRN 60330 NAME NOS.26,28 AND 30 PEMBROKE FERRY

TYPE House PERIOD Post-medieval

NGR SM9746904646 COMMUNITY Pembroke Dock

CONDITION STATUS *listed building 6445 II* **FORM** Building

SUMMARY

Grade II listed houses

DESCRIPTION

SOURCES OTHER SOURCES

PRN 60331 NAME SLIPWAY AND QUAY WALL AT HOBB'S POINT, PIER ROAD

TYPE Slipway and quay wall PERIOD Post-medieval

NGR SM9681504204 COMMUNITY Pembroke Dock

CONDITION STATUS *listed building 6446 II* **FORM** Building

SUMMARY

Grade II listed slipway and quay wall

DESCRIPTION

SOURCES OTHER SOURCES

PRN 60332 NAME THE DEFENSIBLE BARRACKS PRESELY VIEW (W END)

TYPE Barracks PERIOD Post-medieval

NGR SM9606703083 **COMMUNITY** Pembroke Dock

CONDITION STATUS *listed building 6448 II** **FORM** Building

SUMMARY

Grade II* listed query/barracks

DESCRIPTION

SOURCES OTHER SOURCES

PRN 60333 NAME NO 42, PROSPECT PLACE (S SIDE)

TYPE House PERIOD Post-medieval

NGR SM9676303084 COMMUNITY Pembroke Dock

CONDITION STATUS *listed building 6449 II* **FORM** Building

SUMMARY

Grade II listed house

DESCRIPTION

SOURCES

OTHER SOURCES

PRN 60334 NAME NO 43, PROSPECT PLACE (S SIDE)

TYPE House PERIOD Post-medieval

NGR SM9677303081 COMMUNITY Pembroke Dock

CONDITION STATUS *listed building 6450 II* **FORM** Building

SUMMARY

Grade II listed house

DESCRIPTION

SOURCES OTHER SOURCES

PRN 60335 NAME NO 47, PROSPECT PLACE (S SIDE)

TYPE House PERIOD Post-medieval

NGR SM9680803072 COMMUNITY Pembroke Dock

CONDITION STATUS *listed building 6451 II* **FORM** Building

SUMMARY

Grade II listed house

DESCRIPTION

SOURCES OTHER SOURCES

PRN 60336 NAME NO 51, PROSPECT PLACE (S SIDE)

TYPE House PERIOD Post-medieval

NGR SM9684303063 COMMUNITY Pembroke Dock

CONDITION STATUS *listed building 6452 II* **FORM** Building

SUMMARY

Grade II listed house

DESCRIPTION

SOURCES OTHER SOURCES

PRN 60338 **NAME** NO 1, THE TERRACE (FORMERLY LISTED TOGETHER WITH THE COMMODORE CLUB)

TYPE Club **PERIOD** Post-medieval

NGR SM9603803521 COMMUNITY Pembroke Dock

CONDITION STATUS *listed building 6454 II** **FORM** Building

SUMMARY

Grade II* listed club

DESCRIPTION

SOURCES OTHER SOURCES

PRN 60339 NAME NO 2, THE TERRACE, THE DOCKYARD

TYPE House PERIOD Post-medieval

NGR SM9606303504 COMMUNITY Pembroke Dock

CONDITION STATUS *listed building 6455 II** **FORM** Building

SUMMARY

Grade II* listed house

DESCRIPTION

SOURCES

OTHER SOURCES

PRN 60340 **NAME** COACH-HOUSE TO REAR OF NO 3, THE TERRACE (FORMERLY LISTED AS STONE STRUCTURE AT SE.END OF REAR GARDE

TYPE Stone structure **PERIOD** Post-medieval

NGR SM9607503456 COMMUNITY Pembroke Dock

CONDITION STATUS *listed building 6456 II* **FORM** Building

SUMMARY

Grade II listed stone structure

DESCRIPTION

SOURCES OTHER SOURCES

PRN 60341 NAME NO 4, THE TERRACE, THE DOCKYARD

TYPE Flat PERIOD Post-medieval

NGR SM9611303489 COMMUNITY Pembroke Dock

CONDITION STATUS *listed building 6457 II* **FORM** Building

SUMMARY

Grade II listed flat

DESCRIPTION

SOURCES OTHER SOURCES

PRN 60342 **NAME** FORMER DOCKYARD CHAPEL (FORMERLY LISTED AS PREMISES OCCUPIED BY PEMBROKE MOTOR MUSEUM)

TYPE Former chapel PERIOD Post-medieval

NGR SM9628003484 COMMUNITY Pembroke Dock

CONDITION STATUS *listed building 6458 II** **FORM** Building

SUMMARY

Grade II* listed former chapel

DESCRIPTION

SOURCES OTHER SOURCES

PRN 60346 NAME NO.12 WATERLOO ROAD

TYPE Cottage PERIOD Post-medieval

NGR SM9760903787 COMMUNITY Pembroke Dock

CONDITION STATUS *listed building 6462 II* **FORM** Building

SUMMARY

Grade II listed cottage

DESCRIPTION

SOURCES OTHER SOURCES

PRN 60396 NAME TELEPHONE CALL-BOX AT HOBBS POINT

TYPE Telephone call-box **PERIOD** Post-medieval

NGR SM9675404162 COMMUNITY Pembroke Dock

CONDITION STATUS listed building 6551 II FORM Building

SUMMARY

Grade II listed telephone call-box

DESCRIPTION

SOURCES

OTHER SOURCES

PRN 60443 NAME LISTED BUILDING IN PEMBROKE DOCK

COMMUNITY

TYPE Shops PERIOD Post-medieval

NGR SM9672503478 COMMUNITY Pembroke Dock

CONDITION STATUS *listed building 81177 II* **FORM** Building

SUMMARY

Grade II listed shops

DESCRIPTION

SOURCES
OTHER SOURCES

PRN 60457 NAME LIME KILN AT CHURCH LAKE

TYPE Lime kiln **PERIOD** Post-medieval

NGR SM9590605159 COMMUNITY Neyland

CONDITION STATUS *listed building* 82528 *II* **FORM** Building

SUMMARY

Grade II listed lime kiln

DESCRIPTION

SOURCES
OTHER SOURCES

PRN 60458 NAME STATION HOUSE

TYPE House PERIOD Post-medieval

NGR SM9655104913 COMMUNITY Neyland

CONDITION STATUS *listed building* 82529 *II* **FORM** Building

SUMMARY

Grade II listed house

DESCRIPTION

SOURCES OTHER SOURCES

Report Hall, J and Sambrook, P 2011 NEYLAND HUB HERITAGE AND NATURAL ENVIRONMENT AUDIT: PART G NEYLAND COMMUNITY AUDIT

PRN 60459 NAME THE WAR MEMORIAL

TYPE War memorial **PERIOD** Post-medieval

NGR SM9620105353 COMMUNITY Neyland

CONDITION STATUS *listed building 82530 II* **FORM** Building

SUMMARY

Grade II listed war memorial

DESCRIPTION

SOURCES OTHER SOURCES

Report Hall, J and Sambrook, P 2011 NEYLAND HUB HERITAGE AND NATURAL ENVIRONMENT AUDIT: PART G NEYLAND COMMUNITY AUDIT

PRN 60488 NAME TIMBER JETTY, WALL AND GATEPIERS TO TRINITY HOUSE

TYPE Timber jetty & wall and gates **PERIOD** Post-medieval

NGR SM9787205090 COMMUNITY Burton

CONDITION STATUS *listed building* 82711 *II* **FORM** Building

SUMMARY

Grade II listed timber jetty, wall and gates

DESCRIPTION

SOURCES OTHER SOURCES

PRN 60489 NAME MILEPOST AT BURTON FERRY

TYPE Milepost PERIOD Post-medieval

NGR SM9810205079 COMMUNITY Burton

CONDITION STATUS *listed building* 82712 *II* **FORM** Building

SUMMARY

Grade II listed milepost

DESCRIPTION

SOURCES OTHER SOURCES

Report Hall, J and Sambrook, P 2011 NEYLAND HUB HERITAGE AND NATURAL ENVIRONMENT AUDIT: PART A BURTON COMMUNITY AUDIT

PRN 60551 NAME CHURCH OF SAINT TUDWAL

TYPE Church PERIOD Post-medieval

NGR SM9553105028 COMMUNITY Llanstadwell

CONDITION STATUS *listed building* 83213 II **FORM** Building

SUMMARY

Grade II listed church

DESCRIPTION

SOURCES
OTHER SOURCES

PRN 6397 NAME BUSH HOUSETYPE Dwelling PERIOD Post-medieval

NGR SM97950240 COMMUNITY Pembroke Dock CONDITION Not Known STATUS *None recorded* FORM Building

SUMMARY

Historic home. RPS July 2001

DESCRIPTION

SOURCES Ph Mention Fenton, R 1811 Hist. Tour Through Pemb 1903 Edition, p. 198

Pm List Hist.Mss.Comm Architectural Sources Vol.IV,No.3818
Pm List Laws & Owen 1908 Pemb.Arch.Survey 93-2
Ph Mention Laws,E 1888 Little England Beyond Wales p.413
Mm Letter Morgan,DE 1988 Information regarding Bush House DRF
Ph List Nicholas,T 1872 County Families of Wales Vol.1,p.907
Mm List RCAHM 1976 10c,PE

OTHER SOURCES

Documents DAT 2010 6397.pdf

PRN 6398 NAME BEARS POOL FARM

TYPE Farmstead **PERIOD** Post-medieval

NGR SM97320360 COMMUNITY Pembroke

CONDITION Intact **STATUS** *None recorded* **FORM** Complex

SUMMARY

Farmstead complex with a house rebuilt in C19th and 19th century outbuildings rcorded by RCAHMW in 1974. RPS December 2001

DESCRIPTION

House restored C19th. Farm buildings. RCAHM

SOURCES Mm List RCAHM 1976 10c,PE **OTHER SOURCES**

PRN 7213 **NAME** RICHARD HAYES INVESTMENT LTD STORES; THE OLD STOREHOUSE

TYPE Storehouse PERIOD Post-medieval

NGR SM96030374 COMMUNITY Pembroke Dock
CONDITION Intact STATUS listed building LB 2* FORM Building

SUMMARY

1820-1831 two storey rubble stone with quoins cornice and parapet. 9 x 3 bay. Central three bays of long elevations project slightly and are pedimented. Round arched recessed windows to ground floor. Plain 20 light hinged casement windows to 1st floor. Taking in door at 1st floor in central bay of morth elevation. RJC Thomas 27-11-93

DESCRIPTION

Mid C19th 2-storey.

SOURCES Mm Letter 1978 DRF

Pm Desc Text Cadw 1994 BSAHI-Pembroke Dock p.57

mm File Many 2004 Planning app. 04-0035-LB for renovation to The

Customs House DRF

Mm List RCAHM 18b, PE

Mm Desc Text RCAHM DRF

Mm List RCAHM 1976 10d, PE

Mm Desc Text RCAHM 1978 DRF Plan

Pm Desc Text Thomas, R 1994 Survey of 19th and 20th century Military Buildings of Pembrokeshire

Mm Record Form Thomas, R 1994 Disused Military Buildings Study Site 064-013, DRF

Pm List WO 1981 BSAHI-Pembroke Dock p.72

OTHER SOURCES

PRN 7214 **NAME** RICHARD HAYES JOINERY DEPT AND BUTLERS STORES

TYPE Shop PERIOD Post-medieval

NGR SM96020372 COMMUNITY Pembroke

CONDITION Intact **STATUS** *listed building LB 2* **FORM** Building

SUMMARY

Shop building. RPS August 2001

DESCRIPTION

Mid C19th. 2-storey. Long elevation of 9 bays.

SOURCES Mm Letter 1978 DRF

Mm Desc Text RCAHM 1974 DRF

Mm List RCAHM 1974 18b, PE

Mm List RCAHM 1976 10d, PE

Mm Desc Text RCAHM 1978 DRF GP, Drawing, Elevation

Mm Plan RCAHM 1978 Building 39, Pembroke Dockyard Mention in DRF

Pm List WO 1981 BSAHI-Pembroke Dock p.72

OTHER SOURCES

PRN 7215 NAME RICHARD HAYES INVESTMENTS LTD OFFICES

TYPE Storehouse PERIOD Post-medieval

NGR SM96020372 COMMUNITY Pembroke

CONDITION Intact STATUS listed building LB 2 FORM Building

SUMMARY

DESCRIPTION

Early to mid C19th. Originally a tool store. 2-storey. Elevation of 5 bays. Hipped roof.

SOURCES Mm Letter 1978 DRF

Mm List RCAHM 1974 18b, PE

Mm Desc Text RCAHM 1974 DRF

Mm List RCAHM 1976 10d, PE

Pm List WO 1981 BSAHI-Pembroke Dock p.73

OTHER SOURCES

PRN 7224 NAME ROYAL DOCKYARD

TYPE Dockyard **PERIOD** Post-medieval, Modern

NGR SM960037 COMMUNITY Pembroke

CONDITION Not Known **STATUS** *listed building LB 2* **FORM** Other Structure

SUMMARY

1812 to present large rectangular enclosure containing shipbuilding slips

dry dock offices stores etc. RJC Thomas 27-11-93. TA Prior's engraving depicts the north east gun tower, ship building sheds and guard ships. BA & KM 1997

DESCRIPTION

SOURCES Mh GP From Box IVa, County Views envelope 13(b)

Mm List 1976 CR 4514,4512,4523,4511,4516,7228,24429

Pm Mention 1977 Arch. Camb Vol. 126, p. 173

Pm Desc Text 1993 Deserted Bastions ISBN 0 905978 315

Pm Desc Text Carradice, P 1991 The Book of Pembroke Dock Barracuda Books, ISBN 0 86023 4843

Pm Desc Text Davies, Goddard, Scott, Evans 1987 P D Days Pembroke Dock TC

Mm Letter Kennedy, RA 1981 DRF

Ph List Lewis, S 1833 Topog. Dict. Wales Pembroke

Pm Desc Text Peters, S 1905 The History of Pembroke Dock

Pm Desc Text Phillips, L 1993 Pembroke Dockyard Pemb County History, Vol IV, p.152-173

Mm Drawing Prior, TA Our National Defences-Dockyard, Pembroke.

Engraving PE 5063

Mm List RCAHM 18b, PE

Mm Desc Text RCAHM DRF With plans

Mm List RCAHM 1976 9f, 17d, 10f, 8c, PE

Mm Desc Text RCAHM 1986 DRF

Mm GP TAJ 1986 Colour Slide

Pm Desc Text Thomas, R 1994 Survey of 19th and 20th century Military Buildings of Pembrokeshire

Mm Record Form Thomas, R 1994 Disused Military Buildings Study Site 064-000, DRF

Pm List WO 1981 BSAHI-Pembroke Dock p.69

OTHER SOURCES

Aerial photograph (digital) James, T SM90SE006.jpg

PRN 7225 NAME TERRACE THE NO.1

TYPE Dwelling **PERIOD** Post-medieval

NGR SM96010353 COMMUNITY Pembroke Dock

CONDITION Intact **STATUS** *listed building LB 2** **FORM** Building

SUMMARY

1817 three storey rusticated limestone ashlar 4 x 3 bay hipped slate roof with limestone chimney stacks. Cast iron roof trusses. Round headed bayed arched windows and doorway to ground floor string course at cill level 1st floor. Twelve light plain sash windows to 1st and 2nd floor. Gateway pavilion attached to west wall. RJC Thomas 27-11-93

DESCRIPTION

C1830. Together forming a symmetrical balance to the dockyard entrance. 3-storey. Hipped roof.

SOURCES Mm GP Murphy, K 1997 One colour slide GP slide file Mm GP Murphy, K 1997 DAT97-22-13

Mm List RCAHM 18b, PE

Mm Desc Text RCAHM DRF

Mm List RCAHM 1976 10c, PE

Mm Record Form Thomas, R 1994 Disused Military Buildings Study Site 064-002, DRF

Pm Desc Text Thomas, R 1994 Survey of 19th and 20th century Military Buildings of Pembrokeshire

Pm List WO 1981 BSAHI-Pembroke Dock p.69,81

OTHER SOURCES

PRN 7226 NAME TERRACE NO.2 THE

TYPE Dwelling PERIOD Post-medieval

NGR SM96070350 COMMUNITY Pembroke

CONDITION Intact **STATUS** *listed building LB 2** **FORM** Building

SUMMARY

Dwellings which are former officers quarters. RPS July 2001

DESCRIPTION

C1830. 3-storey. Former officers quarters. Contemporary rear garden + garden walls. Stone entrance in garden, contemporary with house. 2-storey, stone, hipped slate roof. 2+3 - the terrace. No3 the Terrace is now PRN 26763. 32 --- 7224 34 --- 26763

SOURCES Mm File Many 1989 P.A. extension to form 2 no. dwellings, The Coach House, Rear of 3 The Terrace, The

Dockyard, Pembroke Dock Referred to R. Caple, DRF Mm Desc Text RCAHM DRF Mm List RCAHM 18b, PE Mm List RCAHM 1976 10c & 10d, PE Pm List WO 1981 BSAHI-Pembroke Dock p.81

OTHER SOURCES

PRN 7227 NAME TERRACE NOS.4 AND 5 THE

TYPE Dwelling, Quarters **PERIOD** Post-medieval

NGR SM96110348 COMMUNITY Pembroke

CONDITION Intact STATUS listed building LB 2 FORM Building

SUMMARY

1817 three storey semi-detached pair of houses ashlar limestone. 8 bay elevation and bays recessed entrances in returns. Ground floor windows round headed with rustcated archivolts. First floor windows with rectangular architraves seond floor windows with segmented architraves band at first floor. Slate hipped roof behind cornice and parapet. RJC Thomas 27-11-93

DESCRIPTION

Mid to late C19th. 3-storey. Hipped roof. Originally officers quarters.

SOURCES Mm Desc Text RCAHM DRF

Mm List RCAHM 18b, PE

Mm List RCAHM 1976 10c,PE

Pm Desc Text Thomas, R 1994 Survey of 19th and 20th century Military Buildings of Pembrokeshire

Mm Record Form Thomas, R 1994 Disused Military Buildings Study Site 064-004, DRF

Pm List WO 1981 BSAHI-Pembroke Dock p.82

OTHER SOURCES

PRN 7228 NAME ROYAL DOCKYARD

TYPE Gate PERIOD Post-medieval

NGR SM96020352 COMMUNITY Pembroke Dock CONDITION Not Known STATUS listed building LB

2* FORM Building

SUMMARY

1817 two limestone gate piers with attached walls doorway in east wall allowed access into the dockyard police office. Internally the gateway is flanked by two flat roofed pavilions with engaged columns. RJC Thomas 27-11-93

DESCRIPTION

SOURCES Pm Desc Text 1993 Deserted Bastions ISBN 0 905978 315

Pm Desc Text Cadw 1994 BSAHI-Pembroke Dock p.45

Pm Desc Text Carradice, P 1991 The Book of Pembroke Dock Barracuda Books, ISBN 0 86023 4843

Mm List DAT 1984 CR 4516,7224,24429

Pm Desc Text Davies, Goddard, Scott, Evans 1987 P D Days Pembroke Dock TC

Pm Desc Text Peters, S 1905 The History of Pembroke Dock

Pm Desc Text Phillips, L 1993 Pembroke Dockyard Pemb County History, Vol IV, p.152-173

Mm Desc Text RCAHM DRF including elevations

Mm List RCAHM 18b, PE

Mm List RCAHM 1976

Mm Record Form Thomas, R 1994 Disused Military Buildings Study Site 064-001, DRF

Pm Desc Text Thomas, R 1994 Survey of 19th and 20th century Military Buildings of Pembrokeshire

Pm Desc Text Western Telegraph 1995 DRF photo

OTHER SOURCES

PRN 7229 NAME TERRACE FORMER OAKUM STORE THE

TYPE Storehouse PERIOD Post-medieval

NGR SM95870382 COMMUNITY Pembroke Dock

CONDITION Intact **STATUS** *listed building LB 2* **FORM** Building

SUMMARY

1856 two storey T plan aisles to south and north of shaft of the T plan limestone rubble and ashlar gabled slate roof behind low limestone

parapet. South west elevation three bays grouped under a pediment dated 1856 in the tympanum. RJC Thomas 29-11-93

DESCRIPTION

1856. 2-storey. T shaped with 1-storey wings to form a rectangle.

SOURCES Pm Desc Text Cadw 1994 BSAHI-Pembroke Dock p.58

Mm Desc Text RCAHM DRF

Mm List RCAHM 18b, PE

Mm List RCAHM 1976 10d, PE

Pm Desc Text Thomas, R 1994 Survey of 19th and 20th century Military Buildings of Pembrokeshire

Mm Record Form Thomas, R 1994 Disused Military Buildings Study Site 064-024, DRF

Pm List WO 1981 BSAHI-Pembroke Dock p.72

OTHER SOURCES

PRN 7230 NAME GOVAN DAVIES OFFICES; SUNDERLAND HOUSE

TYPE Office PERIOD Post-medieval

NGR SM96060373 COMMUNITY Pembroke Dock

CONDITION Intact STATUS listed building LB 2 FORM Building

SUMMARY

c.1820-30 two storey limestone ashlar 3 x 7 bay parapet hipped roof coated in fibreglass. Roof of west range aligned north-south roof of east range aligned west-east. Recessed arched windows to ground floor plain 28 light casement windows to 1st floor. RJC Thomas 27-11-93

DESCRIPTION

c.mid C19th. 2-storey.

SOURCES Pm Mention 1982 DRF W.Mail,June 1982,GP

Pm Desc Text Cadw 1994 BSAHI-Pembroke Dock p.56

Mm List RCAHM 18b, PE

Mm Desc Text RCAHM DRF

Mm List RCAHM 1976 10d, PE

Mm Record Form Thomas, R 1994 Disused Military Buildings Study Site 064-012, DRF

Pm Desc Text Thomas, R 1994 Survey of 19th and 20th century Military

Buildings of Pembrokeshire Pm List WO 1981 BSAHI-Pembroke Dock p.74

OTHER SOURCES

PRN 7235 NAME LLANION

TYPE Terrace PERIOD Post-medieval

NGR SM976034 COMMUNITY Pembroke

CONDITION Restored STATUS listed building LB 2 FORM Building

SUMMARY

DESCRIPTION

Rebuilt 1929. 16 cottages. No's 2-16 listed.

SOURCES Pm List Hist.Mss.Comm Architectural Sources Vol.4,No.4276 Mm List RCAHM 1976 10c,PE Pm List WO 1981 BSAHI-Pembroke Dock p.35

OTHER SOURCES

PRN 8450 NAME LLANEATH NAVAL OIL FUEL DEPOT

TYPE Depot PERIOD Modern

NGR SM95520307 COMMUNITY Pembroke Dock

CONDITION Destroyed **STATUS** *None recorded* **FORM** Other

Structure

SUMMARY

1928-78 Admiralty Oil Depot now derelict. 16 oil storage tanks four deep rock-cut moats pumphouse and buildings linked to Royal Dockyard by a tunnel. All oil tanks have been demolished nine due to wartime damage. RJC Thomas 24-01-93

DESCRIPTION

SOURCES Mm List Allen, B & Murphy, K 1998 Coastal survey 1997-98 - Lower Milford Haven SMR Library

Mm AP Vertical RAF 1946 Sortie No.106g-uk-1625 Frames 4359-4361 Mm Desc Text RCAHM 1978 DRF

Mm List RCAHM 1978 13e, PE

Pm Desc Text Richards, W 1983 Pembrokeshire Under Fire West Wales Guardian

Mm Note S.Pem DC 1990 Application for COU to extention to existing golf course Referred to R. Caple, DRF

Pm Desc Text Scott, V 1980 Inferno 1940 Western Telegraph Mm GP Thomas, R 1993

Mm Record Form Thomas, R 1994 Disused Military Buildings Study Site No.046-000, DRF

Pm Desc Text Thomas, R 1994 Survey of 19th and 20th century Military Buildings of Pembrokeshire

OTHER SOURCES

PRN 8451 NAME LLANION NAVAL OIL FUEL DEPOT

TYPE Depot PERIOD Post-medieval

NGR SM97900423 COMMUNITY Pembroke Dock

CONDITION Damaged **STATUS** *None recorded* **FORM** Other Structure

SUMMARY

1928-77, Admiralty Oil Depot. 17 oil tanks, enclosed by earth bunds clustered in one group of two, ? groups of three and two groups of four, protected by eight rock cut bunds. One water tank, a tunnel and a variety of huts and other buildings including mooring dolphins. RJC.Thomas, 24.01.93. The oil tanks have been removed and the site has been levelled and grassed over. It is currently enjoyed by general public as an amenity area. Ferry Wood to the north is still intact as are the jetties (three in all) PRN 37051. RSR April 1999. The former naval oil fuel depot was linked by a tunnel to a deep water jetty (PRN 37051). Its derelict oil tanks were removed in 1984, as part of the developments and improvements on six sites in the Pembroke Dock Enterprise Zone. HJ April 1999.

DESCRIPTION

SOURCES Mm List DAT 1999 Milford Haven Historic Audit - Part 1 Pembroke Ferry to Garron Pill Stage 1 Data gathering

Mm AP Vertical RAF 07.07.46. Sortie No.106G-UK-1625 Frames 6345-6347

Mm List RCAHM 1978 13e, PE

Mm Desc Text RCAHM 1978 DRF

Mm GP Thomas, R 1993

Pm Desc Text Thomas, R 1994 Survey of 19th and 20th Century Military Buildings of Pembrokeshire

Mm Record Form Thomas, R 1994 Disused Military Buildings Study Site No. 061-000, DRF

OTHER SOURCES

PRN 8627 NAME SLIPWAYS 5-7

TYPE Slipway PERIOD Post-medieval

NGR SM960039 COMMUNITY Pembroke

CONDITION Near Destroyed **STATUS** *None recorded* **FORM** Other Structure

SUMMARY

Structure now infilled. Murphy, K 1997

DESCRIPTION

SOURCES Mm Desc Text RCAHM 1978 DRF Plan-GP Mm List RCAHM 1978 18b, PE Pm List WO 1981 BSAHI-Pembroke Dock p.74 **OTHER SOURCES**

PRN 8779 NAME PEMBROKE DOCK RAILWAY STATION

TYPE Railway station PERIOD Post-medieval

NGR SM97030355 **COMMUNITY** Pembroke

CONDITION Near Intact **STATUS** *listed building LB* **2 FORM** Building

SUMMARY

DESCRIPTION

SOURCES Mm Desc Text CADW 1994 BSAHI - Pembroke Dock p.1 Mm List RCAHM 1979 18d,PE Mm Mention RCAHM 1979 DRF GP Pm List WO 1981 BSAHI-Pembroke Dock p.2

OTHER SOURCES

PRN 8908 NAME KINGSWOOD PILL

TYPE Midden PERIOD Prehistoric

NGR SM9845903486 COMMUNITY Pembroke Dock

CONDITION Damaged STATUS None recorded FORM Other

Structure

SUMMARY

A shell midden exposed and being eroded by tidal action was first recorded in 1979. It was sited on a spur of land extending into Cosheston Pill. Two species of shell were identified including oyster and the midden is founded on blue estuarine clay; presumed prehistoric. HJ April 1999 from DRF.

DESCRIPTION

SOURCES Mm List DAT 1999 Milford Haven Historic Audit - Part 1 Pembroke Ferry to Garron Pill Stage 1 Data gathering Mm Desc Text John, D 1978 DRF Pm Desc Text John, D 1978 Arch.in Wales No.18, p.43, No.47 Mm List OS 1980 SM90 SE36

OTHER SOURCES

CPAT 2007 Waterloo Public Amenity Site, Nr Pembroke Dock, Pembrokeshire DRF

AM - 06.03.13 (10:06) - HTML file produced from DAT HER, DAT file

number 301.

Maps based upon Ordnance Survey material with the permission of Ordnance Survey on behalf of the Controller of Her Majesty's Stationery Office Crown copyright. Unauthorised reproduction infringes Crown copyright and may lead to prosecution or civil proceedings'. Welsh Assembly Government 100017916.

Archaeological data, from the Regional Historic Environment Record, supplied by The Dyfed Archaeological Trust in partnership with Local Authorities, Cadw and the partners of ENDEX DAT, 2011 (and in part Crown, 2011).