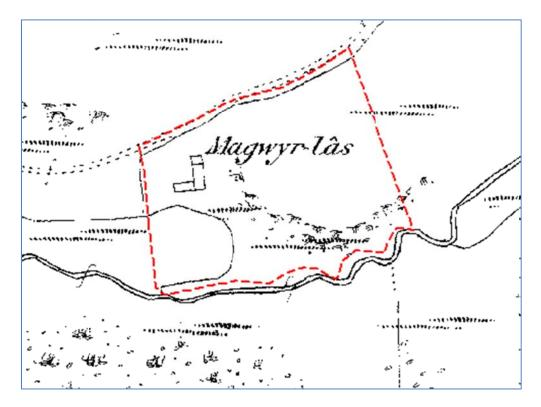
Historic Environment Feature Management Report:

Magwyr-Las, Ruined Farmstead

Customer Reference Number: A0032193

UID: 311,186



Detail from the Ordnance Survey 1st edition map (1888) © and database right Crown copyright and Landmark Information Group Ltd (All rights reserved 08/05/2012)



Llywodraeth Cymru

This management plan has been produced by Dyfed Archaeological Trust Heritage Management to inform the positive management of the identified Priority Historic Environment Feature. The identified management outcome will meet the objective for the Historic Environment Feature Targeted Layer as part of the Glastir Land Management Scheme.

PRN 9316 Name MAGWYR LAS EGNANT Period Post-medieval Site Type Farmstead NGR SN78086598

Site Description

A stone built farmstead and associated field boundaries, named as Magwyr-las on the 1st edition Ordnance Survey map (1888) enclosed in-field. By the second edition of 1907 the outline of the structure is shown although it is no longer named suggesting it may have been abandoned by this date. The building was a reverse L shape in plan with each of the axes having a smaller room division at each end. It is not known whether the whole was domestic or one arm was an animal house. The outline of the building is shown on the most recent Ordnance Survey mapping (Mastermap 2011) and recent aerial photographs (Ordnance Survey Next Perspectives 2009) show the walls still survive. (H Pritchard)

Management Issues

The main management issue for this site is the control of livestock and of vegetation. The former can cause damage through physical pressure on the standing walls particularly sheep climbing onto wall tops and through erosion of buried remains. The latter has the potential to damage both buried archaeological remains and the built structures through the disruptive activity of root development.

Desired Management Outcome

The management outcome is to maintain the built structural remains and associated boundaries in a stable and visible condition.

Management Actions

The following management actions are required in order to keep the structures including the boundary walls in a stable and visible condition:

- Remove any vegetation growing on the wall tops by cutting by hand. Do not pullup by the roots as this is potentially destabilising to masonry bonds.
- Cut any scrub back by hand in order to retain the visibility of the building ruins.
- Establish fencing against one side of the walls high enough to prevent sheep from climbing onto wall tops

Management Opportunities

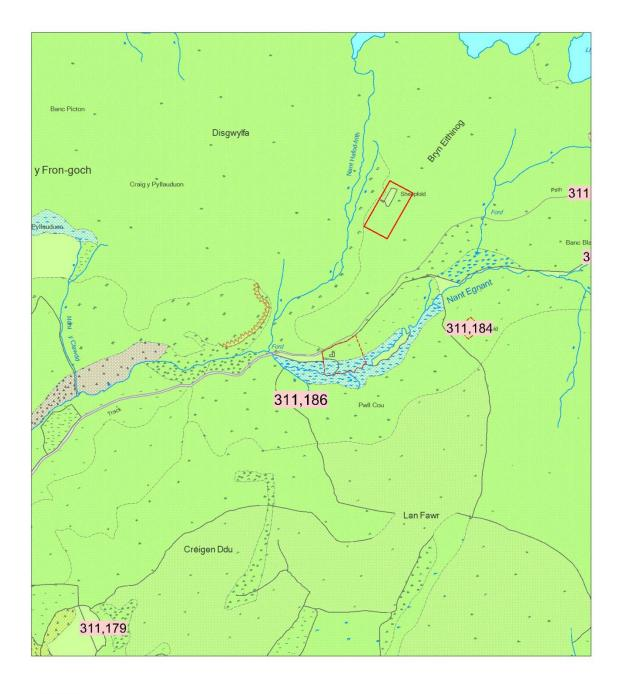
It may be desirable to carry out a programme of masonry consolidation and re-pointing in order to improve the long term sustainability of the structure

Glastir Whole Farm Code

Please also remember that, unless we have indicated otherwise, the Glastir Whole Farm Code should be observed for all historic features on your farm. The Whole Farm Code states that you must not damage any historic feature identified on your agreement map. Definitions of damage to a historic feature include ANY of the following:

- Ground disturbance or excavation especially extending beneath topsoil.
- Dumping or storage of material, including temporary storage.
- Removal of any material, including stones, soil or subsoil.
- Visible signs of active erosion (loss and disturbance of topsoil) caused by livestock and vehicles or other agricultural practice.
- Planting trees.
- Allowing scrub to develop.
- Ploughing or reseeding.
- Displacing individual stone features.

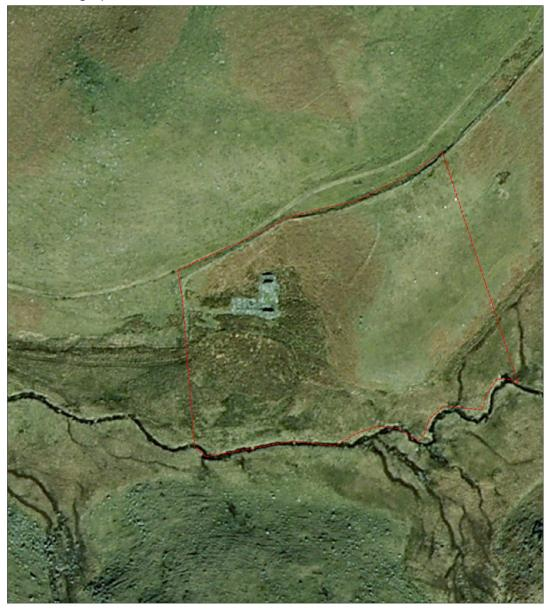
Location Map





UID 311,186

Aerial Photograph



© Next Perspectives. Welsh Assembly Government 2009



UID 311,186

Maps based upon Ordnance Survey material with the permission of Ordnance Survey on behalf of the Controller of Her Majesty's Stationery Office Crown copyright. Unauthorised reproduction infringes Crown copyright and may lead to prosecution or civil proceedings'. Welsh Assembly Government 100017916. 07.31.13

Archaeological data, from the Regional Sites and Monuments Record, supplied by The Dyfed Archaeological Trust in partnership with Local Authorities, Cadw and the partners of ENDEX DAT, 2011 (and in part Crown, 2011).

31.07.13 - HTML file produced for Glastir management report, DAT file number 465. Dyfed Archaeological Trust, Heritage Management, The Shire Hall, 8 Carmarthen Street, Llandeilo, Carmarthenshire SA19 6AF. tel (01558) 823131, fax (01558) 823133, email <u>info@dyfedarchaeology.org.uk</u>, website <u>www.</u>dyfedarchaeology.org.uk