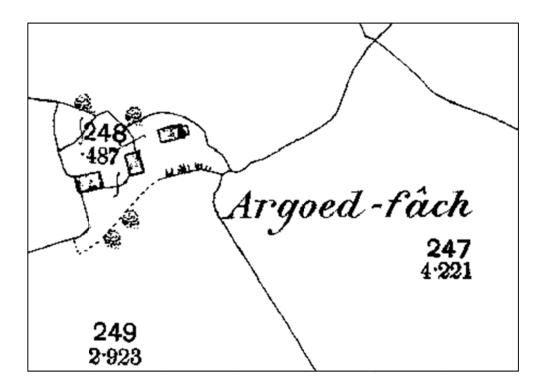
Historic Environment Feature Management Report:

Argoed fach, Ruined FRarmstead

Customer Reference Number: A0027711

UID: 312,820



Detail from the Ordnance Survey 1st edition map (1890) © and database right Crown copyright and Landmark Information Group Ltd (All rights reserved 08/05/2012)



This management plan has been produced by Dyfed Archaeological Trust Heritage Management to inform the positive management of the identified Priority Historic Environment Feature. The identified management outcome will meet the objective for the Historic Environment Feature Targeted Layer as part of the Glastir Land Management Scheme.

PRN 52742 Name Argoed fach
Period Post-Medieval Site Type farmstead
NGR SN65588793

Site Description

A minor farmstead named as Argoed-fach on the Ordnance Survey 1st edition map (1889). It is depicted as a set of three buildings within two enclosures. To the east there is a single cell rectangular building in an enclosure assumed to be the farm house set in a garden area. West of this is a pair of rectangular at right angles to each other with an enclosed yard between, assumed to be the farm buildings. By the 1907 2nd edition mapping the complex appears to be abandoned.

Argoed fach is depicted on the most recent Ordnance Survey mapping (Mastermap 2011). Recent aerial photographs (Ordnance Survey Next Perspectives 2009) show the area surrounded by trees but although the full picture is unclear some walls of the buildings and enclosure boundaries are clearly visible (H Pritchard).

Management Issues

The main management issue for this site is the control of vegetation which has the potential to damage both buried archaeological remains and the built structures through the disruptive activity of root development. Trees can pose a threat through wind throw or falling limbs. Excessive vegetation cover can provide shelter to livestock and burrowing animals, both of which can also cause damage.

Desired Management Outcome

The management outcome is to maintain built structural remains and associated boundaries in a stable and visible condition.

Management Actions

The following actions are required in order to keep the structures in a stable condition.

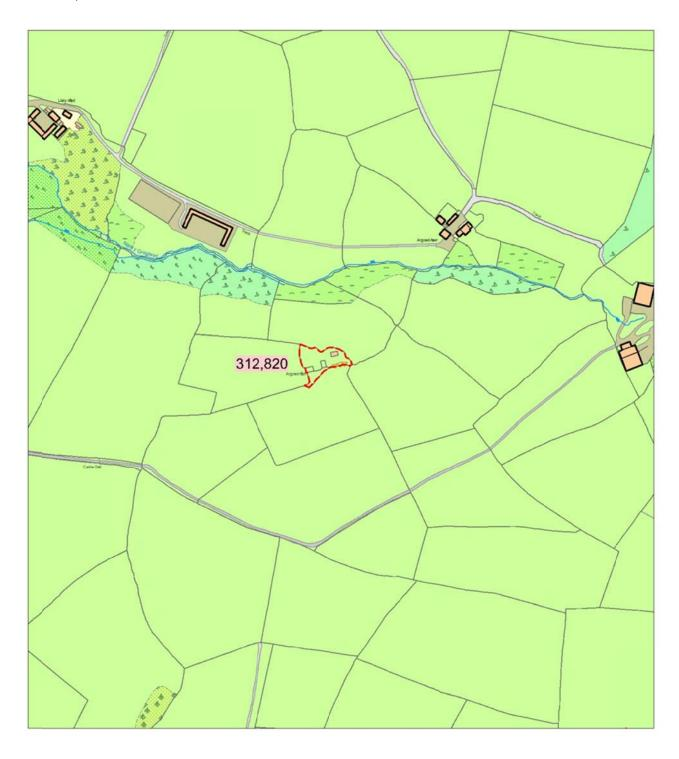
- Remove any young trees or vegetation growing out of the walls and within the interior of buildings by cutting by hand. Do not pull-up by the roots as this is potentially destabilising to masonry bonds.
- Cut any scrub back by hand in order to retain the visibility of the building ruins.
- Spot treat to prevent regrowth Maintain a canopy of mature trees around the site. This will inhibit scrubby vegetation growth.
- If livestock shelter within the structures to discourage their presence through fencing

Glastir Whole Farm Code

Please also remember that, unless we have indicated otherwise, the Glastir Whole Farm Code should be observed for all historic features on your farm. The Whole Farm Code states that you must not damage any historic feature identified on your agreement map. Definitions of damage to a historic feature include ANY of the following:


- Ground disturbance or excavation especially extending beneath topsoil.
- Dumping or storage of material, including temporary storage.
- Removal of any material, including stones, soil or subsoil.
- Visible signs of active erosion (loss and disturbance of topsoil) caused by livestock and vehicles or other agricultural practice.
- Planting trees.
- Allowing scrub to develop.
- Ploughing or reseeding.
- Displacing individual stone features.

Location Map

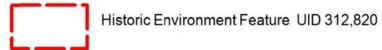




Aerial Photograph



© Next Perspectives. Welsh Assembly Government 2009



Maps based upon Ordnance Survey material with the permission of Ordnance Survey on behalf of the Controller of Her Majesty's Stationery Office Crown copyright. Unauthorised reproduction infringes Crown copyright and may lead to prosecution or civil proceedings'. Welsh Assembly Government 100017916. 05.13.13

Archaeological data, from the Regional Sites and Monuments Record, supplied by The Dyfed Archaeological Trust in partnership with Local Authorities, Cadw and the partners of ENDEX DAT, 2011 (and in part Crown, 2011).

13.05.13 - HTML file produced for Glastir management report, DAT file number 449. Dyfed Archaeological Trust, Heritage Management, The Shire Hall, 8 Carmarthen Street, Llandeilo, Carmarthenshire SA19 6AF. tel (01558) 823131 , fax (01558) 823133, email info@dyfedarchaeology.org.uk, website www.dyfedarchaeology.org.uk